# COMMONWEALTH OF KENTUCKY BEFORE THE PUBLIC SERVICE COMMISSION

ı	ln	th	۹	N/	la <sup>.</sup>	tte	ı	^	f٠
	ш	u	ı	IV	ıa	בוכ	71	u	Ι.

TAYLOR BROTHERS HOLDING CO.	)	
ALLEGED VIOLATION OF UNDERGROUND FACILITY DAMAGE PREVENTION ACT	)	CASE NO. 2021-00033

# **NOTICE OF FILING**

Notice is given to all parties that the following materials have been filed into the record of this proceeding:

- The digital video recording of the evidentiary hearing conducted on April 23, 2021 in this proceeding;
- Certification of the accuracy and correctness of the digital video recording;
- All exhibits introduced at the evidentiary hearing conducted on April 23, 2021 in this proceeding;
- A written log listing, inter alia, the date and time of where each witness' testimony begins and ends on the digital video recording of the evidentiary hearing conducted on April 23, 2021.

A copy of this Notice, the certification of the digital video record, and hearing log have been served upon all persons listed at the end of this Notice. Parties desiring to view the digital video recording of the hearing may do so at <a href="https://youtu.be/Pg4CSqbu52A">https://youtu.be/Pg4CSqbu52A</a>.

Parties wishing an annotated digital video recording may submit a written request by electronic mail to <a href="mailto:pscfilings@ky.gov">pscfilings@ky.gov</a>. A minimal fee will be assessed for a copy of this recording.

Done at Frankfort, Kentucky, this 6<sup>th</sup> day of May 2021.

Linda C. Bridwell Executive Director

Public Service Commission of Kentucky

## COMMONWEALTH OF KENTUCKY

## BEFORE THE PUBLIC SERVICE COMMISSION

In the Matter of:

TAYLOR BROTHERS HOLDING CO. –	)	CASE NO.
ALLEGED VIOLATION OF UNDERGROUND	)	2021-00033
FACILITY DAMAGE PREVENTION ACT	ý	

# CERTIFICATION

- I, Candace H. Sacre, hereby certify that:
- 1. The attached flash drive contains a digital recording of the Formal Hearing conducted in the above-styled proceeding on April 23, 2021. The Formal Hearing Log, Exhibit List, and Exhibits are included with the recording on April 23, 2021;
  - 2. I am responsible for the preparation of the digital recording;
- The digital recording accurately and correctly depicts the Formal Hearing of April 23, 2021; and
- 4. The Formal Hearing Log attached to this Certificate accurately and correctly states the events that occurred at the Formal Hearing of April 23, 2021, and the time at which each occurred.

Signed this 25th day of April, 2021.

Candace H. Sacre

Administrative Specialist III

Stephanle Schweighardt Notary Public State at Large

Commission Expires: January 14, 2023

ID#: 614400



# **Session Report - Detail**

# 2021-00033 23Apr2021

# Γaylor Brothers Holding Co. (Taylor **Brothers**)

Date:	Туре:	Location:	Department:
4/23/2021	Public Hearing\Public Comments	Hearing Room 1	Hearing Room 1 (HR 1)

Witness: Jim Collins; Eric Tout; A. J. Wray

Judge: Kent Chandler; Talina Mathews; Chairman Schmitt Clerk: Candace Sacre

<b>Event Time</b>	Log Event	
9:02:41 AM	Session Started	
9:04:37 AM	Session Paused	
9:04:48 AM	Session Resumed	
9:11:03 AM	Chairman Schmitt	
	Note: Sacre, Candace	On the record, this is Kentucky Public Service Commission. My name is Michael Schmitt, Chairman, serving as Hearing Officer. With us today is Vice Chairman Kent Chandler by videoconferencing, and Dr. Talina Mathews has not been able to join us yet but will in a few moments. Anything she may miss will watch video of hearing and participate in today's decision.
9:11:34 AM	Chairman Schmitt	
	Note: Sacre, Candace	Today's hearings are for the purpose of taking evidence in the following cases: 2020-00033, Taylor Brothers Holding Company, 2020-00045 Ron Ross, 2021-00032 Schroeder Construction Incorporated, 2021-00036 Allan Craig, 2021-00069 Ben Hodges, and 2021-00076 L & N Utilities, LLC?
9:13:13 AM	Chairman Schmitt	
	Note: Sacre, Candace	The Public Service Commission has been authorized by KRS 367.4917, Subsection (6), to enforce and assess civil penalties provided for in the Underground Facility Damage Prevention Act and has been provided the ability to act and seek injunctive relief for any violation that results in damage to an underground facility used to transport gas or hazardous liquid subject to federal pipeline safety laws as set out in 49 U.S.C. secs. 60101 et seq.
9:13:55 AM	Chairman Schmitt	
	Note: Sacre, Candace	At this time, call docket to see if any parties present.
9:14:03 AM	Chairman Schmitt	
	Note: Sacre, Candace	2020-00033, Taylor Brothers Holding Company?
9:14:22 AM	Chairman Schmitt	
0.44.00.444	Note: Sacre, Candace	2020-00045, Ron Ross?
9:14:33 AM	Chairman Schmitt	2024 00022 C.
0-14-45 AM	Note: Sacre, Candace	2021-00032, Schroeder Construction Incorporated?
9:14:45 AM	Chairman Schmitt	2021 0002C Allen Craim2
0.14.E7 AM	Note: Sacre, Candace	2021-00036, Allan Craig?
9:14:57 AM	Chairman Schmitt Note: Sacre, Candace	2021-00069, Ben Hodges?
9:15:08 AM	Chairman Schmitt	2021-00003, Dell Houges:
7.13.00 AI1	Note: Sacre, Candace	2021-00076, L & N Utilities, LLC?

9:15:17 AM	Chairman Schmitt	
9.13.17 AN	Note: Sacre, Candace	It appears so far, and it's 9:16, no one on behalf of any of
	Note: Sacre, Candace	respondents is present, so start with taking evidence in Case No.
		2021-00033, Taylor Brothers Holding Company for violation of
		underground facility damage prevention act, specifically KRS
		367.4911(2), reading. (Click on link for further comments.)
9:16:00 AM	Chairman Schmitt	
	Note: Sacre, Candace	Division of Inspection counsel identify herself and witnesses?
9:16:13 AM	Staff Atty Frederick PSC	·
	Note: Sacre, Candace	Tina Frederick, today calling Eric Tout, Jim Collins Duke Energy, and
		A. J. Wray PRG.
9:16:29 AM	Chairman Schmitt	
	Note: Sacre, Candace	Appears Taylor Brothers has responded and have been served with
0.46.44.444	S. K. A., E. J. ; J. B.C.	process, correct?
9:16:41 AM	Staff Atty Frederick PSC	V   1   1   C   1
0.46.46.444	Note: Sacre, Candace	Yes, and evidence filed.
9:16:46 AM	Chairman Schmitt	F:
0.46.54.414	Note: Sacre, Candace	First witness?
9:16:51 AM	Staff Atty Frederick PSC	F. T
0.17.00 AM	Note: Sacre, Candace	Eric Tout.
9:17:00 AM	Chairman Schmitt	Commissioner Mathews has joined us.
9:17:16 AM	Note: Sacre, Candace Chairman Schmitt	Confinissioner Matriews has joined us.
9.17.10 AM	Note: Sacre, Candace	Witness is sworn.
9:17:30 AM	Staff Atty Frederick PSC - witness	
9.17.30 AM	Note: Sacre, Candace	Direct Examination. Name?
9:17:36 AM	Staff Atty Frederick PSC - witness	
3.17.30 AI1	Note: Sacre, Candace	Where employed?
9:17:42 AM	Staff Atty Frederick PSC - witness	·
3.17.12711	Note: Sacre, Candace	Job duties?
9:17:47 AM	Staff Atty Frederick PSC - witness	
2.27.17.7	Note: Sacre, Candace	Familiar with damage to underground natural gas facility August 28
		2019 at 2344 Amsterdam Rd, Villa Hills, Kentucky?
9:18:04 AM	Staff Atty Frederick PSC - witness	Tout
	Note: Sacre, Candace	Investigate incident?
9:18:08 AM	Vice Chairman Chandler	
	Note: Sacre, Candace	Cannot hear witness, technical difficulties. (Click on link for further
		comments.)
9:19:58 AM	VideoConf Mics Normal Mode Activ	vated
9:21:31 AM	Chairman Schmitt	
	Note: Sacre, Candace	Begin questioning again?
9:21:32 AM	Normal Mode Activated	
9:21:38 AM	Staff Atty Frederick PSC - witness	
0.04.47.444	Note: Sacre, Candace	Direct Examination. Name?
9:21:47 AM	Staff Atty Frederick PSC - witness	
0.24 50 414	Note: Sacre, Candace	Where employed?
9:21:50 AM	Staff Atty Frederick PSC - witness	
0.21.55 AM	Note: Sacre, Candace	Job duties?
9:21:55 AM	Staff Atty Frederick PSC - witness	
	Note: Sacre, Candace	Familiar with damage to underground natural gas facility August 28 2019 at 2344 Amsterdam Rd, Villa Hills, Kentucky?
9:22:12 AM	Staff Atty Frederick PSC - witness	
J.ZZ.IZ MII	Note: Sacre, Candace	Investigate?
	Note: Jacie, Caridace	investigate:

9:22:14 AM	Staff Atty Frederick PSC - witness Tout
	Note: Sacre, Candace Investigation Report 32006, 95-pg document, describe, true copy of
	investigation?
9:24:05 AM	Staff Atty Frederick PSC
	Note: Sacre, Candace Previously filed, moved marked and entered.
9:24:16 AM	Chairman Schmitt
	Note: Sacre, Candace Sustained.
9:24:19 AM	DIVISION OF INSPECTION EXHIBIT 1
	Note: Sacre, Candace STAFF ATTY FREDERICK PSC - WITNESS WRAY
	Note: Sacre, Candace INVESTIGATION REPORT 32006
9:24:20 AM	Staff Atty Frederick PSC - witness Tout
	Note: Sacre, Candace Describe investigation?
9:24:46 AM	Staff Atty Frederick PSC - witness Tout
	Note: Sacre, Candace Had ticket,no longer valid?
9:25:00 AM	Staff Atty Frederick PSC - witness Tout
	Note: Sacre, Candace Most recent Ticket Number?
9:25:06 AM	Staff Atty Frederick PSC - witness Tout
	Note: Sacre, Candace When submitted?
9:25:13 AM	Staff Atty Frederick PSC - witness Tout
	Note: Sacre, Candace When expire?
9:25:26 AM	Staff Atty Frederick PSC - witness Tout
	Note: Sacre, Candace How many days expired?
9:25:32 AM	Staff Atty Frederick PSC - witness Tout
	Note: Sacre, Candace Underground facility contain natural gas?
9:25:39 AM	Staff Atty Frederick PSC - witness Tout
	Note: Sacre, Candace What provision violated?
9:25:56 AM	Staff Atty Frederick PSC - witness Tout
	Note: Sacre, Candace Demand letter issued?
9:26:05 AM	Staff Atty Frederick PSC - witness Tout
	Note: Sacre, Candace Result of that?
9:26:10 AM	Staff Atty Frederick PSC
	Note: Sacre, Candace No further.
9:26:14 AM	Chairman Schmitt
	Note: Sacre, Candace Questions?
9:26:41 AM	Chairman Schmitt
	Note: Sacre, Candace Next witness?
9:26:42 AM	Staff Atty Frederick PSC
	Note: Sacre, Candace A. J. Wray.
9:26:48 AM	Chairman Schmitt
	Note: Sacre, Candace Witness is sworn.
9:27:03 AM	Staff Atty Frederick PSC - witness Wray
	Note: Sacre, Candace Direct Examination. Name?
9:27:08 AM	Staff Atty Frederick PSC - witness Wray
	Note: Sacre, Candace Where employed?
9:27:17 AM	Staff Atty Frederick PSC - witness Wray
	Note: Sacre, Candace Job duties?
9:27:33 AM	Staff Atty Frederick PSC - witness Wray
	Note: Sacre, Candace How connected with incident?
9:27:51 AM	Staff Atty Frederick PSC - witness Wray
	Note: Sacre, Candace Participate investigation?
9:28:01 AM	Staff Atty Frederick PSC - witness Wray
0.20.20	Note: Sacre, Candace Supervise investigation?
9:28:06 AM	Staff Atty Frederick PSC - witness Wray
	Note: Sacre, Candace Familiar with investigation report by your company?

9:28:23 AM	Staff Atty Frederick PSC - witness	·
	Note: Sacre, Candace	Familiar with Locate Ticket 1907260801?
9:28:37 AM	Staff Atty Frederick PSC - witness	•
	Note: Sacre, Candace	Tell us whether incident within scope of ticket?
9:28:53 AM	Staff Atty Frederick PSC - witness	•
	Note: Sacre, Candace	Underground facility damaged, marked and located as response to
	a	Locate Ticket 1907260801?
9:29:36 AM	Staff Atty Frederick PSC - witness	•
0.20.47 AM	Note: Sacre, Candace	Have evidence/documents evidence fact?
9:29:47 AM	Staff Atty Frederick PSC - witness	•
9:30:16 AM	Note: Sacre, Candace Staff Atty Frederick PSC - witness	What would be?
9.30.10 AM	Note: Sacre, Candace	Photographs provided by PRG?
9:30:33 AM	Atty Honaker Duke Energy	Priotographs provided by PRO:
7.50.55 AM	Note: Sacre, Candace	Included in report.
9:30:50 AM	Staff Atty Frederick PSC	Included in report.
3.30.30 7 ti 1	Note: Sacre, Candace	Discussion. (Click on link for further comments.)
9:30:59 AM	Chairman Schmitt	Discussion (Charter mint of far and Commenter)
	Note: Sacre, Candace	Note Ms. Honaker counsel for Duke.
9:31:20 AM	Staff Atty Frederick PSC - witness	
	Note: Sacre, Candace	See photo currently displayed?
9:31:52 AM	Staff Atty Frederick PSC - witness	s Wray
	Note: Sacre, Candace	This photo, predig or postdig photograph?
9:32:13 AM	Staff Atty Frederick PSC - witness	s Wray
	Note: Sacre, Candace	Read time stamp?
9:32:23 AM	Staff Atty Frederick PSC - witness	·
	Note: Sacre, Candace	What photo reveals about damage on August 28 2019?
9:33:48 AM	Staff Atty Frederick PSC - witness	•
0-24-00 AM	Note: Sacre, Candace	Next photograph, referring to?
9:34:08 AM	Staff Atty Frederick PSC - witness Note: Sacre, Candace	,
9:34:20 AM	Staff Atty Frederick PSC - witness	Read time and date stamp?
9.54.20 AM	Note: Sacre, Candace	Explain how photo relates to damage on August 28?
9:35:48 AM	Staff Atty Frederick PSC - witness	
31331 10 7 11 1	Note: Sacre, Candace	Notation no locate marks, no locate marks?
9:36:34 AM	Staff Atty Frederick PSC - witness	•
	Note: Sacre, Candace	Next photo, identify and explain relevance?
9:37:48 AM	Staff Atty Frederick PSC - witness	
	Note: Sacre, Candace	Zoom in, marks indicate gas line, yellow paint on gravel?
9:38:05 AM	Staff Atty Frederick PSC - witness	s Wray
	Note: Sacre, Candace	Next photo, when taken and relevance?
9:39:49 AM	Staff Atty Frederick PSC - witness	s Wray
	Note: Sacre, Candace	PRG document, identify?
9:40:28 AM	Staff Atty Frederick PSC - witness	s Wray
	Note: Sacre, Candace	Who paid bill?
9:40:36 AM	Staff Atty Frederick PSC - witness	•
	Note: Sacre, Candace	In relation to damage on August 28 2019?
9:41:00 AM	Staff Atty Frederick PSC - witness	•
0.41.16 444	Note: Sacre, Candace	Reflects Taylor Brothers paid PRG for damage that occurred?
9:41:16 AM	Staff Atty Frederick PSC	No further
9:41:21 AM	Note: Sacre, Candace Chairman Schmitt	No further.
J.TI.ZI AIVI	Note: Sacre, Candace	Questions?
	Note: Jacie, Calluace	Questions:

9:41:36 AM	Vice Chairman Chandler - witness	Wray
	Note: Sacre, Candace	Examination. Payment receipt created by PRG?
9:41:51 AM	Vice Chairman Chandler - witness	Wray
	Note: Sacre, Candace	Any other evidence shows paid other than receipt?
9:43:11 AM	Vice Chairman Chandler	
	Note: Sacre, Candace	All I have.
9:43:12 AM	Chairman Schmitt - witness Wray	
	Note: Sacre, Candace	Examination. Area previously marked, damage occurred within area
		marked?
9:44:17 AM	Chairman Schmitt - witness Wray	
	Note: Sacre, Candace	Damage occurred within area previously marked?
9:44:26 AM	Chairman Schmitt	
	Note: Sacre, Candace	No further. Anything else?
9:44:31 AM	Staff Atty Frederick PSC	
	Note: Sacre, Candace	Jim Collins.
9:44:34 AM	Chairman Schmitt	
	Note: Sacre, Candace	Witness is sworn.
9:44:47 AM	Staff Atty Frederick PSC - witness	
	Note: Sacre, Candace	Direct Examination. Name?
9:44:51 AM	Staff Atty Frederick PSC - witness	
	Note: Sacre, Candace	Where employed?
9:44:56 AM	Staff Atty Frederick PSC - witness	
	Note: Sacre, Candace	Job duties?
9:45:01 AM	Staff Atty Frederick PSC - witness	
	Note: Sacre, Candace	Familiar with incident that occurred on August 28 2019 at 2344
		Amsterdam Rd, Villa Hills, Kentucky?
9:45:12 AM	Staff Atty Frederick PSC - witness	
	Note: Sacre, Candace	Area of damage in response to locate ticket was within scope of
0 45 04 444	0. 55 4 = 1 1.1 200	locate ticket?
9:45:34 AM	Staff Atty Frederick PSC - witness	
0.45.40.414	Note: Sacre, Candace	In report, facility marked to be abandoned, familiar?
9:45:48 AM	Staff Atty Frederick PSC - witness	
0 45 57 414	Note: Sacre, Candace	Was facility scheduled to be abandoned?
9:45:57 AM	Staff Atty Frederick PSC - witness	
0-46-05 414	Note: Sacre, Candace	Not abandoned at time?
9:46:05 AM	Staff Atty Frederick PSC - witness	
0.46.40.414	Note: Sacre, Candace	Contained natural gas?
9:46:10 AM	Staff Atty Frederick PSC	No. Conthon
0-46-12 AM	Note: Sacre, Candace	No further.
9:46:13 AM	Chairman Schmitt	0 1: 2
0-46-20 AM	Note: Sacre, Candace	Questions?
9:46:28 AM	Chairman Schmitt	And their an Goodh and
0.46.22.414	Note: Sacre, Candace	Anything further?
9:46:32 AM	Chairman Schmitt	NAPLy and a second
0-46-20 AM	Note: Sacre, Candace	Witnesses excused.
9:46:38 AM	Chairman Schmitt	And their managers
0.46.40 AM	Note: Sacre, Candace	Anything else?
9:46:40 AM	Staff Atty Frederick PSC	Made to a Court on
0.46.41 884	Note: Sacre, Candace	Nothing further.
9:46:41 AM	Chairman Schmitt	One question either from increases as weak as a second of
	Note: Sacre, Candace	One question, either from inspector or perhaps you, know whether
9:46:57 AM	Staff Atty Fraderick DCC	or not Taylor Brothers any prior violations?
7.TU.3/ AM	Staff Atty Frederick PSC	Have to recall Tout.
	Note: Sacre, Candace	riave to recall rout.

0.47.00 AM	Chairman Calaraitt	
9:47:00 AM	Chairman Schmitt	My Tauk planes wholes should
0.47.12 AM	Note: Sacre, Candace	Mr. Tout, please retake stand.
9:47:13 AM	Chairman Schmitt - witness Tout	Franciscation Decad on records whether Taylor Duath are had price
	Note: Sacre, Candace	Examination. Based on records, whether Taylor Brothers had prior violations of act for which made payment or first violation?
9:47:45 AM	Chairman Schmitt - witness Tout	violations of act for which made payment of first violations
ויוא כד. /ד.כ	Note: Sacre, Candace	Second violation?
9:48:05 AM	Chairman Schmitt - witness Tout	Second violation:
9.40.03 AM	Note: Sacre, Candace	Assessed penalty?
9:48:10 AM	Chairman Schmitt - witness Tout	Assessed pendicy:
J. 10.10 AP	Note: Sacre, Candace	Made payment?
9:48:25 AM	Chairman Schmitt	ridde payment:
5. 10.25 711 1	Note: Sacre, Candace	No further.
9:48:26 AM	Chairman Schmitt	
	Note: Sacre, Candace	Additional questions?
9:48:42 AM	Atty Honaker Duke Kentucky	
	Note: Sacre, Candace	Need to provide copy of check?
9:48:46 AM	Chairman Schmitt	,
	Note: Sacre, Candace	If find copy of evidence of payment, send to Ms. Frederick.
9:49:37 AM	Chairman Schmitt	
	Note: Sacre, Candace	Anything else?
9:49:39 AM	Staff Atty Frederick PSC	
	Note: Sacre, Candace	Nothing further.
9:49:43 AM	Chairman Schmitt	
	Note: Sacre, Candace	No one appeared on behalf of Taylor Brothers but ask is Taylor Brothers present?
9:50:03 AM	Chairman Schmitt	brothers present:
9.30.03 AM	Note: Sacre, Candace	Has determined not to attend. If nothing else, close evidence and
	Note: Sacre, Canadee	begin drafting order.
9:50:18 AM	Chairman Schmitt	Sogni aranang ordan
2.30.207	Note: Sacre, Candace	Hearing adjourned.
9:50:33 AM	Session Ended	······································



# **Exhibit List Report**

2021-00033 23Apr2021

Γaylor Brothers Holding Co. (Taylor Brothers)

Name: Description:

Division of Inspections Exhibit Investigation Report 32006

1

# PIPELINE DAMAGE INVESTIGATION REPORT

**Investigation Information** 

KY PSC Investigator(s) Eric V. Tout

Incident ID 32006

**Incident Date** 

8/28/2019 5:40:00 PM

**Report Submitted** 

9/16/2019 8:46:00 AM

## OPERATOR INFORMATION

Operator

Duke Energy Kentucky, Inc.

Phone

(513) 287-2594

**Incident Location** 

2344 Amsterdam Rd. Madonna Manor

2344 Amsterdam Rd Villa Hills, KY 41017

Kenton

Reported By Laura Mate

Laura.Mate@duke-energy.com

Locate Ticket Number 1907260801

## **EXCAVATOR INFORMATION**

Name of Excavator

**Excavator Address** 

Taylor, Laura

**Organization ID** 

0959860

Phone

859-743-0009

**Email** 

LAURA@TAYLORBROS-

Taylor Brothers Holding Co. 3769 Madison Pike

Fort Mitchell, KY 41017

Locate Ticket Number

## INCIDENT

The Operator reports that the Excavator damage a 2" plastic gas main with a backhoe. More specifically the Excavator failed to renew their locate ticket and operated on an expired ticket.

The Damage Report is include as Attachment 1.

	Locate Ticket Summary					
Ticket #	Valid	Initial Date	Expiration Date (21 calendar days from Initial date)	Incident Date	# of Days Expired	Within Scope of Excavation
1902281304	No	2/28/2019	3/20/2019	08/28/19	161	Yes
1903191277	No	3/19/2019	4/8/2019		143	Yes
1907031433	No	7/3/2019	7/23/2019		36	Yes
1906170521	No	7/17/2019	8/6/2019		22	Yes
*1907260801	No	7/26/2019	8/15/2019		13	Yes
**1908281773	N/A	8/28/2019	N/A Ticket to report damage		N/A	N/A
***1908281778	N/A	8/28/2019	Called in on incident date		N/A	N/A
1909170471	No	9/17/2019	N/A After incident date	¥1	N/A	N/A
1911121159	No	11/12/2019	N/A After incident date	1	N/A	N/A
****1912161439	No	12/16/2019	N/A After Incident date		N/A	N/A
****2001021664	No	1/2/2020	N/A After incident date		N/A	N/A

The Locate Tickets are include as Attachment 2. \* Locate ticket # ...0801 was provided by Duke and the additional tickets were obtained as a result of Mr. R. Taylors response. \*\* Ticket ...1773 has a duplicate tickets which were to change the caller's name this ticket was also to report the damage. \*\*\* Ticket ...1778 the two tickets are due to the change in caller's name. \*\*\*\* Ticket ...1664 is a renewal/remark of ...1439.

	Excavation S	iummary	
Excavation Within Approximate Location (Within 18 inches)	Type Of Equipment Used	Cost of Damage (Per Operator)	Amount Billed (Excavator)
Ticket Expired	Mechanized / Backhoe	\$1,997.52	\$1,997.52

#### INVESTIGATION

A review of the above noted Locate Ticket revealed the Excavator excavated within the above noted Incident Location

13 days post the expiration of said Locate Ticket (See the Locate Ticket Summary above).

On 11/12/19 the Excavator, Taylor Brothers Holding's Office Manager Laura Taylor (859-356-5066), stated that she has no knowledge of this incident and would make contact this afternoon after researching.

On 11/13/19 a follow up call to Ms. Taylor resulted in Ms. Taylor stating that she has not been able to address the case with the authorizing authority and would call on 11/14/19 with an answer.

On 11/14/19 the President of Taylor Brothers Holding Robert "Digger" Taylor stated that he would provide supporting documentation, via email, regarding this case.

On 11/27/19 a message was left with Matt Taylor of Taylor Brothers Holding to have Mr. R. Taylor call regarding no email received.

On 12/02/19 R. Taylor left a message stating he was collecting the supporting documentation and would email it when obtained.

On 12/13/19 a follow up call was made to Mr. R. Taylor and he advised he would have the documentation sent by 12/20/19.

On 01/10 & 15/20 a message (office # 859-356-5066) was left for R. Taylor.

On 01/20/20 Mr. R. Taylor provided a letter, calendar, USIC Ticket Status Notification tickets: 1909170471, 1908281778, 1908281773, 1907260801, 1907031433, 1906170521, 1903191277 & 1902281304, tickets@kentucky811.org tickets: 1911121159, 1909170471 & 2001021664 and map of the incident location. Mr. R. Taylor stated in his letter that several Locate Tickets were obtained for this incident location. Mr. R. Taylor stated that on 07/30/19 the gas line in question was reported by Duke Energy's locate contractor (AI) to be abandoned and did not go past the pavement. Mr. R. Taylor stated that the locator stated that he performed all other locates when Duke's sub-contractor removed the gas line for Duke. Mr. R. Taylor stated that the previous times this site was located the gas line was never locate where the damage occurred. Mr. R. Taylor stated that even if Taylor Brothers were excavating on a current locate ticket the line would have not been located and the end result would have been the same. Mr. R. Taylor stated that the calendar represents 14 dates locate tickets were obtained. Mr. R. Taylor stated that the USIC Status Notifications and tickets@kentucky811.org indicate locates were obtained. Mr. Taylor stated that the map represents the approximant location where the damage occurred and no locate markings were ever placed past the existing edge of the black top and AI with USCS (sic) on 07/20/19 reported that the gas main was abandoned.

Mr. R. Taylor's response and attachments are include in Attachment 3.

On 01/23/20 a request for information was made to the Operator, Duke's Laura Mate, and she provided an aerial photograph of the incident location. Ms. Mate stated in her email, The gas main was scheduled to be abandoned on 8/29/2019, but it had not been abandoned yet. Below is a screenshot from our mapping system. The gray line shows the line that is now abandoned and the red circle is the location of the damage when it was still active. Taylor Brother's locate ticket, 1907260801 was called in on 7/26/2019 and had expired at the time of the damage. That should be all you need to find them in violation of the dig law. The aerial photograph provided by Ms. Mate indicates a different incident location compared to the map (See Attachment 3) provided by Mr. R. Taylor. In light of Ms. Mate's email additional information was requested.

The emails to / from Ms. Mate and photograph are include as Attachment 4.

On 02/10/20 a follow-up email to Ms. Mate regarding the email sent on 01/23/20 resulted in a response from Ms. Mate on 02/11/20. Ms. Mate stated this case was forwarded to Missy Vaughan and Ms. Vaughan is still investigating (See Attachment 4).

On 03/06/20 a follow-up email to Ms. Mate and Ms. Vaughan regarding the email sent 01/23/20 was sent and Ms. Mate stated she emailed the individual investigating yesterday and was expecting an answer soon.

On 03/10/20 Duke's Pipeline Integrity Manager Jim Collins stated in an email that USIC Charles Walters responded to staff's email dated 02/23/20 (See Attachment 4) as follows. *Jim, our tech does not recall stating that the main had been abandoned in July. I know that particular section of main was going to be abandoned but evidently had not been prior to the damage. Our notes on the damage ticket on 8/28 state KS was on site after the damage to abandon the main. Our damage report show that all markings in the area were destroyed and Taylor Brothers were digging on an expired ticket, per KY dig law (sic).* 

Mr. Collin's email is include as Attachment 5.

On 03/16/20 Mr. Collins, provided, via email, the following:

- Project Resource Group (PRG) Recovery Notes:
  - 02/06/2020 "The only mistake we made was my office failed to renew our dig tickets in the correct time frame and I have since put a program in place to prevent this from happening again. Thank you, Robert (Digger) Taylor II" \*\*\* I emailed back asking if he can share the tickets that show a "clear" response for our file".
  - O2/06/2020 "EMAIL FROM DIGGER Yes, we had that area located several times prior to that day and every time it was located it was marked clear, the technician who located it even reviewed it on his computer with my site superintendent and told him that area was clear and that gas main had been removed. The truth was that the company was on site that day and the following day to remove it and they came over and did what they were scheduled to do anyways and then want to charge us and fine us. [...] "
  - 01/21/2020 "spoke to Digger he sd that he has been disputing this with the PSC he sd they are trying to fine him 2k and if he admits to any part of this he automatically has to pay them he sd that the line was scheduled to come out the following day and that Duke already had equipment on site he sd that the locator never marked the line correctly on 7 previous tickets he admits they made the mistake of not having a valid ticket but still feels like he's getting beat up on all sides told him I will talk to" (sic).
- Locate Tickets: 1907260801, 1902281304, 1903191277, 1907031433 & 1906170521 indicating all were marked and all said tickets were determined to be invalid/expired see Locate Ticket Summery above.
- "Claim Support Package"- PRG Invoice, PRG Damage Investigation Findings, Locate Ticket 907260801, and photographs of the damage site. The Invoice indicates Taylor Brothers Excavating was billed for the damages totaling 1,997.52 and a gas loss occurred. Note: No evidence was provided the Invoice was paid. PRG Damage Investigation Findings, Locate Ticket 907260801and photographs indicating Taylor Brothers Excavating was operating on an expired Locate Ticket (See Locate Ticket Summery above).
- PRG Photographs dated: 08/28/19 indicating the damage site and 07/30/19 confirming Locate Ticket ...0801 was marked on that date.

Mr. Collin's email and PRG Recovery Notes are include as Attachment 6.

Locate Tickets are include as Attachment 7.

Claim Support Package is include as Attachment 8.

PRG Photographs are included as Attachment 9.

On 03/18/19 Mr. R. Taylor was informed of his options and that a \$2,000.00 Demand Letter was forthcoming.

#### VIOLATION

KRS 367.4911 (2) - Locate requests are valid for twenty-one (21) calendar days from the day of the initial request.

# of Previous Offences					
Excavator	Last Offence Incident Date	Last Offence Incident #			
2 <sup>nd</sup>	4/11/2019	31509			

Attachment 1

# Gas Excavation Damage Report

# Duke Energy Kentucky, Inc.

Submitted 9/16/2019 Incident ID: 32006

Set back to Edit Staff Edit

Print (PDFForm.aspx?Rpt=GasInvestigation&IG=32006)

## Reported By:

Name:

Laura Mate

Phone:

(513) 287-2594

Email:

Laura.Mate@duke-energy.com

## Gas Line Incident Occured:

Date

8/28/2019

Time:

5:40 PM

#### Details:

Reported Date:

9/16/2019 8:46 AM

#### Incident Location Address:

Location:

2344 Amsterdam Rd. Madonna Manor

Address:

2344 Amsterdam Rd

City:

Villa Hills

State:

KY

County:

Confirm Code:

Kenton

Zip:

41017

Number of Customers out:

0

Locate Request Ticket No.:

1907260801

Excavator:

Contractor

#### **Excavator Address:**

First Name:

Laura

Last Name:

Taylor

Organization ID:

Company

Taylor Brothers Inc

Phone:

859-743-0009

Email:

LAURA@TAYLORBROS-INC.COM

Address:

3769 Madison Pike

City: State: Fort Mitchell

Zip:

41017

Confirm Code:

**Excavation Damage:** 

One Call notification practices not

Description of Incident Gas main damaged by backhoe.

Summary Information

9/16/2019

Full details such as the cause

A backhoe operated by Taylor Brothers Excavating struck a two-inch underground plastic curb to meter gas service owned by Duke Energy. Locate marks were not present on site, and there was no valid locate request at the time of the incident. Taylor Brothers Excavating failed to

renew their locate ticket and operated on an expired locate ticket.

2" plastic gas main damaged. Gas main was scheduled to be abandoned the following day, but was still active at time of damage. Extent of the damage

Cost of the damage Steps taken to prevent

re-occurance Amount billed to excavator

\$436.00

\$436.00

Attachment 2

Ticket: 1907260801 Date: 07/26/2019 Time: 11:57 Oper: LWILLIAMS Chan:000

State: KY Cnty: KENTON City: VILLA HILLS

Subdivision:

Address:

Street : MADONNA MNR Cross 1 : AMSTERDAM RD

Location: FROM THE ABOVE INTERSECTION, TRAVEL NORTHWEST APPROX 1400 FEET TO DEAD END/ ROUND A BOUT - LOCATE 400 FEET EAST AND 400 FEET WEST OF THE DEAD END/ ROUND A BOUT - TO INCLUDE EXTENDING 800 FEET NORTH FOR THAT ENTIRE LOCATE

DISTANCE

Boundary: n 39.072124 s 39.068294 w = 84.592006e - 84.586820

Work type : INSTALLING UTILITIES AND SITE WORK

Done for : RYAN COMPANIES

Start date: 07/30/2019 Time: 12:15 Hours notice: 96/48 Priority: NORM

Ug/Oh/Both: U Blasting: NO Emergency: N

Duration : N/A Depth: 12 FEET

Company: TAYLOR BROTHERS EXCAVATING Type: CONT

Co addr : 3769 OLD KY 17

City : FT MITCHELL State: KY Zip: 41017 Caller: LAURA TAYLOR Phone: (859)356-5066

Contact : MATT TAYLOR - CELL Phone:

Mobile : (859)743-0009 Fax : (859)356-7612 Email : LAURA@TAYLORBROS-INC.COM

Submitted date: 07/26/2019 Time: 11:57 Members: 0122 0130 0194 0416 0516

Ticket: 1902281304 Date: 02/28/2019 Time: 14:50 Oper: LPORTER Chan:000

State: KY Cnty: KENTON City: VILLA HILLS

Subdivision:

Address:

Street : MADONNA MNR Cross 1 : AMSTERDAM RD

Location: FROM ABOVE INTERSECTION - - - GO NORTHWEST 1400 FEET TO DEAD END - -

LOCATE 800 FOOT BY 800 FOOT AREA IN GRASSY AREA

:

Boundary: n 39.073314 s 39.068235 w -84.592520 e -84.584814

Work type : INSTALL UTILITIES AND SITE WORK

Done for : RYAN COMPANIES

Start date: 03/04/2019 Time: 15:00 Hours notice: 96/48 Priority: NORM

Ug/Oh/Both: U Blasting: NO Emergency: N

Duration : N/A Depth: 12 FEET

Company: TAYLOR BROTHERS EXCAVATING Type: CONT

Co addr : 3769 OLD KY 17

City : FT MITCHELL State: KY Zip: 41017
Caller : DIGGER TAYLOR Phone: (859)356-5066

Contact : MATT TAYLOR - CELL Phone:

Mobile : (859)743-0009 Fax : (859)356-7612

Email : LAURA@TAYLORBROS-INC.COM

Submitted date: 02/28/2019 Time: 14:50 Members: 0122 0130 0194 0416 0516

Ticket: 1903191277 Date: 03/19/2019 Time: 13:20 Oper: LFRANKLIN Chan:000

State: KY Cnty: KENTON City: VILLA HILLS

Subdivision:

Address :

Street : MADONNA MNR Cross 1 : AMSTERDAM RD

Location: FROM ABOVE INTERSECTION - - - TRAVEL NORTHWEST 1400 FEET TO DEAD END

- - LOCATE 800 FEET BY 800 FEET

:

Boundary: n 39.073314 s 39.068235 w -84.592520 e -84.584814

Work type : INSTALL UTILITIES AND SITE WORK

Done for : RYAN COMPANIES

Start date: 03/21/2019 Time: 13:30 Hours notice: 48/48 Priority: NORM

Ug/Oh/Both: U Blasting: NO Emergency: N

Duration : N/A Depth: 12 FEET

Company : TAYLOR BROTHERS EXCAVATING Type: CONT

Co addr : 3769 OLD KY 17

City : FT MITCHELL State: KY Zip: 41017
Caller : LAURA TAYLOR Phone: (859)356-5066

Contact : MATT TAYLOR - CELL Phone:

Mobile : (859)743-0009 Fax : (859)356-7612

Email : LAURA@TAYLORBROS-INC.COM

Submitted date: 03/19/2019 Time: 13:20 Members: 0122 0130 0194 0416 0516

Ticket: 1906170521 Date: 06/17/2019 Time: 09:06 Oper: TCARNEY Chan:000

State: KY Cnty: KENTON City: VILLA HILLS

Subdivision:

Address:

Street : MADONNA MNR Cross 1 : AMSTERDAM RD

Location: FROM THE ABOVE INTERSECTION, TRAVEL NORTHWEST APPROX 1400 FEET TO DEAD

END -- LOCATE 800 FEET BY 800 FEET

:

Boundary: n 39.072208 s 39.068025 w -84.593040 e -84.587282

Work type : INSTALLING UTILITIES AND SITE WORK

Done for : RYAN COMPANIES

Start date: 06/19/2019 Time: 09:15 Hours notice: 48/48 Priority: NORM

Ug/Oh/Both: U Blasting: NO Emergency: N

Duration : N/A Depth: 12 FEET

Company: TAYLOR BROTHERS EXCAVATING Type: CONT

Co addr : 3769 OLD KY 17

City : FT MITCHELL State: KY Zip: 41017
Caller : LAURA TAYLOR Phone: (859)356-5066

Contact : MATT TAYLOR - CELL Phone:

Mobile : (859)743-0009 Fax : (859)356-7612

Email : LAURA@TAYLORBROS-INC.COM

Submitted date: 06/17/2019 Time: 09:06 Members: 0122 0130 0194 0416 0516

Ticket: 1907031433 Date: 07/03/2019 Time: 13:14 Oper: SGAETA Chan:000

State: KY Cnty: KENTON City: VILLA HILLS

Subdivision:

Address:

Street : MADONNA MNR Cross 1 : AMSTERDAM RD

Location: FROM THE ABOVE INTERSECTION, TRAVEL NORTHWEST APPROX 1400 FEET TO DEAD END/ ROUND A BOUT - LOCATE 400 FEET EAST AND 400 FEET WEST OF THE DEAD END/ ROUND A BOUT - TO INCLUDE EXTENDING 800 FEET NORTH FOR THAT ENTIRE LOCATE

DISTANCE

Boundary: n 39.072124 s 39.068294 w -84.592006 e -84.586820

Work type : INSTALLING UTILITIES AND SITE WORK

Done for : RYAN COMPANIES

Start date: 07/08/2019 Time: 13:30 Hours notice: 120/48 Priority: NORM

Ug/Oh/Both: U Blasting: NO Emergency: N

Duration : N/A Depth: 12 FEET

Company: TAYLOR BROTHERS EXCAVATING Type: CONT

Co addr : 3769 OLD KY 17

City : FT MITCHELL State: KY Zip: 41017 Caller: LAURA TAYLOR Phone: (859)356-5066

Contact : MATT TAYLOR - CELL Phone:

Mobile : (859)743-0009

Fax : (859)356-7612 Email : LAURA@TAYLORBROS-INC.COM

Submitted date: 07/03/2019 Time: 13:14 Members: 0122 0130 0194 0416 0516

#### DAMAGE SEE REMARKS

Ticket: 1908281773 Date: 08/28/2019 Time: 17:15 Oper: JCARTER Chan:000

State: KY Cnty: KENTON City: VILLA HILLS

Subdivision:

Address:

Street : MADONNA MNR Cross 1 : AMSTERDAM RD

Location: FROM THE ABOVE INTERSECTION, TRAVEL NORTHWEST APPROX 1400 FEET TO DEAD END/ ROUND A BOUT - LOCATE 400 FEET EAST AND 400 FEET WEST OF THE DEAD END/ ROUND A BOUT - TO INCLUDE EXTENDING 800 FEET NORTH FOR THAT ENTIRE LOCATE DISTANCE

Boundary: n 39.072124 s 39.068294 w - 84.592006e -84.586820

Work type : INSTALLING UTILITIES AND SITE WORK

Done for : RYAN COMPANIES

Start date: 08/28/2019 Time: 17:15 Hours notice: 0/0 Priority: EMER

Ug/Oh/Both: U Blasting: NO Emergency: Y

Duration : N/A Depth: 12 FEET

Company: TAYLOR BROTHERS EXCAVATING Type: CONT

Co addr : 3769 OLD KY 17

City : FT MITCHELL State: KY Zip: 41017 Caller: LAURA TAYLOR Phone: (859)356-5066

Contact : MATT TAYLOR - CELL Phone:

Mobile : (859)743-0009

Fax : (859)356-7612 Email : LAURA@TAYLORBROS-INC.COM

Remarks : DUKE GAS LINE DAMAGED - DIGGING NORTH OF WHERE ROUND ABOUT ENDS -SOME CREW ON SITE - SITE CONTACT IS MATT TAYLOR AT 859-743-0009 - HAS NOTIFIED DUKE - DIGGING ON TICKET 1907260801

Submitted date: 08/28/2019 Time: 17:15 Members: 0122 0130 0194 0416 0516

#### RETRANSMIT SEE REMARKS

Ticket: 1908281773 Date: 08/28/2019 Time: 17:29 Oper: JCARTER Chan:000 Old Tkt: 1908281773 Date: 08/28/2019 Time: 17:15 Oper: JCARTER Rev: 00A

State: KY Cnty: KENTON City: VILLA HILLS Subdivision:

Address:

Street : MADONNA MNR Cross 1 : AMSTERDAM RD

Location: FROM THE ABOVE INTERSECTION, TRAVEL NORTHWEST APPROX 1400 FEET TO DEAD

END/ ROUND A BOUT - LOCATE 400 FEET EAST AND 400 FEET WEST OF THE DEAD END/ ROUND A BOUT - TO INCLUDE EXTENDING 800 FEET NORTH FOR THAT ENTIRE LOCATE

DISTANCE

:

Boundary: n 39.072124 s 39.068294 w -84.592006 e -84.586820

Work type : INSTALLING UTILITIES AND SITE WORK

Done for : RYAN COMPANIES

Start date: 08/28/2019 Time: 17:15 Hours notice: 0/0 Priority: EMER

Ug/Oh/Both: U Blasting: NO Emergency: Y

Duration: N/A Depth: 12 FEET

Company: TAYLOR BROTHERS EXCAVATING Type: CONT

Co addr : 3769 OLD KY 17

City : FT MITCHELL State: KY Zip: 41017
Caller : LAURA TAYLOR Phone: (859)356-5066

Contact : MATT TAYLOR - CELL Phone:

Mobile : (859)743-0009 Fax : (859)356-7612

Email : LAURA@TAYLORBROS-INC.COM

Remarks : RETRANSMIT - ROBERT TAYLOR CALLED THIS TICKET IN

DUKE GAS LINE DAMAGED - DIGGING NORTH OF WHERE ROUND ABOUT ENDS - SOME CREW ON SITE - SITE CONTACT IS MATT TAYLOR AT 859-743-0009 - HAS NOTIFIED DUKE - DIGGING ON TICKET 1907260801

Submitted date: 08/28/2019 Time: 17:29 Members: 0122 0130 0194 0416 0516

Ticket: 1908281778 Date: 08/28/2019 Time: 17:21 Oper: JCARTER Chan:000

State: KY Cnty: KENTON City: VILLA HILLS

Subdivision:

Address:

Street : MADONNA MNR Cross 1 : AMSTERDAM RD

Location: FROM THE ABOVE INTERSECTION, TRAVEL NORTHWEST APPROX 1400 FEET TO DEAD END/ ROUND A BOUT - LOCATE 400 FEET EAST AND 400 FEET WEST OF THE DEAD END/

ROUND A BOUT - TO INCLUDE EXTENDING 800 FEET NORTH FOR THAT ENTIRE LOCATE

DISTANCE

Boundary: n 39.072124 s 39.068294 w -84.592006 e -84.586820

Work type : INSTALLING UTILITIES AND SITE WORK

Done for : RYAN COMPANIES

Start date: 08/30/2019 Time: 17:30 Hours notice: 48/48 Priority: NORM

Ug/Oh/Both: U Blasting: NO Emergency: N

Duration : N/A Depth: 12 FEET

Company: TAYLOR BROTHERS EXCAVATING Type: CONT

Co addr : 3769 OLD KY 17

City : FT MITCHELL State: KY Zip: 41017 Caller: LAURA TAYLOR Phone: (859)356-5066

Contact : MATT TAYLOR - CELL Phone:

Mobile : (859)743-0009 Fax : (859)356-7612 Email : I.AIIDAGE

: LAURA@TAYLORBROS-INC.COM

Submitted date: 08/28/2019 Time: 17:21 Members: 0122 0130 0194 0416 0516

#### RETRANSMIT SEE REMARKS

Ticket: 1908281778 Date: 08/28/2019 Time: 17:31 Oper: JCARTER Chan:000 Old Tkt: 1908281778 Date: 08/28/2019 Time: 17:21 Oper: JCARTER Rev: 00A

State: KY Cnty: KENTON City: VILLA HILLS Subdivision:

Address :

Street : MADONNA MNR Cross 1 : AMSTERDAM RD

Location: FROM THE ABOVE INTERSECTION, TRAVEL NORTHWEST APPROX 1400 FEET TO DEAD END/ ROUND A BOUT - LOCATE 400 FEET EAST AND 400 FEET WEST OF THE DEAD END/ ROUND A BOUT - TO INCLUDE EXTENDING 800 FEET NORTH FOR THAT ENTIRE LOCATE

DISTANCE

:

Boundary: n 39.072124 s 39.068294 w -84.592006 e -84.586820

Work type : INSTALLING UTILITIES AND SITE WORK

Done for : RYAN COMPANIES

Start date: 08/30/2019 Time: 17:30 Hours notice: 47/47 Priority: NORM

Ug/Oh/Both: U Blasting: NO Emergency: N

Duration : N/A Depth: 12 FEET

Company: TAYLOR BROTHERS EXCAVATING Type: CONT

Co addr : 3769 OLD KY 17

City : FT MITCHELL State: KY Zip: 41017
Caller : LAURA TAYLOR Phone: (859)356-5066

Contact : MATT TAYLOR - CELL Phone:

Mobile : (859)743-0009 Fax : (859)356-7612

Email : LAURA@TAYLORBROS-INC.COM

Remarks : RETRANSMIT - ROBERT TAYLOR CALLED THIS TICKET IN

:

Submitted date: 08/28/2019 Time: 17:31 Members: 0122 0130 0194 0416 0516

Ticket: 1909170471 Date: 09/17/2019 Time: 08:44 Oper: MEBERLE Chan:000

State: KY Cnty: KENTON City: VILLA HILLS

Subdivision:

Address :

Street : MADONNA MNR Cross 1 : AMSTERDAM RD

Location: FROM THE ABOVE INTERSECTION, TRAVEL NORTHWEST APPROX 1400 FEET TO DEAD END/ ROUND A BOUT - LOCATE 400 FEET EAST AND 400 FEET WEST OF THE DEAD END/ ROUND A BOUT - TO INCLUDE EXTENDING 800 FEET NORTH FOR THAT ENTIRE LOCATE DISTANCE

Boundary: n 39.072124 s 39.068294 w - 84.592006 = -84.586820

Work type : INSTALLING UTILITIES AND SITE WORK

Done for : RYAN COMPANIES

Start date: 09/19/2019 Time: 09:00 Hours notice: 48/48 Priority: NORM

Ug/Oh/Both: U Blasting: NO Emergency: N

Duration : N/A Depth: 12 FEET

Company: TAYLOR BROTHERS EXCAVATING Type: CONT

Co addr : 3769 OLD KY 17

City : FT MITCHELL State: KY Zip: 41017 Caller : CORA GROGAN Phone: (859)356-5066

Contact : MATT TAYLOR - CELL Phone:

Mobile : (859)743-0009

Fax : (859)356-7612 Email : LAURA@TAYLORBROS-INC.COM

Submitted date: 09/17/2019 Time: 08:44 Members: 0122 0130 0194 0416 0516

Ticket: 1911121159 Date: 11/12/2019 Time: 15:13 Oper: AHUNTER Chan:000

State: KY Cnty: KENTON City: VILLA HILLS

Subdivision:

Address :

Street : MADONNA MNR Cross 1: AMSTERDAM RD

Location: FROM THE ABOVE INTERSECTION, TRAVEL NORTHWEST APPROX 1400 FEET TO DEAD END/ ROUND A BOUT - LOCATE 400 FEET EAST AND 400 FEET WEST OF THE DEAD END/ ROUND A BOUT - TO INCLUDE EXTENDING 800 FEET NORTH FOR THAT ENTIRE LOCATE

DISTANCE

Boundary: n 39.072124  $s 39.068294 \quad w -84.592006 \quad e -84.586820$ 

Work type : INSTALLING UTILITIES AND SITE WORK

Done for : RYAN COMPANIES

Start date: 11/14/2019 Time: 15:30 Hours notice: 48/48 Priority: NORM

Ug/Oh/Both: U Blasting: NO Emergency: N

Duration : N/A Depth: 12 FEET

Company: TAYLOR BROTHERS EXCAVATING Type: CONT

Co addr : 3769 OLD KY 17

City : FT MITCHELL State: KY Zip: 41017 Caller: CORA GROGAN Phone: (859)356-5066

Contact : MATT TAYLOR - CELL Phone:

Fax : (859)356-7612 Email : LAMPAGE. Mobile : (859)743-0009

: LAURA@TAYLORBROS-INC.COM

Submitted date: 11/12/2019 Time: 15:13 Members: 0122 0130 0194 0416 0516 Attachment 3

### **KY Public Service Commission**

Mr. Eric Tout,

I am writing this letter on behalf of Taylor Brothers Inc. to explain how the gas line located at 2344 Amsterdam Road Villa Hills, KY 41017 was damaged on Wednesday 08/28/2019. We were working on a site that we had been working off and on since March of 2019' and as you can see have had many DIG tickets called in. On the day of 08/28/19 my superintendent Matt Taylor called in to let us know that a gas line had been encountered and damaged and to verify that our DIG locates were up to date. At this time he was informed that our DIG tickets had expired and we called them in. Once Duke Energy and their sub-contractor had repaired (abandoned) the line, Matt called me to let me know the circumstances. He informed me that the reason he was excavating in this area without confirming that the DIG tickets were valid was because he was told and shown on the computer screen of the locator (AI) the last time it was located on Tuesday 07/30/19 that the gas line in question was abandoned and did not go past the end of the pavement. The locator also informed Matt that he had performed all the other locates when the sub-contractor for Duke Energy was there to remove the line in question. I would also add that the previous times we had this site located as you can see on the attached calendar the gas line in question was never located.

Because of the above information and the previous times that the job site was located we believed that the area in question was clear. It is our belief that even if we would have been excavating on a current DIG ticket that the line in question would not have been located and that the end result would have been the same. We are happy to answer any more questions that you might have in regards to this claim. My contact information is cell #859-393-0030 office # 859-356-5066 and email <a href="mailto:digger@taylorbros-inc.com">digger@taylorbros-inc.com</a>.

Ha Zup

Thanks,

Robert "Digger" Taylor II

# 2019

		, le	anua	rv						Fe	brua	arv						n	larc	h			
Su	М	Tu	W	Th	F	Sa		Su	M	Tu	W	Th	F	Sa		Su	M	Tu	W	Th	F	Sa	
00	101	1	2	3	4	5		00	141	1 4			1	2		00		7 4			1	2	
6	7	8	9	10	11	12		3	4	5	6	7	8	9		3	4	5	6	7	8	9	
13	14	15	16	17	18	19		10	11	12	13	14	15	16		10	11	12	13	14	15	16	
20	21	22	23	24	25	26		17	18	19	20	21	22	23		17	18	19	20	21	22	23	
27	28	29	30	31	20	20		24	25	26	27	28				24	25	26	27	28	29	30	
21	20	20	30	01								20				31		1	A /	20	2-4	00	
				N	0	٥٥	RK	0	N	51	12	-			-								
			Apri	1							May							1.	June				
Su	M	Tu	W	Th	F	Sa		Su	M	Tu	W	Th	F	Sa		Su	M	Tu	W	Th	F	Sa	
	1	2	3	4	5	6					1	2	3	4								1	
7	8	9	10	11	12	13		5	6	7	8	9	10	11		2	3	4	5	6	7	8	
14	15	16	17	18	19	20		12	13	14	15	16	17	18		9	10	11	12	13	14	15	
21	22	23	24	25	26	27		19	20	21	22	23	24	25		16	17	18	19	20	21	22	
28	29	30						26	27	28	29	30	31			23	24	25	26	27	28	29	
																30							
-																							
			July	1						A	ugu	st						Sep	otem	ber			
Su	M	Tu	July W	Th	F	Sa		Su	M	Tu	W	St Th	F	Sa		Su	M	Sep	v W	Th	F	Sa	
6	M 1	Tu .			5	Sa 6		Su	M				F 2	3		Su 1	M 2			Th <b>5</b>	F 6	Sa 7	
Su 7	1 8	2	W	Th	5 12	6 13		Su 4	5	Tu 6	7	Th 1 8	2	3 10		1	2	Tu 3 10	W 4 11	Th 5			
7	1 8 15	2 9 16	W 3 10 17	Th 4 11 18	5 12 19	6		4	5 12	6 13	7 14	Th 1 8 15	2 9 16	3 10 17		1 8 15	9 16	Tu 3 10	W 4 11 18	Th 5 12 19	6 13 20	7 14 21	
7 14 21	1 8 15 22	2	3 10 17 24	Th 4 11	5 12	6 13		4 11 18	5 12 19	6 13 20	7 14 21	Th 1 8 15 22	2 9 16 23	3 10 17 24		1 8 15 22	2 9 16 23	Tu 3 10	W 4 11	Th 5	6 13	7 14	
7	1 8 15	2 9 16	W 3 10 17	Th 4 11 18	5 12 19	6 13 20		4	5 12	6 13	7 14	Th 1 8 15	2 9 16	3 10 17		1 8 15	9 16	Tu 3 10	W 4 11 18	Th 5 12 19	6 13 20	7 14 21	
7 14 21	1 8 15 22	9 16 23	3 10 17 24	Th 4 11 18	5 12 19	6 13 20		4 11 18	5 12 19	6 13 20	7 14 21	Th 1 8 15 22	2 9 16 23	3 10 17 24		1 8 15 22	2 9 16 23	Tu 3 10	W 4 11 18	Th 5 12 19	6 13 20	7 14 21	
7 14 21	1 8 15 22	9 16 23 30	3 10 17 24 31	Th 4 11 18 25	5 12 19	6 13 20		4 11 18	5 12 19	6 13 20 27	7 14 21 28	Th 1 8 15 22 29	2 9 16 23	3 10 17 24		1 8 15 22	2 9 16 23	Tu 3 10 17 24	W 4 11 18 (25	Th 5 12 19 26	6 13 20	7 14 21	
7 14 21 28	1 8 15 22 29	9 16 23 30	3 10 17 24 31	Th 4 11 18 25	5 12 19 26	6 13 20 27		4 11 18 25	5 12 19 26	6 13 20 27	7 14 21 28	Th 1 8 15 22 29	9 16 23 30	3 10 17 24 31		1 8 15 22 29	2 9 16 23 30	Tu 3 10 17 24	W 4 11 18 (25 cem	7h 5 12 19 26 ber	6 13 20 27	7 14 21 28	
7 14 21	1 8 15 22	2 9 16 23 30	3 10 17 24 31	Th 4 11 18 25 er Th	5 12 19 26	6 13 20 27		4 11 18	5 12 19	6 13 20 27	7 14 21 28	Th 1 8 15 22 29	2 9 16 23 30	3 10 17 24 31		1 8 15 22 29	2 9 16 23 30	Tu 3 10 17 24 De Tu	W 4 11 18 25 cem	7h 5 12 19 26 ber Th	6 13 20 27	7 14 21 28	
7 14 21 28 Su	1 8 15 22 29	2 9 16 23 30 Tu 1	3 10 17 24 31 Ctob	Th 4 11 18 25 er Th 3	5 12 19 26	6 13 20 27 Sa 5		4 11 18 25	5 12 19 26	6 13 20 27	7 14 21 28 Vem	Th 1 8 15 22 29 ber Th	2 9 16 23 30	3 10 17 24 31		1 8 15 22 29 Su 1	2 9 16 23 30	Tu 3 10 17 24 De Tu 3	W 4 11 18 (25 cem) W 4	7h 5 12 19 26 ber 7h 5	6 13 20 27	7 14 21 28 Sa 7	
7 14 21 28 Su	1 8 15 22 29	2 9 16 23 30 Tu 1 8		Th  11 18 25  er Th 3 10	5 12 19 26	6 13 20 27 Sa 5 12		4 11 18 25 Su	5 12 19 26 M	6 13 20 27 No	7 14 21 28 vem	Th 1 8 15 22 29 ber Th	2 9 16 23 30	3 10 17 24 31 Sa 2		1 8 15 22 29 Su 1 8	2 9 16 23 30 M 2 9	Tu 3 10 17 24 De Tu 3 10	W 4 11 18 25 Cem W 4 11	5 12 19 26 ber Th 5	6 13 20 27	7 14 21 28 Sa 7 14	
7 14 21 28 Su 6 13	1 8 15 22 29	2 9 16 23 30 Tu 1 8 15		Th 4 11 18 25 er Th 3 10 17	5 12 19 26 F 4 11	6 13 20 27 Sa 5 12 19		4 11 18 25 Su 3 10	5 12 19 26 M	6 13 20 27 No Tu	7 14 21 28 Vem W	Th 1 8 15 22 29 ber Th 7 14	2 9 16 23 30 F 1 8 15	3 10 17 24 31 Sa 2 9 16		1 8 15 22 29 Su 1 8 15	2 9 16 23 30 M 2 9 16	Tu 3 10 17 24 De Tu 3 10 17	W 4 11 18 25 Cem W 4 11 18 (	Th 5 12 19 26 ber Th 5 12 19	6 13 20 27 F 6 13 20	7 14 21 28 Sa 7 14 21	
7 14 21 28 Su 6 13 20	1 8 15 22 29 M	2 9 16 23 30 Tu 1 8 15 22	3 10 17 24 31 Ctob W 2 9 16 23	Th 4 11 18 25 er Th 3 10 17 24	5 12 19 26	6 13 20 27 Sa 5 12		4 11 18 25 Su 3 10	5 12 19 26 M	6 13 20 27 No Tu	7 14 21 28 Vem W	Th 1 8 15 22 29 ber Th 7 14 21	2 9 16 23 30 F 1 8 15 22	3 10 17 24 31 Sa 2 9 16 23		1 8 15 22 29 Su 1 8 15	2 9 16 23 30 M 2 9 16 23	Tu 3 10 17 24 De Tu 3 10 17 24	W 4 11 18 25 Cem W 4 11	5 12 19 26 ber Th 5	6 13 20 27	7 14 21 28 Sa 7 14	
7 14 21 28 Su 6 13	1 8 15 22 29	2 9 16 23 30 Tu 1 8 15		Th 4 11 18 25 er Th 3 10 17	5 12 19 26 F 4 11	6 13 20 27 Sa 5 12 19		4 11 18 25 Su 3 10	5 12 19 26 M	6 13 20 27 No Tu	7 14 21 28 Vem W	Th 1 8 15 22 29 ber Th 7 14	2 9 16 23 30 F 1 8 15	3 10 17 24 31 Sa 2 9 16		1 8 15 22 29 Su 1 8 15	2 9 16 23 30 M 2 9 16	Tu 3 10 17 24 De Tu 3 10 17	W 4 11 18 25 Cem W 4 11 18 (	Th 5 12 19 26 ber Th 5 12 19	6 13 20 27 F 6 13 20	7 14 21 28 Sa 7 14 21	

# Holidays & Observances

Jan 01	New Year's Day
Jan 21	Martin Luther King Day
Feb 05	Chinese New Year
Feb 12	Lincoln's Birthday
Feb 14	Valentine's Day
Feb 18	President's Day
Mar 06	Ash Wednesday
Mar 10	Daylight Saving (begin)
Mar 17	St. Patrick's Day
Mar 20	Vernal equinox (GMT)
Apr 01	April Fool's Day
Apr 20	Passover
Apr 21	Easter
Apr 24	Admin Assistants Day
May 06	Ramadan begins
and the second second	Mother's Day
May 27	Memorial Day
Jun 09	Pentecost
Jun 14	
Jun 16	Father's Day
Jun 21	June Solstice (GMT)
Jul 04	Independence Day
Sep 02	Labor Day
Sep 23	
Sep 30	Rosh Hashanah
Oct 14	Columbus Day
Oct 31	Halloween
Nov 03	Daylight Saving (end)
Nov 11	Veterans Day
Nov 28	Thanksgiving
Dec 22	Hanukkah begins
Dec 22	
Dec 25	Christmas Day
Dec 26	Kwanzaa begins
Dec 31	New Year's Eve



## **Ticket Status Notification**

To: TAYLOR BROTHERS EXCAVATING Fax: LAURA@TAYLORBROS-INC.COM

Below lists utilities that were statused by USIC. Please note there may be other Utilities which include private facilities that may be present in the work area and are NOT the responsibility of USIC to locate or mark.

You are receiving this notification because your contact information is listed on the above ticket from the One Call System. If you have any questions regarding this notification, please contact USIC at 1-800-762-0592.

**Ticket** 

Address

1909170471

MADONNA MNR, VILLA HILLS, KY

Utility Cincinnati Bell Telephone - KY	Locate Date / Time 09/19/19 06:17 AM	Status Not Marked	<b>Detail</b> Excavation Site Clear
Duke Energy Electric - KY	09/19/19 06:17 AM	Not Marked	Excavation Site Clear
Duke Energy Gas - KY	09/19/19 06:17 AM	Marked	Paint Only
Insight Kentucky Partners Bowling Green	09/19/19 06:17 AM	Not Marked	Excavation Site Clear

Stay Up-to-Date with Real-Time Access to USIC's assigned Tickets through our DigCheck Pro App. You will have the flexibility to see Open and Closed Tickets, Post Locate Photos, and Street Views! There is no cost to access our DigCheck Pro App.

Sign up by emaling

DigCheck@usicllc.com

and provide your

First Name:
Last Name:
Company Name:
Email Address:
State or States:
Phone Number:

You can download DigCheck Pro from Apple App Store or Google Play Store Now!



**Questions or Comments:** 

DigCheck@usicllc.com







# label:dig-tickets

# Compose

Uners		KUPI CONFRM 2019/11/12 #00000 19111211
Sent		
Drefts	1	tickets@kentucky811.org to me
BANKING		00000 KUPIa 11/12/2019 15:14:12 1911121159-00A NORM NEW (
Consultants	2	NORMAL NOTICE
Copiers-Printing-Pr.	4	Ticket: 1911121159 Date: 11/12/2019 Time: 15:13 Oper: AHUNTER Ch
Credit Applications		
Credit Card Proces	31	State: KY Cnty: KENTON City: VILLA HILLS Subdivision:
Customer Request		
DIG Tickets		Address:
DIG TICKETS	5	Street: MADONNA MNR Cross 1: AMSTERDAM RD
Call Ins		Location: FROM THE ABOVE INTERSECTION, TRAVEL NORTHWES
Marked		END/ ROUND A BOUT - LOCATE 400 FEET EAST AND 400 FEET WI ROUND A BOUT - TO INCLUDE EXTENDING 800 FEET NORTH FOR
Digger	2	DISTANCE
Employees		; B = 1 = 00.070404 = 00.000004 = 04.500000
		Boundary: n 39.072124 s 39.068294 w -84.592006 e -84.586820
Finances		Work type : INSTALLING UTILITIES AND SITE WORK
Hauling		Done for : RYAN COMPANIES
		Start date: 11/14/2019 Time: 15:30 Hours notice: 48/48 Priority: NORN
Health & Fitness	112	Ug/Oh/Both: U Blasting: NO Emergency: N
Hilltop Stone		Duration: N/A Depth: 12 FEET
INSURANCE	103	Company: TAYLOR BROTHERS EXCAVATING Type: CONT Co addr: 3769 OLD KY 17
LYKINS ENERGY		City : FT MITCHELL State: KY Zip: 41017
NKY Chamber	3	Caller: CORA GROGAN Phone: (859)356-5066 Contact: MATT TAYLOR - CELL Phone:
Ohio Cat	25	Mobile: (859)743-0009
Book Bur Bouchles		Fax : (859)356-7612
Past Due Payables	. 3	Email: LAURA@TAYLORBROS-INC.COM
Payroll	60	
Personal	150	Submitted date: 11/12/2019 Time: 15:13

Members: 0122 0130 0194 0416 0516

PREVAILING WAGE RAT...



Laura Taylor < laura@taylorbros-inc.com>

## KUPI CONFRM 2019/09/17 #00000 1909170471-00A NORM NEW

1 message

tickets@kentucky811.org <tickets@kentucky811.org>
To: laura@taylorbros-inc.com

Tue, Sep 17, 2019 at 8:47 AM

00000 KUPIa 09/17/2019 08:47:33 1909170471-00A NORM NEW GRID

NORMAL NOTICE

Ticket: 1909170471 Date: 09/17/2019 Time: 08:44 Oper: MEBERLE Chan:000

State: KY Cnty: KENTON City: VILLA HILLS

Subdivision:

Address:

Street: MADONNA MNR Cross 1: AMSTERDAM RD

Location: FROM THE ABOVE INTERSECTION, TRAVEL NORTHWEST APPROX 1400 FEET TO DEAD

END/ ROUND A BOUT - LOCATE 400 FEET EAST AND 400 FEET WEST OF THE DEAD END/ ROUND A BOUT - TO INCLUDE EXTENDING 800 FEET NORTH FOR THAT ENTIRE LOCATE

DISTANCE

Boundary: n 39.072124 s 39.068294 w -84.592006 e -84.586820

Work type: INSTALLING UTILITIES AND SITE WORK

Done for: RYAN COMPANIES

Start date: 09/19/2019 Time: 09:00 Hours notice: 48/48 Priority: NORM

Ug/Oh/Both: U Blasting: NO Emergency: N

Duration: N/A Depth: 12 FEET

Company: TAYLOR BROTHERS EXCAVATING Type: CONT

Co addr: 3769 OLD KY 17

City: FT MITCHELL State: KY Zip: 41017 Caller: CORA GROGAN Phone: (859)356-5066

Contact: MATT TAYLOR - CELL Phone:

Mobile: (859)743-0009 Fax: (859)356-7612

Email: LAURA@TAYLORBROS-INC.COM

Submitted date: 09/17/2019 Time: 08:44 Members: 0122 0130 0194 0416 0516



# **Ticket Status Notification**

To:

TAYLOR BROTHERS EXCAVATING

Fax:

LAURA@TAYLORBROS-INC.COM

Below lists utilities that were statused by USIC. Please note there may be other Utilities which include private facilities that may be present in the work area and are NOT the responsibility of USIC to locate or mark.

You are receiving this notification because your contact information is listed on the above ticket from the One Call System. If you have any questions regarding this notification, please contact USIC at 1-800-762-0592.

Ticket

Address

1908281778

MADONNA MNR, VILLA HILLS, KY

#1e93

Utility

Status

Detail

Cincinnati Bell Telephone - KY

Locate Date / Time 08/28/19 05:24 PM

Not Marked

**Excavation Site Clear** 

Duke Energy Electric - KY

08/28/19 05:24 PM

Not Marked

**Excavation Site Clear** 

Duke Energy Gas - KY

08/28/19 05:24 PM

Marked

Paint and Flag

Insight Kentucky Partners Bowling Green

08/28/19 05:24 PM

Not Marked

Excavation Site Clear

Stay Up-to-Date with Real-Time Access to USIC's assigned Tickets through our DigCheck Pro App. You will have the flexibility to see Open and Closed Tickets, Post Locate Photos, and Street Views! There is no cost to access our DigCheck Pro App.

Sign up by emaling

DigCheck@usicllc.com

and provide your

First Name: Last Name: Company Name: Email Address:

State or States: Phone Number:

You can download DigCheck Pro from Apple App Store or Google Play Store Now!



Questions or Comments:

DigCheck@usicllc.com

It's Free!





## **Ticket Status Notification**

To:

TAYLOR BROTHERS EXCAVATING

Fax:

LAURA@TAYLORBROS-INC.COM

Below lists utilities that were statused by USIC. Please note there may be other Utilities which include private facilities that may be present in the work area and are NOT the responsibility of USIC to locate or mark.

You are receiving this notification because your contact information is listed on the above ticket from the One Call System. If you have any questions regarding this notification, please contact USIC at 1-800-762-0592.

Ticket

Address

1908281773

MADONNA MNR, VILLA HILLS, KY

#1093

Utility

Cincinnati Bell Telephone - KY

Locate Date / Time

Status

Detail

08/28/19 05:25 PM

Not Marked

**Excavation Site Clear** 

Duke Energy Electric - KY

08/28/19 05:25 PM

Not Marked

**Excavation Site Clear** 

Duke Energy Gas - KY

08/28/19 05:25 PM

Marked

Paint and Flag

Insight Kentucky Partners Bowling Green

08/28/19 05:25 PM

Not Marked

**Excavation Site Clear** 

Stay Up-to-Date with Real-Time Access to USIC's assigned Tickets through our DigCheck Pro App. You will have the flexibility to see Open and Closed Tickets, Post Locate Photos, and Street Views! There is no cost to access our DigCheck Pro App.

Sign up by emaling

First Name:

Last Name:

Company Name:

Email Address:

State or States: Phone Number: DigCheck@usicllc.com

and provide your

You can download DigCheck Pro from Apple App Store or Google Play Store Now!



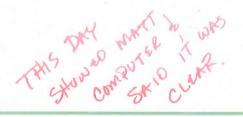
Questions or Comments:

DigCheck@usicllc.com

It's Free!







To: TAYLOR BROTHERS EXCAVATING Fax: LAURA@TAYLORBROS-INC.COM

Below lists utilities that were statused by USIC. Please note there may be other Utilities which include private facilities that may be present in the work area and are NOT the responsibility of USIC to locate or mark.

You are receiving this notification because your contact information is listed on the above ticket from the One Call System. If you have any questions regarding this notification, please contact USIC at 1-800-762-0592.

**Ticket** 

Address

1907260801

MADONNA MNR, VILLA HILLS, KY

Utility Cincinnati Bell Telephone - KY	Locate Date / Time 07/30/19 01:38 PM	Status Not Marked	<b>Detail</b> Excavation Site Clear
Duke Energy Electric - KY	07/30/19 01:38 PM	Not Marked	Excavation Site Clear
Duke Energy Gas - KY	07/30/19 01:38 PM	Marked	Paint Only
Insight Kentucky Partners Bowling Green	07/30/19 01:38 PM	Not Marked	Excavation Site Clear

Stay Up-to-Date with Real-Time Access to USIC's assigned Tickets through our DigCheck Pro App. You will have the flexibility to see Open and Closed Tickets, Post Locate Photos, and Street Views! There is no cost to access our DigCheck Pro App.

Sign up by emaling DigCheck@usicllc.comand provide your

First Name: Last Name: Company Name: Email Address: State or States: Phone Number:

You can download DigCheck Pro from Apple App Store or Google Play Store Now!

Questions or Comments:

DigCheck@usicllc.





To: TAYLOR BROTHERS EXCAVATING Fax: LAURA@TAYLORBROS-INC.COM

Below lists utilities that were statused by USIC. Please note there may be other Utilities which include private facilities that may be present in the work area and are NOT the responsibility of USIC to locate or mark.

You are receiving this notification because your contact information is listed on the above ticket from the One Call System. If you have any questions regarding this notification, please contact USIC at 1-800-762-0592.

**Ticket** 

Address

1907031433

MADONNA MNR, VILLA HILLS, KY

Utility Cincinnati Bell Telephone - KY	Locate Date / Time 07/7/19 06:31 AM	Status Not Marked	<b>Detail</b> Excavation Site Clear
Duke Energy Electric - KY	07/7/19 06:31 AM	Not Marked	Excavation Site Clear
Insight Kentucky Partners Bowling Green	07/7/19 06:31 AM	Not Marked	Excavation Site Clear

Stay Up-to-Date with Real-Time Access to USIC's assigned Tickets through our DigCheck Pro App. You will have the flexibility to see Open and Closed Tickets, Post Locate Photos, and Street Views! There is no cost to access our DigCheck Pro App.

Sign up by emaling

DigCheck@usicllc.comand provide your

First Name:
Last Name:
Company Name:
Email Address:
State or States:
Phone Number:

You can download DigCheck Pro from Apple App Store or Google Play Store Now! DigCheck Powered by USIC

Questions or Comments:

DigCheck@usicllc.





To: TAYLOR BROTHERS EXCAVATING Fax: LAURA@TAYLORBROS-INC.COM

Below lists utilities that were statused by USIC. Please note there may be other Utilities which include private facilities that may be present in the work area and are NOT the responsibility of USIC to locate or mark.

You are receiving this notification because your contact information is listed on the above ticket from the One Call System. If you have any questions regarding this notification, please contact USIC at 1-800-762-0592.

Ticket

Address

1906170521

MADONNA MNR, VILLA HILLS, KY

Utility Cincinnati Bell Telephone - KY	Locate Date / Time 06/19/19 03:14 PM	Status Not Marked	Detail Excavation Site Clear
Duke Energy Electric - KY	06/19/19 03:14 PM	Not Marked	Excavation Site Clear
Insight Kentucky Partners Bowling Green	06/19/19 03:14 PM	Not Marked	Excavation Site Clear

Stay Up-to-Date with Real-Time Access to USIC's assigned Tickets through our DigCheck Pro App. You will have the flexibility to see Open and Closed Tickets, Post Locate Photos, and Street Views! There is no cost to access our DigCheck Pro App.

Sign up by emaling

DigCheck@usicllc.comand provide your

First Name:
Last Name:
Company Name:
Email Address:
State or States:
Phone Number:

You can download DigCheck Pro from Apple App Store or Google Play Store Now! DigCheck Powered by USIC

Questions or Comments:

DigCheck@usicllc.







To: TAYLOR BROTHERS EXCAVATING
Fax: LAURA@TAYLORBROS-INC.COM

Below lists utilities that were statused by USIC. Please note there may be other Utilities which include private facilities that may be present in the work area and are NOT the responsibility of USIC to locate or mark.

You are receiving this notification because your contact information is listed on the above ticket from the One Call System. If you have any questions regarding this notification, please contact USIC at 1-800-762-0592.

**Ticket** 

Address

1903191277

MADONNA MNR, VILLA HILLS, KY

Utility Cincinnati Bell Telephone - KY	Locate Date / Time 03/19/19 03:48 PM	Status Not Marked	Detail Excavation Site Clear
Duke Energy Electric - KY	03/19/19 03:48 PM	Not Marked	Excavation Site Clear
Insight Kentucky Partners Bowling Green	03/19/19 03:48 PM	Not Marked	Excavation Site Clear

Stay Up-to-Date with Real-Time Access to USIC's assigned Tickets through our DigCheck Pro App. You will have the flexibility to see Open and Closed Tickets, Post Locate Photos, and Street Views! There is no cost to access our DigCheck Pro App.

Sign up by emaling

DigCheck@usicllc.comand provide your

First Name:
Last Name:
Company Name:
Email Address:
State or States:
Phone Number:

You can download DigCheck Pro from Apple App Store or Google Play Store Now!



Questions or Comments:

DigCheck@usicllc.





To: TAYLOR BROTHERS EXCAVATING

Fax: LAURA@TAYLORBROS-INC.COM

Below lists utilities that were statused by USIC. Please note there may be other Utilities which include private facilities that may be present in the work area and are NOT the responsibility of USIC to locate or mark.

You are receiving this notification because your contact information is listed on the above ticket from the One Call System. If you have any questions regarding this notification, please contact USIC at 1-800-762-0592.

Ticket

1902281304 MADONNA MNR, VILLA HILLS, KY

Address

Utility Locate Date / Time Status Detail

Cincinnati Bell Telephone - KY 03/4/19 01:20 PM Not Marked Excavation Site Clear

Duke Energy Electric - KY 03/4/19 01:20 PM Not Marked Excavation Site Clear

Insight Kentucky Partners Bowling Green 03/4/19 01:20 PM Not Marked Excavation Site Clear

Stay Up-to-Date with Real-Time Access to USIC's assigned Tickets through our DigCheck Pro App. You will have the flexibility to see Open and Closed Tickets, Post Locate Photos, and Street Views! There is no cost to access our DigCheck Pro App.

Sign up by emaling DigCheck@usicllc.comand provide your

First Name:
Last Name:
Company Name:
Email Address:
State or States:
Phone Number:

You can download DigCheck Pro from Apple App Store or Google Play Store Now!



Questions or Comments:

DigCheck@usicllc.







Laura Taylor < laura@taylorbros-inc.com>

## KUPI CONFRM 2020/01/02 #00000 2001021664-00A NORM NEW

1 message

tickets@kentucky811.org <tickets@kentucky811.org> To: laura@taylorbros-inc.com Thu, Jan 2, 2020 at 3:57 PM

00000 KUPIa 01/02/2020 15:57:54 2001021664-00A NORM NEW GRID

NORMAL NOTICE REMARK

Ticket: 2001021664 Date: 01/02/2020 Time: 15:55 Oper: SHARRIS Chan:000 Old Tkt: 1912161439 Date: 12/16/2019 Time: 14:58 Oper: BKNIGHT Rev: 00A

State: KY Cnty: KENTON City: VILLA HILLS

Subdivision:

Address:

Street: MADONNA MNR Cross 1: AMSTERDAM RD

Location: FROM THE INTERSECTION - TRAVEL NORTHWEST APPROX 1400 FEET TO DEAD END/ ROUND A BOUT - LOCATE 400 FEET EAST AND 400 FEET WEST OF THE DEAD END/ ROUND A BOUT - TO INCLUDE EXTENDING 800 FEET NORTH FOR THAT ENTIRE LOCATE

DISTANCE

Boundary: n 39.072124 s 39.068294 w -84.592006 e -84.586820

Work type: INSTALLING UTILITIES AND SITE WORK

Done for: RYAN COMPANIES

Start date: 01/06/2020 Time: 16:15 Hours notice: 96/48 Priority: NORM

Ug/Oh/Both: U Blasting: NO Emergency: N

Duration: N/A Depth: 12 FEET

Company: TAYLOR BROTHERS EXCAVATING Type: CONT

Co addr: 3769 OLD KY 17

City: FT MITCHELL State: KY Zip: 41017 Caller: CORA GROGAN Phone: (859)356-5066

Contact: MATT TAYLOR - CELL Phone:

Mobile: (859)743-0009 Fax: (859)356-7612

Email: LAURA@TAYLORBROS-INC.COM

Submitted date: 01/02/2020 Time: 15:55 Members: 0122 0130 0194 0416 0516 Attachment 4

## Tout, Eric V (PSC)

From: Mate, Laura L <Laura.Mate@duke-energy.com>

Sent: Friday, March 6, 2020 9:51 AM

To: Tout, Eric V (PSC)

Subject: RE: 32006, 8/28/2019, 2344 Amsterdam Rd. Madonna Manor Villa Hills, TAYLOR

**BROTHERS HOLDING** 

I just sent an e-mail yesterday to the people who are investigating this. I am hoping they send a reply soon.

I will let you know.

Laura

From: Tout, Eric V (PSC) <ericv.tout@ky.gov>

Sent: Friday, March 6, 2020 9:47 AM

To: Mate, Laura L < Laura. Mate@duke-energy.com >

Cc: Vaughan, Melissa R < Melissa. Vaughan@duke-energy.com >

Subject: FW: 32006, 8/28/2019, 2344 Amsterdam Rd. Madonna Manor Villa Hills, TAYLOR BROTHERS HOLDING

Laura,

Just doing a status check on the below.

From: Mate, Laura L < Laura. Mate@duke-energy.com >

Sent: Tuesday, February 11, 2020 2:00 PM
To: Tout, Eric V (PSC) < ericv.tout@ky.gov>

Subject: RE: 32006, 8/28/2019, 2344 Amsterdam Rd. Madonna Manor Villa Hills, TAYLOR BROTHERS HOLDING

I have sent this to Missy Vaughan to answer. She is still investigating this and will hopefully reply to you soon.

Laura

From: Tout, Eric V (PSC) < <a href="mailto:ericv.tout@ky.gov">ericv.tout@ky.gov</a>>
Sent: Monday, February 10, 2020 1:25 PM

To: Mate, Laura L <Laura.Mate@duke-energy.com>

Subject: FW: 32006, 8/28/2019, 2344 Amsterdam Rd. Madonna Manor Villa Hills, TAYLOR BROTHERS HOLDING

Laura,

Following up on the below, as of today I have not received a response. Have any idea when one will be sent?

Thanks, Eric

From: Tout, Eric V (PSC)

Sent: Thursday, January 23, 2020 1:06 PM

To: Mate, Laura L < Laura. Mate@duke-energy.com >

Subject: RE: 32006, 8/28/2019, 2344 Amsterdam Rd. Madonna Manor Villa Hills, TAYLOR BROTHERS HOLDING

Laura,

I regret to say that no this is not all I will need to determine a violation of the dig law has occurred. After each hearing our attorneys discuss with us the modifications that they recommend for additional information relating to cases in the future based upon the questions the Chairman asks and the decisions that are rendered.

Therefore to be prepared, if this goes to a hearing, I will need:

- The exact location this damage occurred, which should include <u>all</u> photographs and reports from Duke which should include third party damage reports/photos. Because the excavator provided his own map indicating the green line was hit to the right of the cul-de-sac.
- The excavator several locate tickets were obtained and 811 provided 1902281304, 1903191277, 1907031433, 1906170521& 1907260801. He stated each of these tickets were never marked at the damage location. I will need <u>all</u> per-excavation photos associated with each ticket. Also provide information that the listed tickets are within in the scope of the ticket.
- The excavator states that on 07/30/19 "Al" of USIC sated the line was abandoned and did not go past the end of the pavement. "Al" also informed the excavator that he performed all the other locates for Duke's subcontractor when this line was to be removed. Provide any information that confirms or disputes this.

I have attached the information the excavator has provide and copies of the locate tickets please review to get a better understanding of what the excavator is claiming.

I hope this gives you a better understanding of our process and that accusations made on a Damage Report should be supported by evidence.

I respectfully request this information as soon as possible.

Thanks, Eric

From: Mate, Laura L < Laura. Mate@duke-energy.com >

Sent: Thursday, January 23, 2020 10:46 AM
To: Tout, Eric V (PSC) < ericv.tout@ky.gov>

Subject: RE: 32006, 8/28/2019, 2344 Amsterdam Rd. Madonna Manor Villa Hills, TAYLOR BROTHERS HOLDING

The gas main was scheduled to be abandoned on 8/29/2019, but it had not been abandoned yet.

Below is a screenshot from our mapping system. The gray line shows the line that is now abandoned and the red circle is the location of the damage when it was still active.

Taylor Brother's locate ticket, 1907260801 was called in on 7/26/2019 and had expired at the time of the damage. That should be all you need to find them in violation of the dig law.



From: Tout, Eric V (PSC) < ericv.tout@ky.gov> Sent: Thursday, January 23, 2020 10:03 AM

To: Mate, Laura L < Laura. Mate@duke-energy.com >

Subject: 32006, 8/28/2019, 2344 Amsterdam Rd. Madonna Manor Villa Hills, TAYLOR BROTHERS HOLDING

\*\*\* Exercise caution. This is an EXTERNAL email. DO NOT open attachments or click links from unknown senders or unexpected email. \*\*\*

Laura,

Need to know if this line was abandon and the date. If it is abandoned do you have maps prior to the damage?

Thanks, Eric V. Tout Kentucky Public Services Commission Division of Inspections / Damage Prevention 211 Sower Blvd., Frankfort, KY 40601 Office: 502-782-2622

Fax: 502-564-1582

Attachment 5

# Tout, Eric V (PSC)

From: Collins, Jim < Jim.Collins@duke-energy.com>

**Sent:** Tuesday, March 10, 2020 10:14 AM

Tout, Eric V (PSC); Litmer, Bret; Mate, Laura L; Vaughan, Melissa R; Walker, Kenneth C.

Cc: Gowins, John E (PSC)

Subject: FW: 32006, 8/28/2019, 2344 Amsterdam Rd. Madonna Manor Villa Hills, TAYLOR

**BROTHERS HOLDING** 

Eric.

Please see the below response from USIC on this damage. Let me know if you need any other additional information.

**Thanks** 

Jim Collins, PE
Duke Energy
Manager, Damage Prevention
(O) 513-287-1426 (M) 513-441-9680

From: Walters, Charles < Charles Walters@usicllc.com>

Sent: Monday, March 9, 2020 11:44 AM

To: Collins, Jim <Jim.Collins@duke-energy.com>

Cc: Mate, Laura L <Laura.Mate@duke-energy.com>; Litmer, Bret <Bret.Litmer@duke-energy.com>

Subject: Re: 32006, 8/28/2019, 2344 Amsterdam Rd. Madonna Manor Villa Hills, TAYLOR BROTHERS HOLDING

Jim, our tech does not recall stating that the main had been abandoned in July. I know that particular section of main was going to be abandoned but evidently had not been prior to the damage. Our notes on the damage ticket on 8/28 state KS was on site after the damage to abandon the main.

Our damage report show that all markings in the area were destroyed and Taylor Brothers were digging on an expired ticket, per KY dig law.

CJ

Attachment 6

## Tout, Eric V (PSC)

From: Collins, Jim < Jim.Collins@duke-energy.com>

**Sent:** Monday, March 16, 2020 7:01 AM

Tout, Eric V (PSC); Mate, Laura L; Litmer, Bret; Vaughan, Melissa R

Subject: FW: 32006, 8/28/2019, 2344 Amsterdam Rd. Madonna Manor Villa Hills, TAYLOR

**BROTHERS HOLDING** 

Attachments: Recovery Notes.pdf; Locate Ticket Info.pdf; 425337 - Claim Support Package.pdf; DK\_

425337\_Images2.pdf

\*\*CAUTION\*\* PDF attachments may contain links to malicious sites. Please contact the COT Service Desk ServiceCorrespondence@ky.gov for any assistance.

Eric,

Below and attached is the response from PRG. I was able to include the pre-dig photos that AJ mentioned in his email.

Please let me know if you received this email since the picture PDF is large and if you need any additional information.

#### **Thanks**

Jim Collins, PE
Duke Energy
Manager, Damage Prevention
(O) 513-287-1426 (M) 513-441-9680

From: AJ Wray <awray@prgconsulting.net> Sent: Friday, March 6, 2020 10:34 AM

To: Collins, Jim <Jim.Collins@duke-energy.com>

Cc: Mate, Laura L <Laura.Mate@duke-energy.com>; Vaughan, Melissa R <Melissa.Vaughan@duke-energy.com>; Litmer,

Bret <Bret.Litmer@duke-energy.com>; Davis, Michael -prgconsulting <mdavis@prgconsulting.net>

Subject: Re: 32006, 8/28/2019, 2344 Amsterdam Rd. Madonna Manor Villa Hills, TAYLOR BROTHERS HOLDING

Attached is the requested information. I have included the locate ticket information for the referenced locate tickets, however I am unable to attach all of the associated Pre-Dig photos due to the size of the files and quantity of Photos. All mentioned locate tickets were within the scope of work as well as expired.

I have also included Notes from our recovery staff regarding the dialogue with the damager party. Please review this information since the invoice is included as well.

### Respectfully Submitted,

A.J. Wray

Senior Field Manager - OPD Power & Gas

P: 616-446-7392

1819 East Blvd. | Charlotte, NC | 28203

http://www.prgus.com/

From: Tout, Eric V (PSC) < <a href="mailto:ericv.tout@ky.gov">ericv.tout@ky.gov</a>>

Sent: Friday, March 6, 2020 9:47 AM

To: Mate, Laura L < Laura. Mate@duke-energy.com >

Cc: Vaughan, Melissa R < Melissa. Vaughan@duke-energy.com >

Subject: FW: 32006, 8/28/2019, 2344 Amsterdam Rd. Madonna Manor Villa Hills, TAYLOR BROTHERS HOLDING

Laura,

Just doing a status check on the below.

From: Mate, Laura L < Laura. Mate@duke-energy.com >

Sent: Tuesday, February 11, 2020 2:00 PM
To: Tout, Eric V (PSC) < ericv.tout@ky.gov>

Subject: RE: 32006, 8/28/2019, 2344 Amsterdam Rd. Madonna Manor Villa Hills, TAYLOR BROTHERS HOLDING

I have sent this to Missy Vaughan to answer. She is still investigating this and will hopefully reply to you soon.

Laura

From: Tout, Eric V (PSC) < <a href="mailto:ericv.tout@ky.gov">ericv.tout@ky.gov</a> Sent: Monday, February 10, 2020 1:25 PM

To: Mate, Laura L < Laura. Mate@duke-energy.com >

Subject: FW: 32006, 8/28/2019, 2344 Amsterdam Rd. Madonna Manor Villa Hills, TAYLOR BROTHERS HOLDING

Laura,

Following up on the below, as of today I have not received a response. Have any idea when one will be sent?

Thanks,
Eric
From: Tout, Eric V (PSC)
Sent: Thursday, January 23, 2020 1:06 PM
To: Mate, Laura L < <u>Laura.Mate@duke-energy.com</u> >
Subject: RE: 32006, 8/28/2019, 2344 Amsterdam Rd. Madonna Manor Villa Hills, TAYLOR BROTHERS HOLDING
Laura,
Laura,
I regret to say that no this is not all I will need to determine a violation of the dig law has occurred. After each hearing our attorneys discuss with us the modifications that they recommend for additional information relating to cases in the
future based upon the questions the Chairman asks and the decisions that are rendered.
Therefore to be prepared, if this goes to a hearing, I will need:
<ul> <li>The exact location this damage occurred, which should include <u>all</u> photographs and reports from Duke which should include third party damage reports/photos. Because the excavator provided his own map indicating the green line was hit to the right of the cul-de-sac.</li> </ul>
<ul> <li>The excavator several locate tickets were obtained and 811 provided 1902281304, 1903191277, 1907031433, 1906170521&amp; 1907260801. He stated each of these tickets were never marked at the damage location. I will</li> </ul>
need <u>all</u> per-excavation photos associated with each ticket. Also provide information that the listed tickets ar within in the scope of the ticket.
<ul> <li>The excavator states that on 07/30/19 "Al" of USIC sated the line was abandoned and did not go past the end of the pavement. "Al" also informed the excavator that he performed all the other locates for Duke's sub- contractor when this line was to be removed. Provide any information that confirms or disputes this.</li> </ul>

I have attached the information the excavator has provide and copies of the locate tickets please review to get a better understanding of what the excavator is claiming.

I hope this gives you a better understanding of our process and that accusations made on a Damage Report should be supported by evidence.

I respectfully request this information as soon as possible.

Thanks,

Eric

From: Mate, Laura L < Laura. Mate@duke-energy.com >

Sent: Thursday, January 23, 2020 10:46 AM To: Tout, Eric V (PSC) < <a href="mailto:ericv.tout@ky.gov">ericv.tout@ky.gov</a>>

Subject: RE: 32006, 8/28/2019, 2344 Amsterdam Rd. Madonna Manor Villa Hills, TAYLOR BROTHERS HOLDING

The gas main was scheduled to be abandoned on 8/29/2019, but it had not been abandoned yet.

Below is a screenshot from our mapping system. The gray line shows the line that is now abandoned and the red circle is the location of the damage when it was still active.

Taylor Brother's locate ticket, 1907260801 was called in on 7/26/2019 and had expired at the time of the damage. That should be all you need to find them in violation of the dig law.



From: Tout, Eric V (PSC) < <a href="mailto:ericv.tout@ky.gov">ericv.tout@ky.gov</a>>
Sent: Thursday, January 23, 2020 10:03 AM

To: Mate, Laura L < Laura. Mate@duke-energy.com >

Subject: 32006, 8/28/2019, 2344 Amsterdam Rd. Madonna Manor Villa Hills, TAYLOR BROTHERS HOLDING

\*\*\* Exercise caution. This is an EXTERNAL email. DO NOT open attachments or click links from unknown senders or unexpected email. \*\*\*

Laura,

Need to know if this line was abandon and the date. If it is abandoned do you have maps prior to the damage?

Thanks,

Eric V. Tout

Kentucky Public Services Commission

Division of Inspections / Damage Prevention

211 Sower Blvd., Frankfort, KY 40601

Office: 502-782-2622

Fax: 502-564-1582

# **Recovery Notes from PRG**

01/21/2020 09:45 (EST	PRGspoke to Digger he sd that he has been disputing this with the PSC he sd they are trying to fine him 2k and if he admits to any part of this he automatically has to pay them he sd that the line was scheduled to come out the following day and that Duke already had equipment on site he sd that the locator never marked the line correctly on 7 previous tickets he admits they made the mistake of not having a valid ticket but still feels like he's getting beat up on all sides told him I will talk to
02/06/2020 16:03 (EST	)PRGEMAIL FROM DIGGER - "Yes, we had that area located several times prior to that day and every time it was located it was marked clear, the technician who located it even reviewed it on his computer with my site superintendent and told him that area was clear and that gas main had been removed. The truth was that the company was on site that day and the following day to remove it and they came over and did what they were scheduled to do anyways and then want to charge us and fine us. [] "
02/06/2020 16:03 (EST	PRGCONT "The only mistake we made was my office failed to renew our dig tickets in the correct time frame ar I have since put a program in place to prevent this from happening again. Thank you, Robert (Digger) Taylor II" *** I emailed back asking if he can share the tickets that show a "clear" response for our file

Attachment 7

0516 . 00052 KUPIa 07/26/2019 11:59:56 1907260801-00A NORM NEW GRID

NORMAL NOTICE

Ticket : 1907260801 Date: 07/26/2019 Time: 11:57 Oper: LWILLIAMS Chan:000

State: KY Cnty: KENTON City: VILLA HILLS

Subdivision:

Address :

Street : MADONNA MNR Cross 1 : AMSTERDAM RD

Location: FROM THE ABOVE INTERSECTION, TRAVEL NORTHWEST APPROX 1400 FEET TO

END/ ROUND A BOUT - LOCATE 400 FEET EAST AND 400 FEET WEST OF THE DEAD END/ ROUND A BOUT - TO INCLUDE EXTENDING 800 FEET NORTH FOR THAT ENTIRE LOCATE

DISTANCE

Boundary: n 39.072124 s 39.068294 w -84.592006 e -84.586820

Work type : INSTALLING UTILITIES AND SITE WORK

Done for : RYAN COMPANIES

Start date: 07/30/2019 Time: 12:15 Hours notice: 96/48 Priority: NORM

Ug/Oh/Both: U Blasting: NO. Emergency: N

Duration: N/A Depth: 12 FEET

Company : TAYLOR BROTHERS EXCAVATING Type: CONT

Co addr : 3769 OLD KY 17

City : FT MITCHELL State: KY Zip: 41017 Caller: LAURA TAYLOR Phone: (859)356-5066

Contact : MATT TAYLOR - CELL Phone:

Mobile : (859)743-0009 Fax : (859)356-7612 Email : LAURA@TAYLORBROS-INC.COM

Submitted date: 07/26/2019 Time: 11:57 Members: 0122 0130 0194 0416 0516

Marked - 07/30/2019 Paint Only 03:38 PM\* Duke Energy 07/30/2019 Yes 03:38 PM\* Gas - KY

00087 KUPIa 02/28/2019 15:06:40 1902281304-00A NORM NEW GRID

NORMAL NOTICE

Ticket: 1902281304 Date: 02/28/2019 Time: 14:50 Oper: LPORTER Chan:000

State: KY Cnty: KENTON City: VILLA HILLS

Subdivision:

Address :

Street : MADONNA MNR Cross 1 : AMSTERDAM RD

Location: FROM ABOVE INTERSECTION - - - GO NORTHWEST 1400 FEET TO DEAD END -

LOCATE 800 FOOT BY 800 FOOT AREA IN GRASSY AREA

Boundary: n 39.073314 s 39.068235 w -84.592520 e -84.584814

Work type : INSTALL UTILITIES AND SITE WORK

Done for : RYAN COMPANIES

Start date: 03/04/2019 Time: 15:00 Hours notice: 96/48 Priority: NORM

Ug/Oh/Both: U Blasting: NO Emergency: N

Duration : N/A Depth: 12 FEET

Company: TAYLOR BROTHERS EXCAVATING Type: CONT

Co addr : 3769 OLD KY 17

City : FT MITCHELL State: KY Zip: 41017 Caller: DIGGER TAYLOR Phone: (859)356-5066

Contact : MATT TAYLOR ~ CELL Phone:

Mobile : (859)743-0009

Fax : (859)356-7612 Email : LAURA@TAYLORBROS-INC.COM

Submitted date: 02/28/2019 Time: 14:50 Members: 0122 0130 0194 0416 0516

Duke Energy Marked - 03/04/2019 Untonable Line 01:11 PM\* 03/04/2019 Yes Gas - KY 03:20 PM\*

0516 00077 KUPIa 03/19/2019 13:22:25 1903191277-00A NORM NEW GRID

NORMAL NOTICE

Ticket: 1903191277 Date: 03/19/2019 Time: 13:20 Oper: LFRANKLIN Chan:000

State: KY Cnty: KENTON City: VILLA HILLS

Subdivision:

Address :

Street : MADONNA MNR Cross 1 : AMSTERDAM RD

Location: FROM ABOVE INTERSECTION - - TRAVEL NORTHWEST 1400 FEET TO DEAD

- - LOCATE 800 FEET BY 800 FEET

Boundary: n 39.073314 s 39.068235 w -84.592520 e -84.584814

Work type : INSTALL UTILITIES AND SITE WORK

Done for : RYAN COMPANIES

Start date: 03/21/2019 Time: 13:30 Hours notice: 48/48 Priority: NORM

Ug/Oh/Both: U Blasting: NO Emergency: N

Duration : N/A Depth: 12 FEET

Company: TAYLOR BROTHERS EXCAVATING Type: CONT

Co addr : 3769 OLD KY 17

City : FT MITCHELL State: KY Zip: 41017 Caller: LAURA TAYLOR Phone: (859)356-5066

Contact : MATT TAYLOR - CELL Phone:

Mobile : (859)743-0009

Fax : (859)356-7612 Email : LAURA@TAYLORBROS-INC.COM

Submitted date: 03/19/2019 Time: 13:20 Members: 0122 0130 0194 0416 0516

Duke Energy Marked - 03/19/2019 Untonable Line 05:32 PM\* 03/19/2019 Yes Gas - KY 05:48 PM\*

0416 00111 KUPIa 07/03/2019 13:19:10 1907031433-00A NORM NEW GRID

NORMAL NOTICE

Ticket: 1907031433 Date: 07/03/2019 Time: 13:14 Oper: SGAETA Chan:000

State: KY Cnty: KENTON City: VILLA HILLS

Subdivision:

Address :

Street : MADONNA MNR Cross 1 : AMSTERDAM RD

Location: FROM THE ABOVE INTERSECTION, TRAVEL NORTHWEST APPROX 1400 FEET TO

END/ ROUND A BOUT - LOCATE 400 FEET EAST AND 400 FEET WEST OF THE DEAD END/ ROUND A BOUT - TO INCLUDE EXTENDING 800 FEET NORTH FOR THAT ENTIRE LOCATE

DISTANCE

Boundary: n 39.072124 s 39.068294 w -84.592006 e -84.586820

Work type : INSTALLING UTILITIES AND SITE WORK

Done for : RYAN COMPANIES

Start date: 07/08/2019 Time: 13:30 Hours notice: 120/48 Priority: NORM

Ug/Oh/Both: U Blasting: NO Emergency: N

Duration : N/A Depth: 12 FEET

Company: TAYLOR BROTHERS EXCAVATING Type: CONT

Co addr : 3769 OLD KY 17

City : FT MITCHELL State: KY Zip: 41017 Caller: LAURA TAYLOR Phone: (859)356-5066

Contact : MATT TAYLOR - CELL Phone:

Mobile : (859)743-0009 Fax : (859)356-7612 Email : LAURA@TAYLORBROS-INC.COM

Submitted\_date: 07/03/2019 Time: 13:14 Members: 0122 0130 0194 0416 0516

Marked - 07/07/2019 07/07/2019 Untonable Line 08:29 AM\* 08:31 AM\* Duke Energy Yes Gas - KY

0416 00071 KUPIa 06/17/2019 09:10:02 1906170521-00A NORM NEW GRID

NORMAL NOTICE

Ticket: 1906170521 Date: 06/17/2019 Time: 09:06 Oper: TCARNEY Chan:000

State: KY Cnty: KENTON City: VILLA HILLS

Subdivision:

Address :

Street : MADONNA MNR Cross 1 : AMSTERDAM RD

Location: FROM THE ABOVE INTERSECTION, TRAVEL NORTHWEST APPROX 1400 FEET TO

END -- LOCATE 800 FEET BY 800 FEET

Boundary: n 39.072208 s 39.068025 w -84.593040 e -84.587282

Work type : INSTALLING UTILITIES AND SITE WORK

Done for : RYAN COMPANIES

Start date: 06/19/2019 Time: 09:15 Hours notice: 48/48 Priority: NORM

Ug/Oh/Both: U Blasting: NO Emergency: N

Duration: N/A Depth: 12 FEET

Company: TAYLOR BROTHERS EXCAVATING Type: CONT

Co addr : 3769 OLD KY 17

City : FT MITCHELL State: KY Zip: 41017 Caller: LAURA TAYLOR Phone: (859)356-5066

Contact : MATT TAYLOR - CELL Phone:

Mobile : (859)743-0009

Fax : (859)356-7612 Email : LAURA@TAYLORBROS-INC.COM

Submitted date: 06/17/2019 Time: 09:06 Members: 0122 0130 0194 0416 0516

06/19/2019 Marked -Untonable Line Duke Energy 06/19/2019 Yes 05:04 PM\* Gas - KY 05:14 PM\*

Attachment 8



# INVOICE



# Please Make Check Payable to: Project Resources Group

Remit to: Project Resources Group, Inc.

Attn. Damage Claims

5340 S. Quebec St., Suite 250S Greenwood Village, CO 80111

EIN: 84-1576547

Invoice #

DK-425337

Date: Terms: November 14, 2019 Due Upon Receipt

Conf. Code #

J3KGF

Responsible for Damages:

Taylor Brothers Excavating 3769 Old KY 17 Ft. Mitchell, KY 41017 Date & Address Where Damage Occurred:

8/28/2019 2344 Amsterdam Rd Villa Hills, KY 41017

Labor and Materials C	OSIS.	Units	Unit Rate	Amount
Internal Labor Costs		Onits	Onit Rate	<u>Amount</u>
internal Labor Costs	Mechanic III - Gas Systems Operations	2.00	\$46.95	\$93.90
	Mechanic Operator III	1.50	\$55.99	\$83.99
	Gas Systms Opr Mech I	2.00	\$97.57	\$195.14
	Mechanic Operator I	1.50	\$73.51	\$110.27
	Mechanic Operator III	1.50	\$56.18	\$84.27
	Groundperson	1.50	\$42.00	\$63.00
	Mechanic Operator III OT	2.00	\$73.45	\$146.90
	Mechanic Operator I OT	2.30	\$96.44	0.000
A 75			Sole in contesting	\$221.81
	Mechanic Operator III OT	2.30	\$73.70	\$169.51
	Groundperson OT	2.00	\$55.09	\$110.18
	Emergency Call Out	1.00	\$175.00	\$175.00
	Pickup 1/2 Ton	2.00	\$2.54	\$5.08
	SRW Utility, Stake, Flat	2.00	\$8.41	\$16.82
	DRW 15-26K Utility, Stake, Flat, Dump	3.80	\$15.60	\$59.28
	Damage Investigation/Quality Control			<u>\$400.00</u>
	Sub-Total			\$1,935.14
Other Costs				
	Loss of Gas	1.00	\$51.33	\$51.33
	Sub-Total			\$51.33
Material Costs			45 =	
	Cap; Pipe	1.00	\$11.05	<u>\$11.05</u>
	Sub-Total		- N.	\$11.05
	l'	nvoice Total		\$1,997.52 =======

Please Make Check Payable to: Project Resources Group

For questions regarding this invoice, please contact: Kevin Curry, (720) 580-2011 or via email kcurry@prgconsulting.net



# **Damage Investigation Findings**

PRG CLAIM: DK-425337

**DATE OF DAMAGE:** 08/28/2019 @ 01:10 PM

NOTIFICATION: 08/28/2019 @ 01:14 PM ARRIVAL: 08/28/2019 @ 01:55 PM

**LOCATION:** 2344 Amsterdam Rd, Villa Hills, KY 41017

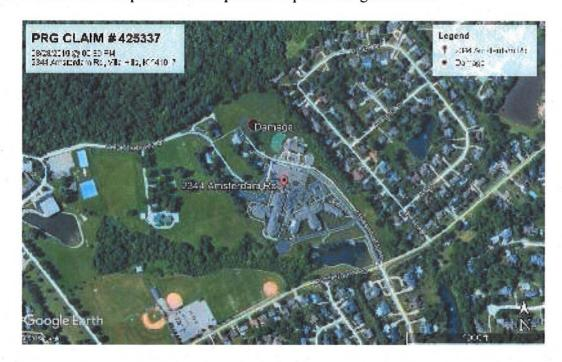
LOCATE INVESTIGATION #: 22320190828014

INVESTIGATOR: Clark Sabo

### **SUMMARIES**

On Wednesday, August 28, 2019, at 01:14 PM PRG was notified of damages to gas services that occurred at 2344 Amsterdam Road in Villa Hills, Ohio. The above stated location is a building on the north side of Amsterdam Road. Duke Energy's gas service runs parallel to Amsterdam Road.


A backhoe owned and operated by Taylor Brothers Excavating came into contact with Duke Energy's twoinch underground plastic curb to meter gas service while installing utilities. As a result of the contact Duke Technician and crew were dispatched to complete the repair of the gas services.



### **DETERMINATION**

It has been determined that on August 28, 2019, at 01:10 PM a backhoe operated by Taylor Brothers Excavating struck a two-inch underground plastic curb to meter gas service owned by Duke Energy. Locate marks were not present on site, and there was no valid locate request at the time of the incident. Taylor Brothers Excavating failed to renew their locate ticket and operated on an expired locate ticket on August 28, 2019. As a result of this incident Duke Energy technicians were deployed on site. Evidence has been gathered, photos provided below.





### **ROOT CAUSE**

It has been determined through a thorough investigation that the root cause of the damage to Duke Energy's underground facility at the above stated location is the responsibility of Taylor Brothers Excavating for failing to maintain locate ticket status on August 28, 2019.

00052 KUPIa 07/26/2019 11:59:56 1907260801-00A NORM NEW GRID

NORMAL NOTICE

Ticket: 1907260801 Date: 07/26/2019 Time: 11:57 Oper: LWILLIAMS Chan:000

State: KY Cnty: KENTON City: VILLA HILLS

Subdivision:

Address :

Street : MADONNA MNR Cross 1 : AMSTERDAM RD

Location: FROM THE ABOVE INTERSECTION, TRAVEL NORTHWEST APPROX 1400 FEET TO

END/ ROUND A BOUT - LOCATE . 400 FEET EAST AND 400 FEET WEST OF THE DEAD END/ ROUND A BOUT - TO INCLUDE EXTENDING 800 FEET NORTH FOR THAT ENTIRE LOCATE DISTANCE

Boundary: n 39.072124 s 39.068294 w -84.592006 e -84.586820

Work type : INSTALLING UTILITIES AND SITE WORK

Done for : RYAN COMPANIES

Start date: 07/30/2019 Time: 12:15 Hours notice: 96/48 Priority: NORM

Ug/Oh/Both: U Blasting: NO Emergency: N

Depth: 12 FEET Duration : N/A

Company: TAYLOR BROTHERS EXCAVATING Type: CONT

Co addr : 3769 OLD KY 17

City : FT MITCHELL State: KY Zip: 41017 Caller: LAURA TAYLOR Phone: (859)356-5066

Contact : MATT TAYLOR - CELL Phone:

Mobile : (859)743-0009

Fax : (859)356-7612 Email : LAURA@TAYLORBROS-INC.COM

Submitted date: 07/26/2019 Time: 11:57 Members: 0122 0130 0194 0416 0516

Email From: tickets@kentucky811.org

Email Subject: KUPI 0516 2019/07/26 #00052 1907260801-00A NORM NEW

Email Recv Date: 2019-07-26 10:59:56 CDT Email Sent Date: 2019-07-26 10:59:56 CDT

Email host: tickets7.811tickets.com

Email user: 811.ky.oc-duk

Email To: 811.ky.oc-duk@tickets.811tickets.com Email ContentType: text/plain; charset=us-ascii

Email Timestamp: 2019-07-26 11:01:18 CDT



425337 - Investigator1.jpeg



425337 - Investigator2.jpeg



425337 - Investigator3.jpeg



425337 - Investigator4.jpeg



425337 - Investigator5.jpeg



425337 - Investigator6.jpeg



425337 - Investigator7.jpeg



425337 - Investigator8.jpeg

Attachment 9



425337 - Investigator1.jpeg



425337 - Investigator2.jpeg



425337 - Investigator3.jpeg



425337 - Investigator4.jpeg



425337 - Investigator5.jpeg





425337 - Investigator7.jpeg



425337 - Investigator8.jpeg



Property of United States Infrastructure Corporation Photo created on 07/30/2019 14:23:42 PM EDT 425337 - Locate Pre-Dig1.jpg

Property of United States Infrastructure Corporation
Photo created on 07/30/2019 14:23:48 PM EDT
425337 - Locate Pre-Dig2.jpg



Property of United States Infrastructure Corporation Photo created on 07/30/2019 14:23:51 PM EDT 425337 - Locate Pre-Dig3.jpg

Property of United States Infrastructure Corporation Photo created on 07/30/2019 14:23:52 PM EDT 425337 - Locate Pre-Dig4.jpg



Property of United States Infrastructure Corporation Photo created on 07/30/2019 14:23:54 PM EDT 425337 - Locate Pre-Dig5.jpg

Property of United States Infrastructure Corporation Photo created on 07/30/2019 14:23:55 PM EDT 425337 - Locate Pre-Dig6.jpg



Property of United States Infrastructure Corporation
Photo created on 07/30/2019 14:23:58 PM EDT

425337 - Locate Pre-Dig7.jpg

Property of United States Infrastructure Corporation
Photo created on 07/30/2019 14:24:00 PM EDT
425337 - Locate Pre-Dig8.jpg



Property of United States Infrastructure Corporation
Photo created on 07/30/2019 14:24:03 PM EDT
425337 - Locate Pre-Dig9.jpg

Property of United States Infrastructure Corporation
Photo created on 07/30/2019 14:24:07 PM EDT

425337 - Locate Pre-Dig10.jpg



Property of United States Infrastructure Corporation Photo created on 07/30/2019 14:24:09 PM EDT 425337 - Locate Pre-Dig11.jpg

Property of United States Infrastructure Corporation
Photo created on 07/30/2019 14:27:31 PM EDT
425337 - Locate Pre-Dig12.jpg



Property of United States Infrastructure Corporation
Photo created on 07/30/2019 14:27:33 PM EDT
425337 - Locate Pre-Dig13.jpg

Property of United States Infrastructure Corporation
Photo created on 07/30/2019 14:27:35 PM EDT
425337 - Locate Pre-Dig14.jpg



Property of United States Infrastructure Corporation
Photo created on 07/30/2019 14:27:37 PM EDT
425337 - Locate Pre-Dig15.jpg

Property of United States Infrastructure Corporation
Photo created on 07/30/2019 14:27:40 PM EDT
425337 - Locate Pre-Dig16.jpg



Property of United States Infrastructure Corporation
Photo created on 07/30/2019 14:27:42 PM EDT
425337 - Locate Pre-Dig17.jpg

Property of United States Infrastructure Corporation
Photo created on 07/30/2019 14:27:43 PM EDT
425337 - Locate Pre-Dig18.jpg



Property of United States Infrastructure Corporation
Photo created on 07/30/2019 14:27:45 PM EDT
425337 - Locate Pre-Dig19.jpg

Property of United States Infrastructure Corporation
Photo created on 07/30/2019 14:27:47 PM EDT
425337 - Locate Pre-Dig20.jpg




Property of United States Infrastructure Corporation
Photo created on 07/30/2019 14:27:49 PM EDT
425337 - Locate Pre-Dig21.jpg

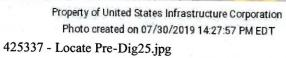
Property of United States Infrastructure Corporation
Photo created on 07/30/2019 14:27:51 PM EDT
425337 - Locate Pre-Dig22.jpg



Property of United States Infrastructure Corporation
Photo created on 07/30/2019 14:27:54 PM EDT
425337 - Locate Pre-Dig23.jpg


Property of United States Infrastructure Corporation
Photo created on 07/30/2019 14:27:56 PM EDT
425337 - Locate Pre-Dig24.jpg








Property of United States Infrastructure Corporation
Photo created on 07/30/2019 14:28:00 PM EDT
425337 - Locate Pre-Dig26.jpg



Property of United States Infrastructure Corporation
Photo created on 07/30/2019 14:28:14 PM EDT
425337 - Locate Pre-Dig27.jpg

Property of United States Infrastructure Corporation
Photo created on 07/30/2019 14:28:19 PM EDT
425337 - Locate Pre-Dig28.jpg



Property of United States Infrastructure Corporation
Photo created on 07/30/2019 14:28:29 PM EDT

425337 - Locate Pre-Dig29.jpg



Property of United States Infrastructure Corporation Photo created on 07/30/2019 14:28:31 PM EDT

425337 - Locate Pre-Dig30.jpg



Property of United States Infrastructure Corporation Photo created on 07/30/2019 14:28 36 PM EDT

425337 - Locate Pre-Dig31.jpg

Property of United States Infrastructure Corporation
Photo created on 07/30/2019 14:28:37 PM EDT
425337 - Locate Pre-Dig32.jpg



Property of United States Infrastructure Corporation
Photo created on 07/30/2019 14:28:43 PM EDT
425337 - Locate Pre-Dig33.jpg



Property of United States Infrastructure Corporation
Photo created on 07/30/2019 14:28:46 PM EDT

425337 - Locate Pre-Dig34.jpg



Property of United States Infrastructure Corporation Photo created on 07/30/2019 14:28:53 PM EDT

425337 - Locate Pre-Dig35.jpg

Property of United States Infrastructure Corporation
Photo created on 07/30/2019 14:29:06 PM EDT
425337 - Locate Pre-Dig36.jpg



Property of United States Infrastructure Corporation Photo created on 07/30/2019 14:29:10 PM EDT 425337 - Locate Pre-Dig37.jpg

Property of United States Infrastructure Corporation Photo created on 07/30/2019 14:30:09 PM EDT 425337 - Locate Pre-Dig38.jpg



Property of United States Infrastructure Corporation
Photo created on 07/30/2019 14:30:11 PM EDT
425337 - Locate Pre-Dig39.jpg

Property of United States Infrastructure Corporation
Photo created on 07/30/2019 14:30:16 PM EDT
425337 - Locate Pre-Dig40.jpg



Property of United States Infrastructure Corporation Photo created on 07/30/2019 14:30:17 PM EDT 425337 - Locate Pre-Dig41.jpg

Property of United States Infrastructure Corporation
Photo created on 07/30/2019 14:30:24 PM EDT
425337 - Locate Pre-Dig42.jpg



Property of United States Infrastructure Corporation Photo created on 07/30/2019 14:30:29 PM EDT 425337 - Locate Pre-Dig43.jpg

Property of United States Infrastructure Corporation Photo created on 07/30/2019 14:30:32 PM EDT 425337 - Locate Pre-Dig44.jpg



Property of United States Infrastructure Corporation
Photo created on 07/30/2019 14:30:32 PM EDT
425337 - Locate Pre-Dig45.jpg

Property of United States Infrastructure Corporation Photo created on 07/30/2019 14:30:37 PM EDT 425337 - Locate Pre-Dig46.jpg



Property of United States Infrastructure Corporation Photo created on 07/30/2019 14:30 43 PM EDT 425337 - Locate Pre-Dig47.jpg

Property of United States Infrastructure Corporation Photo created on 07/30/2019 14:30:46 PM EDT 425337 - Locate Pre-Dig48.jpg



Property of United States Infrastructure Corporation Photo created on 07/30/2019 14:30:49 PM EDT 425337 - Locate Pre-Dig49.jpg

Property of United States Infrastructure Corporation Photo created on 07/30/2019 14:30:51 PM EDT 425337 - Locate Pre-Dig50.jpg



Property of United States Infrastructure Corporation
Photo created on 07/30/2019 14:30:58 PM EDT
425337 - Locate Pre-Dig51.jpg

Property of United States Infrastructure Corporation Photo created on 07/30/2019 14:31:02 PM EDT 425337 - Locate Pre-Dig52.jpg



Property of United States Infrastructure Corporation
Photo created on 07/30/2019 14:31:03 PM EDT
425337 - Locate Pre-Dig53.jpg

Property of United States Infrastructure Corporation Photo created on 07/30/2019 14:31:08 PM EDT 425337 - Locate Pre-Dig54.jpg



Property of United States Infrastructure Corporation Photo created on 07/30/2019 14:31:09 PM EDT 425337 - Locate Pre-Dig55.jpg

Property of United States Infrastructure Corporation Photo created on 07/30/2019 14:31:15 PM EDT 425337 - Locate Pre-Dig56.jpg



Property of United States Infrastructure Corporation
Photo created on 07/30/2019 14:31:20 PM EDT
425337 - Locate Pre-Dig57.jpg

Property of United States Infrastructure Corporation Photo created on 07/30/2019 14:31:21 PM EDT 425337 - Locate Pre-Dig58.jpg



Property of United States Infrastructure Corporation Photo created on 07/30/2019 14:31:29 PM EDT 425337 - Locate Pre-Dig59.jpg

Property of United States Infrastructure Corporation Photo created on 07/30/2019 14:31:32 PM EDT 425337 - Locate Pre-Dig60.jpg



Property of United States Infrastructure Corporation
Photo created on 07/30/2019 14:31:39 PM EDT
425337 - Locate Pre-Dig61.jpg

Property of United States Infrastructure Corporation Photo created on 07/30/2019 14:31:45 PM EDT 425337 - Locate Pre-Dig62.jpg



Property of United States Infrastructure Corporation Photo created on 07/30/2019 14:31:49 PM EDT 425337 - Locate Pre-Dig63.jpg

Property of United States Infrastructure Corporation
Photo created on 07/30/2019 14:31:50 PM EDT
425337 - Locate Pre-Dig64.jpg



Property of United States Infrastructure Corporation
Photo created on 07/30/2019 14:31:52 PM EDT
425337 - Locate Pre-Dig65.jpg

Property of United States Infrastructure Corporation Photo created on 07/30/2019 14:31:55 PM EDT 425337 - Locate Pre-Dig66.jpg

Taylor Brothers Holding Co. 3769 Madison Pike Fort Mitchell, KENTUCKY 41017