COMMONWEALTH OF KENTUCKY

BEFORE THE PUBLIC SERVICE COMMISSION

In the Matter of:

TAYLOR BROTHERS HOLDING CO.

ALLEGED VIOLATION OF UNDERGROUND FACILITY DAMAGE PREVENTION ACT

CASE NO. 2021-00033

OPENING ORDER

Taylor Brothers Holding Co. (Taylor Brothers) has been named as a party to an investigation before the Kentucky Public Service Commission (Commission) for allegedly violating the Kentucky Underground Facility Damage Prevention Act (Act).¹

Pursuant to KRS 278.495(2), the Commission has jurisdiction to regulate the safety of natural gas facilities in Kentucky and to enforce minimum federal pipeline safety standards. Under the Act, the Commission has authority to investigate and assess civil penalties for any violation of the Act that results in excavation damage to an underground facility used to transport natural gas or hazardous liquid subject to federal pipeline safety laws, 49 U.S.C. § 60101, *et seq.* Any person who violates any provision of the Act is subject to assessment of a civil penalty in the amount of \$250 for the first offense, no more than \$1,000 for the second offense within one year, and no more than \$3,000 for the third and any subsequent offense. Additionally, any person whose violation of the Act results in damage to an underground facility containing any flammable, toxic, corrosive,

¹ KRS 367.4901 through KRS 367.4917.

or hazardous material or results in the release of any flammable, toxic, corrosive, or hazardous material is subject to an additional penalty of up to \$1,000.

Following receipt of a report of excavation damage to its underground gas pipeline from an operator, Commission Staff (Staff) conducted an investigation and prepared an Incident Report, a copy of which is attached to this Order as an Appendix. In its Incident Report, Staff cites Taylor Brothers for violation of the following provision of the Act:

KRS 367.4911(2) – Locate requests are valid for twenty-one (21) calendar days from the day of the initial request.

Based on its review of the Incident Report and being otherwise sufficiently advised, the Commission finds prima facie evidence that Taylor Brothers violated the Underground Facility Damage Prevention Act. The Commission further finds that a formal investigation into the excavation damage incident should be conducted.

IT IS THEREFORE ORDERED that:

1. Taylor Brothers shall submit to the Commission, via email sent to <u>PSCED@ky.gov</u> with the case number of this proceeding in the subject line of the message, a written response to the allegations contained in the Staff Incident Report within 20 days of receipt of this Order.

2. Any partnership, corporation, holding company or business entity (including a limited liability company) must be represented by an attorney licensed to practice law in Kentucky, and such representation includes the filing of papers with and appearances at hearings before the Commission.

3. The Staff Incident Report 32006 in the Appendix to this Order is made a part of the record in this case.

-2-

4. Please note that notice of a hearing to be held in this matter will be mailed to Taylor Brothers once proof of service is received by the Commission. Parties who fail to appear after service will be subject to entry of a default judgment against them.

[REMAINDER OF PAGE INTENTIONALLY LEFT BLANK]

By the Commission



ATTEST:

Sidwell

Executive Director

Case No. 2021-00033

APPENDIX

APPENDIX TO AN ORDER OF THE KENTUCKY PUBLIC SERVICE COMMISSION IN CASE NO. 2021-00033 DATED FEB 01 2021

NINETY-FIVE PAGES TO FOLLOW

PIPELINE DAMAGE INVESTIGATION REPORT Investigation Information

KY PSC Investiga	Incide	ent ID	32006					
Incident Date	8/28/2019 5:40:00 PM	Repo	rt Subm	itted	9/16/2019 8:46:00 AM			
	OPERATOR INFO	RMATION						
Operator	Duke Energy Kentucky, Inc.	Repo	rted By	Laura I	Mate			
Phone	Emai		Laura.	Mate@duke-energy.com				
Incident Location 2344 Amsterdam F	Locat	e Ticket	t Numbe	r 1907260801				
2344 Amsterdam F Villa Hills, KY 410								
Kenton								
	EXCAVATOR INFO	RMATION						
Name of Excavate	or Taylor, Laura	Orgai	nization	ID	0959860			
Phone	859-743-0009	Emai			LAURA@TAYLORBROS-			
Excavator Addres Taylor Brothers Ho 3769 Madison Pike	Locat	e Ticket	t Numbe	r				
Fort Mitchell, KY 4	41017							

INCIDENT

The Operator reports that the Excavator damage a 2" plastic gas main with a backhoe. More specifically the Excavator failed to renew their locate ticket and operated on an expired ticket.

The Damage Report is include as Attachment 1.

Locate Ticket Summary								
Ticket # Valid		Initial Date	Expiration Date (21 calendar days from Initial date)	Incident Date	# of Days Expired	Within Scope of Excavation		
1902281304	No	2/28/2019	3/20/2019	08/28/19	161	Yes		
1903191277	No	3/19/2019	4/8/2019		143	Yes		
1907031433	No	7/3/2019	7/23/2019		36	Yes		
1906170521	No	7/17/2019	8/6/2019		22	Yes		
*1907260801	No	7/26/2019	8/15/2019		13	Yes		
**1908281773	N/A	8/28/2019	N/A Ticket to report damage		N/A	N/A		
***1908281778	N/A	8/28/2019	Called in on incident date		N/A	N/A		
1909170471	No	9/17/2019	N/A After incident date		N/A	N/A		
1911121159	No	11/12/2019	N/A After incident date		N/A	N/A		
****1912161439	No	12/16/2019	N/A After Incident date		N/A	N/A		
****2001021664	No	1/2/2020	N/A After incident date		N/A	N/A		

The Locate Tickets are include as Attachment 2. * Locate ticket # ...0801 was provided by Duke and the additional tickets were obtained as a result of Mr. R. Taylors response. ** Ticket ...1773 has a duplicate tickets which were to change the caller's name this ticket was also to report the damage. *** Ticket ...1778 the two tickets are due to the change in caller's name. **** Ticket ...1664 is a renewal/remark of ...1439.

Excavation Summary							
Excavation Within Approximate Location (Within 18 inches)	Type Of Equipment Used	Cost of Damage (Per Operator)	Amount Billed (Excavator)				
Ticket Expired	Mechanized / Backhoe	\$1,997.52	\$1,997.52				

INVESTIGATION

A review of the above noted Locate Ticket revealed the Excavator excavated within the above noted Incident Location

13 days post the expiration of said Locate Ticket (See the Locate Ticket Summary above).

On 11/12/19 the Excavator, Taylor Brothers Holding's Office Manager Laura Taylor (859-356-5066), stated that she has no knowledge of this incident and would make contact this afternoon after researching.

On 11/13/19 a follow up call to Ms. Taylor resulted in Ms. Taylor stating that she has not been able to address the case with the authorizing authority and would call on 11/14/19 with an answer.

On 11/14/19 the President of Taylor Brothers Holding Robert "Digger" Taylor stated that he would provide supporting documentation, via email, regarding this case.

On 11/27/19 a message was left with Matt Taylor of Taylor Brothers Holding to have Mr. R. Taylor call regarding no email received.

On 12/02/19 R. Taylor left a message stating he was collecting the supporting documentation and would email it when obtained.

On 12/13/19 a follow up call was made to Mr. R. Taylor and he advised he would have the documentation sent by 12/20/19.

On 01/10 & 15/20 a message (office # 859-356-5066) was left for R. Taylor.

On 01/20/20 Mr. R. Taylor provided a letter, calendar, USIC Ticket Status Notification tickets: 1909170471, 1908281778, 1908281773, 1907260801, 1907031433, 1906170521, 1903191277 & 1902281304, tickets@kentucky811.org tickets: 1911121159, 1909170471 & 2001021664 and map of the incident location. Mr. R. Taylor stated in his letter that several Locate Tickets were obtained for this incident location. Mr. R. Taylor stated that on 07/30/19 the gas line in question was reported by Duke Energy's locate contractor (AI) to be abandoned and did not go past the pavement. Mr. R. Taylor stated that the locator stated that the performed all other locates when Duke's sub-contractor removed the gas line for Duke. Mr. R. Taylor stated that the previous times this site was located the gas line was never locate where the damage occurred. Mr. R. Taylor stated that even if Taylor Brothers were excavating on a current locate ticket the line would have not been located and the end result would have been the same. Mr. R. Taylor stated that the calendar represents 14 dates locate tickets were obtained. Mr. R. Taylor stated that the USIC Status Notifications and tickets@kentucky811.org indicate locates were obtained. Mr. Taylor stated that the map represents the approximant location where the damage occurred and no locate markings were ever placed past the existing edge of the black top and AI with USCS (sic) on 07/20/19 reported that the gas main was abandoned.

Mr. R. Taylor's response and attachments are include in Attachment 3.

On 01/23/20 a request for information was made to the Operator, Duke's Laura Mate, and she provided an aerial photograph of the incident location. Ms. Mate stated in her email, *The gas main was scheduled to be abandoned on 8/29/2019, but it had not been abandoned yet. Below is a screenshot from our mapping system. The gray line shows the line that is now abandoned and the red circle is the location of the damage when it was still active. Taylor Brother's locate ticket, 1907260801 was called in on 7/26/2019 and had expired at the time of the damage. That should be all you need to find them in violation of the dig law. The aerial photograph provided by Ms. Mate indicates a different incident location compared to the map (See Attachment 3) provided by Mr. R. Taylor. In light of Ms. Mate's email additional information was requested.*

The emails to / from Ms. Mate and photograph are include as Attachment 4.

On 02/10/20 a follow-up email to Ms. Mate regarding the email sent on 01/23/20 resulted in a response from Ms. Mate on 02/11/20. Ms. Mate stated this case was forwarded to Missy Vaughan and Ms. Vaughan is still investigating (See Attachment 4).

On 03/06/20 a follow-up email to Ms. Mate and Ms. Vaughan regarding the email sent 01/23/20 was sent and Ms. Mate stated she emailed the individual investigating yesterday and was expecting an answer soon.

On 03/10/20 Duke's Pipeline Integrity Manager Jim Collins stated in an email that USIC Charles Walters responded to staff's email dated 02/23/20 (See Attachment 4) as follows. *Jim, our tech does not recall stating that the main had been abandoned in July. I know that particular section of main was going to be abandoned but evidently had not been prior to the damage. Our notes on the damage ticket on 8/28 state KS was on site after the damage to abandon the main. Our damage report show that all markings in the area were destroyed and Taylor Brothers were digging on an expired ticket, per KY dig law (sic).*

Mr. Collin's email is include as Attachment 5.

On 03/16/20 Mr. Collins, provided, via email, the following:

- Project Resource Group (PRG) Recovery Notes:
 - 02/06/2020 "The only mistake we made was my office failed to renew our dig tickets in the correct time frame and I have since put a program in place to prevent this from happening again. Thank you, Robert (Digger) Taylor II" *** I emailed back asking if he can share the tickets that show a "clear" response for our file".
 - 02/06/2020 "EMAIL FROM DIGGER Yes, we had that area located several times prior to that day and every time it was located it was marked clear, the technician who located it even reviewed it on his computer with my site superintendent and told him that area was clear and that gas main had been removed. The truth was that the company was on site that day and the following day to remove it and they came over and did what they were scheduled to do anyways and then want to charge us and fine us. [...] "
 - 01/21/2020 "spoke to Digger he sd that he has been disputing this with the PSC he sd they are trying to fine him 2k and if he admits to any part of this he automatically has to pay them he sd that the line was scheduled to come out the following day and that Duke already had equipment on site he sd that the locator never marked the line correctly on 7 previous tickets he admits they made the mistake of not having a valid ticket but still feels like he's getting beat up on all sides told him I will talk to" (sic).
- Locate Tickets: 1907260801, 1902281304, 1903191277, 1907031433 & 1906170521 indicating all were marked and all said tickets were determined to be invalid/expired see Locate Ticket Summery above.
- "Claim Support Package"- PRG Invoice, PRG Damage Investigation Findings, Locate Ticket 907260801, and photographs of the damage site. The Invoice indicates Taylor Brothers Excavating was billed for the damages totaling 1,997.52 and a gas loss occurred. Note: No evidence was provided the Invoice was paid. PRG Damage Investigation Findings, Locate Ticket 907260801and photographs indicating Taylor Brothers Excavating was operating on an expired Locate Ticket (See Locate Ticket Summery above).
- PRG Photographs dated: 08/28/19 indicating the damage site and 07/30/19 confirming Locate Ticket ...0801 was marked on that date.

Mr. Collin's email and PRG Recovery Notes are include as Attachment 6. Locate Tickets are include as Attachment 7. Claim Support Package is include as Attachment 8. PRG Photographs are included as Attachment 9.

On 03/18/19 Mr. R. Taylor was informed of his options and that a \$2,000.00 Demand Letter was forthcoming.

VIOLATION

KRS 367.4911 (2) - Locate requests are valid for twenty-one (21) calendar days from the day of the initial request.

# of Previous Offences						
Excavator Last Offence Incident Date Last Offence Incider						
2 nd	4/11/2019	31509				

Attachment 1

Gas Excavation Damage Report

Duke Energy Kentucky, Inc.

Submitted 9/16/2019 Incider	1 ID: 32006		
Set back to Edit Staff E			Print (PDFForm.aspx?Rpt=GasInvestigation&IG=32006)
	Reported By:		
	Name:	Laura Mate	
	Phone:	(513) 287-2594	
	Email:	Laura.Mate@duke-energy.com	
	Gas Line Incident	Occured:	
	Date:	8/28/2019	
	Time:	5:40 PM	
	Details:		
	Reported Date:	9/16/2019 8:46 AM	

Incident Location Address:

Location:	344 Amsterdam Rd. Madonna Manor		
Address:	2344 Amsterdam Rd		
City:	la Hills		
State:	KY		
County:	Kenton		
Zip:	1017		
Confirm Code:	Υ		
Number of Customers out	: 0		
Locate Request Ticket No	: 1907260801		
Excavator:	Contractor		

Excavator Address:

First Name:	Laura
Last Name:	Taylor
Organization ID:	
Company:	Taylor Brothers Inc
Phone:	859-743-0009
Email:	LAURA@TAYLORBROS-INC.COM
Address:	3769 Madison Pike
City:	Fort Mitchell
State:	KY
Zip:	41017

Confirm Code:

Excavation Damage:

One Call notification practices not sufficient

Description of Incident Gas main damaged by backhoe.

Y

Summary Information

9/16/2019

Full details such as th cause	Locate marks were not present on site, and there was no valid locate request at the time of the incident. Taylor Brothers Excavating failed to renew their locate ticket and operated on an expired locate ticket.
Extent of the damage	2" plastic gas main damaged. Gas main was scheduled to be abandoned the following day, but was still active at time of damage.
Cost of the damage Steps taken to prever re-occurance	\$436.00 nt
Amount billed to excavator	\$436.00

Attachment 2

Ticket : 1907260801 Date: 07/26/2019 Time: 11:57 Oper: LWILLIAMS Chan:000 State: KY Cnty: KENTON City: VILLA HILLS Subdivision: Address : Street : MADONNA MNR Cross 1 : AMSTERDAM RD Location: FROM THE ABOVE INTERSECTION, TRAVEL NORTHWEST APPROX 1400 FEET TO DEAD END/ ROUND A BOUT - LOCATE 400 FEET EAST AND 400 FEET WEST OF THE DEAD END/ ROUND A BOUT - TO INCLUDE EXTENDING 800 FEET NORTH FOR THAT ENTIRE LOCATE DISTANCE • Boundary: n 39.072124 s 39.068294 w -84.592006 e -84.586820 Work type : INSTALLING UTILITIES AND SITE WORK Done for : RYAN COMPANIES Start date: 07/30/2019 Time: 12:15 Hours notice: 96/48 Priority: NORM Ug/Oh/Both: U Blasting: NO Emergency: N Duration : N/A Depth: 12 FEET Company : TAYLOR BROTHERS EXCAVATING Type: CONT Co addr : 3769 OLD KY 17 : FT MITCHELL State: KY Zip: 41017 City Caller : LAURA TAYLOR Phone: (859)356-5066 Contact : MATT TAYLOR - CELL Phone: Mobile : (859)743-0009 : (859)356-7612 Fax Email : LAURA@TAYLORBROS-INC.COM

Submitted date: 07/26/2019 Time: 11:57 Members: 0122 0130 0194 0416 0516

Ticket : 1902281304 Date: 02/28/2019 Time: 14:50 Oper: LPORTER Chan:000 State: KY Cnty: KENTON City: VILLA HILLS Subdivision: Address : Street : MADONNA MNR Cross 1 : AMSTERDAM RD Location: FROM ABOVE INTERSECTION - - - GO NORTHWEST 1400 FEET TO DEAD END - -LOCATE 800 FOOT BY 800 FOOT AREA IN GRASSY AREA : Boundary: n 39.073314 s 39.068235 w -84.592520 e -84.584814 Work type : INSTALL UTILITIES AND SITE WORK Done for : RYAN COMPANIES Start date: 03/04/2019 Time: 15:00 Hours notice: 96/48 Priority: NORM Ug/Oh/Both: U Blasting: NO Emergency: N Duration : N/A Depth: 12 FEET Company : TAYLOR BROTHERS EXCAVATING Type: CONT Co addr : 3769 OLD KY 17 City : FT MITCHELL State: KY Zip: 41017 Caller : DIGGER TAYLOR Phone: (859)356-5066 Contact : MATT TAYLOR - CELL Phone: Mobile : (859)743-0009 Fax : (859) 356-7612 Email : LAURA@TAYLORBROS-INC.COM

Submitted date: 02/28/2019 Time: 14:50 Members: 0122 0130 0194 0416 0516

Ticket : 1903191277 Date: 03/19/2019 Time: 13:20 Oper: LFRANKLIN Chan:000 State: KY Cnty: KENTON City: VILLA HILLS Subdivision: Address : Street : MADONNA MNR Cross 1 : AMSTERDAM RD Location: FROM ABOVE INTERSECTION - - - TRAVEL NORTHWEST 1400 FEET TO DEAD END - - LOCATE 800 FEET BY 800 FEET : Boundary: n 39.073314 s 39.068235 w -84.592520 e -84.584814 Work type : INSTALL UTILITIES AND SITE WORK Done for : RYAN COMPANIES Start date: 03/21/2019 Time: 13:30 Hours notice: 48/48 Priority: NORM Ug/Oh/Both: U Blasting: NO Emergency: N Duration : N/A Depth: 12 FEET Company : TAYLOR BROTHERS EXCAVATING Type: CONT Co addr : 3769 OLD KY 17 City : FT MITCHELL State: KY Zip: 41017 Caller : LAURA TAYLOR Phone: (859)356-5066 Contact : MATT TAYLOR - CELL Phone: Mobile : (859)743-0009 Fax : (859) 356-7612 Email : LAURA@TAYLORBROS-INC.COM

Submitted date: 03/19/2019 Time: 13:20 Members: 0122 0130 0194 0416 0516

Ticket : 1906170521 Date: 06/17/2019 Time: 09:06 Oper: TCARNEY Chan:000 State: KY Cnty: KENTON City: VILLA HILLS Subdivision: Address : Street : MADONNA MNR Cross 1 : AMSTERDAM RD Location: FROM THE ABOVE INTERSECTION, TRAVEL NORTHWEST APPROX 1400 FEET TO DEAD END -- LOCATE 800 FEET BY 800 FEET : Boundary: n 39.072208 s 39.068025 w -84.593040 e -84.587282 Work type : INSTALLING UTILITIES AND SITE WORK Done for : RYAN COMPANIES Start date: 06/19/2019 Time: 09:15 Hours notice: 48/48 Priority: NORM Ug/Oh/Both: U Blasting: NO Emergency: N Duration : N/A Depth: 12 FEET Company : TAYLOR BROTHERS EXCAVATING Type: CONT Co addr : 3769 OLD KY 17 City : FT MITCHELL State: KY Zip: 41017 Caller : LAURA TAYLOR Phone: (859)356-5066 Contact : MATT TAYLOR - CELL Phone: Mobile : (859)743-0009 Fax : (859) 356-7612 Email : LAURA@TAYLORBROS-INC.COM

Submitted date: 06/17/2019 Time: 09:06 Members: 0122 0130 0194 0416 0516

Ticket : 1907031433 Date: 07/03/2019 Time: 13:14 Oper: SGAETA Chan:000 State: KY Cnty: KENTON City: VILLA HILLS Subdivision: Address : Street : MADONNA MNR Cross 1 : AMSTERDAM RD Location: FROM THE ABOVE INTERSECTION, TRAVEL NORTHWEST APPROX 1400 FEET TO DEAD END/ ROUND A BOUT - LOCATE 400 FEET EAST AND 400 FEET WEST OF THE DEAD END/ ROUND A BOUT - TO INCLUDE EXTENDING 800 FEET NORTH FOR THAT ENTIRE LOCATE DISTANCE • Boundary: n 39.072124 s 39.068294 w -84.592006 e -84.586820 Work type : INSTALLING UTILITIES AND SITE WORK Done for : RYAN COMPANIES Start date: 07/08/2019 Time: 13:30 Hours notice: 120/48 Priority: NORM Ug/Oh/Both: U Blasting: NO Emergency: N Duration : N/A Depth: 12 FEET Company : TAYLOR BROTHERS EXCAVATING Type: CONT Co addr : 3769 OLD KY 17 : FT MITCHELL State: KY Zip: 41017 City Caller : LAURA TAYLOR Phone: (859)356-5066 Contact : MATT TAYLOR - CELL Phone: Mobile : (859)743-0009 : (859)356-7612 Fax Email : LAURA@TAYLORBROS-INC.COM

Submitted date: 07/03/2019 Time: 13:14 Members: 0122 0130 0194 0416 0516

Ticket : 1908281773 Date: 08/28/2019 Time: 17:15 Oper: JCARTER Chan:000 State: KY Cnty: KENTON City: VILLA HILLS Subdivision: Address : Street : MADONNA MNR Cross 1 : AMSTERDAM RD Location: FROM THE ABOVE INTERSECTION, TRAVEL NORTHWEST APPROX 1400 FEET TO DEAD END/ ROUND A BOUT - LOCATE 400 FEET EAST AND 400 FEET WEST OF THE DEAD END/ ROUND A BOUT - TO INCLUDE EXTENDING 800 FEET NORTH FOR THAT ENTIRE LOCATE DISTANCE • Boundary: n 39.072124 s 39.068294 w -84.592006 e -84.586820 Work type : INSTALLING UTILITIES AND SITE WORK Done for : RYAN COMPANIES Start date: 08/28/2019 Time: 17:15 Hours notice: 0/0 Priority: EMER Ug/Oh/Both: U Blasting: NO Emergency: Y Duration : N/A Depth: 12 FEET Company : TAYLOR BROTHERS EXCAVATING Type: CONT Co addr : 3769 OLD KY 17 City : FT MITCHELL State: KY Zip: 41017 Caller : LAURA TAYLOR Phone: (859)356-5066 Contact : MATT TAYLOR - CELL Phone: Mobile : (859)743-0009 : (859)356-7612 Fax Email : LAURA@TAYLORBROS-INC.COM Remarks : DUKE GAS LINE DAMAGED - DIGGING NORTH OF WHERE ROUND ABOUT ENDS -SOME CREW ON SITE - SITE CONTACT IS MATT TAYLOR AT 859-743-0009 - HAS NOTIFIED DUKE - DIGGING ON TICKET 1907260801

Submitted date: 08/28/2019 Time: 17:15 Members: 0122 0130 0194 0416 0516

:

DAMAGE SEE REMARKS

Ticket : 1908281773 Date: 08/28/2019 Time: 17:29 Oper: JCARTER Chan:000 Old Tkt: 1908281773 Date: 08/28/2019 Time: 17:15 Oper: JCARTER Rev: 00A State: KY Cnty: KENTON City: VILLA HILLS Subdivision: Address : Street : MADONNA MNR Cross 1 : AMSTERDAM RD Location: FROM THE ABOVE INTERSECTION, TRAVEL NORTHWEST APPROX 1400 FEET TO DEAD END/ ROUND A BOUT - LOCATE 400 FEET EAST AND 400 FEET WEST OF THE DEAD END/ ROUND A BOUT - TO INCLUDE EXTENDING 800 FEET NORTH FOR THAT ENTIRE LOCATE DISTANCE Boundary: n 39.072124 s 39.068294 w -84.592006 e -84.586820 Work type : INSTALLING UTILITIES AND SITE WORK Done for : RYAN COMPANIES Start date: 08/28/2019 Time: 17:15 Hours notice: 0/0 Priority: EMER Ug/Oh/Both: U Blasting: NO Emergency: Y Duration : N/A Depth: 12 FEET Company : TAYLOR BROTHERS EXCAVATING Type: CONT Co addr : 3769 OLD KY 17 Citv : FT MITCHELL State: KY Zip: 41017 Caller : LAURA TAYLOR Phone: (859)356-5066 Contact : MATT TAYLOR - CELL Phone: Mobile : (859)743-0009 : (859)356-7612 Fax Email : LAURA@TAYLORBROS-INC.COM Remarks : RETRANSMIT - ROBERT TAYLOR CALLED THIS TICKET IN DUKE GAS LINE DAMAGED - DIGGING NORTH OF WHERE ROUND ABOUT ENDS - SOME CREW ON SITE - SITE CONTACT IS MATT TAYLOR AT 859-743-0009 - HAS NOTIFIED DUKE - DIGGING ON TICKET 1907260801 : Submitted date: 08/28/2019 Time: 17:29 Members: 0122 0130 0194 0416 0516

RETRANSMIT SEE REMARKS

Ticket : 1908281778 Date: 08/28/2019 Time: 17:21 Oper: JCARTER Chan:000 State: KY Cnty: KENTON City: VILLA HILLS Subdivision: Address : Street : MADONNA MNR Cross 1 : AMSTERDAM RD Location: FROM THE ABOVE INTERSECTION, TRAVEL NORTHWEST APPROX 1400 FEET TO DEAD END/ ROUND A BOUT - LOCATE 400 FEET EAST AND 400 FEET WEST OF THE DEAD END/ ROUND A BOUT - TO INCLUDE EXTENDING 800 FEET NORTH FOR THAT ENTIRE LOCATE DISTANCE • Boundary: n 39.072124 s 39.068294 w -84.592006 e -84.586820 Work type : INSTALLING UTILITIES AND SITE WORK Done for : RYAN COMPANIES Start date: 08/30/2019 Time: 17:30 Hours notice: 48/48 Priority: NORM Ug/Oh/Both: U Blasting: NO Emergency: N Duration : N/A Depth: 12 FEET Company : TAYLOR BROTHERS EXCAVATING Type: CONT Co addr : 3769 OLD KY 17 : FT MITCHELL State: KY Zip: 41017 City Caller : LAURA TAYLOR Phone: (859)356-5066 Contact : MATT TAYLOR - CELL Phone: Mobile : (859)743-0009 : (859)356-7612 Fax Email : LAURA@TAYLORBROS-INC.COM

Submitted date: 08/28/2019 Time: 17:21 Members: 0122 0130 0194 0416 0516

Ticket : 1908281778 Date: 08/28/2019 Time: 17:31 Oper: JCARTER Chan:000 Old Tkt: 1908281778 Date: 08/28/2019 Time: 17:21 Oper: JCARTER Rev: 00A State: KY Cnty: KENTON City: VILLA HILLS Subdivision: Address : Street : MADONNA MNR Cross 1 : AMSTERDAM RD Location: FROM THE ABOVE INTERSECTION, TRAVEL NORTHWEST APPROX 1400 FEET TO DEAD END/ ROUND A BOUT - LOCATE 400 FEET EAST AND 400 FEET WEST OF THE DEAD END/ ROUND A BOUT - TO INCLUDE EXTENDING 800 FEET NORTH FOR THAT ENTIRE LOCATE DISTANCE Boundary: n 39.072124 s 39.068294 w -84.592006 e -84.586820 Work type : INSTALLING UTILITIES AND SITE WORK Done for : RYAN COMPANIES Start date: 08/30/2019 Time: 17:30 Hours notice: 47/47 Priority: NORM Ug/Oh/Both: U Blasting: NO Emergency: N Depth: 12 FEET Duration : N/A Company : TAYLOR BROTHERS EXCAVATING Type: CONT Co addr : 3769 OLD KY 17 City : FT MITCHELL State: KY Zip: 41017 Caller : LAURA TAYLOR Phone: (859)356-5066 Contact : MATT TAYLOR - CELL Phone: Mobile : (859)743-0009 : (859)356-7612 Fax Email : LAURA@TAYLORBROS-INC.COM Remarks : RETRANSMIT - ROBERT TAYLOR CALLED THIS TICKET IN : Submitted date: 08/28/2019 Time: 17:31 Members: 0122 0130 0194 0416 0516

RETRANSMIT SEE REMARKS

Ticket : 1909170471 Date: 09/17/2019 Time: 08:44 Oper: MEBERLE Chan:000 State: KY Cnty: KENTON City: VILLA HILLS Subdivision: Address : Street : MADONNA MNR Cross 1 : AMSTERDAM RD Location: FROM THE ABOVE INTERSECTION, TRAVEL NORTHWEST APPROX 1400 FEET TO DEAD END/ ROUND A BOUT - LOCATE 400 FEET EAST AND 400 FEET WEST OF THE DEAD END/ ROUND A BOUT - TO INCLUDE EXTENDING 800 FEET NORTH FOR THAT ENTIRE LOCATE DISTANCE • Boundary: n 39.072124 s 39.068294 w -84.592006 e -84.586820 Work type : INSTALLING UTILITIES AND SITE WORK Done for : RYAN COMPANIES Start date: 09/19/2019 Time: 09:00 Hours notice: 48/48 Priority: NORM Ug/Oh/Both: U Blasting: NO Emergency: N Duration : N/A Depth: 12 FEET Company : TAYLOR BROTHERS EXCAVATING Type: CONT Co addr : 3769 OLD KY 17 : FT MITCHELL State: KY Zip: 41017 City Caller : CORA GROGAN Phone: (859)356-5066 Contact : MATT TAYLOR - CELL Phone: Mobile : (859)743-0009 : (859)356-7612 Fax Email : LAURA@TAYLORBROS-INC.COM

Submitted date: 09/17/2019 Time: 08:44 Members: 0122 0130 0194 0416 0516

Ticket : 1911121159 Date: 11/12/2019 Time: 15:13 Oper: AHUNTER Chan:000 State: KY Cnty: KENTON City: VILLA HILLS Subdivision: Address : Street : MADONNA MNR Cross 1 : AMSTERDAM RD Location: FROM THE ABOVE INTERSECTION, TRAVEL NORTHWEST APPROX 1400 FEET TO DEAD END/ ROUND A BOUT - LOCATE 400 FEET EAST AND 400 FEET WEST OF THE DEAD END/ ROUND A BOUT - TO INCLUDE EXTENDING 800 FEET NORTH FOR THAT ENTIRE LOCATE DISTANCE • Boundary: n 39.072124 s 39.068294 w -84.592006 e -84.586820 Work type : INSTALLING UTILITIES AND SITE WORK Done for : RYAN COMPANIES Start date: 11/14/2019 Time: 15:30 Hours notice: 48/48 Priority: NORM Ug/Oh/Both: U Blasting: NO Emergency: N Duration : N/A Depth: 12 FEET Company : TAYLOR BROTHERS EXCAVATING Type: CONT Co addr : 3769 OLD KY 17 : FT MITCHELL State: KY Zip: 41017 City Caller : CORA GROGAN Phone: (859)356-5066 Contact : MATT TAYLOR - CELL Phone: Mobile : (859)743-0009 : (859)356-7612 Fax Email : LAURA@TAYLORBROS-INC.COM

Submitted date: 11/12/2019 Time: 15:13 Members: 0122 0130 0194 0416 0516

Attachment 3

KY Public Service Commission

Mr. Eric Tout,

I am writing this letter on behalf of Taylor Brothers Inc. to explain how the gas line located at 2344 Amsterdam Road Villa Hills, KY 41017 was damaged on Wednesday 08/28/2019. We were working on a site that we had been working off and on since March of 2019' and as you can see have had many DIG tickets called in. On the day of 08/28/19 my superintendent Matt Taylor called in to let us know that a gas line had been encountered and damaged and to verify that our DIG locates were up to date. At this time he was informed that our DIG tickets had expired and we called them in. Once Duke Energy and their sub-contractor had repaired (abandoned) the line, Matt called me to let me know the circumstances. He informed me that the reason he was excavating in this area without confirming that the DIG tickets were valid was because he was told and shown on the computer screen of the locator (AI) the last time it was located on Tuesday 07/30/19 that the gas line in question was abandoned and did not go past the end of the pavement. The locator also informed Matt that he had performed all the other locates when the sub-contractor for Duke Energy was there to remove the line in question. I would also add that the previous times we had this site located as you can see on the attached calendar the gas line in question was never located.

Because of the above information and the previous times that the job site was located we believed that the area in question was clear. It is our belief that even if we would have been excavating on a current DIG ticket that the line in question would not have been located and that the end result would have been the same. We are happy to answer any more questions that you might have in regards to this claim. My contact information is cell #859-393-0030 office # 859-356-5066 and email digger@taylorbros-inc.com.

Thanks,

Zho

Robert "Digger" Taylor II

2019

February

January								
М	Tu	W	Th	F	Sa			
	1	2	3	4	5			
7	8	9	10	11	12			
14	15	16	17	18	19			
21	22	23	24	25	26			
28	29	30	31					
	7 14 21	M Tu 1 7 8 14 15 21 22	M Tu W 1 2 7 8 9 14 15 16 21 22 23	M Tu W Th 1 2 3 7 8 9 10 14 15 16 17 21 22 23 24	M Tu W Th F 1 2 3 4 7 8 9 10 11 14 15 16 17 18 21 22 23 24 25			

				N	0	100	2 K
			Apri				
Su	M	Tu	W	Th	F	Sa	
	1	2	3	4	5	6	
7	8	9	10	11	12	13	
14	15	16	17	18	19	20	
21	22	23	24	25	26	27	
28	29	30					
C							

			July	1		
Su	Μ	Tu	W	Th	F	Sa
6	1	2	3	4	5	6
(7)	8	9	10	11	12	13
14	15	16	17	18	19	20
21	22			25	26	27
28	29	(30)	31			

October								
Su	Μ	Tu	W	Th	F	Sa		
	6	1	2	3	4	5		
6	(7)	8	9	10	11	12		
13	14	15	16	17	18	19		
20	21	22	23	24	25	26		
27	28	29	30	31				

Su	M	Tu	W	Th	F	Sa	
					1	2	
3	4	5	6	7	8	9	
10	11	12	13	14	15	16	
17	18	19	20	21	22	23	
24	25	26	27	28			
0	N	55	57	-			
			May				
Su	Μ	Tu	W	Th	F	Sa	
			1	2	3	4	
				1000			
5	6	7	8	9	10	11	
5 12	6 13		-	9			
	13	14	8	9 16	10 17	18	
12	13	14	8 15	9 16	10 17	18	
12 19	13 20	14 21	8 15 22	9 16 23	10 17 24	18	
12 19	13 20	14 21 28	8 15 22	9 16 23 30	10 17 24	18	
12 19	13 20 27	14 21 28	8 15 22 29	9 16 23 30	10 17 24	18	

		-				
Μ	Tu	W	Th	F	Sa	
			1	2	3	
5	6	7	8	9	10	
12	13	14	15	16	17	
	20	21	22	23	24	
26	27	21	29	30	31	

4

11

18 25

		No	vem	ber			
Su	М	Tu	W	Th	F	Sa	
					1	2	
3	4	5	6	7	8	9	
10	11	12	13	14	15	16	
17	18	19	20	21	22	23	
24	25	26	27	28	29	30	

		N	larc	h		
Su	Μ	Tu	VV	Th	F	Sa
	0				1	2
3	4	5	6	7	8	9
10	11	12	13	14	15	16
17	18	19	20	21	22	23
24	25	26	27	28	29	30
31		1				
			June	<u>.</u>		
Su	Μ	Тu	W	Th	F	Sa
						1
2	3	4	5	6	7	8
9	10	11	12	13	14	15
16	17	18	19	20	21	22
23	24	25	26	27	28	29
30						

September

Μ	Tu	W	Th	F	Sa	
2	3	4	5	6	7	
9	10	11	12	13	14	
16	17	18	19	20	21	
23	24	25	26	27	28	
30						
	2 9 16 23	2 3 9 10 16 17 23 24	2 3 4 9 10 11 16 17 18 23 24 25	2 3 4 5 9 10 11 12 16 17 18 19 23 24 25 26	2 3 4 5 6 9 10 11 12 13 16 17 18 19 20 23 24 25 26 27	M Tu W Th F Sa 2 3 4 5 6 7 9 10 11 12 13 14 16 17 18 19 20 21 23 24 25 26 27 28 30 30

December Μ Tu W Su Th F Sa 3 1 2 4 5 6 7 8 9 10 11 12 13 14 16 (17) 18 (19) 15 20 21 22 23 24 25 26 27 28 30 31 29

New Year's Day
Martin Luther King Day
Chinese New Year
Lincoln's Birthday
Valentine's Day
President's Day
Ash Wednesday
Daylight Saving (begin)
St. Patrick's Day
Vernal equinox (GMT)
April Fool's Day
Passover
Easter
Admin Assistants Day
Ramadan begins
Mother's Day
Memorial Day
Pentecost
Flag Day
Father's Day
June Solstice (GMT)
Independence Day
Labor Day
Autumnal equinox (GMT)
Rosh Hashanah
Columbus Day
Halloween
Daylight Saving (end)
Veterans Day
Thanksgiving
Hanukkah begins
December Solstice (GMT)
Christmas Day
Kwanzaa begins
New Year's Eve

2019 Calendar with Holidays by Vertex42.com

1/2/2020

5



To: TAYLOR BROTHERS EXCAVATING

Fax: LAURA@TAYLORBROS-INC.COM

Below lists utilities that were statused by USIC. Please note there may be other Utilities which include private facilities that may be present in the work area and are NOT the responsibility of USIC to locate or mark.

You are receiving this notification because your contact information is listed on the above ticket from the One Call System. If you have any questions regarding this notification, please contact USIC at 1-800-762-0592.

Ticket	Address		
1909170471	MADONNA MNR,VILLA HILLS,K	Y	
Utility Cincinnati Bell Telephone - KY	Locate Date / Time 09/19/19 06:17 AM	Status Not Marked	Detail Excavation Site Clear
Duke Energy Electric - KY	09/19/19 06:17 AM	Not Marked	Excavation Site Clear
Duke Energy Gas - KY	09/19/19 06:17 AM	Marked	Paint Only
Insight Kentucky Partners Bowling C	Green 09/19/19 06:17 AM	Not Marked	Excavation Site Clear

Stay Up-to-Date with Real-Time Access to USIC's assigned Tickets through our DigCheck Pro App. You will have the flexibility to see Open and Closed Tickets, Post Locate Photos, and Street Views! There is no cost to access our DigCheck Pro App.

Sign up by emaling First Name: Last Name: Company Name: Email Address: State or States: Phone Number: DigCheck@usicllc.com and pro

and provide your

You can download DigCheck Pro from Apple App Store or Google Play Store Now!

It's Free!



Questions or Comments:

DigCheck@usicllc.com

11/14/2019

M

Compose KUPI CONFRM 2019/11/12 #00000 19111211 Unats Sent tickets@kentucky811.org Drafts 1 to me BANKING 00000 KUPIa 11/12/2019 15:14:12 1911121159-00A NORM NEW (Consultants 2 NORMAL NOTICE Copiers-Printing-Pr... 4 Ticket : 1911121159 Date: 11/12/2019 Time: 15:13 Oper: AHUNTER Ch. **Credit Applications** State: KY Cnty: KENTON City: VILLA HILLS **Credit Card Proces...** 31 Subdivision: **Customer Request** Address : **DIG Tickets** 5 Street : MADONNA MNR Cross 1: AMSTERDAM RD Call Ins Location: FROM THE ABOVE INTERSECTION, TRAVEL NORTHWES END/ ROUND A BOUT - LOCATE 400 FEET EAST AND 400 FEET WI Marked ROUND A BOUT - TO INCLUDE EXTENDING 800 FEET NORTH FOR Digger 2 DISTANCE Employees Boundary: n 39.072124 s 39.068294 w -84.592006 e -84.586820 **Finances** Work type : INSTALLING UTILITIES AND SITE WORK Hauling Done for : RYAN COMPANIES Start date: 11/14/2019 Time: 15:30 Hours notice: 48/48 Priority: NORM **Health & Fitness** 112 Ug/Oh/Both: U Blasting: NO Emergency: N Duration : N/A Depth: 12 FEET **Hilltop Stone** INSURANCE Company : TAYLOR BROTHERS EXCAVATING Type: CONT 103 Co addr : 3769 OLD KY 17 LYKINS ENERGY City : FT MITCHELL State: KY Zip: 41017 Caller : CORA GROGAN Phone: (859)356-5066 **NKY Chamber** 3 Contact : MATT TAYLOR - CELL Phone: Mobile : (859)743-0009 **Ohio Cat** 25 Fax : (859)356-7612 Past Due Payables ... 3 Email : LAURA@TAYLORBROS-INC.COM Payroll 60 Submitted date: 11/12/2019 Time: 15:13 Personal 150 Members: 0122 0130 0194 0416 0516 PREVAILING WAGE RAT...



Laura Taylor <laura@taylorbros-inc.com>

KUPI CONFRM 2019/09/17 #00000 1909170471-00A NORM NEW

1 message

tickets@kentucky811.org <tickets@kentucky811.org> To: laura@taylorbros-inc.com Tue, Sep 17, 2019 at 8:47 AM

00000 KUPIa 09/17/2019 08:47:33 1909170471-00A NORM NEW GRID

NORMAL NOTICE

Ticket : 1909170471 Date: 09/17/2019 Time: 08:44 Oper: MEBERLE Chan:000

State: KY Cnty: KENTON City: VILLA HILLS Subdivision:

Address : Street : MADONNA MNR Cross 1 : AMSTERDAM RD Location: FROM THE ABOVE INTERSECTION, TRAVEL NORTHWEST APPROX 1400 FEET TO DEAD END/ ROUND A BOUT - LOCATE 400 FEET EAST AND 400 FEET WEST OF THE DEAD END/ ROUND A BOUT - TO INCLUDE EXTENDING 800 FEET NORTH FOR THAT ENTIRE LOCATE DISTANCE

Boundary: n 39.072124 s 39.068294 w -84.592006 e -84.586820

Work type : INSTALLING UTILITIES AND SITE WORKDone for : RYAN COMPANIESStart date: 09/19/2019 Time: 09:00 Hours notice: 48/48 Priority: NORMUg/Oh/Both: U Blasting: NOEmergency: NDuration : N/ADepth: 12 FEET

Company : TAYLOR BROTHERS EXCAVATING Type: CONT Co addr : 3769 OLD KY 17 City : FT MITCHELL State: KY Zip: 41017 Caller : CORA GROGAN Phone: (859)356-5066 Contact : MATT TAYLOR - CELL Phone: Mobile : (859)743-0009 Fax : (859)356-7612 Email : LAURA@TAYLORBROS-INC.COM

Submitted date: 09/17/2019 Time: 08:44 Members: 0122 0130 0194 0416 0516



To: TAYLOR BROTHERS EXCAVATING

Fax: LAURA@TAYLORBROS-INC.COM

Below lists utilities that were statused by USIC. Please note there may be other Utilities which include private facilities that may be present in the work area and are NOT the responsibility of USIC to locate or mark.

You are receiving this notification because your contact information is listed on the above ticket from the One Call System. If you have any questions regarding this notification, please contact USIC at 1-800-762-0592.

Ticket	Address		1. 05	2
1908281778	MADON	NA MNR,VILLA HILLS,P	x #1693)
Utility Giasianati Dall Talanhana - KX		Locate Date / Time	Status	Detail
Cincinnati Bell Telephone - KY		08/28/19 05:24 PM	Not Marked	Excavation Site Clear
Duke Energy Electric - KY		08/28/19 05:24 PM	Not Marked	Excavation Site Clear
Duke Energy Electric - Ki		00/20/13 03.241 1	Not Marked	
Duke Energy Gas - KY		08/28/19 05:24 PM	Marked	Paint and Flag
5,				5
Insight Kentucky Partners Bowling G	Green	08/28/19 05:24 PM	Not Marked	Excavation Site Clear

Stay Up-to-Date with Real-Time Access to USIC's assigned Tickets through our DigCheck Pro App. You will have the flexibility to see Open and Closed Tickets, Post Locate Photos, and Street Views! There is no cost to access our DigCheck Pro App.

Sign up by emaling First Name: Last Name: Company Name: Email Address: State or States: Phone Number: DigCheck@usicllc.com and provide your

You can download DigCheck Pro from Apple App Store or Google Play Store Now! DigCheck Powered by USIC

Questions or Comments:

DigCheck@usicllc.com

It's Free!



To: TAYLOR BROTHERS EXCAVATING

Fax: LAURA@TAYLORBROS-INC.COM

Below lists utilities that were statused by USIC. Please note there may be other Utilities which include private facilities that may be present in the work area and are NOT the responsibility of USIC to locate or mark.

You are receiving this notification because your contact information is listed on the above ticket from the One Call System. If you have any questions regarding this notification, please contact USIC at 1-800-762-0592.

Ticket 1908281773	Address MADONNA MNR,VILLA HILLS,P	r #69:	3
Utility Cincinnati Bell Telephone - KY	Locate Date / Time 08/28/19 05:25 PM	Status Not Marked	Detail Excavation Site Clear
Duke Energy Electric - KY	08/28/19 05:25 PM	Not Marked	Excavation Site Clear
Duke Energy Gas - KY	08/28/19 05:25 PM	Marked	Paint and Flag
Insight Kentucky Partners Bowling (Green 08/28/19 05:25 PM	Not Marked	Excavation Site Clear

Stay Up-to-Date with Real-Time Access to USIC's assigned Tickets through our DigCheck Pro App. You will have the flexibility to see Open and Closed Tickets, Post Locate Photos, and Street Views! There is no cost to access our DigCheck Pro App.

DigCheck@usicllc.com

Sign up by emaling First Name: Last Name: Company Name: Email Address: State or States: Phone Number:

((

You can download DigCheck Pro from Apple App Store or Google Play Store Now! DigCheck Powered by USIC

and provide your

Questions or Comments:

DigCheck@usicllc.com

It's Free!





To: TAYLOR BROTHERS EXCAVATING

Fax: LAURA@TAYLORBROS-INC.COM

Below lists utilities that were statused by USIC. Please note there may be other Utilities which include private facilities that may be present in the work area and are NOT the responsibility of USIC to locate or mark.

You are receiving this notification because your contact information is listed on the above ticket from the One Call System. If you have any questions regarding this notification, please contact USIC at 1-800-762-0592.

Ticket	Address		
1907260801	MADONNA MNR,VILLA HILLS,K	Y	
Utility Cincinnati Bell Telephone - KY	Locate Date / Time 07/30/19 01:38 PM	Status Not Marked	Detail Excavation Site Clear
Duke Energy Electric - KY	07/30/19 01:38 PM	Not Marked	Excavation Site Clear
Duke Energy Gas - KY	07/30/19 01:38 PM	Marked	Paint Only
Insight Kentucky Partners Bowling C	Green 07/30/19 01:38 PM	Not Marked	Excavation Site Clear

Stay Up-to-Date with Real-Time Access to USIC's assigned Tickets through our DigCheck Pro App. You will have the flexibility to see Open and Closed Tickets, Post Locate Photos, and Street Views! There is no cost to access our DigCheck Pro App.

Sign up by emaling First Name: Last Name: Company Name: Email Address: State or States: Phone Number:

You can download DigCheck Pro from Apple App Store or Google Play Store Now!

It's Free!



Questions or Comments:

DigCheck@usicllc.



To: TAYLOR BROTHERS EXCAVATING

Fax: LAURA@TAYLORBROS-INC.COM

Below lists utilities that were statused by USIC. Please note there may be other Utilities which include private facilities that may be present in the work area and are NOT the responsibility of USIC to locate or mark.

You are receiving this notification because your contact information is listed on the above ticket from the One Call System. If you have any questions regarding this notification, please contact USIC at 1-800-762-0592.

Ticket	Address			
1907031433	MADONNA	MNR,VILLA HILLS,K	Y	
Utility		ocate Date / Time	Status	Detail
Cincinnati Bell Telephone - KY	07	7/7/19 06:31 AM	Not Marked	Excavation Site Clear
Duke Energy Electric - KY	07	7/7/19 06:31 AM	Not Marked	Excavation Site Clear
Insight Kentucky Partners Bowling G	reen 0	7/7/19 06:31 AM	Not Marked	Excavation Site Clear

Stay Up-to-Date with Real-Time Access to USIC's assigned Tickets through our DigCheck Pro App. You will have the flexibility to see Open and Closed Tickets, Post Locate Photos, and Street Views! There is no cost to access our DigCheck Pro App.

Sign up by emaling First Name:	DigCheck@usicllc.comand provide your
Last Name:	
Company Name:	
Email Address:	
State or States:	
Phone Number:	

You can download DigCheck Pro from Apple App Store or Google Play Store Now!

It's Free!





Questions or Comments:

DigCheck@usicllc.



To: TAYLOR BROTHERS EXCAVATING

Fax: LAURA@TAYLORBROS-INC.COM

Below lists utilities that were statused by USIC. Please note there may be other Utilities which include private facilities that may be present in the work area and are NOT the responsibility of USIC to locate or mark.

You are receiving this notification because your contact information is listed on the above ticket from the One Call System. If you have any questions regarding this notification, please contact USIC at 1-800-762-0592.

Ticket	Address		
1906170521	MADONNA MNR, VILLA HILLS, K	Y	
Utility	Locate Date / Time	Status	Detail
Cincinnati Bell Telephone - KY	06/19/19 03:14 PM	Not Marked	Excavation Site Clear
Duke Energy Electric - KY	06/19/19 03:14 PM	Not Marked	Excavation Site Clear
Insight Kentucky Partners Bowling G	reen 06/19/19 03:14 PM	Not Marked	Excavation Site Clear

Stay Up-to-Date with Real-Time Access to USIC's assigned Tickets through our DigCheck Pro App. You will have the flexibility to see Open and Closed Tickets, Post Locate Photos, and Street Views! There is no cost to access our DigCheck Pro App.

Sign up by emaling	DigCheck@usicllc.comand provide your
First Name:	
Last Name:	
Company Name:	
Email Address:	
State or States:	
Phone Number:	

You can download DigCheck Pro from Apple App Store or Google Play Store Now!





Questions or Comments:

DigCheck@usicllc.

It's Free!



To: TAYLOR BROTHERS EXCAVATING

Fax: LAURA@TAYLORBROS-INC.COM

Below lists utilities that were statused by USIC. Please note there may be other Utilities which include private facilities that may be present in the work area and are NOT the responsibility of USIC to locate or mark.

You are receiving this notification because your contact information is listed on the above ticket from the One Call System. If you have any questions regarding this notification, please contact USIC at 1-800-762-0592.

Ticket	Address		
1903191277	MADONNA MNR,VILLA HILLS,K	Y	
Utility Cincinnati Bell Telephone - KY	Locate Date / Time 03/19/19 03:48 PM	Status Not Marked	Detail Excavation Site Clear
Duke Energy Electric - KY	03/19/19 03:48 PM	Not Marked	Excavation Site Clear
Insight Kentucky Partners Bowling G	Green 03/19/19 03:48 PM	Not Marked	Excavation Site Clear

Stay Up-to-Date with Real-Time Access to USIC's assigned Tickets through our DigCheck Pro App. You will have the flexibility to see Open and Closed Tickets, Post Locate Photos, and Street Views! There is no cost to access our DigCheck Pro App.

Sign up by emaling	DigCheck@usicllc.comand provide your
First Name:	
_ast Name:	
Company Name:	
Email Address:	
State or States:	
Phone Number:	

You can download DigCheck Pro from Apple App Store or Google Play Store Now!

It's Free!



Questions or Comments:

DigCheck@usicllc.



To: TAYLOR BROTHERS EXCAVATING

Fax: LAURA@TAYLORBROS-INC.COM

Below lists utilities that were statused by USIC. Please note there may be other Utilities which include private facilities that may be present in the work area and are NOT the responsibility of USIC to locate or mark.

You are receiving this notification because your contact information is listed on the above ticket from the One Call System. If you have any questions regarding this notification, please contact USIC at 1-800-762-0592.

Ticket	Address		
1902281304	MADONNA MNR,VILLA HILLS,K	Y	
Utility Cincinnati Bell Telephone - KY	Locate Date / Time 03/4/19 01:20 PM	Status Not Marked	Detail Excavation Site Clear
Duke Energy Electric - KY	03/4/19 01:20 PM	Not Marked	Excavation Site Clear
Insight Kentucky Partners Bowling C	Green 03/4/19 01:20 PM	Not Marked	Excavation Site Clear

Stay Up-to-Date with Real-Time Access to USIC's assigned Tickets through our DigCheck Pro App. You will have the flexibility to see Open and Closed Tickets, Post Locate Photos, and Street Views! There is no cost to access our DigCheck Pro App.

Sign up by emaling	DigCheck@usicllc.comand provide your
First Name:	
Last Name:	
Company Name:	
Email Address:	
State or States:	
Phone Number:	

You can download DigCheck Pro from Apple App Store or Google Play Store Now!

It's Free!



Questions or Comments:

DigCheck@usicllc.



Laura Taylor <laura@taylorbros-inc.com>

KUPI CONFRM 2020/01/02 #00000 2001021664-00A NORM NEW 1 message

tickets@kentucky811.org <tickets@kentucky811.org> To: laura@taylorbros-inc.com

Thu, Jan 2, 2020 at 3:57 PM

00000 KUPIa 01/02/2020 15:57:54 2001021664-00A NORM NEW GRID

NORMAL NOTICE REMARK

Ticket : 2001021664 Date: 01/02/2020 Time: 15:55 Oper: SHARRIS Chan:000 Old Tkt: 1912161439 Date: 12/16/2019 Time: 14:58 Oper: BKNIGHT Rev: 00A

State: KY Cnty: KENTON City: VILLA HILLS Subdivision:

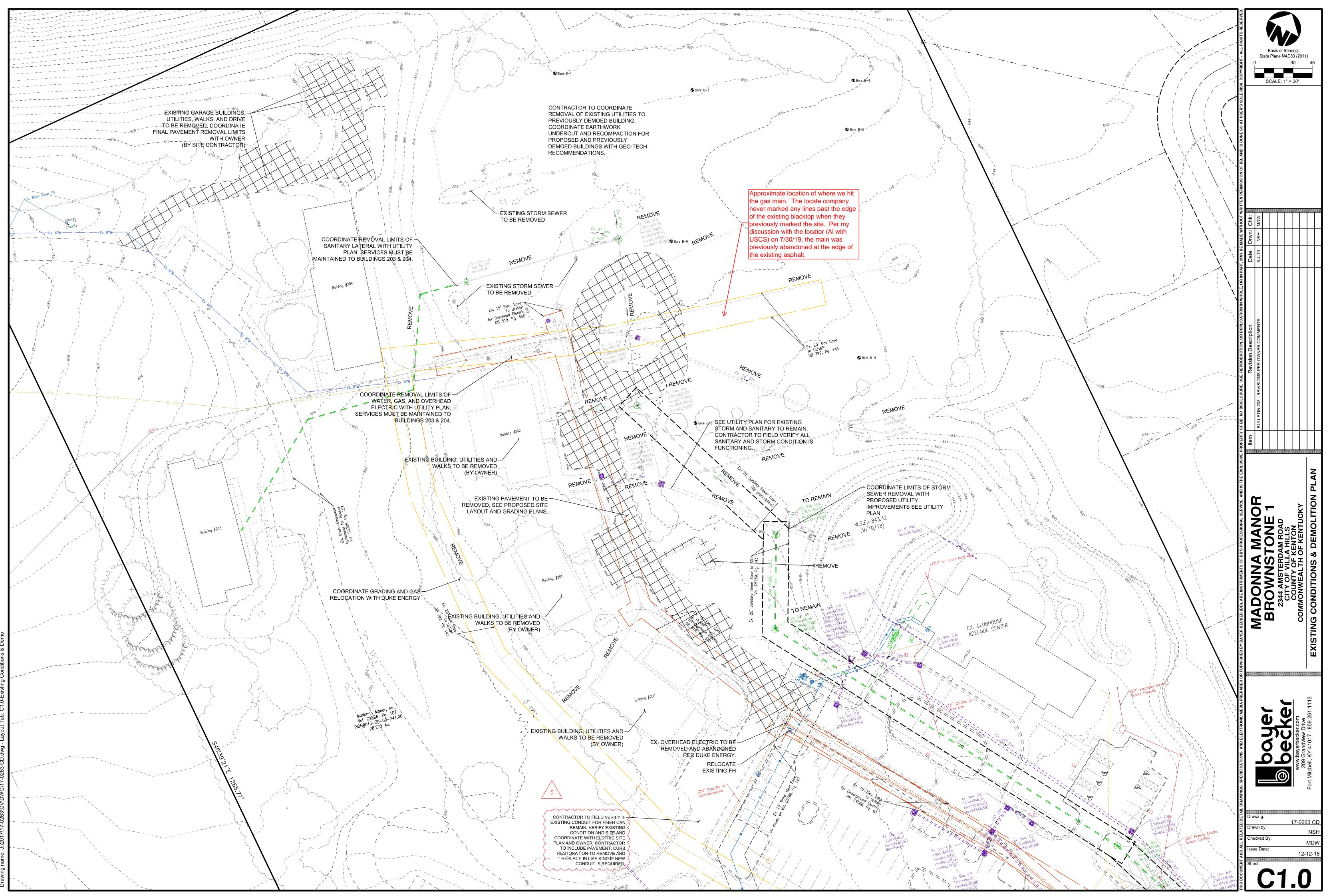
Address : Street : MADONNA MNR Cross 1 : AMSTERDAM RD Location: FROM THE INTERSECTION - TRAVEL NORTHWEST APPROX 1400 FEET TO DEAD END/ ROUND A BOUT - LOCATE 400 FEET EAST AND 400 FEET WEST OF THE DEAD END/ ROUND A BOUT - TO INCLUDE EXTENDING 800 FEET NORTH FOR THAT ENTIRE LOCATE DISTANCE

Boundary: n 39.072124 s 39.068294 w -84.592006 e -84.586820

Work type : INSTALLING UTILITIES AND SITE WORKDone for : RYAN COMPANIESStart date: 01/06/2020 Time: 16:15 Hours notice: 96/48 Priority: NORMUg/Oh/Both: U Blasting: NOEmergency: NDuration : N/ADepth: 12 FEET

Company : TAYLOR BROTHERS EXCAVATING Type: CONT Co addr : 3769 OLD KY 17 City : FT MITCHELL State: KY Zip: 41017 Caller : CORA GROGAN Phone: (859)356-5066 Contact : MATT TAYLOR - CELL Phone: Mobile : (859)743-0009 Fax : (859)356-7612 Email : LAURA@TAYLORBROS-INC.COM

Submitted date: 01/02/2020 Time: 15:55 Members: 0122 0130 0194 0416 0516



ime: Jun 04, 2019 - 2:44pm ing name: J:\2017\17-0263\CV\DWG\17-0263 CD.dwg - Layout Tab: C1.0-Existing Conditions & D

Attachment 4

Tout, Eric V (PSC)

From:	Mate, Laura L <laura.mate@duke-energy.com></laura.mate@duke-energy.com>
Sent:	Friday, March 6, 2020 9:51 AM
То:	Tout, Eric V (PSC)
Subject:	RE: 32006, 8/28/2019, 2344 Amsterdam Rd. Madonna Manor Villa Hills, TAYLOR BROTHERS HOLDING

I just sent an e-mail yesterday to the people who are investigating this. I am hoping they send a reply soon.

I will let you know.

Laura

From: Tout, Eric V (PSC) <ericv.tout@ky.gov>
Sent: Friday, March 6, 2020 9:47 AM
To: Mate, Laura L <Laura.Mate@duke-energy.com>
Cc: Vaughan, Melissa R <Melissa.Vaughan@duke-energy.com>
Subject: FW: 32006, 8/28/2019, 2344 Amsterdam Rd. Madonna Manor Villa Hills, TAYLOR BROTHERS HOLDING

Laura,

Just doing a status check on the below.

From: Mate, Laura L <Laura.Mate@duke-energy.com>
Sent: Tuesday, February 11, 2020 2:00 PM
To: Tout, Eric V (PSC) <ericv.tout@ky.gov>
Subject: RE: 32006, 8/28/2019, 2344 Amsterdam Rd. Madonna Manor Villa Hills, TAYLOR BROTHERS HOLDING

I have sent this to Missy Vaughan to answer. She is still investigating this and will hopefully reply to you soon.

Laura

From: Tout, Eric V (PSC) <<u>ericv.tout@ky.gov</u>>
Sent: Monday, February 10, 2020 1:25 PM
To: Mate, Laura L <<u>Laura.Mate@duke-energy.com</u>>
Subject: FW: 32006, 8/28/2019, 2344 Amsterdam Rd. Madonna Manor Villa Hills, TAYLOR BROTHERS HOLDING

Laura,

Following up on the below, as of today I have not received a response. Have any idea when one will be sent?

Thanks, Eric

From: Tout, Eric V (PSC) Sent: Thursday, January 23, 2020 1:06 PM

To: Mate, Laura L <<u>Laura.Mate@duke-energy.com</u>>

Subject: RE: 32006, 8/28/2019, 2344 Amsterdam Rd. Madonna Manor Villa Hills, TAYLOR BROTHERS HOLDING

Laura,

I regret to say that no this is not all I will need to determine a violation of the dig law has occurred. After each hearing our attorneys discuss with us the modifications that they recommend for additional information relating to cases in the future based upon the questions the Chairman asks and the decisions that are rendered.

Therefore to be prepared, if this goes to a hearing, I will need:

- The exact location this damage occurred, which should include <u>all</u> photographs and reports from Duke which should include third party damage reports/photos. Because the excavator provided his own map indicating the green line was hit to the right of the cul-de-sac.
- The excavator several locate tickets were obtained and 811 provided 1902281304, 1903191277, 1907031433, 1906170521& 1907260801. He stated each of these tickets were never marked at the damage location. I will need <u>all</u> per-excavation photos associated with each ticket. Also provide information that the listed tickets are within in the scope of the ticket.
- The excavator states that on 07/30/19 "AI" of USIC sated the line was abandoned and did not go past the end of the pavement. "AI" also informed the excavator that he performed all the other locates for Duke's sub-contractor when this line was to be removed. Provide any information that confirms or disputes this.

I have attached the information the excavator has provide and copies of the locate tickets please review to get a better understanding of what the excavator is claiming.

I hope this gives you a better understanding of our process and that accusations made on a Damage Report should be supported by evidence.

I respectfully request this information as soon as possible.

Thanks, Eric

From: Mate, Laura L <<u>Laura.Mate@duke-energy.com</u>>
Sent: Thursday, January 23, 2020 10:46 AM
To: Tout, Eric V (PSC) <<u>ericv.tout@ky.gov</u>>
Subject: RE: 32006, 8/28/2019, 2344 Amsterdam Rd. Madonna Manor Villa Hills, TAYLOR BROTHERS HOLDING

The gas main was scheduled to be abandoned on 8/29/2019, but it had not been abandoned yet.

Below is a screenshot from our mapping system. The gray line shows the line that is now abandoned and the red circle is the location of the damage when it was still active.

Taylor Brother's locate ticket, 1907260801 was called in on 7/26/2019 and had expired at the time of the damage. That should be all you need to find them in violation of the dig law.



From: Tout, Eric V (PSC) <<u>ericv.tout@ky.gov</u>>
Sent: Thursday, January 23, 2020 10:03 AM
To: Mate, Laura L <<u>Laura.Mate@duke-energy.com</u>>
Subject: 32006, 8/28/2019, 2344 Amsterdam Rd. Madonna Manor Villa Hills, TAYLOR BROTHERS HOLDING

*** Exercise caution. This is an EXTERNAL email. DO NOT open attachments or click links from unknown senders or unexpected email. ***

Laura,

Need to know if this line was abandon and the date. If it is abandoned do you have maps prior to the damage?

Thanks, Eric V. Tout Kentucky Public Services Commission Division of Inspections / Damage Prevention 211 Sower Blvd., Frankfort, KY 40601 Office: 502-782-2622 *Fax:* 502-564-1582

Attachment 5

Tout, Eric V (PSC)

From:	Collins, Jim <jim.collins@duke-energy.com></jim.collins@duke-energy.com>
Sent:	Tuesday, March 10, 2020 10:14 AM
То:	Tout, Eric V (PSC); Litmer, Bret; Mate, Laura L; Vaughan, Melissa R; Walker, Kenneth C.
Cc:	Gowins, John E (PSC)
Subject:	FW: 32006, 8/28/2019, 2344 Amsterdam Rd. Madonna Manor Villa Hills, TAYLOR
-	BROTHERS HOLDING

Eric,

Please see the below response from USIC on this damage. Let me know if you need any other additional information.

Thanks

Jim Collins, PE Duke Energy Manager, Damage Prevention (O) 513-287-1426 (M) 513-441-9680

From: Walters, Charles <CharlesWalters@usicllc.com>
Sent: Monday, March 9, 2020 11:44 AM
To: Collins, Jim <Jim.Collins@duke-energy.com>
Cc: Mate, Laura L <Laura.Mate@duke-energy.com>; Litmer, Bret <Bret.Litmer@duke-energy.com>
Subject: Re: 32006, 8/28/2019, 2344 Amsterdam Rd. Madonna Manor Villa Hills, TAYLOR BROTHERS HOLDING

Jim, our tech does not recall stating that the main had been abandoned in July. I know that particular section of main was going to be abandoned but evidently had not been prior to the damage. Our notes on the damage ticket on 8/28 state KS was on site after the damage to abandon the main.

Our damage report show that all markings in the area were destroyed and Taylor Brothers were digging on an expired ticket, per KY dig law.

CJ

Attachment 6

Tout, Eric V (PSC)

From:	Collins, Jim <jim.collins@duke-energy.com></jim.collins@duke-energy.com>
Sent:	Monday, March 16, 2020 7:01 AM
То:	Tout, Eric V (PSC); Mate, Laura L; Litmer, Bret; Vaughan, Melissa R
Subject:	FW: 32006, 8/28/2019, 2344 Amsterdam Rd. Madonna Manor Villa Hills, TAYLOR BROTHERS HOLDING
Attachments:	Recovery Notes.pdf; Locate Ticket Info.pdf; 425337 - Claim Support Package.pdf; DK_ 425337_Images2.pdf

CAUTION PDF attachments may contain links to malicious sites. Please contact the COT Service Desk <u>ServiceCorrespondence@ky.gov</u> for any assistance.

Eric,

Below and attached is the response from PRG. I was able to include the pre-dig photos that AJ mentioned in his email.

Please let me know if you received this email since the picture PDF is large and if you need any additional information.

Thanks

Jim Collins, PE Duke Energy Manager, Damage Prevention (O) 513-287-1426 (M) 513-441-9680

From: AJ Wray <awray@prgconsulting.net>
Sent: Friday, March 6, 2020 10:34 AM
To: Collins, Jim <Jim.Collins@duke-energy.com>
Cc: Mate, Laura L <Laura.Mate@duke-energy.com>; Vaughan, Melissa R <Melissa.Vaughan@duke-energy.com>; Litmer, Bret <Bret.Litmer@duke-energy.com>; Davis, Michael -prgconsulting <mdavis@prgconsulting.net>
Subject: Re: 32006, 8/28/2019, 2344 Amsterdam Rd. Madonna Manor Villa Hills, TAYLOR BROTHERS HOLDING

Attached is the requested information. I have included the locate ticket information for the referenced locate tickets, however I am unable to attach all of the associated Pre-Dig photos due to the size of the files and quantity of Photos. All mentioned locate tickets were within the scope of work as well as expired.

I have also included Notes from our recovery staff regarding the dialogue with the damager party. Please review this information since the invoice is included as well.

Respectfully Submitted,

A.J. Wray

Senior Field Manager - OPD Power & Gas

P: 616-446-7392

1819 East Blvd. | Charlotte, NC | 28203

http://www.prgus.com/

From: Tout, Eric V (PSC) <<u>ericv.tout@ky.gov</u>>
Sent: Friday, March 6, 2020 9:47 AM
To: Mate, Laura L <<u>Laura.Mate@duke-energy.com</u>>
Cc: Vaughan, Melissa R <<u>Melissa.Vaughan@duke-energy.com</u>>
Subject: FW: 32006, 8/28/2019, 2344 Amsterdam Rd. Madonna Manor Villa Hills, TAYLOR BROTHERS HOLDING

Laura,

Just doing a status check on the below.

From: Mate, Laura L <Laura.Mate@duke-energy.com>
Sent: Tuesday, February 11, 2020 2:00 PM
To: Tout, Eric V (PSC) <ericv.tout@ky.gov>
Subject: RE: 32006, 8/28/2019, 2344 Amsterdam Rd. Madonna Manor Villa Hills, TAYLOR BROTHERS HOLDING

I have sent this to Missy Vaughan to answer. She is still investigating this and will hopefully reply to you soon.

Laura

From: Tout, Eric V (PSC) <<u>ericv.tout@ky.gov</u>>
Sent: Monday, February 10, 2020 1:25 PM
To: Mate, Laura L <<u>Laura.Mate@duke-energy.com</u>>
Subject: FW: 32006, 8/28/2019, 2344 Amsterdam Rd. Madonna Manor Villa Hills, TAYLOR BROTHERS HOLDING

Laura,

Following up on the below, as of today I have not received a response. Have any idea when one will be sent?

Thanks,

Eric

From: Tout, Eric V (PSC)
Sent: Thursday, January 23, 2020 1:06 PM
To: Mate, Laura L <<u>Laura.Mate@duke-energy.com</u>>
Subject: RE: 32006, 8/28/2019, 2344 Amsterdam Rd. Madonna Manor Villa Hills, TAYLOR BROTHERS HOLDING

Laura,

I regret to say that no this is not all I will need to determine a violation of the dig law has occurred. After each hearing our attorneys discuss with us the modifications that they recommend for additional information relating to cases in the future based upon the questions the Chairman asks and the decisions that are rendered.

Therefore to be prepared, if this goes to a hearing, I will need:

- The exact location this damage occurred, which should include <u>all</u> photographs and reports from Duke which should include third party damage reports/photos. Because the excavator provided his own map indicating the green line was hit to the right of the cul-de-sac.
- The excavator several locate tickets were obtained and 811 provided 1902281304, 1903191277, 1907031433, 1906170521& 1907260801. He stated each of these tickets were never marked at the damage location. I will need <u>all</u> per-excavation photos associated with each ticket. Also provide information that the listed tickets are within in the scope of the ticket.
- The excavator states that on 07/30/19 "Al" of USIC sated the line was abandoned and did not go past the end of the pavement. "Al" also informed the excavator that he performed all the other locates for Duke's subcontractor when this line was to be removed. Provide any information that confirms or disputes this.

I have attached the information the excavator has provide and copies of the locate tickets please review to get a better understanding of what the excavator is claiming.

I hope this gives you a better understanding of our process and that accusations made on a Damage Report should be supported by evidence.

I respectfully request this information as soon as possible.

Т	ha	n	ks.
	••••		· · · · ,

Eric

From: Mate, Laura L <Laura.Mate@duke-energy.com>
Sent: Thursday, January 23, 2020 10:46 AM
To: Tout, Eric V (PSC) <ericv.tout@ky.gov>
Subject: RE: 32006, 8/28/2019, 2344 Amsterdam Rd. Madonna Manor Villa Hills, TAYLOR BROTHERS HOLDING

The gas main was scheduled to be abandoned on 8/29/2019, but it had not been abandoned yet.

Below is a screenshot from our mapping system. The gray line shows the line that is now abandoned and the red circle is the location of the damage when it was still active.

Taylor Brother's locate ticket, 1907260801 was called in on 7/26/2019 and had expired at the time of the damage. That should be all you need to find them in violation of the dig law.



From: Tout, Eric V (PSC) <<u>ericv.tout@ky.gov</u>>
Sent: Thursday, January 23, 2020 10:03 AM
To: Mate, Laura L <<u>Laura.Mate@duke-energy.com</u>>
Subject: 32006, 8/28/2019, 2344 Amsterdam Rd. Madonna Manor Villa Hills, TAYLOR BROTHERS HOLDING

*** Exercise caution. This is an EXTERNAL email. DO NOT open attachments or click links from unknown senders or unexpected email. ***

Laura,

Need to know if this line was abandon and the date. If it is abandoned do you have maps prior to the damage?

Thanks,

Eríc V. Tout

Kentucky Public Services Commission

Division of Inspections / Damage Prevention

211 Sower Blvd., Frankfort, KY 40601

Office: 502-782-2622

Fax: 502-564-1582

Recovery Notes from PRG

Gspoke to Digger he sd that he has been disputing this with the PSC he sd they are trying to fine him 2k and if he admits to any part of this he automatically has to pay them he sd that the line was scheduled to come out the following day and that Duke already had equipment on site he sd that the locator never marked the line correctly on 7 previous tickets he admits they made the mistake of not having a valid ticket but still feels like he's getting beat up on all sides told him I will talk to

02/06/2020 16:03 (EST)	EMAIL FROM DIGGER - "Yes, we had that area located several times prior to that day and every time it was located it was marked clear, the technician who located it even reviewed it on his computer with my site superintendent and told him that area was clear and that gas main had been removed. The truth was that the company was on site that day and the following day to remove it and they came over and did what they were scheduled to do anyways and then want to charge us and fine us. [] "
02/06/2020 16:03 (EST)	CONT "The only mistake we made was my office failed to renew our dig tickets in the correct time frame and I have since put a program in place to prevent this from happening again. Thank you, Robert (Digger) Taylor II" *** I emailed back asking if he can share the tickets that show a "clear" response for our file

Attachment 7

0516 00052 KUPIA 07/26/2019 11:59:56 1907260801-00A NORM NEW GRID NORMAL NOTICE Ticket : 1907260801 Date: 07/26/2019 Time: 11:57 Oper: LWILLIAMS Chan:000 State: KY Cnty: KENTON City: VILLA HILLS Subdivision: Address : Street : MADONNA MNR Cross 1 : AMSTERDAM RD Location: FROM THE ABOVE INTERSECTION, TRAVEL NORTHWEST APPROX 1400 FEET TO DEAD END/ ROUND A BOUT - LOCATE 400 FEET EAST AND 400 FEET WEST OF THE DEAD END/ ROUND A BOUT - TO INCLUDE EXTENDING 800 FEET NORTH FOR THAT ENTIRE LOCATE DISTANCE : Boundary: n 39.072124 s 39.068294 w -84.592006 e -84.586820 Work type : INSTALLING UTILITIES AND SITE WORK Done for : RYAN COMPANIES Start date: 07/30/2019 Time: 12:15 Hours notice: 96/48 Priority: NORM Ug/Oh/Both: U Blasting: NO Emergency: N Duration : N/A Depth: 12 FEET Company : TAYLOR BROTHERS EXCAVATING Type: CONT Co addr : 3769 OLD KY 17 City : FT MITCHELL State: KY Zip: 41017 Caller : LAURA TAYLOR Phone: (859)356-5066 Contact : MATT TAYLOR - CELL Phone: Mobile : (859)743-0009 Fax : (859)356-7612 Email : LAURA@TAYLORBROS-INC.COM Submitted date: 07/26/2019 Time: 11:57 Members: 0122 0130 0194 0416 0516

Duke Energy	Marked -	07/30/2019	07/30/2019	Yes
Gas - KY	Paint Only	03:38 PM*	03:38 PM*	res

0416 00087 KUPIA 02/28/2019 15:06:40 1902281304-00A NORM NEW GRID NORMAL NOTICE Ticket : 1902281304 Date: 02/28/2019 Time: 14:50 Oper: LPORTER Chan:000 State: KY Cnty: KENTON City: VILLA HILLS Subdivision: Address : Street : MADONNA MNR Cross 1 : AMSTERDAM RD Location: FROM ABOVE INTERSECTION - - - GO NORTHWEST 1400 FEET TO DEAD END -LOCATE 800 FOOT BY 800 FOOT AREA IN GRASSY AREA Boundary: n 39.073314 s 39.068235 w -84.592520 e -84.584814 Work type : INSTALL UTILITIES AND SITE WORK Done for : RYAN COMPANIES Start date: 03/04/2019 Time: 15:00 Hours notice: 96/48 Priority: NORM Ug/Oh/Both: U Blasting: NO Emergency: N Duration : N/A Depth: 12 FEET Company : TAYLOR BROTHERS EXCAVATING Type: CONT Co addr : 3769 OLD KY 17 City : FT MITCHELL State: KY Zip: 41017 Caller : DIGGER TAYLOR Phone: (859)356-5066 Contact : MATT TAYLOR - CELL Phone: Mobile : (859)743-0009 : (859)356-7612 Fax Email : LAURA@TAYLORBROS-INC.COM Submitted date: 02/28/2019 Time: 14:50

Duke Energy	Marked -	03/04/2019	03/04/2019	Yes
Gas - KY	Untonable Line	01:11 PM*	03:20 PM*	res

0516 00077 KUPIA 03/19/2019 13:22:25 1903191277-00A NORM NEW GRID NORMAL NOTICE Ticket : 1903191277 Date: 03/19/2019 Time: 13:20 Oper: LFRANKLIN Chan:000 State: KY Cnty: KENTON City: VILLA HILLS Subdivision: Address : Street : MADONNA MNR Cross 1 : AMSTERDAM RD Location: FROM ABOVE INTERSECTION - - - TRAVEL NORTHWEST 1400 FEET TO DEAD END - - LOCATE 800 FEET BY 800 FEET Boundary: n 39.073314 s 39.068235 w -84.592520 e -84.584814 Work type : INSTALL UTILITIES AND SITE WORK Done for : RYAN COMPANIES Start date: 03/21/2019 Time: 13:30 Hours notice: 48/48 Priority: NORM Ug/Oh/Both: U Blasting: NO Emergency: N Duration : N/A Depth: 12 FEET Company : TAYLOR BROTHERS EXCAVATING Type: CONT Co addr : 3769 OLD KY 17 City : FT MITCHELL State: KY Zip: 41017 Caller : LAURA TAYLOR Phone: (859)356-5066 Contact : MATT TAYLOR - CELL Phone: Mobile : (859)743-0009 : (859)356-7612 Fax Email : LAURA@TAYLORBROS-INC.COM Submitted date: 03/19/2019 Time: 13:20

Duke Energy	Marked -	03/19/2019	03/19/2019	Yes
Gas - KY	Untonable Line	05:32 PM*	05:48 PM*	res

0416 00111 KUPIA 07/03/2019 13:19:10 1907031433-00A NORM NEW GRID NORMAL NOTICE Ticket : 1907031433 Date: 07/03/2019 Time: 13:14 Oper: SGAETA Chan:000 State: KY Cnty: KENTON City: VILLA HILLS Subdivision: Address : Street : MADONNA MNR Cross 1 : AMSTERDAM RD Location: FROM THE ABOVE INTERSECTION, TRAVEL NORTHWEST APPROX 1400 FEET TO DEAD END/ ROUND A BOUT - LOCATE 400 FEET EAST AND 400 FEET WEST OF THE DEAD END/ ROUND A BOUT - TO INCLUDE EXTENDING 800 FEET NORTH FOR THAT ENTIRE LOCATE DISTANCE : Boundary: n 39.072124 s 39.068294 w -84.592006 e -84.586820 Work type : INSTALLING UTILITIES AND SITE WORK Done for : RYAN COMPANIES Start date: 07/08/2019 Time: 13:30 Hours notice: 120/48 Priority: NORM Ug/Oh/Both: U Blasting: NO Emergency: N Duration : N/A Depth: 12 FEET Company : TAYLOR BROTHERS EXCAVATING Type: CONT Co addr : 3769 OLD KY 17 City : FT MITCHELL State: KY Zip: 41017 Caller : LAURA TAYLOR Phone: (859)356-5066 Contact : MATT TAYLOR - CELL Phone: Mobile : (859)743-0009 Fax : (859)356-7612 Email : LAURA@TAYLORBROS-INC.COM Submitted date: 07/03/2019 Time: 13:14

Duke Energy	Marked -	07/07/2019	07/07/2019	Yes
Gas - KY	Untonable Line	08:29 AM*	08:31 AM*	162

0416 00071 KUPIA 06/17/2019 09:10:02 1906170521-00A NORM NEW GRID NORMAL NOTICE Ticket : 1906170521 Date: 06/17/2019 Time: 09:06 Oper: TCARNEY Chan:000 State: KY Cnty: KENTON City: VILLA HILLS Subdivision: Address : Street : MADONNA MNR Cross 1 : AMSTERDAM RD Location: FROM THE ABOVE INTERSECTION, TRAVEL NORTHWEST APPROX 1400 FEET TO DEAD END -- LOCATE 800 FEET BY 800 FEET Boundary: n 39.072208 s 39.068025 w -84.593040 e -84.587282 Work type : INSTALLING UTILITIES AND SITE WORK Done for : RYAN COMPANIES Start date: 06/19/2019 Time: 09:15 Hours notice: 48/48 Priority: NORM Ug/Oh/Both: U Blasting: NO Emergency: N Duration : N/A Depth: 12 FEET Company : TAYLOR BROTHERS EXCAVATING Type: CONT Co addr : 3769 OLD KY 17 City : FT MITCHELL State: KY Zip: 41017 Caller : LAURA TAYLOR Phone: (859)356-5066 Contact : MATT TAYLOR - CELL Phone: Mobile : (859)743-0009 : (859)356-7612 Fax Email : LAURA@TAYLORBROS-INC.COM Submitted date: 06/17/2019 Time: 09:06

Duke Energy	Marked -	06/19/2019	06/19/2019	Yes
Gas - KY	Untonable Line	05:04 PM*	05:14 PM*	res

Attachment 8





INVOICE

Please Make Check Payable to: Project Resources Group

Remit to:	Project Resources Group, Inc. Attn. Damage Claims 5340 S. Quebec St., Suite 250S Greenwood Village, CO 80111		Invoice # Date: Terms: Conf. Code #	DK-425337 November 14, 2019 Due Upon Receipt J3KGF
	EIN: 84-1576547			
Responsib	le for Damages:			mage Occurred:
	Taylor Brothers Excavating 3769 Old KY 17	8/28/2019	2344 Amsterda Villa Hills, KY 4	
	Ft. Mitchell, KY 41017			1017
abor and	Materials Costs:			
		<u>Units</u>	Unit Rate	Amount
Internal Lab		2.00	\$46.95	¢02.00
	Mechanic III - Gas Systems Operations Mechanic Operator III	1.50	\$46.95 \$55.99	\$93.90 \$83.99
	Gas Systms Opr Mech I	2.00	\$00.99 \$97.57	\$03.99 \$195.14
	Mechanic Operator I	1.50	\$73.51	\$110.27
	Mechanic Operator III	1.50	\$56.18	\$84.27
	Groundperson	1.50	\$42.00	\$63.00
	Mechanic Operator III OT	2.00	\$73.45	\$146.90
	Mechanic Operator I OT	2.30	\$96.44	\$221.81
	Mechanic Operator III OT	2.30	\$73.70	\$169.51
	Groundperson OT	2.00	\$55.09	\$110.18
	Emergency Call Out	1.00	\$175.00	\$175.00
	Pickup 1/2 Ton	2.00	\$2.54	\$5.08
	SRW Utility, Stake, Flat	2.00	\$8.41	\$16.82
	DRW 15-26K Utility, Stake, Flat, Dump	3.80	\$15.60	\$59.28
	Damage Investigation/Quality Control	0.00	\$10.00	\$400.00
	Sub-Total			\$1,935.14
Other Costs	8			
	Loss of Gas	1.00	\$51.33	<u>\$51.33</u>
	Sub-Total			\$51.33
Material Co	sts			
	Cap; Pipe	1.00	\$11.05	<u>\$11.05</u>
	Sub-Total			\$11.05
				ļ
		Invoice Total		\$1,997.52

Please Make Check Payable to: Project Resources Group

For questions regarding this invoice, please contact: Kevin Curry, (720) 580-2011 or via email kcurry@prgconsulting.net



Damage Investigation Findings

PRG CLAIM:	DK-425337
DATE OF DAMAGE:	08/28/2019 @ 01:10 PM
NOTIFICATION:	08/28/2019 @ 01:14 PM
ARRIVAL:	08/28/2019 @ 01:55 PM
LOCATION:	2344 Amsterdam Rd, Villa Hills, KY 41017
LOCATE INVESTIGATION #:	22320190828014
INVESTIGATOR:	Clark Sabo

SUMMARIES

On Wednesday, August 28, 2019, at 01:14 PM PRG was notified of damages to gas services that occurred at 2344 Amsterdam Road in Villa Hills, Ohio. The above stated location is a building on the north side of Amsterdam Road. Duke Energy's gas service runs parallel to Amsterdam Road.

A backhoe owned and operated by Taylor Brothers Excavating came into contact with Duke Energy's twoinch underground plastic curb to meter gas service while installing utilities. As a result of the contact Duke Technician and crew were dispatched to complete the repair of the gas services.



DETERMINATION

It has been determined that on August 28, 2019, at 01:10 PM a backhoe operated by Taylor Brothers Excavating struck a two-inch underground plastic curb to meter gas service owned by Duke Energy. Locate marks were not present on site, and there was no valid locate request at the time of the incident. Taylor Brothers Excavating failed to renew their locate ticket and operated on an expired locate ticket on August 28, 2019. As a result of this incident Duke Energy technicians were deployed on site. Evidence has been gathered, photos provided below.



ROOT CAUSE

It has been determined through a thorough investigation that the root cause of the damage to Duke Energy's underground facility at the above stated location is the responsibility of Taylor Brothers Excavating for failing to maintain locate ticket status on August 28, 2019.

0516 00052 KUPIa 07/26/2019 11:59:56 1907260801-00A NORM NEW GRID NORMAL NOTICE Ticket : 1907260801 Date: 07/26/2019 Time: 11:57 Oper: LWILLIAMS Chan:000 State: KY Cnty: KENTON City: VILLA HILLS Subdivision: Address : Street : MADONNA MNR Cross 1 : AMSTERDAM RD Location: FROM THE ABOVE INTERSECTION, TRAVEL NORTHWEST APPROX 1400 FEET TO DEAD END/ ROUND A BOUT - LOCATE 400 FEET EAST AND 400 FEET WEST OF THE DEAD END/ ROUND A BOUT - TO INCLUDE EXTENDING 800 FEET NORTH FOR THAT ENTIRE LOCATE DISTANCE • Boundary: n 39.072124 s 39.068294 w -84.592006 e -84.586820 Work type : INSTALLING UTILITIES AND SITE WORK Done for : RYAN COMPANIES Start date: 07/30/2019 Time: 12:15 Hours notice: 96/48 Priority: NORM Ug/Oh/Both: U Blasting: NO Emergency: N Depth: 12 FEET Duration : N/A Company : TAYLOR BROTHERS EXCAVATING Type: CONT Co addr : 3769 OLD KY 17 City : FT MITCHELL State: KY Zip: 41017 Caller : LAURA TAYLOR Phone: (859)356-5066 Contact : MATT TAYLOR - CELL Phone: Mobile : (859)743-0009 Fax : (859)356-7612 Email : LAURA@TAYLORBROS-INC.COM Submitted date: 07/26/2019 Time: 11:57 Members: 0122 0130 0194 0416 0516 _____ Email From: tickets@kentucky811.org Email Subject: KUPI 0516 2019/07/26 #00052 1907260801-00A NORM NEW Email Recv Date: 2019-07-26 10:59:56 CDT Email Sent Date: 2019-07-26 10:59:56 CDT Email host: tickets7.811tickets.com Email user: 811.ky.oc-duk Email To: 811.ky.oc-duk@tickets.811tickets.com Email ContentType: text/plain; charset=us-ascii Email Timestamp: 2019-07-26 11:01:18 CDT





425337 - Investigator1.jpeg



425337 - Investigator2.jpeg



425337 - Investigator3.jpeg



425337 - Investigator4.jpeg





425337 - Investigator5.jpeg

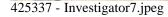


425337 - Investigator7.jpeg

Page: 1429537 - Investigator8.jpeg



Attachment 9



Page: 14253374 Investigator8.jpeg















Amsterdam 344 Amsterdam Rd Villa Hills KY 41017

United States ug 28, 2019 at 2:15:10 PM

425337 - Investigator4.jpeg





425337 - Investigator2.jpeg









Property of United States Infrastructure Corporation Photo created on 07/30/2019 14:23:42 PM EDT

425337 - Locate Pre-Dig1.jpg

Property of United States Infrastructure Corporation Photo created on 07/30/2019 14:23:48 PM EDT

425337 - Locate Pre-Dig2.jpg





Property of United States Infrastructure Corporation Photo created on 07/30/2019 14:23:51 PM EDT

425337 - Locate Pre-Dig3.jpg

Property of United States Infrastructure Corporation Photo created on 07/30/2019 14:23:52 PM EDT

425337 - Locate Pre-Dig4.jpg



Property of United States Infrastructure Corporation Photo created on 07/30/2019 14:23:54 PM EDT

425337 - Locate Pre-Dig5.jpg

Property of United States Infrastructure Corporation Photo created on 07/30/2019 14:23:55 PM EDT

425337 - Locate Pre-Dig6.jpg





Property of United States Infrastructure Corporation Photo created on 07/30/2019 14:23:58 PM EDT

425337 - Locate Pre-Dig7.jpg

Property of United States Infrastructure Corporation Photo created on 07/30/2019 14:24:00 PM EDT

425337 - Locate Pre-Dig8.jpg





Property of United States Infrastructure Corporation Photo created on 07/30/2019 14:24:03 PM EDT

425337 - Locate Pre-Dig9.jpg

Property of United States Infrastructure Corporation Photo created on 07/30/2019 14:24:07 PM EDT

425337 - Locate Pre-Dig10.jpg





Property of United States Infrastructure Corporation Photo created on 07/30/2019 14:24:09 PM EDT

425337 - Locate Pre-Dig11.jpg

Property of United States Infrastructure Corporation Photo created on 07/30/2019 14:27:31 PM EDT

425337 - Locate Pre-Dig12.jpg





Property of United States Infrastructure Corporation Photo created on 07/30/2019 14:27:33 PM EDT

425337 - Locate Pre-Dig13.jpg

Property of United States Infrastructure Corporation Photo created on 07/30/2019 14:27:35 PM EDT

425337 - Locate Pre-Dig14.jpg





Property of United States Infrastructure Corporation Photo created on 07/30/2019 14:27:37 PM EDT

425337 - Locate Pre-Dig15.jpg

Property of United States Infrastructure Corporation Photo created on 07/30/2019 14:27:40 PM EDT

425337 - Locate Pre-Dig16.jpg





Property of United States Infrastructure Corporation Photo created on 07/30/2019 14:27:42 PM EDT

425337 - Locate Pre-Dig17.jpg

Property of United States Infrastructure Corporation Photo created on 07/30/2019 14:27:43 PM EDT

425337 - Locate Pre-Dig18.jpg





Property of United States Infrastructure Corporation Photo created on 07/30/2019 14:27:45 PM EDT

425337 - Locate Pre-Dig19.jpg

Property of United States Infrastructure Corporation Photo created on 07/30/2019 14:27:47 PM EDT

425337 - Locate Pre-Dig20.jpg





Property of United States Infrastructure Corporation Photo created on 07/30/2019 14:27:49 PM EDT

425337 - Locate Pre-Dig21.jpg

Property of United States Infrastructure Corporation Photo created on 07/30/2019 14:27:51 PM EDT

425337 - Locate Pre-Dig22.jpg





Property of United States Infrastructure Corporation Photo created on 07/30/2019 14:27:54 PM EDT

425337 - Locate Pre-Dig23.jpg

Property of United States Infrastructure Corporation Photo created on 07/30/2019 14:27:56 PM EDT

425337 - Locate Pre-Dig24.jpg






Property of United States Infrastructure Corporation Photo created on 07/30/2019 14:27:57 PM EDT

425337 - Locate Pre-Dig25.jpg

Property of United States Infrastructure Corporation Photo created on 07/30/2019 14:28:00 PM EDT

425337 - Locate Pre-Dig26.jpg





Property of United States Infrastructure Corporation Photo created on 07/30/2019 14:28:14 PM EDT

425337 - Locate Pre-Dig27.jpg

Property of United States Infrastructure Corporation Photo created on 07/30/2019 14:28:19 PM EDT

425337 - Locate Pre-Dig28.jpg





Property of United States Infrastructure Corporation Photo created on 07/30/2019 14:28:29 PM EDT

425337 - Locate Pre-Dig29.jpg

Property of United States Infrastructure Corporation Photo created on 07/30/2019 14:28:31 PM EDT

425337 - Locate Pre-Dig30.jpg





Property of United States Infrastructure Corporation Photo created on 07/30/2019 14:28:36 PM EDT

425337 - Locate Pre-Dig31.jpg

Property of United States Infrastructure Corporation Photo created on 07/30/2019 14:28:37 PM EDT

425337 - Locate Pre-Dig32.jpg





Property of United States Infrastructure Corporation Photo created on 07/30/2019 14:28:43 PM EDT

425337 - Locate Pre-Dig33.jpg

Property of United States Infrastructure Corporation Photo created on 07/30/2019 14:28:46 PM EDT

425337 - Locate Pre-Dig34.jpg





Property of United States Infrastructure Corporation Photo created on 07/30/2019 14:28:53 PM EDT

425337 - Locate Pre-Dig35.jpg

Property of United States Infrastructure Corporation Photo created on 07/30/2019 14:29:06 PM EDT

425337 - Locate Pre-Dig36.jpg





Property of United States Infrastructure Corporation Photo created on 07/30/2019 14:29:10 PM EDT

425337 - Locate Pre-Dig37.jpg

Property of United States Infrastructure Corporation Photo created on 07/30/2019 14:30:09 PM EDT

425337 - Locate Pre-Dig38.jpg





Property of United States Infrastructure Corporation Photo created on 07/30/2019 14:30:11 PM EDT

425337 - Locate Pre-Dig39.jpg

Property of United States Infrastructure Corporation Photo created on 07/30/2019 14:30:16 PM EDT

425337 - Locate Pre-Dig40.jpg





Property of United States Infrastructure Corporation Photo created on 07/30/2019 14:30:17 PM EDT

425337 - Locate Pre-Dig41.jpg

Property of United States Infrastructure Corporation Photo created on 07/30/2019 14:30:24 PM EDT

425337 - Locate Pre-Dig42.jpg





Property of United States Infrastructure Corporation Photo created on 07/30/2019 14:30:29 PM EDT

425337 - Locate Pre-Dig43.jpg

Property of United States Infrastructure Corporation Photo created on 07/30/2019 14:30:32 PM EDT

425337 - Locate Pre-Dig44.jpg





Property of United States Infrastructure Corporation Photo created on 07/30/2019 14:30:32 PM EDT

425337 - Locate Pre-Dig45.jpg

Property of United States Infrastructure Corporation Photo created on 07/30/2019 14:30:37 PM EDT

425337 - Locate Pre-Dig46.jpg





Property of United States Infrastructure Corporation Photo created on 07/30/2019 14:30:43 PM EDT

425337 - Locate Pre-Dig47.jpg

Property of United States Infrastructure Corporation Photo created on 07/30/2019 14:30:46 PM EDT

425337 - Locate Pre-Dig48.jpg





Property of United States Infrastructure Corporation Photo created on 07/30/2019 14:30:49 PM EDT

425337 - Locate Pre-Dig49.jpg

Property of United States Infrastructure Corporation Photo created on 07/30/2019 14:30:51 PM EDT

425337 - Locate Pre-Dig50.jpg





Property of United States Infrastructure Corporation Photo created on 07/30/2019 14:30:58 PM EDT

425337 - Locate Pre-Dig51.jpg

Property of United States Infrastructure Corporation Photo created on 07/30/2019 14:31:02 PM EDT

425337 - Locate Pre-Dig52.jpg





Property of United States Infrastructure Corporation Photo created on 07/30/2019 14:31:03 PM EDT

425337 - Locate Pre-Dig53.jpg

Property of United States Infrastructure Corporation Photo created on 07/30/2019 14:31:08 PM EDT

425337 - Locate Pre-Dig54.jpg





Property of United States Infrastructure Corporation Photo created on 07/30/2019 14:31:09 PM EDT

425337 - Locate Pre-Dig55.jpg

Property of United States Infrastructure Corporation Photo created on 07/30/2019 14:31:15 PM EDT

425337 - Locate Pre-Dig56.jpg





Property of United States Infrastructure Corporation Photo created on 07/30/2019 14:31:20 PM EDT

425337 - Locate Pre-Dig57.jpg

Property of United States Infrastructure Corporation Photo created on 07/30/2019 14:31:21 PM EDT

425337 - Locate Pre-Dig58.jpg





Property of United States Infrastructure Corporation Photo created on 07/30/2019 14:31:29 PM EDT

425337 - Locate Pre-Dig59.jpg

Property of United States Infrastructure Corporation Photo created on 07/30/2019 14:31:32 PM EDT

425337 - Locate Pre-Dig60.jpg





Property of United States Infrastructure Corporation Photo created on 07/30/2019 14:31:39 PM EDT

425337 - Locate Pre-Dig61.jpg

Property of United States Infrastructure Corporation Photo created on 07/30/2019 14:31:45 PM EDT

425337 - Locate Pre-Dig62.jpg



Property of United States Infrastructure Corporation Photo created on 07/30/2019 14:31:49 PM EDT

425337 - Locate Pre-Dig63.jpg

Property of United States Infrastructure Corporation Photo created on 07/30/2019 14:31:50 PM EDT

425337 - Locate Pre-Dig64.jpg





Property of United States Infrastructure Corporation Photo created on 07/30/2019 14:31:52 PM EDT

425337 - Locate Pre-Dig65.jpg

Property of United States Infrastructure Corporation Photo created on 07/30/2019 14:31:55 PM EDT

425337 - Locate Pre-Dig66.jpg

Taylor Brothers Holding Co. 3769 Madison Pike Fort Mitchell, KENTUCKY 41017