COMMONWEALTH OF KENTUCKY BEFORE THE PUBLIC SERVICE COMMISSION

In the Matter of:

THE APPLICATION OF)
NEW CINGULAR WIRELESS PCS, LLC,)
A DELAWARE LIMITED LIABILITY COMPANY,)
D/B/A AT&T MOBILITY)
FOR ISSUANCE OF A CERTIFICATE OF PUBLIC) CASE NO.: 2024-00111
CONVENIENCE AND NECESSITY TO CONSTRUCT)
A WIRELESS COMMUNICATIONS FACILITY)
IN THE COMMONWEALTH OF KENTUCKY)
IN THE COUNTY OF GRAVES)

SITE NAME: KALER MILL

* * * * * * *

APPLICATION FOR CERTIFICATE OF PUBLIC CONVENIENCE AND NECESSITY FOR CONSTRUCTION OF A WIRELESS COMMUNICATIONS FACILITY

New Cingular Wireless PCS, LLC, a Delaware limited liability company, d/b/a AT&T Mobility ("Applicant"), by counsel, pursuant to (i) KRS §§ 278.020, 278.040, 278.650, 278.665, and other statutory authority, and the rules and regulations applicable thereto, and (ii) the Telecommunications Act of 1996, respectfully submits this Application requesting issuance of a Certificate of Public Convenience and Necessity ("CPCN") from the Kentucky Public Service Commission ("PSC") to construct, maintain, and operate a Wireless Communications Facility ("WCF") to serve the customers of AT&T Mobility with wireless communications services.

In support of this Application, Applicant respectfully provides and states the following information:

1. The complete name and address of the Applicants is: New Cingular Wireless PCS, LLC, a Delaware limited liability company, d/b/a AT&T Mobility, having an address of

534 Armory Place, Louisville, Kentucky 40202.

- 2. Applicant proposes construction of an antenna tower for communications services, which is to be located in an area outside the jurisdiction of a planning commission, and Applicant submits this application to the PSC for a certificate of public convenience and necessity pursuant to KRS §§ 278.020(1), 278.040, 278.650, 278.665, and other statutory authority.
- 3. AT&T Mobility is a limited liability company organized in the State of Delaware on October 20, 1994. AT&T Mobility's Certificate of Good standing issued by the State of Delaware is attached as part of **Exhibit A** and hereby incorporated by reference.
- 4. Applicant attests that they are in good standing in the state in which they are organized and further state that they are authorized to transact business in Kentucky. A copy of Applicant's Certificate of Authorization issued by the Kentucky Secretary of State is attached as part of **Exhibit A** and are hereby incorporated by reference.
- 5. AT&T Mobility operates on frequencies licensed by the Federal Communications Commission ("FCC") pursuant to applicable FCC requirements. A copy of AT&T Mobility's FCC applications and licenses to provide wireless services are attached to this Application or described as part of **Exhibit A**, and the facility will be constructed and operated in accordance with applicable FCC regulations.
- 6. The public convenience and necessity require the construction of the proposed WCF. The construction of the WCF will bring or improve Applicant's wireless services to an area currently not served or not adequately served by Applicant by increasing coverage or capacity and thereby enhancing the public's access to innovative and competitive wireless communications services. The WCF will provide a necessary link

in AT&T Mobility's communications network that is designed to meet the increasing demands for wireless services in Kentucky's wireless communications service area. The WCF is an integral link in AT&T Mobility's network design that must be in place to provide adequate coverage to the service area.

- 7. To address the above-described service needs, Applicant proposes to construct a WCF in a lease area located on 1950 State Route 1684, Boaz, KY 42027 (36° 53' 41.349908" North latitude, 88° 34' 37.685318" West longitude), on a parcel of land located entirely within the county referenced in the caption of this application. The property on which the WCF will be located is owned by Robert O. & Cynthia M. Davis pursuant to a Deed recorded at Deed Book 361, Page 675 in the office of the County Clerk. The proposed WCF will consist of a 190-foot tall tower, with an approximately 5-foot tall lightning arrestor attached at the top, for a total height of 195-feet. The WCF will also include concrete foundations and a shelter or cabinets to accommodate the placement of radio electronics equipment and appurtenant equipment. The equipment cabinet or shelter will be approved for use in the Commonwealth of Kentucky by the relevant building inspector. The WCF compound will be fenced and all access gate(s) will be secured. A description of the manner in which the proposed WCF will be constructed is attached as **Exhibit B** and **Exhibit C**.
- 8. A list of utilities, corporations, or persons with whom the proposed WCF is likely to compete is attached as **Exhibit D**.
- 9. The site development plan and a vertical profile sketch of the WCF signed and sealed by a professional engineer registered in Kentucky depicting the tower height, as well as a proposed configuration for the antennas of AT&T Mobility has also been included

as part of Exhibit B.

- 10. Foundation design plans signed and sealed by a professional engineer registered in Kentucky and a description of the standards according to which the tower was designed are included as part of **Exhibit C**.
- 11. Applicant has considered the likely effects of the installation of the proposed WCF on nearby land uses and values and have concluded that there is no more suitable location reasonably available from which adequate services can be provided, and that there are no reasonably available opportunities to co-locate Applicant's antennas on an existing structure. When suitable towers or structures exist, AT&T Mobility attempts to co-locate on existing structures such as communications towers or other structures capable of supporting AT&T Mobility's facilities; however, no other suitable or available co-location site was found to be located in the vicinity of the site.
- 12. Documentation confirming that notice of the proposed construction to the Federal Aviation Administration ("FAA") is not required is attached as **Exhibit E**.
- 13. A copy of the Kentucky Airport Zoning Commission ("KAZC") application is attached as **Exhibit F**.
- 14. A geotechnical engineering firm has performed soil boring(s) and subsequent geotechnical engineering studies at the WCF site. A copy of the geotechnical engineering report, signed and sealed by a professional engineer registered in the Commonwealth of Kentucky, is attached as **Exhibit G**. The name and address of the geotechnical engineering firm and the professional engineer registered in the Commonwealth of Kentucky who supervised the examination of this WCF site are included as part of this exhibit.

- 15. Clear directions to the proposed WCF site from the County seat are attached as **Exhibit H**. The name and telephone number of the preparer of **Exhibit H** are included as part of this exhibit.
- 16. Applicant, pursuant to a written agreement, has acquired the right to use the WCF site and associated property rights. A copy of the agreement or an abbreviated agreement recorded with the County Clerk is attached as **Exhibit I**.
- 17. Personnel directly responsible for the design and construction of the proposed WCF are well qualified and experienced. The tower and foundation drawings for the proposed tower submitted as part of **Exhibit C** bear the signature and stamp of a professional engineer registered in the Commonwealth of Kentucky. All tower designs meet or exceed the minimum requirements of applicable laws and regulations.
- 18. The Construction Manager for the proposed facility is John Lounsbury and the identity and qualifications of each person directly responsible for design and construction of the proposed tower are contained in **Exhibits B & C**.
- 19. As noted on the Survey attached as part of **Exhibit B**, the surveyor has determined that the site is not within any flood hazard area.
- 20. **Exhibit B** includes a map drawn to an appropriate scale that shows the location of the proposed tower and identifies every owner of real estate within 500 feet of the proposed tower (according to the records maintained by the County Property Valuation Administrator). Every structure and every easement within 500 feet of the proposed tower or within 200 feet of the access road including intersection with the public street system is illustrated in **Exhibit B**.
 - 21. Applicants have sent notice to every person who, according to the records of

the County Property Valuation Administrator ("PVA"), owns property which is within 500 feet of the proposed tower or contiguous to the site property, by certified mail, return receipt requested, of the proposed construction. Each notified property owner has been provided with a map of the location of the proposed construction, the PSC docket number for this application, the address of the PSC, and has been informed of his or her right to request intervention. A list of the notified property owners and a copy of the form of the notice sent by certified mail to each landowner are attached as **Exhibit J** and **Exhibit K**, respectively.

- 22. Copies of the Graves County PVA records obtained on April 5, 2024 (and reverified on May 13, 2024) and used to generate the notice list are attached as part of **Exhibit J**.
- 23. Eleven notice letters were sent to the landowners on the notice list at the mailing addresses shown on the County's PVA records on April 17, 2024. Copies of the eleven "Certified Mail Receipts" confirming the date on which the letters were sent are attached as part of **Exhibit J**.
- 24. To date, ten signed United States Postal Service Form 3811 "green cards" have been returned. Copies of the ten returned "green cards" are attached as a part of **Exhibit J**. One notice letter is pending rescheduling of delivery by the landowner according to USPS tracking data, which is attached as part of **Exhibit J**. There are no unaccountable notices.
- 25. Applicants have notified the applicable County Judge/Executive by certified mail, return receipt requested, of the proposed construction. This notice included the PSC docket number under which the application will be processed and informed the County Judge/Executive of his/her right to request intervention. A copy of this notice is attached as

- **Exhibit L**. A copy of the "Certified Mail Receipt" is attached as a part of **Exhibit L**. That notice was returned as undeliverable on or about April 24, 2024. A copy of the returned letter is also attached as part of **Exhibit L**. After receipt of the returned letter, Applicant contacted the Judge/Executive and was provided with another viable address. Notice was sent to that address on April 24, 2024 and a copy of the "Certified Mail Receipt" for that mailing is attached as **Exhibit L**. According to the USPS tracking data, which is also attached as **Exhibit L**, that notice was delivered on April 29, 2024.
- 26. Notice signs meeting the requirements prescribed by 807 KAR 5:063, Section 1(2) that measure at least 2 feet in height and 4 feet in width and that contain all required language in letters of required height, have been posted, one in a visible location on the proposed site and one on the nearest public road. Such signs shall remain posted for at least two weeks after filing of the Application, and a copy of the posted text is attached as **Exhibit M**. A legal notice advertisement regarding the location of the proposed facility will be published in a newspaper of general circulation in the county in which the WCF is proposed to be located. A copy of the text of the newspaper legal notice advertisement is attached as part of **Exhibit M**.
- 27. The general area where the proposed facility is to be located is rural in character.
- 28. The process that was used by AT&T Mobility's radio frequency engineers in selecting the site for the proposed WCF was consistent with the general process used for selecting all other existing and proposed WCF facilities within the proposed network design area. AT&T Mobility's radio frequency engineers have conducted studies and tests in order to develop a highly efficient network that is designed to handle voice and data traffic in the

service area. The engineers determined an optimum area for the placement of the

proposed facility in terms of elevation and location to provide the best quality service to

customers in the service area. A radio frequency design search area prepared in reference

to these radio frequency studies was considered by the Applicant when searching for sites

for its antennas that would provide the coverage deemed necessary by AT&T Mobility's

Radio Frequency Engineers. A map of the area in which the tower is proposed to be

located which is drawn to scale and clearly depicts the necessary search area within which

the site should be located pursuant to radio frequency requirements is attached as **Exhibit**

N.

29. The tower must be located at the proposed location and proposed height to

provide necessary service to wireless communications users in the subject area.

30. All Exhibits to this Application are hereby incorporated by reference as if fully

set out as part of the Application.

31. All responses and requests associated with this Application may be directed

to:

David A. Pike and

F. Keith Brown

Pike Legal Group, PLLC

1578 Highway 44 East, Suite 6

P. O. Box 369

Shepherdsville, KY 40165-0369

Telephone: (502) 955-4400

Telefax:

(502) 543-4410

Email:

dpike@pikelegal.com

kbrown@pikelegal.com

8

WHEREFORE, Applicants respectfully request that the PSC accept the foregoing Application for filing, and having met the requirements of KRS §§ 278.020(1), 278.650, and 278.665 and all applicable rules and regulations of the PSC, grant a Certificate of Public Convenience and Necessity to construct and operate the WCF at the location set forth herein.

Respectfully submitted,

David A. Pike

And

F. Keith Brown

Pike Legal Group, PLLC 1578 Highway 44 East, Suite 6

Twid a Pelse

Keik Brown

P. O. Box 369

Shepherdsville, KY 40165-0369 Telephone: (502) 955-4400

Telefax: (502) 543-4410
Email: dpike@pikelegal.com
Email: kbrown@pikelegal.com

Attorneys for Applicant

LIST OF EXHIBITS

A - Corporate Documentation & FCC Documentation

B - Site Development Plan:

500' Vicinity Map Legal Descriptions Flood Plain Certification Site Plan Vertical Tower Profile

C - Tower and Foundation Design

Construction Manager Letter List of Qualified Professionals Tower and Foundation Drawings

D - Competing Utilities, Corporations, or Persons List

E - FAA

F - Kentucky Airport Zoning Commission

G - Geotechnical Report

H - Directions to WCF Site

Copy of Real Estate Agreement

J - Notification Listing, PVA Records & Proof of Notice

K - Copy of Property Owner Notification

Copy of County Judge/Executive Notice & Proof of Notice

M - Copy of Posted Notices and Newspaper Notice Advertisement

N - Copy of Radio Frequency Design Search Area

EXHIBIT A CORPORATE DOCUMENTATION & FCC LICENSE DOCUMENTATION



I, JEFFREY W. BULLOCK, SECRETARY OF STATE OF THE STATE OF

DELAWARE, DO HEREBY CERTIFY "NEW CINGULAR WIRELESS PCS, LLC" IS

DULY FORMED UNDER THE LAWS OF THE STATE OF DELAWARE AND IS IN GOOD

STANDING AND HAS A LEGAL EXISTENCE SO FAR AS THE RECORDS OF THIS

OFFICE SHOW, AS OF THE TWELFTH DAY OF APRIL, A.D. 2024.

AND I DO HEREBY FURTHER CERTIFY THAT THE SAID "NEW CINGULAR WIRELESS PCS, LLC" WAS FORMED ON THE TWENTIETH DAY OF OCTOBER, A.D. 1994.

AND I DO HEREBY FURTHER CERTIFY THAT THE ANNUAL TAXES HAVE BEEN PAID TO DATE.



Authentication: 203243800

Date: 04-12-24

Commonwealth of Kentucky Michael G. Adams, Secretary of State

Michael G. Adams Secretary of State P. O. Box 718 Frankfort, KY 40602-0718 (502) 564-3490 http://www.sos.ky.gov

Certificate of Authorization

Authentication number: 307635

Visit https://web.sos.ky.gov/ftshow/certvalidate.aspx to authenticate this certificate.

I, Michael G. Adams, Secretary of State of the Commonwealth of Kentucky, do hereby certify that according to the records in the Office of the Secretary of State,

NEW CINGULAR WIRELESS PCS, LLC

, a limited liability company authorized under the laws of the state of Delaware, is authorized to transact business in the Commonwealth of Kentucky, and received the authority to transact business in Kentucky on October 14, 1999.

I further certify that all fees and penalties owed to the Secretary of State have been paid; that an application for certificate of withdrawal has not been filed; and that the most recent annual report required by KRS 14A.6-010 has been delivered to the Secretary of State.

IN WITNESS WHEREOF, I have hereunto set my hand and affixed my Official Seal at Frankfort, Kentucky, this 21st day of March, 2024, in the 232nd year of the Commonwealth.



Michael G. adams

Michael G. Adams Secretary of State Commonwealth of Kentucky 307635/0481848

REFERENCE COPY

This is not an official FCC license. It is a record of public information contained in the FCC's licensing database on the date that this reference copy was generated. In cases where FCC rules require the presentation, posting, or display of an FCC license, this document may not be used in place of an official FCC license.



Federal Communications Commission Wireless Telecommunications Bureau

RADIO STATION AUTHORIZATION

LICENSEE: NEW CINGULAR WIRELESS PCS, LLC

ATTN: NATIONAL REGULATORY COMPLIANCE NEW CINGULAR WIRELESS PCS, LLC 208 S AKARD ST, 20F DALLAS, TX 75202

Call Sign KNKN830	File Number
	Service Cellular
Market Numer CMA443	Channel Block A

FCC Registration Number (FRN): 0003291192

Market Name Kentucky 1 - Fulton

Grant Date	Effective Date	Expiration Date	Five Yr Build-Out Date	Print Date
09-08-2021	01-23-2024	10-01-2031		

Site Information:

Locati	ion Latitude	Lougitude	Ground Elevation	Structure Hgt to Tip	Antenna Structure
			(meters)	(meters)	Registration No.
4	36-32-58.2 N	088-19-52.1 W	162.8	215.9	1044609

Address: SOUTH OF 521 MIDWAY ROAD (76098)

City: MURRAY County: CALLOWAY State: KY Construction Deadline:

				-				
Antenna: 1						_		
Maximum Transmitting ERP in Watts	: 140.820				- 4			
Azimuth(from true north)	0	45	90	135	180	225	270	315
Antenna Height AAT (meters)	94.300	98.100	103.900	91.600	77,400	92,600	89.800	92.800
Transmitting ERP (watts) Antenna: 2	90.905	315.534	257.251	45.036	1.831	0.631	0.653	5.479
Maximum Transmitting ERP in Watts	: 140.820				100	-		
Azimuth(from true north)	0	45	90	135	180	225	270	315
Antenna Height AAT (meters)	94.300	98.100	103.900	91.600	77.400	92,600	89,800	92.800
Transmitting ERP (watts) Antenna: 3	0.189	0.181	2.710	24.477	46.412	26.231	3,140	0.165
Maximum Transmitting ERP in Watts	: 140.820					- 100	All .	
Azimuth(from true north)	0	45	90	135	180	225	270	315
Antenna Height AAT (meters)	94.300	98.100	103,900	91.600	77.400	92,600	89.800	92.800
Transmitting ERP (watts)	93.187	5.247	0.653	0.792	2.286	40.640	253.641	324.312

Conditions:

Pursuant to §309(h) of the Communications Act of 1934, as amended, 47 U.S.C. §309(h), this license is subject to the following conditions: This license shall not vest in the licensee any right to operate the station nor any right in the use of the frequencies designated in the license beyond the term thereof nor in any other manner than authorized herein. Neither the license nor the right granted thereunder shall be assigned or otherwise transferred in violation of the Communications Act of 1934, as amended. See 47 U.S.C. § 310(d). This license is subject in terms to the right of use or control conferred by §706 of the Communications Act of 1934, as amended. See 47 U.S.C. §606.

Call Sign: KNKN830 File Number: Print Date:

Tocation Latitude 7 36-40-48.5 N Address: 368 US HIGHWAY City: Clinton County: HIC	•	(m 12 95)	ound Eleva eters) 5.6 truction De	(m 97	ructure Hgt neters) 7.5	to Tip	Antenna St Registratio 1043413	
City: Clinton County: File	KWIAN State: K	1 Cons	truction De	eaume:				
Antenna: 1 Maximum Transmitting ERP i Azimuth(from true north) Antenna Height AAT (meters) Transmitting ERP (watts) Antenna: 2	n Watts: 140.820 0 99.500 46.473	45 101.100 43.365	90 87.000 8.875	135 99.800 2.867	180 107.400 0.271	225 111.400 1.698	270 116.100 13.116	315 103.500 39.622
Maximum Transmitting ERP i Azimuth(from true north) Antenna Height AAT (meters) Transmitting ERP (watts) Antenna: 3	n Watts: 140.820 0 99.500 16.262	45 101.100 75.054	90 87.000 100.598	135 99.800 95.375	180 107.400 87.529	225 111.400 27.061	270 116.100 32.457	315 103.500 15.298
Maximum Transmitting ERP i Azimuth(from true north) Antenna Height AAT (meters) Transmitting ERP (watts)	n Watts: 140.820 0 99.500 26.123	45 101.100 10.219	90 87.000 13.943	135 99.800 31.412	180 107.400 138.549	225 111.400 180.577	270 116.100 193.913	315 103.500 76.304
Location Latitude	Longitude		ound Eleva eters)		ructure Hgt neters)	to Tip	Antenna St Registratio	
8 36-45-30.7 N	088-10-11.4 W	15	6.1	96	5.3		1043411	
Address: 771 Rudolph Road	,							
City: Hardin County: MA	RSHALL State: I							
-	RSHALL State.	KY Con	struction I	Deadline:				
Antenna: 1 Maximum Transmitting ERP i Azimuth(from true north) Antenna Height AAT (meters) Transmitting ERP (watts)		45 111.500 181.853	90 104.000 201.332	135 127.200 78.257	180 98.400 26.754	225 106.100 10.412	270 109.000 13.921	315 115.300 31.435
Antenna: 1 Maximum Transmitting ERP i Azimuth(from true north) Antenna Height AAT (meters)	n Watts: 140.820 0 130.300 138.810 n Watts: 140.820 0 130.300 0.495	45 111.500	90 104.000	135 127.200	98.400	106.100	109.000	115.300

Call Sign: KNKN830	File Nu	mber:		Print Date	:
Location Latitude	Longitude	Ground Eleva (meters)	(meter	ıre Hgt to Tip s)	Antenna Structure Registration No.
9 36-57-02.0 N	089-04-57.4 W	139.6	35.1		
Address: 966 Westvaco Road City: WICKLIFFE County	: (76102) :: BALLARD State:	VV Construction	on Deadline:		
City. WICKEITTE County	. DALLARD State.	K1 Construction	on Deaumie.		
Antenna: 1 Maximum Transmitting ERP in Azimuth(from true north) Antenna Height AAT (meters) Transmitting ERP (watts)	0 45 66.700 39	90 .500 47.700 9.525 57.987		80 225 .400 76.800 348 0.861	270 315 74.900 77.800 2.044 43.197
Antenna: 2 Maximum Transmitting ERP in Azimuth(from true north) Antenna Height AAT (meters) Transmitting ERP (watts) Antenna: 3	n Watts: 140.820 0 45 66.700 39			30 225 0.400 76.800 0.567 3.121	270 315 74.900 77.800 0.637 1.151
Maximum Transmitting ERP is Azimuth(from true north) Antenna Height AAT (meters) Transmitting ERP (watts)	0 45 66.700 39	90 47.700 55.641		30 225 .400 76.800 5.480 45.044	270 315 74.900 77.800 5.015 1.649
Location Latitude	Longitude	Ground Eleva (meters)	tion Structi (meters	re Hgt to Tip	Antenna Structure Registration No.
14 36-31-12.4 N	088-50-41.5 W	144.2	122.2		1030665
Address: 550 Powell Road (
City: FULTON County: H	ICKMAN State: KY	Construction 1	Deadline: 10-1	17-2014	
Antenna: 1 Maximum Transmitting ERP in Azimuth(from true north)	n Watts: 140.820 0 45	90	135	80 225	270 315
Antenna Height AAT (meters) Transmitting ERP (watts) Antenna: 2	54.600 50	.500 50.000 9.791 165.189	62.400 74	100 82.600 321 0.520	70.400 68.900 0.538 2.272
Maximum Transmitting ERP in Azimuth(from true north) Antenna Height AAT (meters) Transmitting ERP (watts)	0 45 54.600 50	90 50.000 445 0.681	62.400 74	80 225 .100 82.600 596 23.278	270 315 70.400 68.900 173.429 255.845
Location Latitude	Longitude	Ground Eleva (meters)	tion Structi (meter	are Hgt to Tip	Antenna Structure Registration No.
15 36-38-43.9 N	088-28-32.2 W	171.9	129.8		1210819
Address: 1211 Bazzell Ceme	• • • • • • • • • • • • • • • • • • • •	Y Construction 1	Doodling 10	17 2014	
City: Murray County: CAl	LLOWAY State: KY	Construction I	Deaume: 10-	17-2014	
Antenna: 1 Maximum Transmitting ERP in					
Azimuth(from true north) Antenna Height AAT (meters) Transmitting ERP (watts)	0 45 119.500 10	90 4.900 100.600 4.927 257.500		30 225 11.500 99.400 817 0.634	270 315 106.900 111.600 0.658 5.547

Azimuth(from true north)
Antenna Height AAT (meters)

Transmitting ERP (watts)

140.820
0
89.800
112.389

Call Sign: KNKN830	File N	File Number:			Print Date:			
Location Latitude 15 36-38-43.9 N	Longitude 088-28-32.2 W	(m	round Elev neters) 71.9	ation	Structure Hgt (meters) 129.8	t to Tip	Antenna St Registratio 1210819	
Address: 1211 Bazzell Cemete City: Murray County: CAL		KY Co	nstruction	Deadl	ine: 10-17-2014	1		
Antenna: 4 Maximum Transmitting ERP in Azimuth(from true north) Antenna Height AAT (meters) Transmitting ERP (watts) Antenna: 5 Maximum Transmitting ERP in Azimuth(from true north)	0 119.500 0.367 Watts: 140.820 0	45 104.900 0.330	90 100.600 5.484	135 100.66 55.36	1 112.914 180	225 99.400 58.679	270 106.900 6.523	315 111.600 0.289
Antenna Height AAT (meters) Transmitting ERP (watts)		104.900 5.224	100.600 0.656	100.6 0.800		99.400 41.111	106.900 254.363	111.600 324.895
Location Latitude 19 36-36-41.4 N Address: 13111 State Route 4 City: Wingo County: GRA	` ,	(m 15	round Elev neters) 55.7 uction Dead		Structure Hg (meters) 98.4 10-17-2014	t to Tip	Antenna St Registratio 1215493	
Antenna: 1 Maximum Transmitting ERP in Azimuth(from true north) Antenna Height AAT (meters) Transmitting ERP (watts)	0 113.900	45 104.300 249.922	90 100.500 174.975	135 100.10 24.51		225 120.600 0.522	270 142.500 1.154	315 118.400 5.702
Antenna: 2 Maximum Transmitting ERP in Azimuth(from true north) Antenna Height AAT (meters) Transmitting ERP (watts) Antenna: 3	Watts: 140.820 0 113.900	45 104.300 2.041	90 100.500 16.058	135 100.1 48.84	180 00 118.200	225 120.600 53.682	270 142.500 10.688	315 118.400 3.498
Maximum Transmitting ERP in Azimuth(from true north) Antenna Height AAT (meters) Transmitting ERP (watts)	0 113.900	45 104.300 5.694	90 100.500 1.994	135 100.1 0.772	180 00 118.200 1.841	225 120.600 39.724	270 142.500 185.306	315 118.400 249.412
Location Latitude 21 37-01-59.6 N Address: HIGHWAY 358 SO	Longitude 088-55-53.8 W UTH (76094)	(m	round Elev neters) 37.2	ation	Structure Hgt (meters) 81.7	t to Tip	Antenna St Registratio 1061534	
	, ,	te: KY	Construct	ion De	eadline: 10-17-2	2014		
Antenna: 1								

FCC 601-C March 2018

315 97.100 9.624

270

91.200 0.706

180

84.100 1.892

225

79.400 0.660

45 81.800

322.213

112.389

90

70.500 224.476

135

81.800 23.789

Call Sign: KNKN830	File	Number:	:		P	rint Date	:	
Location Latitude	Longitude		round Elev neters)	ation	Structure Hg (meters)	t to Tip	Antenna St Registratio	
21 37-01-59.6 N	088-55-53.8 W	1.	37.2		81.7		1061534	
Address: HIGHWAY 358 SO	UTH (76094)							
City: LA CENTER County	: BALLARD S	tate: KY	Construct	tion De	adline: 10-17-2	2014		
Antenna: 2								
Maximum Transmitting ERP in Azimuth(from true north)	140.820 0	45	90	135	180	225	270	315
Antenna Height AAT (meters)	89.800	81.800	70.500	81.800		79.400	91.200	97.100
Transmitting ERP (watts) Antenna: 3	0.245	0.296	9.047	63.327	7 119.917	49.080	4.913	0.289
Maximum Transmitting ERP in	Watts: 140.820							
Azimuth(from true north)	0	45	90	135	180	225	270	315
Antenna Height AAT (meters) Transmitting ERP (watts)	89.800 61.077	81.800 6.560	70.500 2.321	81.800 0.892	84.100 2.139	79.400 46.212	91.200 218.148	97.100 287.895
	01.077	0.300	2.321	0.892	2.139	40.212	210.140	207.093
Location Latitude	Longitude		round Elev neters)	ation	Structure Hg (meters)	t to Tip	Antenna St Registratio	
22 37-02-00.0 N	088-22-10.0 W		05.5		106.7		1040303	
Address: 641 GARY JOHNS	ON ROAD (7609	96)						
City: CALVERT CITY Co	unty: MARSHAL	L State	: KY Con	structi	on Deadline: 1	0-17-201	4	
Antenna: 1								
Maximum Transmitting ERP in Azimuth(from true north) Antenna Height AAT (meters) Transmitting ERP (watts) Antenna: 2	0 86.900 19.290	45 86.100 27.291	90 95.100 31.707	135 91.700 11.704		225 93.100 0.517	270 107.000 1.589	315 101.600 4.904
Azimuth(from true north) Antenna Height AAT (meters) Transmitting ERP (watts) Antenna: 2 Maximum Transmitting ERP in	0 86.900 19.290 a Watts: 140.820	86.100 27.291	95.100 31.707	91.700 11.704	77.400 2.348	93.100 0.517	107.000 1.589	101.600 4.904
Azimuth(from true north) Antenna Height AAT (meters) Transmitting ERP (watts) Antenna: 2	0 86.900 19.290	86.100 27.291 45	95.100 31.707 90	91.700 11.704 135	77.400 2.348	93.100 0.517 225	107.000 1.589 270	101.600 4.904 315
Azimuth(from true north) Antenna Height AAT (meters) Transmitting ERP (watts) Antenna: 2 Maximum Transmitting ERP in Azimuth(from true north) Antenna Height AAT (meters) Transmitting ERP (watts)	0 86.900 19.290 1 Watts: 140.820 0	86.100 27.291	95.100 31.707	91.700 11.704	77.400 2.348 180 77.400	93.100 0.517	107.000 1.589	101.600 4.904
Azimuth(from true north) Antenna Height AAT (meters) Transmitting ERP (watts) Antenna: 2 Maximum Transmitting ERP in Azimuth(from true north) Antenna Height AAT (meters) Transmitting ERP (watts) Antenna: 3	0 86.900 19.290 1 Watts: 140.820 0 86.900 0.103	86.100 27.291 45 86.100	95.100 31.707 90 95.100	91.700 11.704 135 91.700	77.400 2.348 180 77.400	93.100 0.517 225 93.100	107.000 1.589 270 107.000	101.600 4.904 315 101.600
Azimuth(from true north) Antenna Height AAT (meters) Transmitting ERP (watts) Antenna: 2 Maximum Transmitting ERP in Azimuth(from true north) Antenna Height AAT (meters) Transmitting ERP (watts) Antenna: 3 Maximum Transmitting ERP in Azimuth(from true north)	0 86.900 19.290 1 Watts: 140.820 0 86.900 0.103 1 Watts: 140.820 0	86.100 27.291 45 86.100 0.173	95.100 31.707 90 95.100	91.700 11.704 135 91.700	77.400 2.348 180 77.400	93.100 0.517 225 93.100	107.000 1.589 270 107.000	101.600 4.904 315 101.600
Azimuth(from true north) Antenna Height AAT (meters) Transmitting ERP (watts) Antenna: 2 Maximum Transmitting ERP in Azimuth(from true north) Antenna Height AAT (meters) Transmitting ERP (watts) Antenna: 3 Maximum Transmitting ERP in Azimuth(from true north) Antenna Height AAT (meters)	0 86.900 19.290 1 Watts: 140.820 0 86.900 0.103 1 Watts: 140.820 0 86.900	86.100 27.291 45 86.100 0.173 45 86.100	95.100 31.707 90 95.100 3.333 90 95.100	91.700 11.704 135 91.700 26.500 135 91.700	77.400 2.348 180 77.400 50.592 180 77.400	93.100 0.517 225 93.100 22.618 225 93.100	107.000 1.589 270 107.000 2.382 270 107.000	315 101.600 0.161 315 101.600 0.161
Azimuth(from true north) Antenna Height AAT (meters) Transmitting ERP (watts) Antenna: 2 Maximum Transmitting ERP in Azimuth(from true north) Antenna Height AAT (meters) Transmitting ERP (watts) Antenna: 3 Maximum Transmitting ERP in Azimuth(from true north)	0 86.900 19.290 1 Watts: 140.820 0 86.900 0.103 1 Watts: 140.820 0	86.100 27.291 45 86.100 0.173	95.100 31.707 90 95.100 3.333	91.700 11.704 135 91.700 26.500	77.400 2.348 180 77.400 50.592	93.100 0.517 225 93.100 22.618	107.000 1.589 270 107.000 2.382	315 101.600 0.161 315
Azimuth(from true north) Antenna Height AAT (meters) Transmitting ERP (watts) Antenna: 2 Maximum Transmitting ERP in Azimuth(from true north) Antenna Height AAT (meters) Transmitting ERP (watts) Antenna: 3 Maximum Transmitting ERP in Azimuth(from true north) Antenna Height AAT (meters)	0 86.900 19.290 1 Watts: 140.820 0 86.900 0.103 1 Watts: 140.820 0 86.900	86.100 27.291 45 86.100 0.173 45 86.100 5.515	95.100 31.707 90 95.100 3.333 90 95.100 1.916	91.700 11.702 135 91.700 26.500 135 91.700 0.726	77.400 2.348 180 77.400 50.592 180 77.400	93.100 0.517 225 93.100 22.618 225 93.100 37.531	107.000 1.589 270 107.000 2.382 270 107.000 178.683	315 101.600 0.161 315 101.600 0.161 315 101.600 239.865
Azimuth(from true north) Antenna Height AAT (meters) Transmitting ERP (watts) Antenna: 2 Maximum Transmitting ERP in Azimuth(from true north) Antenna Height AAT (meters) Transmitting ERP (watts) Antenna: 3 Maximum Transmitting ERP in Azimuth(from true north) Antenna Height AAT (meters) Transmitting ERP (watts)	0 86.900 19.290 1 Watts: 140.820 0 86.900 0.103 1 Watts: 140.820 0 86.900 51.334	86.100 27.291 45 86.100 0.173 45 86.100 5.515	95.100 31.707 90 95.100 3.333 90 95.100 1.916	91.700 11.702 135 91.700 26.500 135 91.700 0.726	77.400 180 77.400 50.592 180 77.400 1.742 Structure Hg	93.100 0.517 225 93.100 22.618 225 93.100 37.531	107.000 1.589 270 107.000 2.382 270 107.000 178.683	315 101.600 0.161 315 101.600 0.161 315 101.600 239.865
Azimuth(from true north) Antenna Height AAT (meters) Transmitting ERP (watts) Antenna: 2 Maximum Transmitting ERP in Azimuth(from true north) Antenna Height AAT (meters) Transmitting ERP (watts) Antenna: 3 Maximum Transmitting ERP in Azimuth(from true north) Antenna Height AAT (meters) Transmitting ERP (watts) Location Latitude	0 86.900 19.290 1 Watts: 140.820 0 86.900 0.103 1 Watts: 140.820 0 86.900 51.334 Longitude 088-12-19.4 W	86.100 27.291 45 86.100 0.173 45 86.100 5.515	95.100 31.707 90 95.100 3.333 90 95.100 1.916 round Eleventers)	91.700 11.702 135 91.700 26.500 135 91.700 0.726	77.400 180 77.400 50.592 180 77.400 50.592 180 77.400 1.742 Structure Hg (meters)	93.100 0.517 225 93.100 22.618 225 93.100 37.531	107.000 1.589 270 107.000 2.382 270 107.000 178.683 Antenna St Registratio	315 101.600 0.161 315 101.600 0.161 315 101.600 239.865
Azimuth(from true north) Antenna Height AAT (meters) Transmitting ERP (watts) Antenna: 2 Maximum Transmitting ERP in Azimuth(from true north) Antenna Height AAT (meters) Transmitting ERP (watts) Antenna: 3 Maximum Transmitting ERP in Azimuth(from true north) Antenna Height AAT (meters) Transmitting ERP (watts) Location Latitude 24 36-52-41.6 N	0 86.900 19.290 1 Watts: 140.820 0 86.900 0.103 1 Watts: 140.820 0 86.900 51.334 Longitude 088-12-19.4 Watood (76116)	86.100 27.291 45 86.100 0.173 45 86.100 5.515 G	95.100 31.707 90 95.100 3.333 90 95.100 1.916 round Elev neters) 32.3	91.700 11.702 135 91.700 26.500 135 91.700 0.726	77.400 180 77.400 50.592 180 77.400 50.592 180 77.400 1.742 Structure Hg (meters)	93.100 0.517 225 93.100 22.618 225 93.100 37.531 t to Tip	107.000 1.589 270 107.000 2.382 270 107.000 178.683 Antenna St Registratio	315 101.600 0.161 315 101.600 0.161 315 101.600 239.865
Azimuth(from true north) Antenna Height AAT (meters) Transmitting ERP (watts) Antenna: 2 Maximum Transmitting ERP in Azimuth(from true north) Antenna Height AAT (meters) Transmitting ERP (watts) Antenna: 3 Maximum Transmitting ERP in Azimuth(from true north) Antenna Height AAT (meters) Transmitting ERP (watts) Location Latitude 24 36-52-41.6 N Address: 3018 Barge Island R	0 86.900 19.290 1 Watts: 140.820 0 86.900 0.103 1 Watts: 140.820 0 86.900 51.334 Longitude 088-12-19.4 Watood (76116) RSHALL State:	86.100 27.291 45 86.100 0.173 45 86.100 5.515 G	95.100 31.707 90 95.100 3.333 90 95.100 1.916 round Elev neters) 32.3	91.700 11.702 135 91.700 26.500 135 91.700 0.726	77.400 180 77.400 50.592 180 77.400 1.742 Structure Hg (meters) 94.5 ne: 10-17-2014	93.100 0.517 225 93.100 22.618 225 93.100 37.531 t to Tip	107.000 1.589 270 107.000 2.382 270 107.000 178.683 Antenna St Registratio	315 101.600 0.161 315 101.600 0.161 315 101.600 239.865

Call Sign: KNKN830	File	Number:			P	rint Date	:	
Location Latitude 24 36-52-41.6 N	Longitude 088-12-19.4 W	(m	round Elev neters) 32.3		ructure Hg neters) 5	t to Tip	Antenna St Registratio 1223751	
Address: 3018 Barge Island R City: Benton County: MAR		KY Co	nstruction	Deadline:	10-17-2014			
Antenna: 2 Maximum Transmitting ERP in Azimuth(from true north) Antenna Height AAT (meters) Transmitting ERP (watts) Antenna: 3 Maximum Transmitting ERP in Azimuth(from true north) Antenna Height AAT (meters)	0 100.900 0.516 1 Watts: 140.820 0 100.900	45 74.800 0.812 45 74.800	90 82.900 13.931 90 82.900	135 90.300 109.389 135 90.300	180 83.200 254.428 180 83.200	225 75.100 92.990 225 75.100	270 82.700 9.535 270 82.700	315 89.800 2.468 315 89.800
Transmitting ERP (watts)	126.395	36.677	26.446	10.150	15.357	99.601	194.625	203.444
Location Latitude 26 37-06-39.7 N	Longitude 088-57-32.4 W	(n	round Elev neters) 18.3		ructure Hg neters) 5.6	t to Tip	Antenna St Registratio 1244919	
Address: 2967 BANDANA R	OAD (76122)						,1,	
City: LA CENTER County	: BALLARD St	ate: KY	Construc	tion Deadl	ine: 10-17-2	2014		
Antenna: 1 Maximum Transmitting ERP in Azimuth(from true north) Antenna Height AAT (meters) Transmitting ERP (watts) Antenna: 2	Watts: 140.820 0 98.000 40.898	45 96.700 65.024	90 81.000 70.503	135 73.300 22.298	180 74.700 3.898	225 89.200 0.957	270 104.100 2.616	315 92.500 9.032
Maximum Transmitting ERP in Azimuth(from true north) Antenna Height AAT (meters) Transmitting ERP (watts) Antenna: 3	Watts: 140.820 0 98.000 0.519	45 96.700 25.920	90 81.000 110.565	135 73.300 221.603	180 74.700 140.992	225 89.200 214.122	270 104.100 87.608	315 92.500 63.085
Maximum Transmitting ERP in Azimuth(from true north) Antenna Height AAT (meters) Transmitting ERP (watts)	Watts: 140.820 0 98.000 37.744	45 96.700 5.696	90 81.000 3.296	135 73.300 2.226	180 74.700 3.676	225 89.200 28.040	270 104.100 60.416	315 92.500 72.478
Location Latitude	Longitude	(n	round Elev neters)	(n	ructure Hg neters)	t to Tip	Antenna St Registratio	
27 36-48-47.4 N Address: 461 COUNTY ROA City: ARLINGTON County	` ′	11 State: KY	(4.0) Constru	92 ction Dead	2.7 Iline: 10-17	-2014	1244912	
Antenna: 1 Maximum Transmitting ERP in Azimuth(from true north) Antenna Height AAT (meters) Transmitting ERP (watts)	Watts: 140.820 0 90.300 106.670	45 82.200 236.325	90 73.600 87.322	135 91.100 9.136	180 97.500 2.326	225 88.700 0.497	270 101.500 0.777	315 87.500 13.791

Call Sign: KNKN830	File	Number:			P	rint Date	e:	
	Longitude		round Eleva neters)	ation	Structure Hg (meters)	t to Tip	Antenna St Registration	
20 10 171111	089-01-13.9 W	11	4.0		92.7		1244912	
Address: 461 COUNTY ROAD	1235 (76123)							
City: ARLINGTON County:	CARLISLE S	tate: KY	Construc	tion D	eadline: 10-17-	-2014		
Antenna: 2								
Maximum Transmitting ERP in Maximuth (from true north)	Watts: 140.820 0	45	90	135	180	225	270	315
Antenna Height AAT (meters)	90.300	82.200	73.600	91.100		88.700	101.500	87.500
Transmitting ERP (watts) Antenna: 3	3.771	6.725	70.667	194.93		93.220	19.059	10.392
Maximum Transmitting ERP in V	Watts: 140.820							
Azimuth(from true north)	0	45	90	135	180	225	270	315
Antenna Height AAT (meters) Transmitting ERP (watts)	90.300 17.405	82.200	73.600	91.100		88.700	101.500	87.500
	17.405	2.960	0.738	2.081	7.101	31.894	50.141	56.076
Location Latitude	Longitude		round Eleva leters)	ation	Structure Hg (meters)	t to Tip	Antenna St Registration	
28 36-32-49.7 N	088-09-16.0 W	12	28.6		77.7		1245399	
Address: 10475 STATE ROAD	121 (76124)							
City: NEW CONCORD Cou	nty: CALLOWA	Y State	: KY Cor	nstruct	tion Deadline:	10-17-20	014	
Antenna: 1 Maximum Transmitting ERP in V Azimuth(from true north) Antenna Height AAT (meters) Transmitting ERP (watts)	Watts: 140.820 0 65.300 103.508	45 82.000 96.740	90 68.100 121.896	135 72.000 67.061		225 54.800 17.896	270 45.900 22.126	315 46.700 33.816
Antenna: 2 Maximum Transmitting ERP in V Azimuth(from true north) Antenna Height AAT (meters)	Watts: 140.820 0 65.300	45 82.000	90 68.100	135 72.000	180 52,100	225 54.800	270 45.900	315 46.700
Transmitting ERP (watts) Antenna: 3	0.291	1.775	14.241	42.943	50.803	47.977	9.728	3.207
Maximum Transmitting ERP in V	Watts: 140.820							
Azimuth(from true north) Antenna Height AAT (meters)	0 65.300	45	90	135	180	225	270	315
Transmitting ERP (watts)	131.978	82.000 37.385	68.100 27.253	72.000 10.383		54.800 101.405	45.900 199.819	46.700 210.869
Location Latitude	Longitude	Gı			Structure Hg (meters)		\	ructure
29 36-33-30.0 N	088-35-22.0 W	17	2.2		98.7		1041880	
Address: 2539 State Rte 94E ((100720)							
City: Sedalia County: GRAV	/ES State: KY	Constr	uction Dead	dline:	10-17-2014			
Antenna: 3 Maximum Transmitting ERP in V Azimuth(from true north) Antenna Height AAT (meters)	Watts: 140.820 0 88.800	45 79.000	90 80.100	135 102.80	180 00 107.300	225 113.300	270 86.100	315 90.300
Transmitting ERP (watts)	118.798	346.026	241.383	25.538		0.686	0.737	10.121

Call Sign: KNKN830	File Number:	Print Date:
--------------------	--------------	-------------

Location 29	Latitude 36-33-30.0 N	Longitude 088-35-22.0 W	(m	round Elev neters) 72.2	(1	tructure Hg meters) 8.7	t to Tip	Antenna St Registratio 1041880	
	2539 State Rte 94E	(100720)				0.,			
City: Sedal			Z Constr	uction Dea	adline: 10	-17-2014			
Antenna: 4		- 740							
	Transmitting ERP in	n Watts: 140.820							
	uth(from true north) eight AAT (meters)	0 88.800	45 79.000	90	135	180	225	270	315
Transmittir	ng ERP (watts)	0.101	0.148	80.100 0.723	102.800 2.670	107.300 2.039	113.300 2.501	86.100 0.544	90.300 0.100
Antenna: 5									
	Fransmitting ERP in tuth(from true north)	n Watts: 140.820	45	90	135	180	225	270	315
Antenna Ho	eight AAT (meters)	88.800	79.000	80.100	102.800	107.300	113.300	86.100	90.300
Transmittir Antenna: 6	ng ERP (watts)	39.858	3.632	0.525	0.681	3.083	30.083	155.327	190.084
Maximum '	Transmitting ERP in								
	eight AAT (meters)	0 88.800	45	90	135	180	225	270	315
	ng ERP (watts)	116.175	79.000 337.516	80.100 238.141	102.800 25.039	107.300 2.002	113.300 0.669	86.100 0.719	90.300 9.904
Antenna: 7			337.310	230.141	23.037	2.002	0.007	0.717	7.704
	Fransmitting ERP in the true in the true in	n Watts: 140.820 0	45	90	135	180	225	270	315
Antenna Ho	eight AAT (meters)	88.800	79.000	80.100	102.800	107.300	113.300	86.100	90.300
Transmittir Antenna: 8	ng ERP (watts)	0.100	0.100	0.108	1.032	1.990	0.939	0.099	0.100
	Transmitting ERP in	a Watts: 140.820							
	uth(from true north)	0	45	90	135	180	225	270	315
	eight AAT (meters) ng ERP (watts)	88.800 39.129	79.000 3.555	80.100 0.510	102.800 0.662	107.300 3.020	113.300 29.428	86.100 154.053	90.300 187.149
		39.129		0.510	0.002	- 3.020	27.426	134.033	107.149
Location	Latitude	Longitude	Gı	round Elev	ation S	tructure Hg	to Tip	Antenna St	ructure
		_	(m	neters)	(1	meters)		Registratio	n No.
30	36-38-26.2 N	088-16-00.1 W	16	55.8	9	0.8		1030663	
Address: 1	431 Van Cleave Ro	oad							
City: MUR	RRAY County: 0	CALLOWAY S	tate: KY	Construct	tion Dead	lline: 03-19-2	014		
City: MUR	RRAY County: (CALLOWAY St	tate: KY	Construc	tion Dead	lline: 03-19-2	014		
Antenna: 1			tate: KY	Construc	tion Dead	lline: 03-19-2	014		
Antenna: 1 Maximum	Fransmitting ERP in	n Watts: 140.820						270	215
Antenna: 1 Maximum			45 94.000	90	135	180	225	270 73.500	315 84 000
Antenna: 1 Maximum Azim Antenna He Transmittir	Transmitting ERP in	n Watts: 140.820	45					270 73.500 0.722	315 84.000 6.047
Antenna: 1 Maximum Azim Antenna Ho Transmittir Antenna: 2	Transmitting ERP in unth(from true north) eight AAT (meters) ng ERP (watts)	n Watts: 140.820 0 95.400 99.973	45 94.000	90 102.000	135 97.700	180 75.000	225 79.400	73.500	84.000
Antenna: 1 Maximum / Azim Antenna He Transmittir Antenna: 2 Maximum / Azim	Transmitting ERP in the control of t	n Watts: 140.820 0 95.400 99.973 n Watts: 140.820 0	45 94.000 347.694	90 102.000 284.408	135 97.700 49.684	180 75,000 2.009	225 79.400 0.693	73.500 0.722 270	84.000 6.047 315
Antenna: 1 Maximum / Azim Antenna He Transmittir Antenna: 2 Maximum / Azim Antenna He	Transmitting ERP in the telepht AAT (meters) and ERP (watts) Transmitting ERP in the telepht AAT (meters) and the telepht AAT (meters)	n Watts: 140.820 0 95.400 99.973 n Watts: 140.820 0 95.400	45 94.000 347.694 45 94.000	90 102.000 284.408 90 102.000	135 97.700 49.684 135 97.700	180 75,000 2.009 180 75.000	225 79.400 0.693 225 79.400	73.500 0.722 270 73.500	84.000 6.047 315 84.000
Antenna: 1 Maximum Azim Antenna Ho Transmittir Antenna: 2 Maximum Azim Antenna Ho Transmittir Antenna: 3	Transmitting ERP in the tenth of the tenth o	n Watts: 140.820 0 95.400 99.973 n Watts: 140.820 0 95.400 0.658	45 94.000 347.694	90 102.000 284.408	135 97.700 49.684	180 75,000 2.009	225 79.400 0.693	73.500 0.722 270	84.000 6.047 315
Antenna: 1 Maximum Azim Antenna He Transmittir Antenna: 2 Maximum Azim Antenna He Transmittir Antenna: 3 Maximum Maximum	Transmitting ERP in the tight AAT (meters) and ERP (watts) Transmitting ERP in the tight AAT (meters) and the tight AAT (meters) and ERP (watts) Transmitting ERP in the tight AAT (meters) and ERP (watts)	n Watts: 140.820 0 95.400 99.973 n Watts: 140.820 0 95.400 0.658 n Watts: 140.820	45 94.000 347.694 45 94.000 0.593	90 102.000 284.408 90 102.000 9.481	135 97.700 49.684 135 97.700 98.900	180 75,000 2.009 180 75,000 202,269	225 79.400 0.693 225 79.400 103.412	73.500 0.722 270 73.500 11.469	84.000 6.047 315 84.000 0.466
Antenna: 1 Maximum Azim Antenna He Transmittir Antenna: 2 Maximum Azim Antenna He Transmittir Antenna: 3 Maximum Azim Azim	Transmitting ERP in the tenth of the tenth o	n Watts: 140.820 0 95.400 99.973 n Watts: 140.820 0 95.400 0.658	45 94.000 347.694 45 94.000 0.593	90 102.000 284.408 90 102.000 9.481	135 97.700 49.684 135 97.700 98.900	180 75,000 2.009 180 75,000 202,269	225 79.400 0.693 225 79.400 103.412 225	73.500 0.722 270 73.500 11.469	84.000 6.047 315 84.000 0.466
Antenna: 1 Maximum Azim Antenna He Transmittir Antenna: 2 Maximum Azim Antenna He Transmittir Antenna: 3 Maximum Azim Azim Antenna: 3	Transmitting ERP in the total content of the total	n Watts: 140.820 0 95.400 99.973 n Watts: 140.820 0 95.400 0.658 n Watts: 140.820 0	45 94.000 347.694 45 94.000 0.593	90 102.000 284.408 90 102.000 9.481	135 97.700 49.684 135 97.700 98.900	180 75,000 2.009 180 75,000 202,269	225 79.400 0.693 225 79.400 103.412	73.500 0.722 270 73.500 11.469	84.000 6.047 315 84.000 0.466

Call Sign: KNKN830		File Number:	Print Date:
--------------------	--	--------------	-------------

Location Latitude 31 37-01-59.2 N	Longitude 088-32-46.3 W	(meters)			Structure Hgt to Tip (meters) 60.7		Antenna Structure Registration No.	
Address: 311 PUGH ROAD	(82847)							
City: PADUCAH County:	MCCRACKEN	State: KY	Constru	ction Dea	dline: 10-1	7-2014		
Antenna: 1	-							
Maximum Transmitting ERP i								
Azimuth(from true north) Antenna Height AAT (meters)	0 56.200	45 65,400	90	135	180	225	270	315 64.900
Transmitting ERP (watts) Antenna: 2	138.239	395.682	62.700 273.086	44.400 31.636	60.400 2.365	47.900 0.791	41.900 0.870	14.102
Maximum Transmitting ERP in	n Watts: 140.820							
Azimuth(from true north)	0	45	90	135	180	225	270	315
Antenna Height AAT (meters) Transmitting ERP (watts)	56.200	65.400	62.700	44.400	60.400	47.900	41.900	64.900
Antenna: 3	0.870	0.945	31.495	230.326	421.829	159.645	11.045	1.137
Maximum Transmitting ERP i								
Azimuth(from true north) Antenna Height AAT (meters)	0 56.200	45 65.400	90	135	180	225	270	315
Transmitting ERP (watts)	1.780	0.299	62.700 0.112	44.400 0.233	60.400 0.252	47.900 1.208	41.900 2.817	64.900 2.371
							-	
Location Latitude	Longitude		ound Eleva		ructure Hgt	t to Tip	Antenna St	
22	G	(me	eters)	(m	neters)	t to Tip	Registratio	
32 36-59-09.8 N	088-21-18.6 W		eters)		neters)	t to Tip		
32 36-59-09.8 N Address: 1285 US HIGHWA	088-21-18.6 W AY 95 (93609)	(me 108	eters) 3.2	(m 95	neters)	•	Registratio 1222232	
32 36-59-09.8 N Address: 1285 US HIGHWA	088-21-18.6 W	(me 108	eters) 8.2	(m 95	neters)	•	Registratio 1222232	
32 36-59-09.8 N Address: 1285 US HIGHWA	088-21-18.6 W AY 95 (93609)	(me 108	eters) 8.2	(m 95	neters)	•	Registratio 1222232	
32 36-59-09.8 N Address: 1285 US HIGHWA City: CALVERT CITY Co	088-21-18.6 W XY 95 (93609) punty: MARSHALI	(me 108	eters) 8.2	(m 95	neters)	•	Registratio 1222232	
32 36-59-09.8 N Address: 1285 US HIGHWA City: CALVERT CITY Co Antenna: 1 Maximum Transmitting ERP in	088-21-18.6 W XY 95 (93609) punty: MARSHALI n Watts: 140.820	(me 108	eters) 8.2 KY Con-	(m 95 struction	neters) 7.4 Deadline: 1	0-17-201 ₄	Registratio 1222232 4	n No.
32 36-59-09.8 N Address: 1285 US HIGHWA City: CALVERT CITY Co	088-21-18.6 W XY 95 (93609) punty: MARSHALI	(me 108	eters) 8,2 KY Cons	(m 95 struction	neters) .4 Deadline: 1	0-17-201	Registratio 1222232 4 270	315
32 36-59-09.8 N Address: 1285 US HIGHWA City: CALVERT CITY Co Antenna: 1 Maximum Transmitting ERP in Azimuth(from true north)	088-21-18.6 W XY 95 (93609) ounty: MARSHALI n Watts: 140.820	(me 108	eters) 8.2 KY Con-	(m 95 struction	neters) 7.4 Deadline: 1	0-17-201 ₄	Registratio 1222232 4	n No.
32 36-59-09.8 N Address: 1285 US HIGHWA City: CALVERT CITY Co Antenna: 1 Maximum Transmitting ERP in Azimuth(from true north) Antenna Height AAT (meters) Transmitting ERP (watts) Antenna: 2 Maximum Transmitting ERP in	088-21-18.6 W XY 95 (93609) Dunty: MARSHALI In Watts: 140.820 0 57.000 114.888	(me 103 2. State: 45 62.900	eters) 8.2 KY Consequence 90 62.000	95 struction 135 50,300	neters) 5.4 Deadline: 1 180 45.400	0-17-201- 225 47.200	Registratio 1222232 4 270 53.800	315 67.500
32 36-59-09.8 N Address: 1285 US HIGHWA City: CALVERT CITY Co Antenna: 1 Maximum Transmitting ERP i Azimuth(from true north) Antenna Height AAT (meters) Transmitting ERP (watts) Antenna: 2 Maximum Transmitting ERP i Azimuth(from true north)	088-21-18.6 W AY 95 (93609) Dunty: MARSHALI n Watts: 140.820 0 57.000 114.888 n Watts: 140.820 0	(me 108 State: 45 62.900 331.792	90 62.000 230.236	(m 95 struction 1 135 50,300 24,563	180 45.400 1.953	0-17-201- 225 47.200 0.671 225	Registratio 1222232 4 270 53.800 0.707 270	315 67.500 9.579
32 36-59-09.8 N Address: 1285 US HIGHWA City: CALVERT CITY Co Antenna: 1 Maximum Transmitting ERP i Azimuth(from true north) Antenna Height AAT (meters) Transmitting ERP (watts) Antenna: 2 Maximum Transmitting ERP i Azimuth(from true north) Antenna Height AAT (meters)	088-21-18.6 W AY 95 (93609) Dunty: MARSHALI n Watts: 140.820 0 57.000 114.888 n Watts: 140.820 0 57.000	(me 108 State: 45 62.900 331.792 45 62.900	90 62.000 230.236	(m 95 struction 135 50,300 24,563 135 50,300	180 45,400 1.953 180 45.400	0-17-201- 225 47.200 0.671 225 47.200	Registratio 1222232 4 270 53.800 0.707 270 53.800	315 67.500 9.579 315 67.500
32 36-59-09.8 N Address: 1285 US HIGHWA City: CALVERT CITY Co Antenna: 1 Maximum Transmitting ERP i Azimuth(from true north) Antenna Height AAT (meters) Transmitting ERP (watts) Antenna: 2 Maximum Transmitting ERP i Azimuth(from true north) Antenna Height AAT (meters) Transmitting ERP (watts) Antenna: 3	088-21-18.6 W AY 95 (93609) ounty: MARSHALI n Watts: 140.820 57.000 114.888 n Watts: 140.820 0 57.000 0.719	(me 108 State: 45 62.900 331.792	90 62.000 230.236	(m 95 struction 1 135 50,300 24,563	180 45.400 1.953	0-17-201- 225 47.200 0.671 225	Registratio 1222232 4 270 53.800 0.707 270	315 67.500 9.579
32 36-59-09.8 N Address: 1285 US HIGHWA City: CALVERT CITY Co Antenna: 1 Maximum Transmitting ERP i Azimuth(from true north) Antenna Height AAT (meters) Transmitting ERP (watts) Antenna: 2 Maximum Transmitting ERP i Azimuth(from true north) Antenna Height AAT (meters) Transmitting ERP (watts) Antenna: 3 Maximum Transmitting ERP i	088-21-18.6 W AY 95 (93609) Dunty: MARSHALI n Watts: 140.820 57.000 114.888 n Watts: 140.820 0 57.000 0.719 n Watts: 140.820	(me 108 State: 108 45 62.900 331.792 45 62.900 1.299	90 62.000 230.236 90 62.000 23.038	(m 95 struction 135 50,300 24,563 135 50,300 188,836	180 45,400 1.953 180 45,400 348.890	0-17-201- 225 47.200 0.671 225 47.200 135.248	Registratio 1222232 4 270 53.800 0.707 270 53.800 7.214	315 67.500 9.579 315 67.500 1.404
32 36-59-09.8 N Address: 1285 US HIGHWA City: CALVERT CITY Co Antenna: 1 Maximum Transmitting ERP i Azimuth(from true north) Antenna Height AAT (meters) Transmitting ERP (watts) Antenna: 2 Maximum Transmitting ERP i Azimuth(from true north) Antenna Height AAT (meters) Transmitting ERP (watts) Antenna: 3	088-21-18.6 W AY 95 (93609) ounty: MARSHALI n Watts: 140.820 57.000 114.888 n Watts: 140.820 0 57.000 0.719	(me 108 State: 45 62.900 331.792 45 62.900	90 62.000 230.236	(m 95 struction 135 50,300 24,563 135 50,300	180 45,400 1.953 180 45.400	0-17-201- 225 47.200 0.671 225 47.200	Registratio 1222232 4 270 53.800 0.707 270 53.800	315 67.500 9.579 315 67.500

Call Sign: KNKN830 File Number: Print Date:

Location Latitude Long 33 37-03-27 6 N 088-7		(m	ound Eleva eters)	(n	tructure Hgt neters)	to Tip	Antenna St Registration	
37 03 27.011 000 :	39-35.9 W	12	6.5	56	5.4		1261390	
Address: 4147 Alben Barkley Drive			~ .					
City: Paducah County: MCCRAC	KEN Sta	te: KY	Construction	n Deadli	ine: 10-17-20	014		
Antenna: 1	110.000							
Maximum Transmitting ERP in Watts: Azimuth(from true north)	140.820	45	90	135	180	225	270	315
Antenna Height AAT (meters)	75.600	77.100	83.500	78.100	49.200	54.800	60.700	73.700
Transmitting ERP (watts) Antenna: 2	63.658	183.190		23.950	3.395	0.525	0.398	6.814
Antenna: 2 Maximum Transmitting ERP in Watts:	140.820							
Azimuth(from true north)	0	45	90	135	180	225	270	315
Antenna Height AAT (meters)	75.600	77.100		78.100	49.200	54.800	60.700	73.700
Transmitting ERP (watts) Antenna: 3	0.323	0.908	12.412	76.128	155.305	62.287	7.839	1.323
Maximum Transmitting ERP in Watts:	140.820							
Azimuth(from true north)	0	45	90	135	180	225	270	315
Antenna Height AAT (meters) Transmitting ERP (watts)	75.600	77.100 5.084		78.100 0.385	49.200	54.800	60.700 146.763	73.700
	47.16 <u>4</u>	3.084	1.161	0.383	3.481	30.943	140.703	183.338
Location Latitude Long	itude	Gr	ound Eleva	tion St	tructure Hgt	to Tip	Antenna St	ructure
Location Latitude Long	itude		ound Eleva eters)		tructure Hgt neters)	to Tip	Antenna St Registratio	
	itude)1-51.1 W	(m		(n	_	to Tip		
)1-51.1 W	(m	eters)	(n	neters)	to Tip		
34 36-36-12.1 N 089-0)1-51.1 W .5776)	(m 10	eters)	(n	neters) 0.7	to Tip		
34 36-36-12.1 N 089-0 Address: 5151 State Route 1529 (11)1-51.1 W .5776)	(m 10	eters) 1.2	(n	neters) 0.7	to Tip		
34 36-36-12.1 N 089-0 Address: 5151 State Route 1529 (11)1-51.1 W .5776)	(m 10	eters) 1.2	(n	neters) 0.7	to Tip		
34 36-36-12.1 N 089-0 Address: 5151 State Route 1529 (11) City: Clinton County: HICKMAN	01-51.1 W 5776) State: K	(m 10	eters) 1.2	(n	neters) 0.7	to Tip		
34 36-36-12.1 N 089-6 Address: 5151 State Route 1529 (11) City: Clinton County: HICKMAN Antenna: 1 Maximum Transmitting ERP in Watts: Azimuth(from true north)	01-51.1 W 5776) State: K 140.820	(m 10 Y Cons	eters) 1,2 truction Des	(n 60 adline: 1	neters) 0.7 10-17-2014	225	Registration	315
34 36-36-12.1 N 089-0 Address: 5151 State Route 1529 (11) City: Clinton County: HICKMAN Antenna: 1 Maximum Transmitting ERP in Watts: Azimuth(from true north) Antenna Height AAT (meters)	01-51.1 W 5776) State: K 140.820 0 52.300	(m 10 Y Cons 45 37.600	eters) 1,2 truction Des	(n 60 adline: 1	neters) 0.7 10-17-2014 180 43.300	225 54.500	270 71.100	315 62.300
34 36-36-12.1 N 089-0 Address: 5151 State Route 1529 (11) City: Clinton County: HICKMAN Antenna: 1 Maximum Transmitting ERP in Watts: Azimuth(from true north) Antenna Height AAT (meters) Transmitting ERP (watts) Antenna: 2	01-51.1 W .5776) State: K 140.820 0 52.300 278.250	(m 10 Y Cons	eters) 1,2 truction Des	(n 60 adline: 1	neters) 0.7 10-17-2014	225	Registration	315
34 36-36-12.1 N 089-0 Address: 5151 State Route 1529 (11 City: Clinton County: HICKMAN Antenna: 1 Maximum Transmitting ERP in Watts: Azimuth(from true north) Antenna Height AAT (meters) Transmitting ERP (watts) Antenna: 2 Maximum Transmitting ERP in Watts:	01-51.1 W .5776) State: K 140.820 0 52.300 278.250 140.820	(m 10 Y Cons 45 37.600 103.782	90 51.800 10.449	(n 60 adline: 1 135 46.600 2.715	180 43.300 0.593	225 54.500 0.966	270 71.100 15.867	315 62.300 122.648
34 36-36-12.1 N 089-0 Address: 5151 State Route 1529 (11) City: Clinton County: HICKMAN Antenna: 1 Maximum Transmitting ERP in Watts: Azimuth(from true north) Antenna Height AAT (meters) Transmitting ERP (watts) Antenna: 2 Maximum Transmitting ERP in Watts: Azimuth(from true north)	01-51.1 W .5776) State: K 140.820 0 52.300 278.250 140.820 0	(m 10 Y Cons 45 37.600 103.782	90 51.800 10.449	(n 60 adline: 1 135 46.600 2.715	180 43.300 0.593	225 54.500 0.966	270 71.100 15.867 270	315 62.300 122.648
34 36-36-12.1 N 089-0 Address: 5151 State Route 1529 (11) City: Clinton County: HICKMAN Antenna: 1 Maximum Transmitting ERP in Watts: Azimuth(from true north) Antenna Height AAT (meters) Transmitting ERP (watts) Antenna: 2 Maximum Transmitting ERP in Watts: Azimuth(from true north) Antenna Height AAT (meters) Transmitting ERP (watts) Transmitting ERP (watts)	01-51.1 W .5776) State: K 140.820 0 52.300 278.250 140.820 0 52.300	Y Cons 45 37.600 103.782 45 37.600	90 51.800 10.449	(n 60 adline: 1 135 46.600 2.715	180 43.300 0.593 180 43.300	225 54.500 0.966 225 54.500	270 71.100 15.867 270 71.100	315 62.300 122.648 315 62.300
34 36-36-12.1 N 089-0 Address: 5151 State Route 1529 (11) City: Clinton County: HICKMAN Antenna: 1 Maximum Transmitting ERP in Watts: Azimuth(from true north) Antenna Height AAT (meters) Transmitting ERP (watts) Antenna: 2 Maximum Transmitting ERP in Watts: Azimuth(from true north) Antenna Height AAT (meters) Transmitting ERP (watts) Antenna: 3	01-51.1 W .5776) State: K 140.820 0 52.300 278.250 140.820 0 52.300 7.844	(m 10 Y Cons 45 37.600 103.782	90 51.800 10.449	(n 60 adline: 1 135 46.600 2.715	180 43.300 0.593	225 54.500 0.966	270 71.100 15.867 270	315 62.300 122.648
Address: 5151 State Route 1529 (11 City: Clinton County: HICKMAN Antenna: 1 Maximum Transmitting ERP in Watts: Azimuth(from true north) Antenna Height AAT (meters) Transmitting ERP (watts) Antenna: 2 Maximum Transmitting ERP in Watts: Azimuth(from true north) Antenna Height AAT (meters) Transmitting ERP (watts) Antenna Height AAT (meters) Transmitting ERP (watts) Antenna: 3 Maximum Transmitting ERP in Watts:	140.820 0 52.300 278.250 140.820 0 52.300 7.844 140.820	Y Cons 45 37.600 103.782 45 37.600 85.062	90 51.800 10.449 90 51.800 223.646	(n 60 adline: 1 135 46.600 2.715 135 46.600 261.822	180 43.300 0.593 180 43.300 111.972	225 54.500 0.966 225 54.500 23.150	270 71.100 15.867 270 71.100 11.903	315 62.300 122.648 315 62.300 4.338
34 36-36-12.1 N 089-0 Address: 5151 State Route 1529 (11) City: Clinton County: HICKMAN Antenna: 1 Maximum Transmitting ERP in Watts: Azimuth(from true north) Antenna Height AAT (meters) Transmitting ERP (watts) Antenna: 2 Maximum Transmitting ERP in Watts: Azimuth(from true north) Antenna Height AAT (meters) Transmitting ERP (watts) Antenna: 3	01-51.1 W .5776) State: K 140.820 0 52.300 278.250 140.820 0 52.300 7.844	Y Cons 45 37.600 103.782 45 37.600	90 51.800 10.449 90 51.800 223.646	(n 60 adline: 1 135 46.600 2.715	180 43.300 0.593 180 43.300	225 54.500 0.966 225 54.500	270 71.100 15.867 270 71.100	315 62.300 122.648 315 62.300

Print Date: Call Sign: KNKN830 File Number:

Location Latitude	Longitude	Ground Ele (meters)	vation	Structure Hg (meters)	t to Tip	Antenna St Registratio	
35 37-00-56.6 N	088-43-49.8 W	143.3		71.6		1261050	
Address: 2136 Mayfield Met	ropolis Road (109666)						
	CCRACKEN State: I	KY Construct	ion Dea	dline: 10-17-2	014		
Antenna: 1	7, 1, 1, 1, 2, 2, 2, 2, 2, 2, 2, 2, 2, 2, 2, 2, 2,						
Maximum Transmitting ERP				400			
Azimuth(from true north) Antenna Height AAT (meters)	0 45 105,700 96.	90	135	180	225	270	315
Transmitting ERP (watts) Antenna: 2	70.	700 95.000 244 5.131	75.80 0.692		88.800 0.405	68.000 10.985	82.900 82.231
Maximum Transmitting ERP i	n Watts: 140.820						
Azimuth(from true north) Antenna Height AAT (meters)	0 45 105.700 96.	90 700 95.000	135 75.80	180 0 73.800	225 88.800	270 68.000	315 82.900
Transmitting ERP (watts) Antenna: 3	3.414 33.	471 169.860	202.6		2.592	0.626	0.446
Maximum Transmitting ERP i	n Watts: 140.820						
Azimuth(from true north) Antenna Height AAT (meters)	0 45 105.700 96.	90 700 95.000	135 75.80	180 0 73.800	225 88.800	270 68.000	315 82.900
Transmitting ERP (watts)	1.525 0.5	23.000	7.646		257.113		19.227

Control Points:

Control Pt. No. 1

Address: 1650 Lyndon Farms Court

City: LOUISVILLE County: State: KY **Telephone Number:** (502)332-4700

Waivers/Conditions:

Commission approval of this application and the licenses contained therein are subject to the conditions set forth in the Memorandum Opinion and Order, adopted on December 29, 2006 and released on March 26, 2007, and revised in the Order on Reconsideration, adopted and released on March 26, 2007. See AT&T Inc. and BellSouth Corporation Application for Transfer of Control, WC Docket No. 06-74, Memorandum Opinion and Order, FCC 06-189 (rel. Mar. 26, 2007); AT&T Inc. and BellSouth Corporation, WC Docket No. 06-74, Order on Reconsideration, FCC 07-44 (rel. Mar. 26, 2007).

Reference Copy Only. Do Not Mail to the FCC as an Application.

FCC Application or Notification for Spectrum Leasing Arrangement/ FCC Form 608 Notification of a Private Commons Arrangement Main Form

Wireless Telecommunications Bureau

3060-1058

Submitted: 07/24/2023 at

17:27:15

File Number: 0010538682

Application/Notification.

See 608 Main Form Instructions **Public Safety and Homeland Security Bureau** For public burden estimate

General Information							
Application/Notification Purpose							
1a) Purpose of Filing (Select only one):							
() LN – New	() L	M – Modification		() LU	– Administrative (J pda te	
() LT – Transfer of Control	() L	E – Extend the T	erm	() LC	- Cancel		
() LI – Light Touch Leasing Certification	(x)A	M – Amendment		() W	D –Withdraw		
1b) If this filing is for an Amendment (AM) or W Application/Notification currently on file with		, enter the File Nu	ımber of the pending		File Number: 0010538682		
Classification of Filing For Leases/Subleases Only							
2a) Classification of Filing (Select only one):			2b) Type of Filing				
(X) ML – Spectrum Manager Lease			(X)L-Lease				
() TL – De Facto Transfer Lease			() S – Sublease	(Must be fil	led manually)		
	ust be filed Mar	analm)					
For Private Commons Arrangements Only (Mi 2c) This filing will be a Private Commons Arrang only one):			2d) If a Private Com Sublease, choose th				
() N— License			() M –Spectrum		- (,		
() L — Lease			() T –De Facto T	ransfer			
() S — Sublease							
Term of Lease/Sublease							
3) Indicate whether the existing Lease/Subleas	e is:	(x) Long-Term	or	() Short-	-Term	
Other Wireless Licenses	dia a sh	Inna linera - (-)	locacia) beld by the	pplies=4			
4a) Is this filing part of a series of filings invol affiliates of the Licensee (e.g., parents, su are not included on this filing and for which	bsidiaries, or d	commonly-control	led entities), or third pa			(Y) <u>Y</u> es <u>I</u>	<u>N</u> o
4b) If the answer to 4a is 'Y', is this filing the lea	nd Application/N	Notification?				(N) <u>Y</u> es <u>l</u>	<u>N</u> o
4c) If the answer to 4a is "Y" and the answer to Application/Notification	4b is 'N', provi	ide the File Numb	per of the lead		File Number: 0010538493		

Attachments	
5) Are attachments (other than associated schedules) being filed with this Application/Notification?	(_Y) <u>Y</u> es <u>N</u> o
Fees and Waivers	
Exemption from Application Fees	
6) Is the Applicant exempt from FCC application fees?	(N)Yes No
If the answer to 6 is 'Y', attach an exhibit demonstrating how the applicant is exempt from FCC application fees.	
Waiver/Deferral of Fees	
7) Is a waiver/deferral of the FCC application fees being requested?	(N) <u>Y</u> es <u>N</u> o
If the answer to 7 is 'Y', attach a date-stamped copy of the request for waiver/deferral of the FCC application fees.	
Waiver of Commission Rules	
8) Does this filing include a request for waiver of the Commission's Rules (other than a request for application fee waivers)?	(Y) <u>Y</u> es <u>N</u> o
If the answer to 8 is 'Y', attach an exhibit specifying the rule section(s) for which a waiver is being	
requested and including a justification for the waiver request.	
Regulatory Status and Offerings	
Radio Service Offerings	
9) The Applicant will provide the following type(s) of radio service offerings (select all that apply):	
() Common Carrier () Non-common Carrier () Private, internal communication	ons () Broadcast Service:
All entities that are planning to use the leased spectrum for telecommunications services should select common of telecommunications service in means the offering of telecommunications (i.e., the transmission, between or among information of the user's choosing, without change in the form or content of the information as sent and received) classes of users as to be effectively available directly to the public, regardless of the facilities used. Non-common indiscriminately for hire as carriers of communications provided by the customer. A person engaged in radio broad person is so engaged, be deemed a common carrier. Thus, those entities meeting this definition would select no internal users are those entities that utilize telecommunications services purely for internal business purposes or a for-hire or for-profit basis. Such entities should select 'Private' for this item. The term 'Broadcast Services' sha "broadcasting" in § 3(6) of the Communications Act of 1934, i.e., the dissemination of radio communications internal or by the intermediary of relay stations." 47 U.S.C. § 153(6).	g points specified by the user, of) for a fee directly to the public, or to suc in carriers do not hold themselves out adcasting shall not, insofar as such on-common carrier for this item. Private public safety communications and not o all have the same meaning as that for
If the Applicant is modifying the type of radio service offerings it provides, please provide an exhibit explaining the	modification.
Radio Service	
10) The Applicant will provide the following type(s) of radio service (select all that apply):	
() Fixed () Mobile () Radiolocation () Satellite (sour	nd) () Broadcast Services
11) Does the Applicant propose to provide service interconnected to the public telephone network?	() <u>Y</u> es <u>N</u> o

Designated Entity Information (If the answer to 12a, 12b or 12c is 'Y', Schedule A must be complete Bidding Credits	ed.)
12a) Does this filing involve any spectrum associated with any licenses that were awarded with bidding credits within the last five years?	(N) Yes No
If the response to this item is 'Y', the licenses may be subject to the FCC's unjust enrichment rules, and the Applicant should answer relevant bidding credit questions.	
Closed Bidding	
12b) Does this filing involve any spectrum associated with any licenses that were originally granted pursuant to closed bidding within the last five years?	() <u>Y</u> es <u>N</u> o
If the response to this item is 'Y', the Applicant should answer relevant closed bidding questions.	
Competition-Related Information	
13) Does this filing involve a license authorization or Spectrum Lease/Sublease that may be used to provide interconnected mobile voice and/or data services that would create a geographic overlap with another license authorization(s) or spectrum leasing arrangement(s), that also could be used to provide interconnected mobile voice and/or data services, in which the Applicant already holds attributable interests, as defined in Section 20.22(b) of the Commission's Rules, either as a licensee or spectrum lessee/sublessee?	(N) <u>Y</u> es <u>N</u> o
If 'Y', specify in an exhibit all geographic areas/markets (e.g., BTA, CMA, county, etc.) where there are spectrum overlaps and the total amount of spectrum that the Assignee/Transferee will hold and/or lease in each geographic area/market.	
14) If the answer to Item 13 is 'Y', would/does this application for a spectrum leasing or subleasing arrangement reduce the number of entities providing service in the affected market(s)?	(N) <u>Y</u> es <u>N</u> o
Broadband Radio Service and Educational Broadband Service Information	
15a) Will the requested facilities be used to provide multichannel video programming service?	() <u>Y</u> es <u>N</u> o
15b) If the answer to 15a is 'Y', does the Applicant operate, control or have an attributable interest (as defined in Section 27.1202 of the Commission's Rules) in a cable television system whose franchise area is located within the geographic service area of the requested facilities?	() <u>Y</u> es <u>N</u> o
If 'Y', provide an exhibit explaining how the Applicant (Lessee/Sublessee) complies with Section 27.1202 of the Commission's Rules or justifying a waiver of that rule. If a waiver of the Commission's Rule(s) is being requested, 8a must be answered 'Y'.	
16) Does the Applicant comply with the programming requirements contained in Section 27.1203 of the Commission's Rules?	() <u>Y</u> es <u>N</u> o
If 'N', provide an exhibit explaining how the Applicant complies with Section 27.1203 of the Commission's Rules or justifying a waiver of that rule. If a waiver of the Commission's Rule(s) is being requested, 8a must be answered 'Y'.	
Part 90 Public Safety Services	

17) Is the Applicant a public safety entity or otherwise an entity that will use the leased spectrum to provide communications in support of public safety operations pursuant to Section 90.523 of the Commission's

Eligibility

Rules?

) <u>Y</u>es <u>N</u>o

600 MHz Band Information

18) Is the spectrum leasing/subleasing arrangement for a term of one year or more (either initially or cumulatively) and involves any licenses in the 600 MHz Band initially granted in the last six years that would, if leased, create a geographic overlap with another licenses(s) in which the Lessee/Sublessee already holds attributable interests, as defined in Section 20.22(b) of the Commission's Rules, either as a licensee or spectrum Lessee/Sublessee, and that would result in the Lessee/Sublessee holding an attributable interest, as defined in Section 20.22(b) of the Commission's Rules, in one-third or more of the total suitable and available below-1-GHz spectrum as calculated on a county-by-county population-weighted basis in the relevant license area, utilizing 2010 U.S. Census data?	
The initial grant date is the date that the license was originally granted by the Commission after an auction, even if the license was acquired in the secondary market. The initial grant date is not the date on which the Commission granted an assignment or transfer of control of the license.	
If 'Y', provide an exhibit detailing the proposed spectrum leasing/subleasing exchange of 600 MHz band spectrum in the same market(s), including a list of all file numbers for applications associated with the proposed spectrum leasing arrangement exchange, or describing the <i>pro forma</i> nature of the spectrum leasing arrangement, as appropriate.	
19) Is the spectrum leasing/subleasing arrangement for a term of one year or more (either initially or cumulatively) and involves any licenses that were initially granted as reserved spectrum licenses in the 600 MHz Band in the last six years? Otherwise, enter 'N'.	
The initial grant date is the date that the license was originally granted by the Commission after an auction, even if the license was acquired in the secondary market. The initial grant date is not the date on which the Commission granted an assignment or transfer of control of the license.	
If 'Y', provide an exhibit demonstrating how the Lessee/Sublessee would have qualified to bid on that reserved spectrum license(s) in Auction 1002 as of the FCC Form 175 filing deadline (February 10, 2016) for Auction 1002, the forward auction of the Broadcast Incentive Auction.	

Licensee Information FRN 20) FCC Registration Number: 0003291192 **Entity** 21) Licensee is a(n) (Select One):)Corporation (X)Limited Liability Company)Individual ()Unincorporated Association ()Trust ()Government Entity ()General Partnership ()Limited Partnership ()Limited Liability Partnership Licensee Name 22) Licensee Name (if entity): New Cingular Wireless PCS, LLC 23) Licensee Name (if individual): MI: Last: Suffix: 24) Attention To: Cecil J. Mathew Address 26) Street Address: 208 S. Akard Street, RM 1016 And 25) P.O. Box: 27) City: Dallas 28) State: TX 29) Zip Code: **75202** 30) Telephone Number: (855)699-7073 31) FAX Number: (214)746-6410 32) E-Mail Address: FCCMW@att.com 33) Demographics (Optional): Ethnicity: Gender: Race:)American Indian or Alaska Native)Hispanic or Latino)Male)Not Hispanic or Latino)Female)Black or African-American)Native Hawaiian or Other Pacific Islander)White **Licensee Contact Information** Contact Name (if other than Licensee)) Check here if same as Licensee Information Suffix: 34) Name: MI: Last: First: 35) Company Name: AT&T Mobility LLC 36) Attention To: Michael P. Goggin

Address								
37) P.O. Box:	And /Or	38) Street	t Address: 1120 20th Street NW, Suite 1000					
39) City: Washington				40) State: DC	41) Zip Code: 20036			
42) Telephone Number: (202)457-2055			43) FAX	(Number:				
44) E-Mail Address: michael.p.goggin@att.com								
				·	_			

Addroos

Lessee Information 45) FCC Registration Number: 0027863257 **Entity** 46) Lessee is a(n) (Select One):)Individual ()Unincorporated Association ()Trust)Government Entity)Corporation (X)Limited Liability Company ()Limited Partnership)Limited Liability Partnership)General Partnership)Other: . Lessee Name 47) If the Lessee name is being updated, is the update a result of a change in ownership, corporate structure, or entity for) Yes No which proper Commission approval has not been received or proper notification not provided?" 48) Lessee Name (if entity): AST & Science, LLC 49) Lessee Name (if individual): MI: First: Last: Suffix: 50) Attention To: Abel Avellan Name of Real Party in Interest 51) Name of Real Party in Interest: **AST & Science, LLC** 52) FCC Registration Number (FRN): 0027863257 Address 53) P.O. Box: 54) Street Address: And 2901 Enterprise Lane /Or 56) State: **TX** 57) Zip Code: 79706 55) City: Midland 58) Telephone Number: (432)276-3966 59) FAX Number: 60) E-Mail Address: aavellan@ast-science.com 61) Demographics (Optional): Race: Ethnicity: Gender:)American Indian or Alaska Native)Hispanic or Latino)Male)Asian)Not Hispanic or Latino)Female)Black or African-American)Native Hawaiian or Other Pacific Islander)White Lessee Contact Information Contact Name (if other than Lessee)) Check here if same as Lessee Information MI: Suffix: 62) Name: First: Timothy Last: Bransford 63) Company Name: Morgan, Lewis, and Bockius LLP 64) Attention To: Timothy Bransford

66) Street Address: 1111 Pennsylvania Avenue

71) FAX Number:

68) State: DC

And

Address

65) P.O. Box:

67) City: Washington

70) Telephone Number:

(202)373-6140

72) E-Mail Address: Timothy.bransford@morganlewis.com

69) Zip Code: 20004

Sublessee Information

_	_	в. і

FRN					
73) FCC Registration Number:					
Entity					
74) Sublessee is a(n) (Select One):	()Trust (nment Entity ()C	orporation ()Lim	ited Liability Company
	()Ellillo	a Liability I	artioisiip		
()Other:					
Sublessee Name 75) If the Sublessee name is being updated, is the updated for which proper Commission approval has not been				ture, or entity	() <u>Y</u> es <u>N</u> o
76) Sublessee Name (if entity):					
77) Sublessee Name (if individual): First:		MI:	Last:		Suffix:
78) Attention To:			•		•
Name of Real Party in Interest					
79) Name of Real Party in Interest:					
80) FCC Registration Number (FRN):					
Address					
	And 82) Street	t Address:			
83) City:	Or		84) State:	85) Zip Code:	
86) Telephone Number:		1 87) FAX	K Number:		
88) E-Mail Address:		1 ,			
CO, E-Mail Address.					
89) Demographics (Optional):					
Race: ()American Indian or Alaska Native	Ethnicity ()His	: spanic or La	atino	Gender: ()Male	
()Asian	()Not	t Hispanic (or Latino	()Female)
()Black or African-American					
()Native Hawaiian or Other Pacific Islander					
()White					
Sublessee Contact Information Contact Name (if other than Sublessee) () Check here if same as Sublessee II	nformation				
90) Name: First:		MI:	Last:		Suffix:
91) Company Name:			•		<u> </u>
92) Attention To:					
Address					
	And 94) Street Or	t Address:			
95) City:			96) State:	97) Zip Code:	
98) Telephone Number:		99) FAX	Number:	-	
100) E-Mail Address:		_			

Transferee Information 101) FCC Registration Number: Entity 102) Transferee is a(n) (Select One):)Individual ()Unincorporated Association ()Trust ()Government Entity ()Corporation ()Limited Liability Company)General Partnership ()Limited Partnership)Limited Liability Partnership)Other: __ Transferee Name 103) Transferee Name (if entity): 104) Transferee Name (if individual): First: MI: Last: Suffix: 105) Attention To: Name of Real Party in Interest 106) Name of Real Party in Interest: 107) FCC Registration Number (FRN): Address 108) P.O. Box: And 109) Street Address: /Or 110) City: 111) State: 112) Zip Code: 113) Telephone Number: 114) FAX Number: 115) E-Mail Address: 116) Demographics (Optional): Ethnicity: Gender:)American Indian or Alaska Native)Hispanic or Latino)Male)Female)Not Hispanic or Latino)Asian)Black or African-American)Native Hawaiian or Other Pacific Islander)White **Transferee Contact Information** Contact Name (if other than Transferee)) Check here if same as Transferee Information 117) Name: MI: Last: Suffix: 118) Company Name: 119) Attention To: Address

121) Street Address:

123) State:

126) FAX Number:

And /Or

120) P.O. Box:

125) Telephone Number:

127) E-Mail Address:

122) City:

124) Zip Code:

Transferor Information 128) FCC Registration Number: **Entity** 129) Transferor is a(n) (Select One):)Unincorporated Association ()Limited Liability Company)Individual ()Trust ()Government Entity ()Corporation (()Limited Partnership)General Partnership ()Limited Liability Partnership)Other: __ Transferor Name 130) Transferor Name (if entity): 131) Transferor Name (if individual): First: MI: Last: Suffix: 132) Attention To: Address 133) P.O. Box: 134) Street Address: And /Ог 135) City: 136) State: 137) Zip Code: 138) Telephone Number: 139) FAX Number: 140) E-Mail Address: 139) Demographics (Optional): Ethnicity: Gender: Race:)American Indian or Alaska Native)Hispanic or Latino)Male)Asian)Not Hispanic or Latino)Female)Black or African-American)Native Hawaiian or Other Pacific Islander)White Transferor Contact Information Contact Name (if other than Transferor)) Check here if same as Transferor Information 140) Name: MI: Suffix: Last: 141) Company Name: 142) Attention To: Address 143) P.O. Box: 144) Street Address: And

146) State:

149) FAX Number:

145) City:

148) Telephone Number:

150) E-Mail Address:

147) Zip Code:

Ownership Disclosure Information

FCC Form 602

153a) Is the Applicant required to file FCC Form 602, Ownership Disclosure Information for the Wireless	(ү) <u>Ү</u> еѕ <u>N</u> о
Telecommunications Services?	
153b) If the answer to 151a is 'Y', provide the File Number of FCC Form 602 that has been filed in conjunction	F" N
with application or is already on file with the FCC.	File Number: 0010535261

Alien Ownership Questions

Alien Ownership (If any answer is 'Y", provide an attachment explaining the circumstances. In preparing the attachment, refer to the Main Form Instructions for the "Alien Ownership Questions".)

IVICIII	Form instructions for the "Alien Ownership Questions".)			
154)	Is the Lessee/Sublessee or Post-Transfer Lessee/Sublessee a foreign government or the representative of any foreign government?	(N) <u>Y</u> es	<u>N</u> o
155)	Is the Lessee/Sublessee or Post-Transfer Lessee/Sublessee an alien or the representative of an alien?	(N) <u>Y</u> es	<u>N</u> o
156)	Is the Lessee/Sublessee or Post-Transfer Lessee/Sublessee a corporation organized under the laws of a foreign government?	(N) <u>Y</u> es	<u>N</u> o
157)	Is the Lessee/Sublessee or Post-Transfer Lessee/Sublessee a corporation of which more than one-fifth of the capital stock is owned of record or voted by aliens or their representatives, or by a foreign government or representative thereof, or by any corporation organized under the laws of a foreign country?	,) <u>Y</u> es	<u>N</u> o
158a) Is the Lessee/Sublessee or Post-Transfer Lessee/Sublessee directly or indirectly controlled by any other corporation of which more than one-fourth of the capital stock is owned of record or voted by aliens or their representatives, or by a foreign government or representative thereof, or by any corporation organized under the laws of a foreign country?	,) <u>Y</u> es	<u>N</u> o

158b)) If the answer to 155 or 156a is 'Y' select one of the choices below.
Х	The Lessee/Sublessee or Post-Transfer Lessee/Sublessee is exempt from the provisions of Section 310(b).
	It is not necessary to file a petition for declaratory ruling if the Lessee/Sublessee or Post-Transfer Lessee/Sublessee includes in the attachment required by Item 155 or Item 156a a showing that the subject Lease(s) is exempt from the provisions of Section 310(b).
	The Lessee/Sublessee or Post-Transfer Lessee/Sublessee has received a declaratory ruling(s) approving its foreign ownership, and the application/notification involves only the acquisition/use of additional spectrum for the provision of a wireless service in a geographic coverage area for which the Lessee/Sublessee or Post-Transfer Lessee/Sublessee has been previously authorized.
	If checked, include in the attachment required by Item 155 or Item 156a the citation(s) of the applicable declaratory ruling(s) by DA/FCC number, the FCC Record citation, if available, release date, and a statement that there has been no change in the foreign ownership of the Lessee/Sublessee or Post-Transfer Lessee/Sublessee since the issuance of its ruling.
	The Lessee/Sublessee or Post-Transfer Lessee/Sublessee: (i) has received a declaratory ruling(s) approving its foreign ownership, but is not able to make the certification specified immediately above; or (ii) is an "affiliate" of a Licensee or Lessee/SubLessee that received a declaratory ruling(s) under Section 1.990(a) of the Commission's Rules, 47 CFR § 1.990(a), and is relying on the affiliate's ruling for purposes of filing this application/notification as permitted under the affiliate's ruling and Section 1.994(b) of the Rules, 47 CFR § 1.994(b).
	If checked, and if the Lessee/Sublessee or Post-Transfer Lessee/Sublessee received its declaratory ruling(s) on or after August 9, 2013, include in the attachment required by Item 155 or Item 156a the citation(s) of the Lessee/Sublessee or Post-Transfer Lessee/Sublessee's declaratory ruling(s) by DA/FCC number, the FCC Record citation, if available, release date, and a statement that the Lessee/Sublessee or Post-Transfer Lessee/Sublessee is in compliance with the terms and conditions of its ruling and with the Commission's Rules.
	If checked, and if the Lessee/Sublessee or Post-Ttransfer Lessee/Sublessee received its declaratory ruling(s) prior to August 9, 2013, include in the attachment required by Item 156a a copy of a petition for declaratory ruling filed contemporaneously with the Commission to extend the Lessee/Sublessee or Post-Transfer Lessee/Sublessee's existing ruling(s) to cover the same radio service(s) and geographic coverage area(s) involved in the application/notification. Alternatively, the Lessee/Sublessee or Post-Transfer Lessee/Sublessee may request a new declaratory ruling pursuant to Section 1.990(a) of the Commission's Rules, 47 CFR § 1.990(a). Petitions for declaratory ruling may be filed electronically on the Internet through the International Bureau Filing System (IBFS) (with a copy attached hereto).
	If checked, and if the Lessee/Sublessee or Post-Transfer Lessee/Sublessee is relying on an affiliate's ruling for purposes of filing this application/notification, include in the attachment required by Item 155 or Item 156a the citation(s) of the applicable declaratory ruling(s) by DA/FCC number, the FCC Record citation, if available, release date, and a statement that the Lessee/Sublessee or Post-Transfer Lessee/Sublessee is in compliance with the terms and conditions of the named affiliate's ruling and with the Commission's Rules. The Lessee/Sublessee or Post-Transfer Lessee/Sublessee must also include a certification of compliance signed by the named affiliate or other qualified entity as specified in Section 1.994(b) of the Rules, 47 CFR § 1.994(b). See Main Form Instructions for Items 155 or 156a, as applicable.
	The Lessee/Sublessee or Post-Transfer Lessee/Sublessee has not received a declaratory ruling approving its foreign ownership and is requesting a declaratory ruling under Section 1.990(a) of the Commission's Rules, 47 CFR § 1.990(a), in a petition filed contemporaneously with the Commission.
	If checked, include in the attachment required by Item 155 or 156a a copy of the petition for declaratory ruling filed contemporaneously with the Commission pursuant to Section 1.990(a) of the Commission's Rules, 47 CFR § 1.990(a). Petitions for declaratory ruling may be filed electronically on the Internet through the International Bureau Filing System (IBFS) (with a copy attached hereto).
	ic Qualification Information : Qualification Questions (If any answer is 'Y', provide an attachment explaining the circumstances)
159)	Has the Applicant or any party to this application had any FCC station authorization, license, or construction permit revoked or had any application for an initial, modification, or renewal of FCC station authorization, license, or construction permit denied by the Commission? (N) Yes No
160)	Has the Applicant or any party to this filing, or any party directly or indirectly controlling the Applicant or any party to this filing ever been convicted of a felony by any state or federal court?
161)	Has any court finally adjudged the Applicant or any party directly or indirectly controlling the Applicant guilty of unlawfully monopolizing or attempting unlawfully to monopolize radio communication, directly or indirectly, through control of manufacture or sale of radio apparatus, exclusive traffic arrangement, or any other means or unfair methods of competition?

() <u>Y</u> es <u>N</u> o
() <u>Y</u> es <u>N</u> o
() <u>Y</u> es <u>N</u> o
() <u>Y</u> es <u>N</u> o

Licensee Certification Statements

1)	The Licensee agrees that the Lease is not a sale or transfer of the license itself.
2)	The Licensee certifies that it will not consent to assignment of the Lease except to the extent such assignment complies with the Commission's Rules and Regulations.
3)	The Licensee certifies that it holds exclusive use rights to use the licensed spectrum.
4)	The Licensee certifies that it is not in default on any payment for Commission licenses and that it is not delinquent on any non-tax debt owed to

The Licensee certifies that all of its statements made in this Application/Notification and in the schedules, exhibits, attachments, or documents incorporated by reference are material, are part of this Application/Notification, and are true, complete, correct, and made in

Type or Printed Name of Party Authorized to Sign							
166) First Name:	MI:	Last Name:	Suffix:				
Michael	P	Goggin					
167) Title: Asst. Secretary of Manager	I		I				
168) Signature: Michael P Goggin	3	165) Date: 07/24/2023					
FAILURE TO SIGN THIS APPLICATION MAY RESULT	T IN DISMI	ISSAL OF THE APPLICATION AND FORFEITURE OF ANY FE	ES PAID.				
WILLFUL FALSE STATEMENTS MADE ON THIS FOR	RM OR AN	Y ATTACHMENTS ARE PUNISHABLE BY FINE AND/OR IMPR	RISONMENT (U.S.				
Code, Title 18, Section 1001) AND/OR REVOCATION	OF ANY	STATION LICENSE OR CONSTRUCTION PERMIT (U.S. Code	, Title 47, Section				
312(a)(1)), AND/OR FORFEITURE (U.S. Code, Title 47	, Section	503).					

1)	The Lessee agrees that the Lease	is not a sale or transf	er of the license itself.	
2)			with the Commission's Rules and Regulations y be revoked, cancelled, or terminated by eit	
3)	Section 5301 of the Anti-Drug Abus substance. This certification does	se Act of 1988, 21 U.S not apply to applicati	the Application/Notification is subject to a de S.C. § 862, because of a conviction for posse ons filed in services exempted under Section e definition of "party to the application" as us	ession or distribution of a controlled n 1.2002(c) of the Commission's Rules.
4)	acknowledges that it must cooperate Commission or the Licensee to con	te fully with any investicuted on-site inspection	enforcement consistent with the license and stigation or inquiry conducted either by the Cons of transmission facilities, and suspend op suspension of operation would be consisten	ommission or the Licensee, allow the perations at the direction of the
5)	that is the subject of this filing is revauthority to use the leased spectrum	voked, cancelled, tern m and will be required	ation held by a Licensee that has associated ninated, or otherwise ceases to be in effect, d to terminate its operations no later than the otherwise authorized by the Commission.	the Lessee will have no continuing
6)	The Lessee agrees the Lease shall under the Commission's Rules and		any entity that is not eligible or qualified to en	ter into a spectrum leasing arrangement
7)			r frequency or of the electromagnetic spectrum whether by spectrum lease or otherwise.	um as against the regulatory power of the
8)	The Lessee certifies that it is not in any federal agency.	default on any paym	ent for Commission licenses and that it is no	t delinquent on any non-tax debt owed to
9)	Ownership Disclosure Information f security, barred by any agency of the certification applies only to applicat	or the Wireless Telect ne Federal Governme ions for licenses for s	als and entities required to be disclosed on the communications Services) are not person(s) ent from bidding on a contract, participating in spectrum that is required by Sections 6103, 6309, 1413, 1451-1452, to be assigned by a system of the contract of	who have been, for reasons of national nan auction, or receiving a grant. This 3401-6403 of the Middle Class Tax Relief
	ents incorporated by reference are		Application/Notification and in the sched f this Application/Notification, and are tr	
F	on Drinted Name of Donte: Act	therined to Circu		
	or Printed Name of Party Aut First Name: Abel	morized to Sign	Last Name: Avellan	Suffix:

168) First Name: Abel

MI: Last Name: Avellan

Suffix:

169) Title: Chairman & CEO

170) Signature: Abel Avellan

171) Date: 07/24/2023

FAILURE TO SIGN THIS APPLICATION MAY RESULT IN DISMISSAL OF THE APPLICATION AND FORFEITURE OF ANY FEES PAID.

WILLFUL FALSE STATEMENTS MADE ON THIS FORM OR ANY ATTACHMENTS ARE PUNISHABLE BY FINE AND/OR IMPRISONMENT (U.S. Code, Title 18, Section 1001) AND/OR REVOCATION OF ANY STATION LICENSE OR CONSTRUCTION PERMIT (U.S. Code, Title 47, Section 312(a)(1)), AND/OR FORFEITURE (U.S. Code, Title 47, Section 503).

1)	The Sublessee agrees that the Lease is not a, sale or tra	insfer of the license itself.	
2)	The Sublessee acknowledges that it is required to compl and if the Sublessee fails to so comply, the Lease may b		
3)	The Sublessee certifies that neither it nor any other pa Section 5301 of the Anti-Drug Abuse Act of 1988, 21 substance. This certification does not apply to applicatio Section 1.2002(b) of the Commission's Rules for the defin	U.S.C. § 862, because of a conviction for ns filed in services exempted under Section	possession or distribution of a controlled 1.2002(c) of the Commission's Rules. See
4)	The Sublessee hereby accepts Commission oversigned acknowledges that it must cooperate fully with any involved Commission or the licensee to conduct on-site inspection or the Licensee and to the extent that such suspens	estigation or inquiry conducted either by the sof transmission facilities, and suspend ope	ne Commission or the Licensee, allow the erations at the direction of the Commission
5)	The Sublessee acknowledges that in the event an authrevoked, cancelled, terminated, or otherwise ceases to spectrum and will be required to terminate its operations under the license, unless otherwise authorized by the Co	o be in effect, the Sublessee will have r no later than the date on which the Licens	no continuing authority to use the leased
6)	The Sublessee agrees the Lease/Sublease shall not be arrangement under the Commission's Rules and regulation		ualified to enter into a spectrum leasing
7)	The Sublessee waives any claim to the use of any partic the United States because of the previous use of the same		ctrum as against the regulatory power of
8)	The Sublessee certifies that it is not in default on any pay to any federal agency.	ment for Commission licenses and that it is r	not delinquent on any non-tax debt owed
9)	The Sublessee certifies that it and all of the related indivi (FCC Ownership Disclosure Information for the Wireless national security, barred by any agency of the Federal G. This certification applies only to applications for licenses Relief and Job Creation Act of 2012, codified at 47 U.S.C. § 309(j).	Telecommunications Services) are not person evernment from bidding on a contract, particition spectrum that is required by Sections 610	on(s) who have been, for reasons of ipating in an auction, or receiving a grant. 03, 6401-6403 of the Middle Class Tax
	Sublessee certifies that all of its statements made in uments incorporated by reference are material, are part of .	• • • • • • • • • • • • • • • • • • • •	· · · · · · · · · · · · · · · · · · ·
Туре о	or Printed Name of Party Authorized to Sign		
172) Fi	First Name: MI:	Last Name:	Suffix:
173) Ti	Title:		
174) Sig	Signature:	175) Date:	
FAILUR	URE TO SIGN THIS APPLICATION MAY RESULT IN DISM	SSAL OF THE APPLICATION AND FORFE	EITURE OF ANY FEES PAID.

WILLFUL FALSE STATEMENTS MADE ON THIS FORM OR ANY ATTACHMENTS ARE PUNISHABLE BY FINE AND/OR IMPRISONMENT (U.S. Code, Title 18, Section 1001) AND/OR REVOCATION OF ANY STATION LICENSE OR CONSTRUCTION PERMIT (U.S. Code, Title 47, Section 312(a)(1)), AND/OR FORFEITURE (U.S. Code, Title 47, Section 503).

Sublessee Certification Statements

FCC Form 608 – Main Form April 2022 - Page 15

Transferee Certification Statements The Transferee agrees that the Lease/Sublease is not a sale or transfer of the license itself. The Transferee acknowledges that it is required to comply with the Commission's Rules and Regulations and other applicable law at all times, 2) and if the Transferee fails to so comply, the Lease/Sublease may be revoked, cancelled, or terminated by either the licensee or the The Transferee certifies that neither it nor any other party to the Application/Notification is subject to a denial of Federal benefits pursuant to 3) Section 5301 of the Anti-Drug Abuse Act of 1988, 21 U.S.C. § 862, because of a conviction for possession or distribution of a controlled substance. This certification does not apply to applications filed in services exempted under Section 1.2002(c) of the Commission's Rules. See Section 1.2002(b) of the Commission's Rules for the definition of "party to the application" as used in this certification.) The Transferee hereby accepts Commission oversight and enforcement consistent with the license authorization. 4) acknowledges that it must cooperate fully with any investigation or inquiry conducted either by the Commission or the Licensee, allow the Commission or the licensee to conduct on-site inspections of transmission facilities, and suspend operations at the direction of the Commission or the Licensee and to the extent that such suspension of operation would be consistent with the applicable Commission policies. 5) The Transferee acknowledges that in the event an authorization held by a Licensee that has entered into a spectrum leasing arrangement is revoked, cancelled, terminated, or otherwise ceases to be in effect, the Transferee will have no continuing authority to use the leased spectrum and will be required to terminate its operations no later than the date on which the Licensee ceases to have any authority to operate under the license, unless otherwise authorized by the Commission. The Transferee agrees the Lease shall not be assigned to any entity that is not eligible or qualified to enter into a spectrum leasing 6) arrangement under the Commission's Rules and Regulations. The Transferee waives any claim to the use of any particular frequency or of the electromagnetic spectrum as against the regulatory power of 7) the United States because of the previous use of the same, whether by spectrum lease or otherwise. The Transferee certifies that it is not in default on any payment for Commission licenses and that it is not delinquent on any non-tax debt owed 8) to any federal agency. 9) The Transferee certifies that it and all of the related individuals and entities required to be disclosed on this application and FCC Form 602 (FCC Ownership Disclosure Information for the Wireless Telecommunications Services) are not person(s) who have been, for reasons of national security, barred by any agency of the Federal Government from bidding on a contract, participating in an auction, or receiving a grant. This certification applies only to applications for licenses for spectrum that is required by Sections 6103, 6401-6403 of the Middle Class Tax Relief and Job Creation Act of 2012, codified at 47 U.S.C. §§ 309, 1413, 1451-1452, to be assigned by a system of competitive bidding under 47 U.S.C. § 309(j). The Transferee certifies that all of its statements made in this Application/Notification and in the schedules, exhibits, attachments, or documents incorporated by reference are material, are part of this Application/Notification, and are true, complete, correct, and made in good faith. Type or Printed Name of Party Authorized to Sign 176) First Name: Last Name: Suffix:

312(a)(1)), AND/OR FORFEITURE (U.S. Code, Title 47, Section 503).

Transferor Certification Statements

1)	The Transferor certifies either (1) that control of the Lessee/Sublessee will not be transferred until consent of the Federal Communications
	Commission has been given, or (2) that prior Commission consent is not required because the Lease/Sublease is subject to streamlined
	notification procedures for pro forma transfers of control. See Federal Communications Bar Association's Petition for Forbearance from Section
	310(d) of the Communications Act Regarding Non-Substantial Assignments of Wireless Licenses and Transfers of Control Involving
	Telecommunications Carriers and Personal Communications Industry Association's Broadband Personal Communications Services Alliance's
	Petition for Forbearance For Broadband Personal Communications Services, Memorandum Opinion and Order, 13 FCC Rcd 6293 (1998)
2)	The Transferor certifies that it is not in default on any payment for Commission licenses and that it is not delinquent on any non-tax debt owed
	to any federal agency.

The Transferor certifies that all of its statements made in this Application/Notification and in the schedules, exhibits, attachments, or documents incorporated by reference are material, are part of this Application/Notification, and are true, complete, correct, and made in good faith.

Type or Printed Name of Party 180) First Name:	y Authorized to Sign	Last Name:	Suffix:
181) Title:			
182) Signature:	_(-\)	183) Date:	
FAILURE TO SIGN THIS APPLICATI	ON MAY RESULT IN DISN	 	DRFEITURE OF ANY FEES PAID.
	OR REVOCATION OF AN	NY STATION LICENSE OR CONSTRU	BLE BY FINE AND/OR IMPRISONMENT (U.S. CTION PERMIT (U.S. Code, Title 47, Section

Private Commons Manager Certification Statements

- 1) The Licensee/Lessee/Sublessee manager of the Private Commons certifies that it will retain *de facto* control of the use of the spectrum under the Private Commons arrangement, including that it will maintain reasonable oversight over the users' use of the spectrum under the arrangement so as to ensure that the use of the spectrum, and communications equipment employed, comply with all technical and service rules applicable under the license authorization.
- 2) The Licensee/Lessee/Sublessee manager of the Private Commons arrangement certifies that it will maintain the ability to ensure that users under the arrangement comply with all the technical and service rules applicable under the license authorization.
- The Licensee/Lessee/Sublessee manager of the Private Commons certifies that it and all of the related individuals and entities required to be disclosed on this application and FCC Form 602 (FCC Ownership Disclosure Information for the Wireless Telecommunications Services) are not person(s) who have been, for reasons of national security, barred by any agency of the Federal Government from bidding on a contract, participating in an auction, or receiving a grant. This certification applies only to applications for licenses for spectrum that is required by Sections 6103, 6401-6403 of the Middle Class Tax Relief and Job Creation Act of 2012, codified at 47 U.S.C. §§ 309, 1413, 1451-1452, to be assigned by a system of competitive bidding under 47 U.S.C. § 309(j).

The Licensee/Lessee/Sublessee manager of the Private Commons arrangement certifies that all of its statements made in this Notification and in the schedules, exhibits, attachments, or documents incorporated by reference are material, are part of this Notification, and are true, complete, correct, and made in good faith.

Type or Printed Name of Party Authoriz	zed to Sign		
184) First Name:	MI: Last Nar	ne:	Suffix:
	4		
185) Title:			
186) Signature:		187) Date:	
FAILURE TO SIGN THIS APPLICATION MAY RE			
WILLFUL FALSE STATEMENTS MADE ON THI			
Code, Title 18, Section 1001) AND/OR REVOCA		I LICENSE OR CONSTRUCTION	PERMIT (U.S. Code, Title 47, Section

License Authorization(s) or Identifiers (pertaining to Lease(s)/Sublease(s)/Private Commons) Associated with the Spectrum To Be Included in the Filing

188) Call Sign(s) or	189) Radio Service	190) Location Number	191) Path Number	192) Frequency	193) Lower	194) Upper
Lease/Sublease/ Private Commons Identifier(s)	Code		(Microwave only)	Number		Frequency (MHz)
KNKA210	CL - Cellular					
KNKA218	CL - Cellular	4.00				
KNKA223	CL - Cellular					
KNKA239	CL - Cellular					
KNKA241	CL - Cellular					
KNKA243	CL - Cellular	- 6)			
KNKA245	CL - Cellular					
KNKA261	CL - Cellular		1			
KNKA262	CL - Cellular					
KNKA263	CL - Cellular		- 0	0		
KNKA264	CL - Cellular		-	-		
KNKA268	CL - Cellular			-	7	
KNKA277	CL - Cellular			-		
KNKA287	CL - Cellular					
KNKA292	CL - Cellular					
KNKA294	CL - Cellular				-	<i>a</i>
KNKA298	CL - Cellular				- 6.0	

^{*} Note: Items 190 – 194 are for New Leases involving spectrum associated with site-based authorizations when only a portion of the licensed locations, paths and/or frequencies will be leased.

188) Call Sign(s) or	189) Radio Service	190) Location Number	191) Path Number	192) Frequency	193) Lower	194) Upper
Lease/Sublease/ Private Commons Identifier(s)	Code		(Microwave only)	Number	Frequency (MHz)	Frequency (MHz)
KNKA310	CL - Cellular					
KNKA311	CL - Cellular					
KNKA314	CL - Cellular	to the				
KNKA317	CL - Cellular					
KNKA319	CL - Cellular	O.				
KNKA338	CL - Cellular					
KNKA339	CL - Cellular		3			
KNKA342	CL - Cellular	-				
KNKA347	CL - Cellular		1			
KNKA353	CL - Cellular					
KNKA355	CL - Cellular		- 0	0		
KNKA392	CL - Cellular					
KNKA394	CL - Cellular			- (7	
KNKA406	CL - Cellular			-		
KNKA418	CL - Cellular				0	
KNKA426	CL - Cellular					
KNKA434	CL - Cellular				-	è

^{*} Note: Items 190 – 194 are for New Leases involving spectrum associated with site-based authorizations when only a portion of the licensed locations, paths and/or frequencies will be leased.

188) Call Sign(s) or	189) Radio Service Code	190) Location Number	191) Path Number	192) Frequency	193) Lower	194) Upper
Lease/Sublease/ Private Commons Identifier(s)	Code		(Microwave only)	Number	Frequency (MHz)	Frequency (MHz)
KNKA445	CL - Cellular					
KNKA457	CL - Cellular					
KNKA461	CL - Cellular	100				
KNKA468	CL - Cellular					
KNKA470	CL - Cellular	₩.				
KNKA476	CL - Cellular					
KNKA479	CL - Cellular		3			
KNKA481	CL - Cellular	-				
KNKA486	CL - Cellular		1			
KNKA488	CL - Cellular			1		
KNKA494	CL - Cellular			0		
KNKA513	CL - Cellular					
KNKA515	CL - Cellular			- (7	
KNKA517	CL - Cellular			-		
KNKA528	CL - Cellular				0	
KNKA531	CL - Cellular					
KNKA534	CL - Cellular					<i>a</i>
					- 4	

^{*} Note: Items 190 – 194 are for New Leases involving spectrum associated with site-based authorizations when only a portion of the licensed locations, paths and/or frequencies will be leased.

188) Call Sign(s) or Lease/Sublease/	189) Radio Service Code	190) Location Number	191) Path Number	192) Frequency	193) Lower	194) Upper
Private Commons Identifier(s)	Code		(Microwave only)	Number	Frequency (MHz)	Frequency (MHz)
KNKA543	CL - Cellular					
KNKA555	CL - Cellular					
KNKA573	CL - Cellular	100				
KNKA575	CL - Cellular					
KNKA576	CL - Cellular	₩.				
KNKA583	CL - Cellular					
KNKA609	CL - Cellular		3			
KNKA610	CL - Cellular	-				
KNKA617	CL - Cellular		1			
KNKA621	CL - Cellular			1		
KNKA631	CL - Cellular		- 0	0		
KNKA647	CL - Cellular					
KNKA653	CL - Cellular			- (7	
KNKA655	CL - Cellular			-		
KNKA660	CL - Cellular				0	
KNKA672	CL - Cellular					
KNKA687	CL - Cellular					è

^{*} Note: Items 190 – 194 are for New Leases involving spectrum associated with site-based authorizations when only a portion of the licensed locations, paths and/or frequencies will be leased.

188) Call Sign(s) or Lease/Sublease/	189) Radio Service Code	190) Location Number	191) Path Number (Microwave only)	192) Frequency Number	193) Lower Frequency (MHz)	194) Upper Frequency (MHz)
Private Commons Identifier(s)	Code		(Mildiowave offiy)	ramper	Trequency (minz)	requeries (initial)
KNKA694	CL - Cellular					
KNKA696	CL - Cellular					
KNKA701	CL - Cellular	defin.				
KNKA712	CL - Cellular					
KNKA738	CL - Cellular	₩.				
KNKA739	CL - Cellular					
KNKA743	CL - Cellular		3			
KNKA748	CL - Cellular					
KNKA749	CL - Cellular		1			
KNKA754	CL - Cellular			-		
KNKA759	CL - Cellular			0		
KNKA766	CL - Cellular		-			
KNKA775	CL - Cellular			- 1	7	
KNKA776	CL - Cellular			-		
KNKA779	CL - Cellular					
KNKA780	CL - Cellular					
KNKA788	CL - Cellular					0
					1	

^{*} Note: Items 190 – 194 are for New Leases involving spectrum associated with site-based authorizations when only a portion of the licensed locations, paths and/or frequencies will be leased.

188) Call Sign(s) or	189) Radio Service	190) Location Number	191) Path Number	192) Frequency	193) Lower	194) Upper
Lease/Sublease/ Private Commons Identifier(s)	Code		(Microwave only)	Number	Frequency (MHz)	Frequency (MHz)
KNKA791	CL - Cellular					
KNKA807	CL - Cellular					
KNKA810	CL - Cellular	100				
KNKA816	CL - Cellular					
KNKA818	CL - Cellular	₩.				
KNKA820	CL - Cellular					
KNKN231	CL - Cellular		3			
KNKN320	CL - Cellular	-				
KNKN376	CL - Cellular		1			
KNKN391	CL - Cellular			1		
KNKN436	CL - Cellular		- 0	0		
KNKN475	CL - Cellular			-		
KNKN496	CL - Cellular			- (7	
KNKN497	CL - Cellular			-		
KNKN508	CL - Cellular				0	
KNKN511	CL - Cellular					
KNKN512	CL - Cellular					à ·
					- 4	

^{*} Note: Items 190 – 194 are for New Leases involving spectrum associated with site-based authorizations when only a portion of the licensed locations, paths and/or frequencies will be leased.

Radio Sérvice Code	190) Location Number	191) Path Number (Microwave only)	192) Frequency Number	193) Lower Frequency (MHz)	194) Upper Frequency (MHz)
CL - Cellular					
CL - Cellular					
CL - Cellular					
CL - Cellular					
CL - Cellular	\mathbb{R}				
CL - Cellular					
CL - Cellular)			
CL - Cellular					
CL - Cellular		1			
CL - Cellular)		
CL - Cellular			0		
CL - Cellular		-	-		
CL - Cellular			- (7	
CL - Cellular			-		
CL - Cellular					
CL - Cellular					
CL - Cellular				~~	0
	CL - Cellular CL - Cellular	CL - Cellular CL - Cellular	CL - Cellular CL - Cellular	CL - Cellular CL - Cellular	CL - Cellular CL - Cellular

^{*} Note: Items 190 – 194 are for New Leases involving spectrum associated with site-based authorizations when only a portion of the licensed locations, paths and/or frequencies will be leased.

188) Call Sign(s) or Lease/Sublease/	189) Radio Service Code	190) Location Number	191) Path Number (Microwave only)	192) Frequency Number	193) Lower Frequency (MHz)	194) Upper Frequency (MHz)
Private Commons Identifier(s)	Code		(Microwave Only)	Number	requericy (MITZ)	requericy (Minz)
KNKN625	CL - Cellular					
KNKN628	CL - Cellular					
KNKN629	CL - Cellular	100				
KNKN633	CL - Cellular					
KNKN634	CL - Cellular	O.				
KNKN652	CL - Cellular					
KNKN653	CL - Cellular)			
KNKN666	CL - Cellular	-				
KNKN669	CL - Cellular		1			
KNKN674	CL - Cellular					
KNKN678	CL - Cellular		- 0	0		
KNKN679	CL - Cellular			-		
KNKN685	CL - Cellular			- (7	
KNKN697	CL - Cellular			-		
KNKN717	CL - Cellular				0	
KNKN720	CL - Cellular					
KNKN723	CL - Cellular					è
					- 6.4	

^{*} Note: Items 190 – 194 are for New Leases involving spectrum associated with site-based authorizations when only a portion of the licensed locations, paths and/or frequencies will be leased.

188) Call Sign(s) or Lease/Sublease/	189) Radio Service Code	190) Location Number	191) Path Number (Microwave only)	192) Frequency Number	193) Lower Frequency (MHz)	194) Upper Frequency (MHz)
Private Commons Identifier(s)	Code		(Microwave Only)	Number	requericy (Miriz)	requericy (Minz)
KNKN725	CL - Cellular					
KNKN732	CL - Cellular					
KNKN738	CL - Cellular	to the				
KNKN740	CL - Cellular					
KNKN748	CL - Cellular	O.				
KNKN758	CL - Cellular					
KNKN759	CL - Cellular		3			
KNKN761	CL - Cellular	-				
KNKN773	CL - Cellular		1			
KNKN779	CL - Cellular)		
KNKN781	CL - Cellular		- 0	0		
KNKN791	CL - Cellular			-		
KNKN793	CL - Cellular			- (7	
KNKN803	CL - Cellular			-		
KNKN805	CL - Cellular				0	
KNKN822	CL - Cellular					
KNKN823	CL - Cellular				7	è

^{*} Note: Items 190 – 194 are for New Leases involving spectrum associated with site-based authorizations when only a portion of the licensed locations, paths and/or frequencies will be leased.

188) Call Sign(s) or Lease/Sublease/	189) Radio Service Code	190) Location Number	191) Path Number (Microwave only)	192) Frequency Number	193) Lower	194) Upper
Private Commons Identifier(s)	Code		(Microwave only)	Number	Frequency (MHz)	Frequency (MHz)
KNKN827	CL - Cellular					
KNKN829	CL - Cellular					
KNKN830	CL - Cellular	to the				
KNKN836	CL - Cellular					
KNKN838	CL - Cellular	O.				
KNKN841	CL - Cellular					
KNKN849	CL - Cellular) -			
KNKN851	CL - Cellular	-				
KNKN854	CL - Cellular		1			
KNKN856	CL - Cellular			1		
KNKN863	CL - Cellular		- 0	0		
KNKN864	CL - Cellular		-			
KNKN865	CL - Cellular			- (7	
KNKN872	CL - Cellular			-		
KNKN873	CL - Cellular				0	
KNKN874	CL - Cellular					
KNKN878	CL - Cellular					<i>b</i>

^{*} Note: Items 190 – 194 are for New Leases involving spectrum associated with site-based authorizations when only a portion of the licensed locations, paths and/or frequencies will be leased.

4		(Microwave only)	Frequency Number	Lower Frequency (MHz)	Upper Frequency (MHz)
L - Cellular					
L - Cellular					
L - Cellular	della:				
L - Cellular					
L - Cellular	\sim				
L - Cellular					
L - Cellular	- 6) -			
L - Cellular	-				
L - Cellular		1			
L - Cellular)		
L - Cellular		-	0		
L - Cellular					
L - Cellular			- (7	
L - Cellular			-		
L - Cellu <mark>l</mark> ar				0	
L - Cellular					
L - Cellular				-	<i>b</i>
	L - Cellular L - Cellular	L - Cellular L - Cellular	L - Cellular L - Cellular	L - Cellular L - Cellular	L - Cellular L - Cellular

^{*} Note: Items 190 – 194 are for New Leases involving spectrum associated with site-based authorizations when only a portion of the licensed locations, paths and/or frequencies will be leased.

188) Call Sign(s) or Lease/Sublease/	189) Radio Service Code	190) Location Number	191) Path Number (Microwave only)	192) Frequency Number	193) Lower Frequency (MHz)	194) Upper Frequency (MHz)
Private Commons Identifier(s)	Code		(MICIOWAVE OIIIY)	Number	r requericy (Miriz)	requericy (Miriz)
KNKN964	CL - Cellular					
KNKN965	CL - Cellular					
KNKN966	CL - Cellular	to the				
KNKN970	CL - Cellular					
KNKN977	CL - Cellular	O.				
KNKN980	CL - Cellular					
KNKN985	CL - Cellular) -			
KNKN987	CL - Cellular	- Vin				
KNKN993	CL - Cellular		1			
KNKQ253	CL - Cellular			1		
KNKQ255	CL - Cellular		- 0	0		
KNKQ261	CL - Cellular		-			
KNKQ262	CL - Cellular			- (7	
KNKQ263	CL - Cellular			-		
KNKQ269	CL - Cellular				0	
KNKQ276	CL - Cellular					
KNKQ279	CL - Cellular					è

^{*} Note: Items 190 – 194 are for New Leases involving spectrum associated with site-based authorizations when only a portion of the licensed locations, paths and/or frequencies will be leased.

188) Call Sign(s) or Lease/Sublease/	189) Radio Service Code	190) Location Number	191) Path Number (Microwave only)	192) Frequency Number	193) Lower Frequency (MHz)	194) Upper Frequency (MHz)
Private Commons Identifier(s)						
KNKQ286	CL - Cellular					
KNKQ288	CL - Cellular					
KNKQ290	CL - Cellular	- infini				
KNKQ293	CL - Cellular					
KNKQ294	CL - Cellular	₩.				
KNKQ298	CL - Cellular					
KNKQ305	CL - Cellular		3			
KNKQ309	CL - Cellular					
KNKQ318	CL - Cellular		1			
KNKQ328	CL - Cellular)		
KNKQ335	CL - Cellular		-	0		
KNKQ344	CL - Cellular		-			
KNKQ346	CL - Cellular			- 6	3	
KNKQ353	CL - Cellular			-		
KNKQ360	CL - Cellular					
KNKQ361	CL - Cellular					
KNKQ368	CL - Cellular				-	·
					6	è

^{*} Note: Items 190 – 194 are for New Leases involving spectrum associated with site-based authorizations when only a portion of the licensed locations, paths and/or frequencies will be leased.

188) Call Sign(s) or Lease/Sublease/	189) Radio Service Code	190) Location Number	191) Path Number (Microwave only)	192) Frequency Number	193) Lower Frequency (MHz)	194) Upper Frequency (MHz)
Private Commons Identifier(s)	5045		(maio maro omy)	Trainibo.	requestly (mine)	rioquonoy (minz)
KNKQ369	CL - Cellular					
KNKQ371	CL - Cellular					
KNKQ372	CL - Cellular	defin.				
KNKQ382	CL - Cellular					
KNKQ384	CL - Cellular	O.				
KNKQ386	CL - Cellular					
KNKQ391	CL - Cellular		3			
KNKQ394	CL - Cellular	-				
KNKQ395	CL - Cellular		1			
KNKQ397	CL - Cellular			1		
KNKQ415	CL - Cellular		- 0	0		
KNKQ422	CL - Cellular					
KNKQ434	CL - Cellular			- (7	
KNKQ436	CL - Cellular			-		
KNKQ440	CL - Cellular				0	
KNKQ442	CL - Cellular					
KNKQ455	CL - Cellular					è

^{*} Note: Items 190 – 194 are for New Leases involving spectrum associated with site-based authorizations when only a portion of the licensed locations, paths and/or frequencies will be leased.

188) Call Sign(s) or Lease/Sublease/	189) Radio Service Code	190) Location Number	191) Path Number (Microwave only)	192) Frequency Number	193) Lower Frequency (MHz)	194) Upper Frequency (MHz)
Private Commons Identifier(s)	Code		(wild owave only)	Number	requericy (WITZ)	requericy (Wirz)
KNKR212	CL - Cellular					
WPOM853	CL - Cellular					
WPQL801	CL - Cellular	tion.				
WPQS583	CL - Cellular					
WPQS584	CL - Cellular	O.				
WPSJ791	CL - Cellular					
WPSJ792	CL - Cellular		3			
WPTD845	CL - Cellular	-				
WPVV299	CL - C <mark>ellula</mark> r		1			
WPZP958	CL - C <mark>ellul</mark> ar)		
WQDY775	CL - Cellular		- 0	0		
WQRD957	CL - Cellular			-		
WPWU896	WZ - 700 MHz Lower Band (Blocks C, D)				7	
WPWU913	WZ - 700 MHz Lower Band (Blocks C, D)					
WPWU914	WZ - 700 MHz Lower Band (Blocks C, D)			1	U.	
WPWU916	WZ - 700 MHz Lower Band (Blocks C, D)				1	
WPWU917	WZ - 700 MHz Lower Band (Blocks C, D)					P_

^{*} Note: Items 190 – 194 are for New Leases involving spectrum associated with site-based authorizations when only a portion of the licensed locations, paths and/or frequencies will be leased.

188) Call Sign(s) or Lease/Sublease/ Private Commons Identifier(s)	189) Radio Service Code	190) Location Number	191) Path Number (Microwave only)	192) Frequency Number	193) Lower Frequency (MHz)	194) Upper Frequency (MHz)
WPWU918	WZ - 700 MHz Lower Band (Blocks C, D)					
WPWU919	WZ - 700 MHz Lower Band (Blocks C, D)					
WPWU921	WZ - 700 MHz Lower Band (Blocks C, D)	101				
WPWU928	WZ - 700 MHz Lower Band (Blocks C, D)					
WPWU930	WZ - 700 MHz Lower Band (Blocks C, D)	CV				
WPWU934	WZ - 700 MHz Lower Band (Blocks C, D)					
WPWU936	WZ - 700 MHz Lower Band (Blocks C, D)		2			
WPWU948	WZ - 700 MHz Lower Band (Blocks C, D)		\sim			
WPWU953	WZ - 700 MHz Lower Band (Blocks C, D)		1			
WPWU954	WZ - 700 MHz Lower Band (Blocks C, D)					
WPWU961	WZ - 700 MHz Lower Band (Blocks C, D)		- (V		
WPWU962	WZ - 700 MHz Lower Band (Blocks C, D)			-	Day.	
WPWU968	WZ - 700 MHz Lower Band (Blocks C, D)				10	
WPWU971	WZ - 700 MHz Lower Band (Blocks C, D)					
WPWU979	WZ - 700 MHz Lower Band (Blocks C, D)				U.	
WPWU995	WZ - 700 MHz Lower Band (Blocks C, D)				1	ly.
WPWV201	WZ - 700 MHz Lower Band (Blocks C, D)					P_

^{*} Note: Items 190 – 194 are for New Leases involving spectrum associated with site-based authorizations when only a portion of the licensed locations, paths and/or frequencies will be leased.

188) Call Sign(s) or Lease/Sublease/ Private Commons	189) Radio Service Code	190) Location Number	191) Path Number (Microwave only)	192) Frequency Number	193) Lower Frequency (MHz)	194) Upper Frequency (MHz)
Identifier(s) WPWV203	WZ - 700 MHz Lower Band (Blocks C, D)					
WPWV211	WZ - 700 MHz Lower Band (Blocks C, D)					
WPWV215	WZ - 700 MHz Lower Band (Blocks C, D)	100				
WPWV218	WZ - 700 MHz Lower Band (Blocks C, D)					
WPWV222	WZ - 700 MHz Lower Band (Blocks C, D)	CV.				
WPWV224	WZ - 700 MHz Lower Band (Blocks C, D)	1				
WPWV234	WZ - 700 MHz Lower Band (Blocks C, D)	- 0	0			
WPWV263	WZ - 700 MHz Lower Band (Blocks C, D)		\wedge			
WPWV268	WZ - 700 MHz Lower Band (Blocks C, D)		6	V .		
WPWV279	WZ - 700 MHz Lower Band (Blocks C, D)		6			
WPWV280	WZ - 700 MHz Lower Band (Blocks C, D)		- 0	V		
WPWV281	WZ - 700 MHz Lower Band (Blocks C, D)			-	lan.	
WPWV286	WZ - 700 MHz Lower Band (Blocks C, D)				20	
WPWV295	WZ - 700 MHz Lower Band (Blocks C, D)			_		
WPWV305	WZ - 700 MHz Lower Band (Blocks C, D)				U.	
WPWV310	WZ - 700 MHz Lower Band (Blocks C, D)				1	lu.
WPWV311	WZ - 700 MHz Lower Band (Blocks C, D)					P_

^{*} Note: Items 190 – 194 are for New Leases involving spectrum associated with site-based authorizations when only a portion of the licensed locations, paths and/or frequencies will be leased.

188) Call Sign(s) or Lease/Sublease/ Private Commons	189) Radio Service Code	190) Location Number	191) Path Number (Microwave only)	192) Frequency Number	193) Lower Frequency (MHz)	194) Upper Frequency (MHz)
Identifier(s) WPWV312	WZ - 700 MHz Lower Band (Blocks C, D)					
WPWV315	WZ - 700 MHz Lower Band (Blocks C, D)					
WPWV321	WZ - 700 MHz Lower Band (Blocks C, D)	MA.				
WPWV324	WZ - 700 MHz Lower Band (Blocks C, D)					
WPWV325	WZ - 700 MHz Lower Band (Blocks C, D)	CV				
WPWV326	WZ - 700 MHz Lower Band (Blocks C, D)					
WPWV328	WZ - 700 MHz Lower Band (Blocks C, D)	- 0	0			
WPWV329	WZ - 700 MHz Lower Band (Blocks C, D)		\sim			
WPWV331	WZ - 700 MHz Lower Band (Blocks C, D)		6	V .		
WPWV332	WZ - 700 MHz Lower Band (Blocks C, D)		6			
WPWV333	WZ - 700 MHz Lower Band (Blocks C, D)		- 0	V)		
WPWV335	WZ - 700 MHz Lower Band (Blocks C, D)			-	lan.	
WPWV341	WZ - 700 MHz Lower Band (Blocks C, D)				20	
WPWV342	WZ - 700 MHz Lower Band (Blocks C, D)			_		
WPWV357	WZ - 700 MHz Lower Band (Blocks C, D)			1	U.	
WPWV358	WZ - 700 MHz Lower Band (Blocks C, D)				1	le.
WPWV359	WZ - 700 MHz Lower Band (Blocks C, D)					P_

^{*} Note: Items 190 – 194 are for New Leases involving spectrum associated with site-based authorizations when only a portion of the licensed locations, paths and/or frequencies will be leased.

188) Call Sign(s) or Lease/Sublease/ Private Commons Identifier(s)	189) Radio Service Code	190) Location Number	191) Path Number (Microwave only)	192) Frequency Number	193) Lower Frequency (MHz)	194) Upper Frequency (MHz)
WPWV360	WZ - 700 MHz Lower Band (Blocks C, D)					
WPWV366	WZ - 700 MHz Lower Band (Blocks C, D)					
WPWV367	WZ - 700 MHz Lower Band (Blocks C, D)	101				
WPWV369	WZ - 700 MHz Lower Band (Blocks C, D)					
WPWV373	WZ - 700 MHz Lower Band (Blocks C, D)	CY				
WPWV376	WZ - 700 MHz Lower Band (Blocks C, D)	1				
WPWV377	WZ - 700 MHz Lower Band (Blocks C, D)	- 0	0			
WPWV380	WZ - 700 MHz Lower Band (Blocks C, D)		\sim			
WPWV385	WZ - 700 MHz Lower Band (Blocks C, D)		1			
WPWV388	WZ - 700 MHz Lower Band (Blocks C, D)		6			
WPWV398	WZ - 700 MHz Lower Band (Blocks C, D)		- 0	V		
WPWV401	WZ - 700 MHz Lower Band (Blocks C, D)			-	lan.	
WPWV408	WZ - 700 MHz Lower Band (Blocks C, D)				10	
WPWV424	WZ - 700 MHz Lower Band (Blocks C, D)					
WPWV425	WZ - 700 MHz Lower Band (Blocks C, D)			7	U_	
WPWV427	WZ - 700 MHz Lower Band (Blocks C, D)				1	lu.
WPWV456	WZ - 700 MHz Lower Band (Blocks C, D)					P_

^{*} Note: Items 190 – 194 are for New Leases involving spectrum associated with site-based authorizations when only a portion of the licensed locations, paths and/or frequencies will be leased.

188) Call Sign(s) or Lease/Sublease/ Private Commons Identifier(s)	189) Radio Service Code	190) Location Number	191) Path Number (Microwave only)	192) Frequency Number	193) Lower Frequency (MHz)	194) Upper Frequency (MHz)
WPWV462	WZ - 700 MHz Lower Band (Blocks C, D)					
WPWV465	WZ - 700 MHz Lower Band (Blocks C, D)					
WPWV482	WZ - 700 MHz Lower Band (Blocks C, D)	100				
WPWV511	WZ - 700 MHz Lower Band (Blocks C, D)	~				
WPWV513	WZ - 700 MHz Lower Band (Blocks C, D)	CV.				
WPWV514	WZ - 700 MHz Lower Band (Blocks C, D)	1				
WPWV518	WZ - 700 MHz Lower Band (Blocks C, D)	- 0	0			
WPWV522	WZ - 700 MHz Lower Band (Blocks C, D)		\wedge			
WPWV523	WZ - 700 MHz Lower Band (Blocks C, D)		6	V .		
WPWV524	WZ - 700 MHz Lower Band (Blocks C, D)		6			
WPWV525	WZ - 700 MHz Lower Band (Blocks C, D)		- 0	V		
WPWV526	WZ - 700 MHz Lower Band (Blocks C, D)			-	lan.	
WPWV547	WZ - 700 MHz Lower Band (Blocks C, D)				20	
WPWV548	WZ - 700 MHz Lower Band (Blocks C, D)			_		
WPXD984	WZ - 700 MHz Lower Band (Blocks C, D)			1	U.	
WPXD987	WZ - 700 MHz Lower Band (Blocks C, D)				1	
WPXD988	WZ - 700 MHz Lower Band (Blocks C, D)					P_

^{*} Note: Items 190 – 194 are for New Leases involving spectrum associated with site-based authorizations when only a portion of the licensed locations, paths and/or frequencies will be leased.

188) Call Sign(s) or Lease/Sublease/ Private Commons	189) Radio Service Code	190) Location Number	191) Path Number (Microwave only)	192) Frequency Number	193) Lower Frequency (MHz)	194) Upper Frequency (MHz)
Identifier(s) WPYZ849	WZ - 700 MHz Lower Band (Blocks C, D)					
WPYZ851	WZ - 700 MHz Lower Band (Blocks C, D)					
WPYZ852	WZ - 700 MHz Lower Band (Blocks C, D)	MA.				
WPYZ856	WZ - 700 MHz Lower Band (Blocks C, D)	~				
WPYZ857	WZ - 700 MHz Lower Band (Blocks C, D)	CV.				
WPYZ859	WZ - 700 MHz Lower Band (Blocks C, D)					
WPYZ864	WZ - 700 MHz Lower Band (Blocks C, D)	- 0	2.			
WPYZ868	WZ - 700 MHz Lower Band (Blocks C, D)		0			
WPYZ872	WZ - 700 MHz Lower Band (Blocks C, D)		6	V .		
WPYZ873	WZ - 700 MHz Lower Band (Blocks C, D)		6			
WPYZ880	WZ - 700 MHz Lower Band (Blocks C, D)		- 0	V		
WPYZ881	WZ - 700 MHz Lower Band (Blocks C, D)			-	lan.	
WPYZ886	WZ - 700 MHz Lower Band (Blocks C, D)				20	
WPYZ891	WZ - 700 MHz Lower Band (Blocks C, D)					
WPYZ892	WZ - 700 MHz Lower Band (Blocks C, D)				U.	
WPYZ894	WZ - 700 MHz Lower Band (Blocks C, D)				1	le le
WPYZ895	WZ - 700 MHz Lower Band (Blocks C, D)					P_

^{*} Note: Items 190 – 194 are for New Leases involving spectrum associated with site-based authorizations when only a portion of the licensed locations, paths and/or frequencies will be leased.

188) Call Sign(s) or Lease/Sublease/ Private Commons Identifier(s)	189) Radio Service Code	190) Location Number	191) Path Number (Microwave only)	192) Frequency Number	193) Lower Frequency (MHz)	194) Upper Frequency (MHz)
WPYZ896	WZ - 700 MHz Lower Band (Blocks C, D)					
WPYZ897	WZ - 700 MHz Lower Band (Blocks C, D)					
WPYZ898	WZ - 700 MHz Lower Band (Blocks C, D)	200				
WPYZ899	WZ - 700 MHz Lower Band (Blocks C, D)					
WPYZ907	WZ - 700 MHz Lower Band (Blocks C, D)	CV				
WPYZ908	WZ - 700 MHz Lower Band (Blocks C, D)	1				
WPYZ909	WZ - 700 MHz Lower Band (Blocks C, D)	- 0	0			
WPYZ911	WZ - 700 MHz Lower Band (Blocks C, D)		$^{\circ}$			
WPYZ912	WZ - 700 MHz Lower Band (Blocks C, D)		1	V		
WPYZ915	WZ - 700 MHz Lower Band (Blocks C, D)		6			
WPYZ917	WZ - 700 MHz Lower Band (Blocks C, D)		- 0	V		
WPYZ919	WZ - 700 MHz Lower Band (Blocks C, D)			-	100	
WPYZ922	WZ - 700 MHz Lower Band (Blocks C, D)				10	
WPYZ926	WZ - 700 MHz Lower Band (Blocks C, D)					
WPYZ927	WZ - 700 MHz Lower Band (Blocks C, D)				U.	
WPYZ928	WZ - 700 MHz Lower Band (Blocks C, D)				1	lo.
WPYZ929	WZ - 700 MHz Lower Band (Blocks C, D)					P_

^{*} Note: Items 190 – 194 are for New Leases involving spectrum associated with site-based authorizations when only a portion of the licensed locations, paths and/or frequencies will be leased.

188) Call Sign(s) or Lease/Sublease/ Private Commons	189) Radio Service Code	190) Location Number	191) Path Number (Microwave only)	192) Frequency Number	193) Lower Frequency (MHz)	194) Upper Frequency (MHz)
Identifier(s) WPYZ930	WZ - 700 MHz Lower Band (Blocks C, D)					
WPYZ931	WZ - 700 MHz Lower Band (Blocks C, D)					
WPYZ932	WZ - 700 MHz Lower Band (Blocks C, D)	100				
WPYZ939	WZ - 700 MHz Lower Band (Blocks C, D)					
WPYZ942	WZ - 700 MHz Lower Band (Blocks C, D)	CV				
WPYZ945	WZ - 700 MHz Lower Band (Blocks C, D)	1				
WPYZ946	WZ - 700 MHz Lower Band (Blocks C, D)	- 0	2.			
WPYZ950	WZ - 700 MHz Lower Band (Blocks C, D)		\sim			
WPYZ951	WZ - 700 MHz Lower Band (Blocks C, D)		6	V .		
WPYZ952	WZ - 700 MHz Lower Band (Blocks C, D)		6			
WPYZ953	WZ - 700 MHz Lower Band (Blocks C, D)		- 0	V)		
WPYZ954	WZ - 700 MHz Lower Band (Blocks C, D)			-	lan.	
WPYZ956	WZ - 700 MHz Lower Band (Blocks C, D)				20	
WPYZ957	WZ - 700 MHz Lower Band (Blocks C, D)			_		
WPYZ958	WZ - 700 MHz Lower Band (Blocks C, D)			1	U.	
WPYZ960	WZ - 700 MHz Lower Band (Blocks C, D)				1	le.
WPYZ962	WZ - 700 MHz Lower Band (Blocks C, D)					P_

^{*} Note: Items 190 – 194 are for New Leases involving spectrum associated with site-based authorizations when only a portion of the licensed locations, paths and/or frequencies will be leased.

188) Call Sign(s) or Lease/Sublease/ Private Commons	189) Radio Service Code	190) Location Number	191) Path Number (Microwave only)	192) Frequency Number	193) Lower Frequency (MHz)	194) Upper Frequency (MHz)
Identifier(s) WPYZ963	WZ - 700 MHz Lower Band (Blocks C, D)					
WPYZ964	WZ - 700 MHz Lower Band (Blocks C, D)					
WPYZ973	WZ - 700 MHz Lower Band (Blocks C, D)	100				
WPYZ974	WZ - 700 MHz Lower Band (Blocks C, D)					
WPYZ975	WZ - 700 MHz Lower Band (Blocks C, D)	CV.				
WPYZ976	WZ - 700 MHz Lower Band (Blocks C, D)	1				
WPYZ977	WZ - 700 MHz Lower Band (Blocks C, D)	- 0	0			
WPYZ979	WZ - 700 MHz Lower Band (Blocks C, D)		\sim			
WPYZ981	WZ - 700 MHz Lower Band (Blocks C, D)		-			
WPYZ982	WZ - 700 MHz Lower Band (Blocks C, D)		6			
WPYZ983	WZ - 700 MHz Lower Band (Blocks C, D)		- 0	V)		
WPYZ984	WZ - 700 MHz Lower Band (Blocks C, D)			-	100	
WPYZ985	WZ - 700 MHz Lower Band (Blocks C, D)				20	
WPYZ986	WZ - 700 MHz Lower Band (Blocks C, D)			_		
WPYZ988	WZ - 700 MHz Lower Band (Blocks C, D)			1	U.	
WPYZ989	WZ - 700 MHz Lower Band (Blocks C, D)				1	le.
WPYZ990	WZ - 700 MHz Lower Band (Blocks C, D)					P_

^{*} Note: Items 190 – 194 are for New Leases involving spectrum associated with site-based authorizations when only a portion of the licensed locations, paths and/or frequencies will be leased.

188) Call Sign(s) or Lease/Sublease/ Private Commons	189) Radio Service Code	190) Location Number	191) Path Number (Microwave only)	192) Frequency Number	193) Lower Frequency (MHz)	194) Upper Frequency (MHz)
Identifier(s) WPYZ994	WZ - 700 MHz Lower Band (Blocks C, D)					
WPYZ995	WZ - 700 MHz Lower Band (Blocks C, D)					
WPYZ996	WZ - 700 MHz Lower Band (Blocks C, D)	MA.				
WPYZ997	WZ - 700 MHz Lower Band (Blocks C, D)	~				
WPYZ998	WZ - 700 MHz Lower Band (Blocks C, D)	CV.				
WPZA201	WZ - 700 MHz Lower Band (Blocks C, D)					
WPZA210	WZ - 700 MHz Lower Band (Blocks C, D)	- 0	0			
WPZA227	WZ - 700 MHz Lower Band (Blocks C, D)		\wedge			
WPZA231	WZ - 700 MHz Lower Band (Blocks C, D)		6	V .		
WPZA265	WZ - 700 MHz Lower Band (Blocks C, D)		6			
WPZA266	WZ - 700 MHz Lower Band (Blocks C, D)		- 0	V		
WPZA267	WZ - 700 MHz Lower Band (Blocks C, D)			-	lan.	
WPZA268	WZ - 700 MHz Lower Band (Blocks C, D)				20	
WPZA273	WZ - 700 MHz Lower Band (Blocks C, D)			-		
WPZA275	WZ - 700 MHz Lower Band (Blocks C, D)				U.	
WPZA277	WZ - 700 MHz Lower Band (Blocks C, D)				1	lu.
WPZA278	WZ - 700 MHz Lower Band (Blocks C, D)					P_

^{*} Note: Items 190 – 194 are for New Leases involving spectrum associated with site-based authorizations when only a portion of the licensed locations, paths and/or frequencies will be leased.

188) Call Sign(s) or Lease/Sublease/ Private Commons	189) Radio Service Code	190) Location Number	191) Path Number (Microwave only)	192) Frequency Number	193) Lower Frequency (MHz)	194) Upper Frequency (MHz)
Identifier(s) WPZL272	WZ - 700 MHz Lower Band					
WPZL273	(Blocks C, D) WZ - 700 MHz Lower Band (Blocks C, D)					
WPZL274	WZ - 700 MHz Lower Band (Blocks C, D)	100				
WPZL282	WZ - 700 MHz Lower Band (Blocks C, D)					
WPZL284	WZ - 700 MHz Lower Band (Blocks C, D)	QV.				
WPZL285	WZ - 700 MHz Lower Band (Blocks C, D)					
WPZL286	WZ - 700 MHz Lower Band (Blocks C, D)	- 0	0			
WPZL287	WZ - 700 MHz Lower Band (Blocks C, D)		\wedge			
WPZL288	WZ - 700 MHz Lower Band (Blocks C, D)		6	V		
WPZL290	WZ - 700 MHz Lower Band (Blocks C, D)		6			
WPZW674	WZ - 700 MHz Lower Band (Blocks C, D)		- 0	V		
WQBQ590	WZ - 700 MHz Lower Band (Blocks C, D)			-	No.	
WQBQ591	WZ - 700 MHz Lower Band (Blocks C, D)				10	
WQBQ592	WZ - 700 MHz Lower Band (Blocks C, D)			-		
WQBQ593	WZ - 700 MHz Lower Band (Blocks C, D)				U.	
WQBQ595	WZ - 700 MHz Lower Band (Blocks C, D)				1	lu.
WQBQ596	WZ - 700 MHz Lower Band (Blocks C, D)					P_

^{*} Note: Items 190 – 194 are for New Leases involving spectrum associated with site-based authorizations when only a portion of the licensed locations, paths and/or frequencies will be leased.

188) Call Sign(s) or Lease/Sublease/ Private Commons	189) Radio Service Code	190) Location Number	191) Path Number (Microwave only)	192) Frequency Number	193) Lower Frequency (MHz)	194) Upper Frequency (MHz)
Identifier(s) WQBQ597	WZ - 700 MHz					
	(Blocks C, D)					
WQBQ598	WZ - 700 MHz Lower Band (Blocks C, D)					
WQBQ600	WZ - 700 MHz Lower Band (Blocks C, D)	200				
WQBQ601	WZ - 700 MHz Lower Band (Blocks C, D)					
WQBQ602	WZ - 700 MHz Lower Band (Blocks C, D)	CV				
WQBQ604	WZ - 700 MHz Lower Band (Blocks C, D)	1				
WQBQ605	WZ - 700 MHz Lower Band (Blocks C, D)		0			
WQBQ606	WZ - 700 MHz Lower Band (Blocks C, D)		\sim			
WQBQ609	WZ - 700 MHz Lower Band (Blocks C, D)		1			
WQBQ610	WZ - 700 MHz Lower Band (Blocks C, D)		6			
WQBQ611	WZ - 700 MHz Lower Band (Blocks C, D)		- 0	V		
WQBQ612	WZ - 700 MHz Lower Band (Blocks C, D)			-	100	
WQBQ614	WZ - 700 MHz Lower Band (Blocks C, D)				10	
WQBQ615	WZ - 700 MHz Lower Band (Blocks C, D)					
WQBQ616	WZ - 700 MHz Lower Band (Blocks C, D)				U_	
WQBQ617	WZ - 700 MHz Lower Band (Blocks C, D)				1	lu.
WQBQ618	WZ - 700 MHz Lower Band (Blocks C, D)					P_

^{*} Note: Items 190 – 194 are for New Leases involving spectrum associated with site-based authorizations when only a portion of the licensed locations, paths and/or frequencies will be leased.

188) Call Sign(s) or Lease/Sublease/ Private Commons	189) Radio Service Code	190) Location Number	191) Path Number (Microwave only)	192) Frequency Number	193) Lower Frequency (MHz)	194) Upper Frequency (MHz)
Identifier(s) WQBQ619	WZ - 700 MHz					
	Lower Band (Blocks C, D)					
WQBQ620	WZ - 700 MHz Lower Band (Blocks C, D)					
WQBQ622	WZ - 700 MHz Lower Band (Blocks C, D)	100				
WQBQ623	WZ - 700 MHz Lower Band (Blocks C, D)	À				
WQBQ624	WZ - 700 MHz Lower Band (Blocks C, D)	SV				
WQBQ625	WZ - 700 MHz Lower Band (Blocks C, D)	1				
WQBQ626	WZ - 700 MHz Lower Band (Blocks C, D)	- 0	0			
WQBQ629	WZ - 700 MHz Lower Band (Blocks C, D)		$^{\circ}$			
WQBQ637	WZ - 700 MHz Lower Band (Blocks C, D)		1			
WQDH434	WZ - 700 MHz Lower Band (Blocks C, D)		6			
WQDX566	WZ - 700 MHz Lower Band (Blocks C, D)		- 0	V		
WQGK594	WZ - 700 MHz Lower Band (Blocks C, D)			-	No.	
WQGV418	WZ - 700 MHz Lower Band (Blocks C, D)				10	
WQGV419	WZ - 700 MHz Lower Band (Blocks C, D)					
WQHM481	WZ - 700 MHz Lower Band (Blocks C, D)				U_	
WQHM482	WZ - 700 MHz Lower Band (Blocks C, D)				10	6
WQIZ365	WY - 700 MHz Lower Band (Blocks A, B &					P_

^{*} Note: Items 190 – 194 are for New Leases involving spectrum associated with site-based authorizations when only a portion of the licensed locations, paths and/or frequencies will be leased.

188) Call Sign(s) or Lease/Sublease/	189) Radio Service Code	190) Location Number	191) Path Number (Microwave only)	192) Frequency Number	193) Lower Frequency (MHz)	194) Upper Frequency (MHz)
Private Commons Identifier(s)	Δ					
WQIZ366	WY - 700 MHz Lower Band (Blocks A, B &					
WQIZ367	WY - 700 MHz Lower Band (Blocks A, B &					
WQIZ369	WY - 700 MHz Lower Band (Blocks A, B &	10				
WQIZ370	WY - 700 MHz Lower Band (Blocks A, B &					
WQIZ372	WY - 700 MHz Lower Band (Blocks A, B &	CAT				
WQIZ376	WY - 700 MHz Lower Band (Blocks A, B &	1				
WQIZ378	WY - 700 MHz Lower Band (Blocks A, B &		0			
WQIZ379	WY - 700 MHz Lower Band (Blocks A, B &		\sim			
WQIZ380	WY - 700 MHz Lower Band (Blocks A, B &		1			
WQIZ381	WY - 700 MHz Lower Band (Blocks A, B &		6			
WQIZ383	WY - 700 MHz Lower Band (Blocks A, B &		- 0	V		
WQIZ411	WY - 700 MHz Lower Band (Blocks A, B &			-	No.	
WQIZ412	WY - 700 MHz Lower Band (Blocks A, B &				10	
WQIZ413	WY - 700 MHz Lower Band (Blocks A, B &			-		
WQIZ414	WY - 700 MHz Lower Band (Blocks A, B &				U.	
WQIZ415	WY - 700 MHz Lower Band (Blocks A, B &				1	6
WQIZ416	WY - 700 MHz Lower Band (Blocks A, B &					P_

^{*} Note: Items 190 – 194 are for New Leases involving spectrum associated with site-based authorizations when only a portion of the licensed locations, paths and/or frequencies will be leased.

188) Call Sign(s) or Lease/Sublease/	189) Radio Service Code	190) Location Number	191) Path Number (Microwave only)	192) Frequency Number	193) Lower Frequency (MHz)	194) Upper Frequency (MHz)
Private Commons Identifier(s)	Δ					
WQIZ419	WY - 700 MHz Lower Band (Blocks A, B &					
WQIZ420	WY - 700 MHz Lower Band (Blocks A, B &					
WQIZ421	WY - 700 MHz Lower Band (Blocks A, B &	10				
WQIZ437	WY - 700 MHz Lower Band (Blocks A, B &					
WQIZ438	WY - 700 MHz Lower Band (Blocks A, B &	CYL				
WQIZ440	WY - 700 MHz Lower Band (Blocks A, B &	1				
WQIZ441	WY - 700 MHz Lower Band (Blocks A, B &		0			
WQIZ442	WY - 700 MHz Lower Band (Blocks A, B &		$^{\circ}$			
WQIZ443	WY - 700 MHz Lower Band (Blocks A, B &		1			
WQIZ444	WY - 700 MHz Lower Band (Blocks A, B &					
WQIZ446	WY - 700 MHz Lower Band (Blocks A, B &		- 0	V		
WQIZ477	WY - 700 MHz Lower Band (Blocks A, B &			-	10.7	
WQIZ478	WY - 700 MHz Lower Band (Blocks A, B &				10	
WQIZ479	WY - 700 MHz Lower Band (Blocks A, B &			-		
WQIZ480	WY - 700 MHz Lower Band (Blocks A, B &				U.	
WQIZ481	WY - 700 MHz Lower Band (Blocks A, B &				10	
WQIZ484	WY - 700 MHz Lower Band (Blocks A, B &					P_

^{*} Note: Items 190 – 194 are for New Leases involving spectrum associated with site-based authorizations when only a portion of the licensed locations, paths and/or frequencies will be leased.

188) Call Sign(s) or Lease/Sublease/ Private Commons	189) Radio Service Code	190) Location Number	191) Path Number (Microwave only)	192) Frequency Number	193) Lower Frequency (MHz)	194) Upper Frequency (MHz)
Identifier(s) WQIZ485	WY - 700 MHz Lower Band (Blocks A, B &					
WQIZ486	WY - 700 MHz Lower Band (Blocks A, B &					
WQIZ487	WY - 700 MHz Lower Band (Blocks A, B &	MA.				
WQIZ488	WY - 700 MHz Lower Band (Blocks A, B &					
WQIZ489	WY - 700 MHz Lower Band (Blocks A, B &	CV2				
WQIZ490	WY - 700 MHz Lower Band (Blocks A, B &	-				
WQIZ491	WY - 700 MHz Lower Band (Blocks A, B &	- 0	2.			
WQIZ492	WY - 700 MHz Lower Band (Blocks A, B &		\sim			
WQIZ494	WY - 700 MHz Lower Band (Blocks A, B &		6			
WQIZ495	WY - 700 MHz Lower Band (Blocks A, B &		6			
WQIZ496	WY - 700 MHz Lower Band (Blocks A, B &		- 0	V		
WQIZ497	WY - 700 MHz Lower Band (Blocks A, B &			1	10.	
WQIZ498	WY - 700 MHz Lower Band (Blocks A, B &				10	
WQIZ499	WY - 700 MHz Lower Band (Blocks A, B &					
WQIZ502	WY - 700 MHz Lower Band (Blocks A, B &				U_	
WQIZ508	WY - 700 MHz Lower Band (Blocks A, B &				1	
WQIZ510	WY - 700 MHz Lower Band (Blocks A, B &					P_

^{*} Note: Items 190 – 194 are for New Leases involving spectrum associated with site-based authorizations when only a portion of the licensed locations, paths and/or frequencies will be leased.

188) Call Sign(s) or Lease/Sublease/	189) Radio Service Code	190) Location Number	191) Path Number (Microwave only)	192) Frequency Number	193) Lower Frequency (MHz)	194) Upper Frequency (MHz)
Private Commons Identifier(s)	Δ		, , , , , , , , , , , , , , , , , , , ,			
WQIZ512	WY - 700 MHz Lower Band (Blocks A, B &					
WQIZ513	WY - 700 MHz Lower Band (Blocks A, B &					
WQIZ514	WY - 700 MHz Lower Band (Blocks A, B &	10				
WQIZ515	WY - 700 MHz Lower Band (Blocks A, B &					
WQIZ516	WY - 700 MHz Lower Band (Blocks A, B &	SV				
WQIZ517	WY - 700 MHz Lower Band (Blocks A, B &	-				
WQIZ518	WY - 700 MHz Lower Band (Blocks A, B &		0			
WQIZ519	WY - 700 MHz Lower Band (Blocks A, B &		\sim			
WQIZ520	WY - 700 MHz Lower Band (Blocks A, B &		1			
WQIZ521	WY - 700 MHz Lower Band (Blocks A, B &					
WQIZ523	WY - 700 MHz Lower Band (Blocks A, B &		- 0	V		
WQIZ524	WY - 700 MHz Lower Band (Blocks A, B &			-	10.7	
WQIZ532	WY - 700 MHz Lower Band (Blocks A, B &				10	
WQIZ548	WY - 700 MHz Lower Band (Blocks A, B &			-		
WQIZ550	WY - 700 MHz Lower Band (Blocks A, B &				U.	
WQIZ551	WY - 700 MHz Lower Band (Blocks A, B &				10	6
WQIZ552	WY - 700 MHz Lower Band (Blocks A, B &					P_

^{*} Note: Items 190 – 194 are for New Leases involving spectrum associated with site-based authorizations when only a portion of the licensed locations, paths and/or frequencies will be leased.

188) Call Sign(s) or Lease/Sublease/ Private Commons	189) Radio Service Code	190) Location Number	191) Path Number (Microwave only)	192) Frequency Number	193) Lower Frequency (MHz)	194) Upper Frequency (MHz)
Identifier(s) WQIZ553	WY - 700 MHz Lower Band (Blocks A, B &					
WQIZ555	WY - 700 MHz Lower Band (Blocks A, B &					
WQIZ574	WY - 700 MHz Lower Band (Blocks A, B &	MA.				
WQIZ577	WY - 700 MHz Lower Band (Blocks A, B &					
WQIZ584	WY - 700 MHz Lower Band (Blocks A, B &	CV				
WQIZ586	WY - 700 MHz Lower Band (Blocks A, B &	-				
WQIZ590	WY - 700 MHz Lower Band (Blocks A, B &		0			
WQIZ591	WY - 700 MHz Lower Band (Blocks A, B &		\wedge			
WQIZ592	WY - 700 MHz Lower Band (Blocks A, B &		6			
WQIZ593	WY - 700 MHz Lower Band (Blocks A, B &		6			
WQIZ594	WY - 700 MHz Lower Band (Blocks A, B &		- 0	V)		
WQIZ615	WY - 700 MHz Lower Band (Blocks A, B &			-	No.	
WQIZ636	WY - 700 MHz Lower Band (Blocks A, B &				10	
WQJQ678	WY - 700 MHz Lower Band (Blocks A, B &			-		
WQJQ725	WY - 700 MHz Lower Band (Blocks A, B &				U.	
WQJQ732	WY - 700 MHz Lower Band (Blocks A, B &				1	l.
WQJQ738	WY - 700 MHz Lower Band (Blocks A, B &					P_

^{*} Note: Items 190 – 194 are for New Leases involving spectrum associated with site-based authorizations when only a portion of the licensed locations, paths and/or frequencies will be leased.

188) Call Sign(s) or Lease/Sublease/	189) Radio Service Code	190) Location Number	191) Path Number (Microwave only)	192) Frequency Number	193) Lower Frequency (MHz)	194) Upper Frequency (MHz)
Private Commons Identifier(s)						
WQJQ742	WY - 700 MHz Lower Band (Blocks A, B &					
WQJQ744	WY - 700 MHz Lower Band (Blocks A, B &					
WQJQ759	WY - 700 MHz Lower Band (Blocks A, B &	10				
WQJQ767	WY - 700 MHz Lower Band (Blocks A, B &					
WQJQ768	WY - 700 MHz Lower Band (Blocks A, B &	SYL				
WQJQ769	WY - 700 MHz Lower Band (Blocks A, B &	-				
WQJQ770	WY - 700 MHz Lower Band (Blocks A, B &		0			
WQJQ779	WY - 700 MHz Lower Band (Blocks A, B &		\sim			
WQJQ793	WY - 700 MHz Lower Band (Blocks A, B &		1			
WQJU424	WY - 700 MHz Lower Band (Blocks A, B &		6			
WQJU429	WY - 700 MHz Lower Band (Blocks A, B &		- 0	V		
WQJU432	WY - 700 MHz Lower Band (Blocks A, B &			-	100	
WQJU433	WY - 700 MHz Lower Band (Blocks A, B &				10	
WQJU442	WY - 700 MHz Lower Band (Blocks A, B &					
WQJU443	WY - 700 MHz Lower Band (Blocks A, B &			- 1	U_	
WQJU444	WY - 700 MHz Lower Band (Blocks A, B &				1	Ų.
WQJU449	WY - 700 MHz Lower Band (Blocks A, B &					P

^{*} Note: Items 190 – 194 are for New Leases involving spectrum associated with site-based authorizations when only a portion of the licensed locations, paths and/or frequencies will be leased.

188) Call Sign(s) or Lease/Sublease/	189) Radio Service Code	190) Location Number	191) Path Number (Microwave only)	192) Frequency Number	193) Lower Frequency (MHz)	194) Upper Frequency (MHz)
Private Commons Identifier(s)	Δ					
WQJU451	WY - 700 MHz Lower Band (Blocks A, B &					
WQJU454	WY - 700 MHz Lower Band (Blocks A, B &					
WQJU455	WY - 700 MHz Lower Band (Blocks A, B &	100				
WQJU458	WY - 700 MHz Lower Band (Blocks A, B &					
WQJU461	WY - 700 MHz Lower Band (Blocks A, B &	CYL				
WQJU462	WY - 700 MHz Lower Band (Blocks A, B &	1				
WQJU464	WY - 700 MHz Lower Band (Blocks A, B &		0			
WQJU466	WY - 700 MHz Lower Band (Blocks A, B &		\sim			
WQJU467	WY - 700 MHz Lower Band (Blocks A, B &		1			
WQJU468	WY - 700 MHz Lower Band (Blocks A, B &					
WQJU471	WY - 700 MHz Lower Band (Blocks A, B &		- 0	V		
WQJU473	WY - 700 MHz Lower Band (Blocks A, B &			-	100	
WQJU474	WY - 700 MHz Lower Band (Blocks A, B &				10	
WQJU475	WY - 700 MHz Lower Band (Blocks A, B &					
WQJU476	WY - 700 MHz Lower Band (Blocks A, B &				U.	
WQJU479	WY - 700 MHz Lower Band (Blocks A, B &				1	6
WQJU482	WY - 700 MHz Lower Band (Blocks A, B &					P_

^{*} Note: Items 190 – 194 are for New Leases involving spectrum associated with site-based authorizations when only a portion of the licensed locations, paths and/or frequencies will be leased.

188) Call Sign(s) or Lease/Sublease/	189) Radio Service Code	190) Location Number	191) Path Number (Microwave only)	192) Frequency Number	193) Lower Frequency (MHz)	194) Upper Frequency (MHz)
Private Commons Identifier(s)						
WQJU483	WY - 700 MHz Lower Band (Blocks A, B &					
WQJU490	WY - 700 MHz Lower Band (Blocks A, B &					
WQJU491	WY - 700 MHz Lower Band (Blocks A, B &	200				
WQJU494	WY - 700 MHz Lower Band (Blocks A, B &	à				
WQJU495	WY - 700 MHz Lower Band (Blocks A, B &	SV.				
WQJU496	WY - 700 MHz Lower Band (Blocks A, B &					
WQJU498	WY - 700 MHz Lower Band (Blocks A, B &	- 0	0			
WQJU502	WY - 700 MHz Lower Band (Blocks A, B &		$^{\circ}$			
WQJU509	WY - 700 MHz Lower Band (Blocks A, B &		1			
WQJU510	WY - 700 MHz Lower Band (Blocks A, B &		6			
WQJU513	WY - 700 MHz Lower Band (Blocks A, B &		- 0	V		
WQJU514	WY - 700 MHz Lower Band (Blocks A, B &			-	20.7	
WQJU523	WY - 700 MHz Lower Band (Blocks A, B &				10	
WQJU524	WY - 700 MHz Lower Band (Blocks A, B &					
WQJU526	WY - 700 MHz Lower Band (Blocks A, B &				U.	
WQJU527	WY - 700 MHz Lower Band (Blocks A, B &				1	
WQJU528	WY - 700 MHz Lower Band (Blocks A, B &					P_

^{*} Note: Items 190 – 194 are for New Leases involving spectrum associated with site-based authorizations when only a portion of the licensed locations, paths and/or frequencies will be leased.

188) Call Sign(s) or Lease/Sublease/	189) Radio Service Code	190) Location Number	191) Path Number (Microwave only)	192) Frequency Number	193) Lower Frequency (MHz)	194) Upper Frequency (MHz)
Private Commons Identifier(s)						
WQJU529	WY - 700 MHz Lower Band (Blocks A, B &					
WQJU534	WY - 700 MHz Lower Band (Blocks A, B &					
WQJU540	WY - 700 MHz Lower Band (Blocks A, B &	10				
WQJU541	WY - 700 MHz Lower Band (Blocks A, B &					
WQJU542	WY - 700 MHz Lower Band (Blocks A, B &	CYL				
WQJU544	WY - 700 MHz Lower Band (Blocks A, B &	-				
WQJU547	WY - 700 MHz Lower Band (Blocks A, B &		0			
WQJU548	WY - 700 MHz Lower Band (Blocks A, B &		$^{\circ}$			
WQJU549	WY - 700 MHz Lower Band (Blocks A, B &		1			
WQJU550	WY - 700 MHz Lower Band (Blocks A, B &		6			
WQJU558	WY - 700 MHz Lower Band (Blocks A, B &		- 0	V		
WQJU559	WY - 700 MHz Lower Band (Blocks A, B &			-	20.7	
WQJU560	WY - 700 MHz Lower Band (Blocks A, B &				10	
WQJU561	WY - 700 MHz Lower Band (Blocks A, B &					
WQJU564	WY - 700 MHz Lower Band (Blocks A, B &				U.	
WQJU567	WY - 700 MHz Lower Band (Blocks A, B &				10	
WQJU569	WY - 700 MHz Lower Band (Blocks A, B &					0_

^{*} Note: Items 190 – 194 are for New Leases involving spectrum associated with site-based authorizations when only a portion of the licensed locations, paths and/or frequencies will be leased.

188) Call Sign(s) or Lease/Sublease/	189) Radio Service Code	190) Location Number	191) Path Number (Microwave only)	192) Frequency Number	193) Lower Frequency (MHz)	194) Upper Frequency (MHz)
Private Commons Identifier(s)	Δ					
WQJU574	WY - 700 MHz Lower Band (Blocks A, B &					
WQJU575	WY - 700 MHz Lower Band (Blocks A, B &					
WQJU582	WY - 700 MHz Lower Band (Blocks A, B &	100				
WQJU583	WY - 700 MHz Lower Band (Blocks A, B &					
WQJU584	WY - 700 MHz Lower Band (Blocks A, B &	CV				
WQJU585	WY - 700 MHz Lower Band (Blocks A, B &					
WQJU587	WY - 700 MHz Lower Band (Blocks A, B &	- 0	0			
WQJU597	WY - 700 MHz Lower Band (Blocks A, B &		$^{\circ}$			
WQJU598	WY - 700 MHz Lower Band (Blocks A, B &		1			
WQJU599	WY - 700 MHz Lower Band (Blocks A, B &		6			
MÖNNE00	WY - 700 MHz Lower Band (Blocks A, B &		- 0	V		
WQJU601	WY - 700 MHz Lower Band (Blocks A, B &			-	100	
Md7ne03	WY - 700 MHz Lower Band (Blocks A, B &				10	
WQJU607	WY - 700 MHz Lower Band (Blocks A, B &					
MďJN608	WY - 700 MHz Lower Band (Blocks A, B &				U_	
MďJNe09	WY - 700 MHz Lower Band (Blocks A, B &				1	6
WQJU610	WY - 700 MHz Lower Band (Blocks A, B &					P_

^{*} Note: Items 190 – 194 are for New Leases involving spectrum associated with site-based authorizations when only a portion of the licensed locations, paths and/or frequencies will be leased.

188) Call Sign(s) or Lease/Sublease/	189) Radio Service Code	190) Location Number	191) Path Number (Microwave only)	192) Frequency Number	193) Lower Frequency (MHz)	194) Upper Frequency (MHz)
Private Commons Identifier(s)	Δ					
WQJU611	WY - 700 MHz Lower Band (Blocks A, B &					
WQJU613	WY - 700 MHz Lower Band (Blocks A, B &					
WQJU615	WY - 700 MHz Lower Band (Blocks A, B &	10				
WQJU616	WY - 700 MHz Lower Band (Blocks A, B &	à				
WQJU622	WY - 700 MHz Lower Band (Blocks A, B &	SV				
WQJU623	WY - 700 MHz Lower Band (Blocks A, B &	-				
WQJU631	WY - 700 MHz Lower Band (Blocks A, B &		0			
WQJU632	WY - 700 MHz Lower Band (Blocks A, B &		$^{\circ}$			
Md7ne33	WY - 700 MHz Lower Band (Blocks A, B &		1			
WQJU634	WY - 700 MHz Lower Band (Blocks A, B &		6			
WQJU635	WY - 700 MHz Lower Band (Blocks A, B &		- 0	V		
WQJU636	WY - 700 MHz Lower Band (Blocks A, B &			-	100	
WQJU657	WY - 700 MHz Lower Band (Blocks A, B &				10	
WQJU658	WY - 700 MHz Lower Band (Blocks A, B &					
WQJU662	WY - 700 MHz Lower Band (Blocks A, B &			- 1	U_	
Mď1neee	WY - 700 MHz Lower Band (Blocks A, B &				1	
WQJU671	WY - 700 MHz Lower Band (Blocks A, B &					P_

^{*} Note: Items 190 – 194 are for New Leases involving spectrum associated with site-based authorizations when only a portion of the licensed locations, paths and/or frequencies will be leased.

188) Call Sign(s) or Lease/Sublease/	189) Radio Service Code	190) Location Number	191) Path Number (Microwave only)	192) Frequency Number	193) Lower Frequency (MHz)	194) Upper Frequency (MHz)
Private Commons Identifier(s)						
WQJU672	WY - 700 MHz Lower Band (Blocks A, B &					
WQJU673	WY - 700 MHz Lower Band (Blocks A, B &					
WQJU674	WY - 700 MHz Lower Band (Blocks A, B &	100				
WQJU680	WY - 700 MHz Lower Band (Blocks A, B &	à				
WQJU684	WY - 700 MHz Lower Band (Blocks A, B &	SYL				
Mď1nese	WY - 700 MHz Lower Band (Blocks A, B &	100				
MďJN688	WY - 700 MHz Lower Band (Blocks A, B &		0			
WQJU704	WY - 700 MHz Lower Band (Blocks A, B &		\sim			
WQJU707	WY - 700 MHz Lower Band (Blocks A, B &		1			
WQJU708	WY - 700 MHz Lower Band (Blocks A, B &		6			
WQJZ319	WY - 700 MHz Lower Band (Blocks A, B &		- 0	V		
WQKH486	WY - 700 MHz Lower Band (Blocks A, B &			- 4	100	
WQPY814	WZ - 700 MHz Lower Band (Blocks C, D)				10	
WQQI317	WY - 700 MHz Lower Band (Blocks A, B &					
WQRN260	WZ - 700 MHz Lower Band (Blocks C, D)				U.	
WQTM551	WY - 700 MHz Lower Band (Blocks A, B &				1	6
WQWN346	WZ - 700 MHz Lower Band (Blocks C, D)					P_

^{*} Note: Items 190 – 194 are for New Leases involving spectrum associated with site-based authorizations when only a portion of the licensed locations, paths and/or frequencies will be leased.

188) Call Sign(s) or Lease/Sublease/ Private Commons Identifier(s)	189) Radio Service Code	190) Location Number	191) Path Number (Microwave only)	192) Frequency Number	193) Lower Frequency (MHz)	194) Upper Frequency (MHz)
WRBS571	WZ - 700 MHz Lower Band (Blocks C, D)					
WREK331	WZ - 700 MHz Lower Band (Blocks C, D)					
WREK332	WZ - 700 MHz Lower Band (Blocks C, D)					

^{*} Note: Items 190 – 194 are for New Leases involving spectrum associated with site-based authorizations when only a portion of the licensed locations, paths and/or frequencies will be leased.

FCC Form 608 Schedule A

Federal Communications Commission

Approved by OMB 3060 - 1058 See 608 Main Form Instructions for public burden estimate

Schedule for Licensees that Received Bidding Credits or Involving Licenses Won in Closed Bidding

Designated Entity Information Bidding Credits	
Has the full amount of the bidding credits awarded with regard to each of the subject license(s) been paid as part of unjust enrichment payment(s) in previous transaction(s)?	() <u>Y</u> es <u>N</u> o
If the response to Item 1 is 'Y', Items 2 and 3 are not required to be completed.	
Bidding Credits - (Spectrum Manager Leases Only)	
2a) Does the Applicant have a general partnership interest or have a direct or indirect ownership interests of ten percent or greater in the Licensee?	() <u>Y</u> es <u>N</u> o
2b) Is the Applicant a "controlling interest holder" or "affiliate" of the current Licensee?	()Yes No
For purposes of determining whether the Licensee has retained the requisite degree of ownership and control over the leased spectrum in order to remain eligible for the license or for bidding credits, the <i>de jure</i> control standard in 47 CFR §1.2110 and the <i>de facto</i> control standard in 47 CFR § 1.9010 will be applied (pursuant to the conditions set forth in 47 CFR §1.9020).	
2c) Does the Applicant share office space, equipment, or other facilities with any party controlling the entity from which spectrum is being leased/subleased?	()Yes No
2d) Is the Applicant a disclosable interest holder that holds a ten percent or greater interest of any kind in the Licensee and is the Lease/Sublease for more than 25% of the spectrum capacity of the subject license(s)?	()Yes No
2e) Does the Licensee certify that the Lease/Sublease does not affect its continuing eligibility to retain bidding credit(s)?	()Yes No
Bidding Credits – (Long-Term <i>De Facto</i> Transfer Leases Only) Eligibility	
3a) With respect to each of the subject licenses, the Applicant:	
() qualifies for the same designated entity benefit as the current Licensee	
() qualifies for a different designated entity benefit than the current Licensee	
() does not qualify for any designated entity status	
3b) If the Applicant states in Item 3a that it qualifies for the same designated entity benefit as the current Licensee or c	qualifies for a different
designated entity status than the current Licensee, the Applicant qualifies for a (select one):	
() small business bidding credit (%)	
() rural service provider bidding credit	
3c) Is the Applicant a disclosable interest holder that holds a ten percent or greater interest of any kind in the Licensee and is the Lease/Sublease for more than 25% of the spectrum capacity of the subject license(s)?	() Yes No

Closed Bidding Licenses	
4) Have construction notifications been submitted as required by the Commission's Rules for each of the subject licenses?	() Yes No
If the response to Item 4 is 'Y', Items 5 and 6 are not required to be completed.	
Closed Bidding Licenses – (Spectrum Manager Leases Only)	
5a) Does the Applicant have a general partnership interest or have a direct or indirect ownership interest of ten percent or greater in the Licensee?	()Yes No
5b) Is the Applicant a "controlling interest holder" or "affiliate" of the current Licensee?	() <u>Y</u> es <u>N</u> o
5c) Does the Applicant share office space, equipment or other facilities with any party controlling the entity from which spectrum is being leased?	() Y es N o
5d) Does the Licensee certify that the Lease/Sublease does not affect its continuing eligibility to retain closed bidding licenses?	() Y es N o
Closed Bidding Licenses – (Long-Term <i>De Facto</i> Transfer Leases Only) Eligibility	
With respect to each of the subject licenses, the Applicant:	1
() b) does not qualify for closed bidding	

7) Revenue and Asset Informati Purpose (Check Modify if filing a provided on the original filing)		t ation and changing the Revenue and Asset Informat	ion from what was
Modify			
)		
Gross Revenue Disclosure	Most Recent Repor	rtable Year	
8a) Were the Applicant and any pred If 'N', explain why in an attach		existence for a full year of the relevant period?	() <u>Y</u> es <u>N</u> o
If 'Y', provide the following infor	mation.		
8b) Gross Revenues	\$	(Format: 99,999.99)	
8c) Year-end Date:		(Date Format: MM/DD/YYYY)	
One Year Prior to Most Recent	Reportable Year	N.	
9a) Were the Applicant and any pred If 'N', explain why in an attach		existence for a full year of the relevant period?	() <u>Y</u> es <u>N</u> o
If 'Y', provide the following inform	mation.		
9b) Gross Revenues	\$	(Format: 99,999.99)	
9c) Year-end Date:		(Date Format: MM/DD/YYYY)	
Two Years Prior to Most Recen	t Reportable Year		
	edecessors-in-interest in	existence for a full year of the relevant period?	() <u>Y</u> es <u>N</u> o
If 'Y', provide the following infor	mation.		
10b) Gross Revenues	\$	(Format: 99,999.99)	
10c) Year-end Date:		(Date Format: MM/DD/YYYY)	
Three Years Prior to Most Rece	ent Reportable Year		
	edecessors-in-interest in	existence for a full year of the relevant period? If	() <u>Y</u> es <u>N</u> o
If 'Y', provide the following information	n.		
11b) Gross Revenues	\$	(Format: 99,999.99)	
11c) Year-end Date:		(Date Format: MM/DD/YYYY)	
Four Years Prior to Most Recer	nt Reportable Year		
	edecessors-in-interest in	existence for a full year of the relevant period? If	() <u>Y</u> es <u>N</u> o
If 'Y', provide the following information	n.		
12b) Gross Revenues	\$	(Format: 99,999.99)	
12c) Year-end Date:		(Date Format: MM/DD/YYYY)	

Average Gross Revenue	
13) Average Gross Revenue of Reported Years: \$	(Format: 99,999.99)
Asset Disclosure	
14) Total Assets as of Application Filing Date: \$	
Financial Statements	
15) Audited or Unaudited (Check One)	
The Applicant used audited financial statements.	
The Applicant used unaudited financial statements prepared in accordance with certified by the Applicant's chief financial officer or the equivalent.	h Generally Accepted Accounting Principles (GAAP) and

Closed Bidding/Designated Entity Eligibility

Total Gross Revenues for M	lost Recent Reportable	Year
36a) Gross Revenues	\$	(Format: 99,999.99)
36b) Year-end Date:		(Date Format: MM/DD/YYYY)
Total Gross Revenues for O	ne Year Prior to Most R	ecent Reportable Year
37a) Gross Revenues:	\$	(Format: 99,999.99)
37b) Year-end Date:		(Date Format: MM/DD/YYYY)
Total Gross Revenues for T	wo Years Prior to Most	Recent Reportable Year
38a) Gross Revenues:	\$	(Format: 99,999.99)
38b) Year-end Date:		(Date Format: MM/DD/YYYY)
Total Gross Revenues fo	or Three Years Prior t	o the Most Recent Reportable Year
39a) Gross Revenues:	\$	(Format:
39b) Year-end Date:	111/0010101	(Date Format:
otal Gross Revenues for F	Four Years Prior to the	Most Recent Reportable Year
40a) Gross Revenues:	\$	(Format: 99,999.99)
40b) Year-end Date:		(Date Format: MM/DD/YYYY)
Total Aggregate Average Gr Revenue Data)	ross Revenues for Desiç	gnated Entity (License(s) Requiring Disclosure of Three Years of Gross
41) Aggregate Average Gross R	Revenue: \$	(Format: 99,999.99)
Total Aggregate Average Gr Revenue Data)	ross Revenues for Desig	nated Entity (License(s) Requiring Disclosure of Five Years of Gross
41) Aggregate Average Gross I	Revenue: \$	(Format: 99,999.99)
Total Aggregate Average Gr	ross Revenues for Close	ed Bidding
42) Aggregate Average Gross R	łevenue: \$	(Format: 99, 99 9.99)
Total Assets Disclosure for	Closed Bidding	
43) Total Assets: \$		Format: 99,999.99)

Rural Service Provider Bidding Credit 36) Is the Applicant seeking a Rural Service Provider (RSP) bidding credit?	(N) <u>Y</u> es <u>N</u> o
If the Applicant (the Lessee/Sublessee/Transferee) is seeking a rural service provider (RSP) bidding credit, provider (RSP)	de in an exhibit the following information
a) for the Applicant, submit the combined number of commercial communications service subscribers to wireless, that the Applicant serves and provide a list of the name(s) and the Federal Information Processing Standard (FIP the Applicant has at least one commercial wireless, wireline, broadband, or cable subscriber; b) for each of the Applicant's Affiliates, Controlling Interests, and the Affiliates of its Controlling Interests, submit the Registration Number (FRN), its relationship to the Applicant, and its combined number of commercial communications wireline, broadband, and cable services. For each of the Applicant's Affiliates, Controlling Interests, and the Affiliates provide a list of the name(s) and the FIPS number(s) for each county in which it has at least one commercial wire subscriber; c) if neither the Applicant, nor any of its Affiliates, its Controlling Interests, or the Affiliates of its Controlling Interests broadband, or cable subscriber in a market for which the Applicant is applying for a license, list the market(s) in we Controlling Interests, and the Affiliates of its Controlling Interests have no such subscribers; d) a detailed explanation demonstrating that: (i) the Applicant is in the business of providing commercial communiserves predominantly rural areas; and (iii) the primary focus of the Applicant's business activity is the provision of counties with a population density of 100 or fewer persons per square mile); and e) If the Applicant is an existing rural partnership that was providing service as of July 16, 2015, provide a detailed member of the partnership is independently eligible for the RSP bidding credit by providing, with respect to each minformation as is required in a-d above.	is) number(s) for each county in which the individual or entity's name, its FCC ations service subscribers to wireless, ates of its Controlling Interests, also eless, wireline, broadband, or cable at have at least one wireless, wireline, which the Applicant, its Affiliates, its dications services; (ii) the Applicant is services to rural areas (defined as dexplanation demonstrating that each

FCC 608 Schedule B

Federal Communications Commission

Approved by OMB 3060 - 1058 See 608 Main Form Instructions for public burden estimate

Schedule for New Lease or New Sublease

Term of Lease [For New Leases Only]	
1) Indicate whether the Lease is:	
(x) Long-Term or () Short-Term*	
* The cumulative lease period for a Short-Term Lease cannot exceed 365 days from the original commencement da	ite.
2) If this filing is for a Long-Term <i>De Facto</i> Transfer Lease, have the Licensee and Lessee entered into any Short-Term <i>De Facto</i> Transfer Lease(s) with regard to any spectrum covered by the license(s) that are part of this filing or within the same geographic area(s) of the license(s) that are part of this filing?	() <u>Y</u> es <u>N</u> o
Leased Spectrum (For Geographically-Licensed Services) [For New Leases Only]	
3a) Does this filing involve geographic-area licenses where only a portion of the licensed spectrum and/or the licensed geographic area will be leased?	(N) Yes No
3b) If the answer to 3a is 'Yes', does this filing involve one or more individual point-to-point microwave links that will be leased?	() <u>Y</u> es <u>N</u> o
If the response to 3b is 'Yes', complete Schedule H. If the response to 3b is 'No', complete Schedule F and, if applicable, Schedule G.	
Leased Spectrum (For Site-Based Services) [For New Leases Only]	
3c) Does this filing involve site-based licenses where only a portion of the licensed locations, paths and/or frequencies will be leased?	(N) <u>Y</u> es <u>N</u> o
If the response to 3c is 'No', complete Items 184 (Call Sign) and 185 (Radio Service Code) on the Main Form. If the response to 3c is 'Yes', in addition to Items 184 (Call Sign) and 185 (Radio Service Code), complete Items 186-190 (Location Number, Path Number, Frequency Number, Lower Frequency and Upper Frequency), as appropriate, on the Main Form.	
Type and Term of Sublease [For New Subleases Only]	
4a) If the existing Lease is a Long-Term <i>De Facto</i> Transfer Lease, are the Lessee and Sublessee entering into a Spectru or a Long-Term <i>De Facto</i> Transfer Sublease?	ım Manager Sublease
() Spectrum Manager Sublease or () Long-Term <i>De Facto</i> Transfer Sublease	
4b) If the answer to 4a is 'Spectrum Manager Sublease', indicate whether the Sublease is:	
() Long-Term or () Short-Term	
5) If the existing Lease is a Long-Term Spectrum Manager Lease, indicate whether the Spectrum Manager Sublease is:	
() Long-Term or () Short-Term	

FCC 608 Schedule E

Federal Communications Commission

Approved by OMB 3060 - 1058 See 608 Main Form Instructions for public burden estimate

Schedule for Supplemental Information Pertaining to a New Lease, New Sublease, Revision to Extend the Term of an Existing Lease or Sublease, or Revision to Cancel an Existing Lease or Sublease

License Authorizations/Lease Identifiers/Sublease Identifiers (Complete as many Schedule E's as necessary)

		(<i>)</i> /
1) Call Sign(s) or Lease/Sublease Identifier(s)	2) Radio Service Code	3) Commencement Date (MM/DD/YYYY) OR Check box for FCC Grant Date	4) Expiration Date (MM/DD/YYYY)	5) Revised Expiration Date (MM/DD/YYYY)	6) Cancellation Date (MM/DD/YYYY) OR Check box if Lease/Sublease Never Commenced
KNKA210	CL	06/01/2023	10/01/2023		
KNKA218	CL	06/01/2023	10/01/2023		
KNKA223	CL	06/01/2023	10/01/2023		
KNKA239	CL	06/01/2023	10/01/2024		
KNKA241	CL	06/01/2023	10/01/2024		
KNKA243	CL	06/01/2023	10/01/2023		
KNKA245	CL	06/01/2023	10/01/2024		
KNKA261	CL	06/01/2023	10/01/2026		
KNKA262	CL	06/01/2023	10/01/2024		
KNKA263	CL	06/01/2023	10/01/2026		П
KNKA264	CL	06/01/2023	10/01/2024		
KNKA268	CL	06/01/2023	10/01/2024		

1) Call Sign(s) or Lease/Sublease Identifier(s)	2) Radio Service Code	3) Commencement Date (MM/DD/YYYY) OR Check box for FCC Grant Date	4) Expiration Date (MM/DD/YYYY)	5) Revised Expiration Date (MM/DD/YYYY)	6) Cancellation Date (MM/DD/YYYY) OR Check box if Lease/Sublease Never Commenced
KNKA277	CL	06/01/2023	10/01/2024		
KNKA287	CL	06/01/2023	10/01/2024		
KNKA292	CL	06/01/2023	10/01/2026		
KNKA294	CL	06/01/2023	10/01/2025		
KNKA298	CL	06/01/2023	05/15/2025		
	,				
KNKA310	CL	06/01/2023	10/01/2025		
NVIVAOTO		00/01/2023	10/01/2023		
KNKA311	CL	06/01/2023	10/01/2026		
KNKASTI	CL	06/01/2023	10/01/2026		
10.11(4.2.4.4		J. 10.1 (0.00)			
KNKA314	CL	06/01/2023	10/01/2025		
KNKA317	CL	06/01/2023	10/01/2025		
KNKA319	CL	06/01/2023	10/01/2026		
KNKA338	CL	06/01/2023	10/01/2025		
KNKA339	CL	06/01/2023	10/01/2024		
KNKA342	CL	06/01/2023	10/01/2026		
KNKA347	CL	06/01/2023	10/01/2026		
KNKA353	CL	06/01/2023	10/01/2025		

1) Call Sign(s) or Lease/Sublease Identifier(s)	2) Radio Service Code	3) Commencement Date (MM/DD/YYYY) OR Check box for FCC Grant Date	4) Expiration Date (MM/DD/YYYY)	5) Revised Expiration Date (MM/DD/YYYY)	6) Cancellation Date (MM/DD/YYYY) OR Check box if Lease/Sublease Never Commenced
KNKA355	CL	06/01/2023	10/01/2026		
KNKA392	CL	06/01/2023	10/01/2026		
KNKA394	CL	06/01/2023	10/01/2026		
KNKA406	CL	06/01/2023	10/01/2026		
KNKA418	CL	06/01/2023	10/01/2026		
KNKA426	CL	06/01/2023	10/01/2026		
KNKA434	CL	06/01/2023	10/01/2026		
KNKA445	CL	06/01/2023	10/01/2026		
KNKA457	CL	06/01/2023	10/01/2026		
KNKA461	CL	06/01/2023	10/01/2026		
KNKA468	CL	06/01/2023	10/01/2026		
KNKA470	CL	06/01/2023	10/01/2027		
KNKA476	CL	06/01/2023	10/01/2026		
KNKA479	CL	06/01/2023	10/01/2027		
KNKA481	CL	06/01/2023	01/22/2028		
			3 11212020		

1) Call Sign(s) or Lease/Sublease Identifier(s)	2) Radio Service Code	3) Commencement Date (MM/DD/YYYY) OR Check box for FCC Grant Date	4) Expiration Date (MM/DD/YYYY)	5) Revised Expiration Date (MM/DD/YYYY)	6) Cancellation Date (MM/DD/YYYY) OR Check box if Lease/Sublease Never Commenced
KNKA486	CL	06/01/2023	10/01/2027		
KNKA488	CL	06/01/2023	10/01/2026		
KNKA494	CL	06/01/2023	10/01/2027		
KNKA513	CL	06/01/2023	10/01/2027		
KNKA515	CL	06/01/2023	10/01/2026		
KNKA517	CL	06/01/2023	10/01/2027		
		05/01/2020	10/01/2021		
KNKA528	CL	06/01/2023	10/01/2027		
NNNAJ20		00/01/2023	10/01/2021		
LANGA 504		00/04/0000	10/04/0007		
KNKA531	CL	06/01/2023	10/01/2027		
KNKA534	CL	06/01/2023	10/01/2026		
KNKA543	CL	06/01/2023	11/29/2026		
KNKA555	CL	06/01/2023	11/29/2026		
KNKA573	CL	06/01/2023	05/09/2028		
KNKA575	CL	06/01/2023	10/01/2027		
KNKA576	CL	06/01/2023	10/01/2026		
KNKA583	CL	06/01/2023	01/22/2028		

1) Call Sign(s) or Lease/Sublease Identifier(s)	2) Radio Service Code	3) Commencement Date (MM/DD/YYYY) OR Check box for FCC Grant Date	4) Expiration Date (MM/DD/YYYY)	5) Revised Expiration Date (MM/DD/YYYY)	6) Cancellation Date (MM/DD/YYYY) OR Check box if Lease/Sublease Never Commenced
KNKA609	CL	06/01/2023	10/01/2027		
KNKA610	CL	06/01/2023	05/09/2028		
KNKA617	CL	06/01/2023	10/01/2027		
KNKA621	CL	06/01/2023	05/09/2028		
1440 (02)	02	56,61,2525	00/00/2020		
I/NII/A 004	OI.	00/04/0000	40/04/0000		
KNKA631	CL	06/01/2023	10/01/2026		
KNKA647	CL	06/01/2023	10/01/2027		
KNKA653	CL	06/01/2023	10/01/2027		
KNKA655	CL	06/01/2023	01/22/2028		
KNKA660	CL	06/01/2023	05/09/2028		
KNKA672	CL	06/01/2023	10/01/2027		
KNKA687	CL	06/01/2023	10/01/2027		
			10/01/2021		
IZNIIZ A CO 4	CI	00/04/0000	05/00/0000		
KNKA694	CL	06/01/2023	05/09/2028		
KNKA696	CL	06/01/2023	10/01/2027		
KNKA701	CL	06/01/2023	05/09/2028		
KNKA712	CL	06/01/2023	05/09/2028		

1) Call Sign(s) or Lease/Sublease Identifier(s)	2) Radio Service Code	3) Commencement Date (MM/DD/YYYY) OR Check box for FCC Grant Date	4) Expiration Date (MM/DD/YYYY)	5) Revised Expiration Date (MM/DD/YYYY)	6) Cancellation Date (MM/DD/YYYY) OR Check box if Lease/Sublease Never Commenced
KNKA738	CL	06/01/2023	05/09/2028		
KNKA739	CL	06/01/2023	10/01/2027		
KNKA743	CL	06/01/2023	05/09/2028		
KNKA748	CL	06/01/2023	05/09/2028		
KNKA749	CL	06/01/2023	10/01/2027		
KNKA754	CL	06/01/2023	10/01/2027		
KNKA759	CL	06/01/2023	05/09/2028		
KNKA766	CL	06/01/2023	05/09/2028		
KNKA775	CL	06/01/2023	05/09/2028		
KNKA776	CL	06/01/2023	05/09/2028		
KNKA779	CL	06/01/2023	05/09/2028		
KNKA780	CL	06/01/2023	05/09/2028		
KNKA788	CL	06/01/2023	05/09/2028		
			3_3		
KNKA791	CL	06/01/2023	05/09/2028		
			3_3		
KNKA807	CL	06/01/2023	05/09/2028		
		55,0172020	33,00,2020		

1) Call Sign(s) or Lease/Sublease Identifier(s)	2) Radio Service Code	3) Commencement Date (MM/DD/YYYY) OR Check box for FCC Grant Date	4) Expiration Date (MM/DD/YYYY)	5) Revised Expiration Date (MM/DD/YYYY)	6) Cancellation Date (MM/DD/YYYY) OR Check box if Lease/Sublease Never Commenced
KNKA810	CL	06/01/2023	05/09/2028		
KNKA816	CL	06/01/2023	05/09/2028		
KNKA818	CL	06/01/2023	05/09/2028		
KNKA820	CL	06/01/2023	05/09/2028		
KNKN231	CL	06/01/2023	05/09/2028		
KNKN320	CL	06/01/2023	05/09/2028		
KINKINSZU	CL	00/01/2023	03/09/2028		
I/All/Alozo		00/04/0000	05/00/0000		
KNKN376	CL	06/01/2023	05/09/2028		
KNKN391	CL	06/01/2023	05/09/2028		
			4		
KNKN436	CL	06/01/2023	05/09/2028		
KNKN475	CL	06/01/2023	05/09/2028		
KNKN496	CL	06/01/2023	05/09/2028		
KNKN497	CL	06/01/2023	05/09/2028		
KNKN508	CL	06/01/2023	05/09/2028		
KNKN511	CL	06/01/2023	05/09/2028		
KNKN512	CL	06/01/2023	05/09/2028		

1) Call Sign(s) or Lease/Sublease Identifier(s)	2) Radio Service Code	3) Commencement Date (MM/DD/YYYY) OR Check box for FCC Grant Date	4) Expiration Date (MM/DD/YYYY)	5) Revised Expiration Date (MM/DD/YYYY)	6) Cancellation Date (MM/DD/YYYY) OR Check box if Lease/Sublease Never Commence	
KNKN544	CL	06/01/2023	05/09/2028			\neg
KNKN545	CL	06/01/2023	05/09/2028			
KNKN548	CL	06/01/2023	05/09/2028			\neg
						$\neg \mid$
KNKN550	CL	06/01/2023	05/09/2028			_
						\neg
KNKN553	CL	06/01/2023	05/09/2028			_
						\neg
KNKN555	CL	06/01/2023	05/09/2028			4
						\neg
KNKN556	CL	06/01/2023	05/09/2028			_
						\neg
KNKN562	CL	06/01/2023	05/09/2028			_
						\neg
KNKN566	CL	06/01/2023	05/09/2028			4
						\neg
KNKN569	CL	06/01/2023	05/09/2028			긕
						\neg
KNKN570	CL	06/01/2023	05/09/2028		L	ᅴ
						\neg
KNKN571	CL	06/01/2023	05/09/2028		L	亅
					_	\neg
KNKN573	CL	06/01/2023	05/09/2028		L	亅
			3.33,232		_	٦
KNKN589	CL	06/01/2023	05/09/2028			4
			3,33,232			_
KNKN598	CL	06/01/2023	05/09/2028			4
MAIMAGO			03/03/2020			_

1) Call Sign(s) or Lease/Sublease Identifier(s)	2) Radio Service Code	3) Commencement Date (MM/DD/YYYY) OR Check box for FCC Grant Date	4) Expiration Date (MM/DD/YYYY)	5) Revised Expiration Date (MM/DD/YYYY)	6) Cancellation Date (MM/DD/YYYY) OR Check box if Lease/Sublease Never Commenced
KNKN600	CL	06/01/2023	05/09/2028		
KNKN620	CL	06/01/2023	05/09/2028		
KNKN625	CL	06/01/2023	05/09/2028		
KNKN628	CL	06/01/2023	05/09/2028		
KNKN629	CL	06/01/2023	05/09/2028		
KNKN633	CL	06/01/2023	05/09/2028		
KINKINOSS	CL	00/01/2023	03/09/2028		
I/AU/AU004	QI.	00/04/0000	05/00/0000		
KNKN634	CL	06/01/2023	05/09/2028		
KNKN652	CL	06/01/2023	05/09/2028		
KNKN653	CL	06/01/2023	05/09/2028		
KNKN666	CL	06/01/2023	05/09/2028		
KNKN669	CL	06/01/2023	05/09/2028		
KNKN674	CL	06/01/2023	05/09/2028		
KNKN678	CL	06/01/2023	05/09/2028		
KNKN679	CL	06/01/2023	05/09/2028		
KNKN685	CL	06/01/2023	05/09/2028		

1) Call Sign(s) or Lease/Sublease Identifier(s)	2) Radio Service Code	3) Commencement Date (MM/DD/YYYY) OR Check box for FCC Grant Date	4) Expiration Date (MM/DD/YYYY)	5) Revised Expiration Date (MM/DD/YYYY)	6) Cancellation Date (MM/DD/YYYY) OR Check box if Lease/Sublease Never Commenced
KNKN697	CL	06/01/2023	05/09/2028		
(
KNKN717	CL	06/01/2023	05/09/2028		
KNKN720	CL	06/01/2023	05/09/2028		
KNKN723	CL	06/01/2023	05/09/2028		
KNKN725	CL	06/01/2023	05/09/2028		
KNKN732	CL	06/01/2023	05/09/2028		
			1		
KNKN738	CL	06/01/2023	05/09/2028		
		_			
KNKN740	CL	06/01/2023	05/09/2028		
KNKN748	CL	06/01/2023	05/09/2028		
KIVIKIVI 40	OL .	00/01/2023	03/09/2020		
KNKN758	CL	06/01/2023	05/09/2028		
KNKN759	CL	06/01/2023	05/09/2028		
KNKN761	CL	06/01/2023	05/09/2028		
KNKN773	CL	06/01/2023	05/09/2028		
KNKN779	CL	06/01/2023	05/09/2028		
IANGA ITC		00/04/0525	05/00/05/5		
KNKN781	CL	06/01/2023	05/09/2028		

1) Call Sign(s) or Lease/Sublease Identifier(s)	2) Radio Service Code	3) Commencement Date (MM/DD/YYYY) OR Check box for FCC Grant Date	4) Expiration Date (MM/DD/YYYY)	5) Revised Expiration Date (MM/DD/YYYY)	6) Cancellation Date (MM/DD/YYYY) OR Check box if Lease/Sublease Never Commenced
KNKN791	CL	06/01/2023	05/09/2028		
KNKN793	CL	06/01/2023	05/09/2028		
KNKN803	CL	06/01/2023	05/09/2028		
KNKN805	CL	06/01/2023	05/09/2028		
KNKN822	CL	06/01/2023	05/09/2028		
KNKN823	CL	06/01/2023	05/09/2028		
KNKN827	CL	06/01/2023	05/09/2028		
KNKN829	CL	06/01/2023	05/09/2028		
KNKN830	CL	06/01/2023	05/09/2028		
KNKN836	CL	06/01/2023	05/09/2028		
KNKN838	CL	06/01/2023	05/09/2028		
KNKN841	CL	06/01/2023	05/09/2028		
KNKN849	CL	06/01/2023	05/09/2028		
			3_3		
KNKN851	CL	06/01/2023	05/09/2028		
			3_3		7
KNKN854	CL	06/01/2023	05/09/2028		
		55,0172020	33,00,2020		

1) Call Sign(s) or Lease/Sublease Identifier(s)	2) Radio Service Code	3) Commencement Date (MM/DD/YYYY) OR Check box for FCC Grant Date	4) Expiration Date (MM/DD/YYYY)	5) Revised Expiration Date (MM/DD/YYYY)	6) Cancellation Date (MM/DD/YYYY) OR Check box if Lease/Sublease Never Commenced
KNKN856	CL	06/01/2023	05/09/2028		
KNKN863	CL	06/01/2023	05/09/2028		
KNKN864	CL	06/01/2023	05/09/2028		
KNKN865	CL	06/01/2023	05/09/2028		
KNKN872	CL	06/01/2023	05/09/2028		
KNKN873	CL	06/01/2023	05/09/2028		
KINKINO7 3	CL	00/01/2023	03/09/2028		
1/AU/AU/A		00/04/0000	05/00/0000		
KNKN874	CL	06/01/2023	05/09/2028		
KNKN878	CL	06/01/2023	05/09/2028		
KNKN883	CL	06/01/2023	05/09/2028		
KNKN903	CL	06/01/2023	05/09/2028		
KNKN904	CL	06/01/2023	05/09/2028		
KNKN913	CL	06/01/2023	05/09/2028		
KNKN917	CL	06/01/2023	05/09/2028		
KNKN920	CL	06/01/2023	05/09/2028		
KNKN937	CL	06/01/2023	05/09/2028		

1) Call Sign(s) or Lease/Sublease Identifier(s)	2) Radio Service Code	3) Commencement Date (MM/DD/YYYY) OR Check box for FCC Grant Date	4) Expiration Date (MM/DD/YYYY)	5) Revised Expiration Date (MM/DD/YYYY)	6) Cancellation Date (MM/DD/YYYY) OR Check box if Lease/Sublease Never Commenced	
KNKN938	CL	06/01/2023	05/09/2028			\neg
KNKN946	CL	06/01/2023	05/09/2028			_
						٦
KNKN947	CL	06/01/2023	05/09/2028			-
						٦
KNKN950	CL	06/01/2023	05/09/2028			_
						٦
KNKN956	CL	06/01/2023	05/09/2028			_
						_
KNKN958	CL	06/01/2023	05/09/2028			4
KINKIN930	CL	00/01/2023	03/09/2028		_	
I/AU/AIOFO	OI.	00/04/0000	05/00/0000			4
KNKN959	CL	06/01/2023	05/09/2028			
KNKN960	CL	06/01/2023	05/09/2028			
			4			
KNKN961	CL	06/01/2023	05/09/2028			
KNKN963	CL	06/01/2023	05/09/2028			
KNKN964	CL	06/01/2023	05/09/2028			
KNKN965	CL	06/01/2023	05/09/2028			\exists
						٦
KNKN966	CL	06/01/2023	05/09/2028			_
						\neg
KNKN970	CL	06/01/2023	05/09/2028			4
						٦
KNKN977	CL	06/01/2023	05/09/2028			4
			3-3-			٦

1) Call Sign(s) or Lease/Sublease Identifier(s)	2) Radio Service Code	3) Commencement Date (MM/DD/YYYY) OR Check box for FCC Grant Date	4) Expiration Date (MM/DD/YYYY)	5) Revised Expiration Date (MM/DD/YYYY)	6) Cancellation Date (MM/DD/YYYY) OR Check box if Lease/Sublease Never Commenced
KNKN980	CL	06/01/2023	05/09/2028		
KNKN985	CL	06/01/2023	05/09/2028		
KNKN987	CL	06/01/2023	05/09/2028		
KNKN993	CL	06/01/2023	05/09/2028		
KNKQ253	CL	06/01/2023	05/09/2028		
KNKQ255	CL	06/01/2023	05/09/2028		
KNKQ261	CL	06/01/2023	05/09/2028		
KNKQ262	CL	06/01/2023	05/09/2028		
KNKQ263	CL	06/01/2023	05/09/2028		
KNKQ269	CL	06/01/2023	05/09/2028		
KNKQ276	CL	06/01/2023	05/09/2028		
KNKQ279	CL	06/01/2023	05/09/2028		
KNKQ286	CL	06/01/2023	05/09/2028		
KNKQ288	CL	06/01/2023	05/09/2028		
KNKQ290	CL	06/01/2023	05/09/2028		
			3_3		

4)	2)		1		O
1) Call Sign(s) or Lease/Sublease Identifier(s)	2) Radio Service Code	3) Commencement Date (MM/DD/YYYY) OR Check box for FCC Grant Date	4) Expiration Date (MM/DD/YYYY)	5) Revised Expiration Date (MM/DD/YYYY)	6) Cancellation Date (MM/DD/YYYY) OR Check box if Lease/Sublease Never Commenced
KNKQ293	CL	06/01/2023	05/09/2028		
KNKQ294	CL	06/01/2023	05/09/2028		
KNKQ298	CL	06/01/2023	05/09/2028		
NAVAZO	CL	00/01/2023	03/03/2020		
KNKQ305	CL	06/01/2023	05/09/2028		
KNKQ309	CL	06/01/2023	05/09/2028		
KNKQ318	CL	06/01/2023	05/09/2028		
KNKQ328	CL	06/01/2023	05/09/2028		
KNKQ335	CL	06/01/2023	05/09/2028		
KNKQ344	CL	06/01/2023	05/09/2028		
KNKQ346	CL	06/01/2023	05/09/2028		
KNKQ353	CL	06/01/2023	05/09/2028		
KNKQ360	CL	06/01/2023	05/09/2028		
KNKQ361	CL	06/01/2023	05/09/2028		
KNKQ368	CL	06/01/2023	05/09/2028		
KNKQ369	CL	06/01/2023	10/01/2023		

1) Call Sign(s) or Lease/Sublease Identifier(s)	2) Radio Service Code	3) Commencement Date (MM/DD/YYYY) OR Check box for FCC Grant Date	4) Expiration Date (MM/DD/YYYY)	5) Revised Expiration Date (MM/DD/YYYY)	6) Cancellation Date (MM/DD/YYYY) OR Check box if Lease/Sublease Never Commenced
KNKQ371	CL	06/01/2023	10/01/2023		
KNKQ372	CL	06/01/2023	10/01/2023		
KNKQ382	CL	06/01/2023	10/01/2023		
KNKQ384	CL	06/01/2023	10/01/2023		
KNKQ386	CL	06/01/2023	10/01/2024		
KNKQ391	CL	06/01/2023	05/09/2028		
KINGS91	CL	00/01/2023	03/09/2020		
I/NI//OOO 4		00/04/0000	05/00/0000		
KNKQ394	CL	06/01/2023	05/09/2028		
KNKQ395	CL	06/01/2023	05/09/2028		
			4		
KNKQ397	CL	06/01/2023	05/09/2028		
KNKQ415	CL	06/01/2023	05/09/2028		
KNKQ422	CL	06/01/2023	05/09/2028		
KNKQ434	CL	06/01/2023	05/09/2028		
KNKQ436	CL	06/01/2023	10/01/2025		
KNKQ440	CL	06/01/2023	05/09/2028		
KNKQ442	CL	06/01/2023	05/09/2028		

4)	2)		1		2)
1) Call Sign(s) or Lease/Sublease Identifier(s)	2) Radio Service Code	3) Commencement Date (MM/DD/YYYY) OR Check box for FCC Grant Date	4) Expiration Date (MM/DD/YYYY)	5) Revised Expiration Date (MM/DD/YYYY)	6) Cancellation Date (MM/DD/YYYY) OR Check box if Lease/Sublease Never Commenced
KNKQ455	CL	06/01/2023	10/01/2027		
(
KNKR212	CL	06/01/2023	04/02/2026		
MDOMOSO	CL	00/04/0000	05/00/0000		
WPOM853	CL	06/01/2023	05/09/2028		
WPQL801	CL	06/01/2023	10/01/2023		
WPQS583	CL	06/01/2023	05/09/2028		
WPQS584	CL	06/01/2023	05/09/2028		
WPSJ791	CL	06/01/2023	05/09/2028		
WPSJ792	CL	06/01/2023	05/09/2028		
WPTD845	CL	06/01/2023	05/09/2028		
WPVV299	CL	06/01/2023	05/09/2028		
WPWU896	WZ	06/01/2023	05/09/2028		
WPWU913	WZ	06/01/2023	05/09/2028		
WPWU914	WZ	06/01/2023	05/09/2028		
WPWU916	WZ	06/01/2023	05/09/2028		
WPWU917	WZ	06/01/2023	05/09/2028		

1) Call Sign(s) or Lease/Sublease Identifier(s)	2) Radio Service Code	3) Commencement Date (MM/DD/YYYY) OR Check box for FCC Grant Date	4) Expiration Date (MM/DD/YYYY)	5) Revised Expiration Date (MM/DD/YYYY)	6) Cancellation Date (MM/DD/YYYY) OR Check box if Lease/Sublease Never Commenced
WPWU918	WZ	06/01/2023	05/09/2028		
WPWU919	WZ	06/01/2023	05/09/2028		
WPWU921	WZ	06/01/2023	05/09/2028		
WPWU928	WZ	06/01/2023	05/09/2028		
WPWU930	WZ	06/01/2023	05/09/2028		
		56,61,2525	05/05/2525		
M/DM/LIO24	WZ	06/04/2022	05/00/2029		
WPWU934	VVZ	06/01/2023	05/09/2028		
14/204/14000	111	20/01/0200	1		
WPWU936	WZ	06/01/2023	05/09/2028		
WPWU948	WZ	06/01/2023	05/09/2028		
WPWU953	WZ	06/01/2023	05/09/2028		
WPWU954	WZ	06/01/2023	05/09/2028		
WPWU961	WZ	06/01/2023	05/09/2028		
WPWU962	WZ	06/01/2023	05/09/2028		
WPWU968	WZ	06/01/2023	05/09/2028		
WPWU971	WZ	06/01/2023	05/09/2028		
WPWU979	WZ	06/01/2023	05/09/2028		
VV. VVOO70	\\\\\\\\\\\\\\\\\\\\\\\\\\\\\\\\\\\\\\		05,05/2020		

1) Call Sign(s) or Lease/Sublease Identifier(s)	2) Radio Service Code	3) Commencement Date (MM/DD/YYYY) OR Check box for FCC Grant Date	4) Expiration Date (MM/DD/YYYY)	5) Revised Expiration Date (MM/DD/YYYY)	6) Cancellation Date (MM/DD/YYYY) OR Check box if Lease/Sublease Never Commenced
WPWU995	WZ	06/01/2023	05/09/2028		
WPWV201	WZ	06/01/2023	05/09/2028		
WPWV203	WZ	06/01/2023	05/09/2028		
WPWV211	WZ	06/01/2023	05/09/2028		
WPWV215	WZ	06/01/2023	05/09/2028		
		56/61/2526	00/00/2020		
\\/\D\\\\/\/\24.9	WZ	06/04/2022	05/00/2028		
WPWV218	VVZ	06/01/2023	05/09/2028		
14/2040/000	111	22/21/2222			
WPWV222	WZ	06/01/2023	05/09/2028		
WPWV224	WZ	06/01/2023	05/09/2028		
WPWV234	WZ	06/01/2023	05/09/2028		
WPWV263	WZ	06/01/2023	05/09/2028		
WPWV268	WZ	06/01/2023	05/09/2028		
WPWV279	WZ	06/01/2023	05/09/2028		
WPWV280	WZ	06/01/2023	05/09/2028		
WPWV281	WZ	06/01/2023	05/09/2028		
WPWV286	WZ	06/01/2023	05/09/2028		
250			33,30,2020		

1) Call Sign(s) or Lease/Sublease Identifier(s)	2) Radio Service Code	3) Commencement Date (MM/DD/YYYY) OR Check box for FCC Grant Date	4) Expiration Date (MM/DD/YYYY)	5) Revised Expiration Date (MM/DD/YYYY)	6) Cancellation Date (MM/DD/YYYY) OR Check box if Lease/Sublease Never Commenced
WPWV295	WZ	06/01/2023	05/09/2028		
WPWV305	WZ	06/01/2023	05/09/2028		
WPWV310	WZ	06/01/2023	05/09/2028		
WPWV311	WZ	06/01/2023	05/09/2028		
WPWV312	WZ	06/01/2023	05/09/2028		
		56/61/2526	00/00/2020		
\\/\D\\\\/\24E	WZ	06/04/2022	05/00/2028		
WPWV315	VVZ	06/01/2023	05/09/2028		
14/2040/4004	111	22/21/2222			
WPWV321	WZ	06/01/2023	05/09/2028		
WPWV324	WZ	06/01/2023	05/09/2028		
WPWV325	WZ	06/01/2023	05/09/2028		
WPWV326	WZ	06/01/2023	05/09/2028		
WPWV328	WZ	06/01/2023	05/09/2028		
WPWV329	WZ	06/01/2023	05/09/2028		
WPWV331	WZ	06/01/2023	05/09/2028		
WPWV332	WZ	06/01/2023	05/09/2028		
WPWV333	WZ	06/01/2023	05/09/2028		
VV. VV V U U U	\\\\\\\\\\\\\\\\\\\\\\\\\\\\\\\\\\\\\\		00,00,2020		

1) Call Sign(s) or Lease/Sublease Identifier(s)	2) Radio Service Code	3) Commencement Date (MM/DD/YYYY) OR Check box for FCC Grant Date	4) Expiration Date (MM/DD/YYYY)	5) Revised Expiration Date (MM/DD/YYYY)	6) Cancellation Date (MM/DD/YYYY) OR Check box if Lease/Sublease Never Commenced
WPWV335	WZ	06/01/2023	05/09/2028		
WPWV341	WZ	06/01/2023	05/09/2028		
WPWV342	WZ	06/01/2023	05/09/2028		
WPWV357	WZ	06/01/2023	05/09/2028		
WPWV358	WZ	06/01/2023	05/09/2028		
WPWV359	WZ	06/01/2023	05/09/2028		
WPWV360	WZ	06/01/2023	05/09/2028		
WPWV366	WZ	06/01/2023	05/09/2028		
WPWV367	WZ	06/01/2023	05/09/2028		
WPWV369	WZ	06/01/2023	05/09/2028		
***************************************	\\\\\\\\\\\\\\\\\\\\\\\\\\\\\\\\\\\\\\	00/01/2020	00/00/2020		
WPWV373	WZ	06/01/2023	05/09/2028		
WI WVO/O	VVZ	00/01/2023	03/03/2020		
WPWV376	WZ	06/01/2023	05/09/2028		
VVEVVVJ/O	vv2	-	03/03/2020		
M/DM//077	10/7	06/04/2022	05/00/2022		
WPWV377	WZ	06/01/2023	05/09/2028		
W/DW/ (000	1447		05/00/0000		
WPWV380	WZ	06/01/2023	05/09/2028		
WPWV385	WZ	06/01/2023	05/09/2028		

1) Call Sign(s) or Lease/Sublease Identifier(s)	2) Radio Service Code	3) Commencement Date (MM/DD/YYYY) OR Check box for FCC Grant Date	4) Expiration Date (MM/DD/YYYY)	5) Revised Expiration Date (MM/DD/YYYY)	6) Cancellation Date (MM/DD/YYYY) OR Check box if Lease/Sublease Never Commenced
WPWV388	WZ	06/01/2023	05/09/2028		
WPWV398	WZ	06/01/2023	05/09/2028		
WPWV401	WZ	06/01/2023	05/09/2028		
WPWV408	WZ	06/01/2023	05/09/2028		
WPWV424	WZ	06/01/2023	05/09/2028		
WPWV425	WZ	06/01/2023	05/09/2028		
WF W V423	VVZ	00/01/2023	03/09/2028		
\A/D\A/\/\407	WZ	00/04/0000	05/00/0000		
WPWV427	VVZ	06/01/2023	05/09/2028		
WPWV456	WZ	06/01/2023	05/09/2028		
			4		
WPWV462	WZ	06/01/2023	05/09/2028		
WPWV465	WZ	06/01/2023	05/09/2028		
WPWV482	WZ	06/01/2023	05/09/2028		
WPWV511	WZ	06/01/2023	05/09/2028		
WPWV513	WZ	06/01/2023	05/09/2028		
WPWV514	WZ	06/01/2023	05/09/2028		
WPWV518	WZ	06/01/2023	05/09/2028		

1) Call Sign(s) or Lease/Sublease Identifier(s)	2) Radio Service Code	3) Commencement Date (MM/DD/YYYY) OR Check box for FCC Grant Date	4) Expiration Date (MM/DD/YYYY)	5) Revised Expiration Date (MM/DD/YYYY)	6) Cancellation Date (MM/DD/YYYY) OR Check box if Lease/Sublease Never Commence	') e
WPWV522	WZ	06/01/2023	05/09/2028			
						\Box
WPWV523	WZ	06/01/2023	05/09/2028			_
WPWV524	WZ	06/01/2023	05/09/2028			\Box
WPWV525	WZ	06/01/2023	05/09/2028			Ш
WI W V 023	WE	00/01/2023	03/03/2020			
14/2040/200			27/22/22/2			Щ
WPWV526	WZ	06/01/2023	05/09/2028			
WPWV547	WZ	06/01/2023	05/09/2028			
WPWV548	WZ	06/01/2023	05/09/2028			
WPXD984	WZ	06/01/2023	05/09/2028			
						\Box
WPXD987	WZ	06/01/2023	05/09/2028			
WPXD988	WZ	06/01/2023	05/09/2028			
WPYZ849	WZ	06/01/2023	05/09/2028			\sqcup
			00/00/2020			
WDV7054	\\\\\\\\\\\\\\\\\\\\\\\\\\\\\\\\\\\\\\	00/04/0000	05/00/0000			Щ
WPYZ851	WZ	06/01/2023	05/09/2028			
WPYZ852	WZ	06/01/2023	05/09/2028			
WPYZ856	WZ	06/01/2023	05/09/2028			
WPYZ857	WZ	06/01/2023	05/09/2028			
						\Box

1) Call Sign(s) or Lease/Sublease Identifier(s)	2) Radio Service Code	3) Commencement Date (MM/DD/YYYY) OR Check box for FCC Grant Date	4) Expiration Date (MM/DD/YYYY)	5) Revised Expiration Date (MM/DD/YYYY)	6) Cancellation Da (MM/DD/YYYY OR Check box if Lease/Subleas Never Commend	Y)
WPYZ859	WZ	06/01/2023	05/09/2028			
WPYZ864	WZ	06/01/2023	05/09/2028			
WPYZ868	WZ	06/01/2023	05/09/2028			ᆜ
WPYZ872	WZ	06/01/2023	05/09/2028			Ш
WI 12072	WZ	00/01/2023	03/03/2020			
14/20/2020			27/22/22/2			Ш
WPYZ873	WZ	06/01/2023	05/09/2028			
WPYZ880	WZ	06/01/2023	05/09/2028			
WPYZ881	WZ	06/01/2023	05/09/2028			
WPYZ886	WZ	06/01/2023	05/09/2028			
WPYZ891	WZ	06/01/2023	05/09/2028			
WPYZ892	WZ	06/01/2023	05/09/2028			ᆜ
WPYZ894	WZ	06/01/2023	05/09/2028			Ш
W1 12004	***		00/00/2020			
WDV7005	1467	20/04/0000	05/00/0000			Ш
WPYZ895	WZ	06/01/2023	05/09/2028			
WPYZ896	WZ	06/01/2023	05/09/2028			
WPYZ897	WZ	06/01/2023	05/09/2028			
WPYZ898	WZ	06/01/2023	05/09/2028			

1) Call Sign(s) or Lease/Sublease Identifier(s)	2) Radio Service Code	3) Commencement Date (MM/DD/YYYY) OR Check box for FCC Grant Date	4) Expiration Date (MM/DD/YYYY)	5) Revised Expiration Date (MM/DD/YYYY)	6) Cancellation Date (MM/DD/YYYY) OR Check box if Lease/Sublease Never Commenced
WPYZ899	WZ	06/01/2023	05/09/2028		
WPYZ907	WZ	06/01/2023	05/09/2028		
WPYZ908	WZ	06/01/2023	05/09/2028		
WPYZ909	WZ	06/01/2023	05/09/2028		
WPYZ911	WZ	06/01/2023	05/09/2028		
WF1Z911	VVZ	00/01/2023	03/09/2028		
WPYZ912	WZ	06/01/2023	05/09/2028		
WPYZ915	WZ	06/01/2023	05/09/2028		
WPYZ917	WZ	06/01/2023	05/09/2028		
WPYZ919	WZ	06/01/2023	05/09/2028		
WPYZ922	WZ	06/01/2023	05/09/2028		
WPYZ926	WZ	06/01/2023	05/09/2028		
WPYZ927	WZ	06/01/2023	05/09/2028		
WPYZ928	WZ	06/01/2023	05/09/2028		
12320	\\\\\\\\\\\\\\\\\\\\\\\\\\\\\\\\\\\\\\		00,00,2020		_
WDV7020	10/7	06/04/2022	05/00/2029		
WPYZ929	WZ	06/01/2023	05/09/2028		7
				·	
WPYZ930	WZ	06/01/2023	05/09/2028		

1) Call Sign(s) or Lease/Sublease Identifier(s)	2) Radio Service Code	3) Commencement Date (MM/DD/YYYY) OR Check box for FCC Grant Date	4) Expiration Date (MM/DD/YYYY)	5) Revised Expiration Date (MM/DD/YYYY)	6) Cancellation Date (MM/DD/YYYY) OR Check box if Lease/Sublease Never Commenced
WPYZ931	wz	06/01/2023	05/09/2028		
WPYZ932	WZ	06/01/2023	05/09/2028		
WPYZ939	WZ	06/01/2023	05/09/2028		
WPYZ942	WZ	06/01/2023	05/09/2028		
WPYZ945	WZ	06/01/2023	05/09/2028		
WPYZ946	WZ	06/01/2023	05/09/2028		
WF 12940	VVZ	00/01/2023	03/09/2028		
M/D)/7050	WZ	00/04/0000	05/00/0000		
WPYZ950	VVZ	06/01/2023	05/09/2028		
WPYZ951	WZ	06/01/2023	05/09/2028		
WPYZ952	WZ	06/01/2023	05/09/2028		
WPYZ953	WZ	06/01/2023	05/09/2028		
WPYZ954	WZ	06/01/2023	05/09/2028		
WPYZ956	WZ	06/01/2023	05/09/2028		
WPYZ957	WZ	06/01/2023	05/09/2028		
WPYZ958	WZ	06/01/2023	05/09/2028		
WPYZ960	WZ	06/01/2023	05/09/2028		

1) Call Sign(s) or Lease/Sublease Identifier(s)	2) Radio Service Code	3) Commencement Date (MM/DD/YYYY) OR Check box for FCC Grant Date	4) Expiration Date (MM/DD/YYYY)	5) Revised Expiration Date (MM/DD/YYYY)	6) Cancellation Dat (MM/DD/YYYY) OR Check box if Lease/Sublease Never Commence) e
WPYZ962	WZ	06/01/2023	05/09/2028			
WPYZ963	WZ	06/01/2023	05/09/2028			\equiv
WPYZ964	WZ	06/01/2023	05/09/2028			
WPYZ973	WZ	06/01/2023	05/09/2028		L	
WPYZ974	WZ	06/01/2023	05/09/2028			Ш
WF12974	VVZ	00/01/2023	03/09/2028			
WPYZ975	WZ	06/01/2023	05/09/2028			
					[
WPYZ976	WZ	06/01/2023	05/09/2028			
WPYZ977	WZ	06/01/2023	05/09/2028			
WPYZ979	WZ	06/01/2023	05/09/2028			
WPYZ981	WZ	06/01/2023	05/09/2028			
WPYZ982	WZ	06/01/2023	05/09/2028			
WPYZ983	WZ	06/01/2023	05/09/2028		L	\Box
WPYZ984	WZ	06/01/2023	05/09/2028			Щ
12304	\\\\\\\\\\\\\\\\\\\\\\\\\\\\\\\\\\\\\\		00/00/2020			_
WDVZ005	10/7	00/04/2002	05/00/0000			Щ
WPYZ985	WZ	06/01/2023	05/09/2028			
WPYZ986	WZ	06/01/2023	05/09/2028	_		

1) Call Sign(s) or Lease/Sublease Identifier(s)	2) Radio Service Code	3) Commencement Date (MM/DD/YYYY) OR Check box for FCC Grant Date	4) Expiration Date (MM/DD/YYYY)	5) Revised Expiration Date (MM/DD/YYYY)	6) Cancellation Date (MM/DD/YYYY) OR Check box if Lease/Sublease Never Commenced
WPYZ988	WZ	06/01/2023	05/09/2028		
WPYZ989	WZ	06/01/2023	05/09/2028		_
WPYZ990	WZ	06/01/2023	05/09/2028		
WPYZ994	WZ	06/01/2023	05/09/2028		
WPYZ995	WZ	06/01/2023	05/09/2028		
WF 12993	VVZ	00/01/2023	03/09/2028		
			27/22/22/2		
WPYZ996	WZ	06/01/2023	05/09/2028		
WPYZ997	WZ	06/01/2023	05/09/2028		
WPYZ998	WZ	06/01/2023	05/09/2028		
WPZA201	WZ	06/01/2023	05/09/2028		
WPZA210	WZ	06/01/2023	05/09/2028		
WPZA227	WZ	06/01/2023	05/09/2028		
WPZA231	WZ	06/01/2023	05/09/2028		
WPZA265	WZ	06/01/2023	05/09/2028		
2, 250			35, 00, 2020		
WDZAGE	WZ	06/01/2022	05/00/2029		
WPZA266	۷۷۷	06/01/2023	05/09/2028		
WPZA267	WZ	06/01/2023	05/09/2028		

1) Call Sign(s) or Lease/Sublease Identifier(s)	2) Radio Service Code	3) Commencement Date (MM/DD/YYYY) OR Check box for FCC Grant Date	4) Expiration Date (MM/DD/YYYY)	5) Revised Expiration Date (MM/DD/YYYY)	6) Cancellation Date (MM/DD/YYYY) OR Check box if Lease/Sublease Never Commenced
WPZA268	WZ	06/01/2023	05/09/2028		
WPZA273	WZ	06/01/2023	05/09/2028		
WPZA275	WZ	06/01/2023	05/09/2028		
WPZA277	WZ	06/01/2023	05/09/2028		
WPZA278	WZ	06/01/2023	05/09/2028		
WPZL272	WZ	06/01/2023	05/09/2028		
VVFZLZ7Z	VVZ	00/01/2023	03/09/2028		
M/D7L070	WZ	00/04/0000	05/00/0000		
WPZL273	VVZ	06/01/2023	05/09/2028		
WPZL274	WZ	06/01/2023	05/09/2028		
WPZL282	WZ	06/01/2023	05/09/2028		
WPZL284	WZ	06/01/2023	05/09/2028		
WPZL285	WZ	06/01/2023	05/09/2028		
WPZL286	WZ	06/01/2023	05/09/2028		
WPZL287	WZ	06/01/2023	05/09/2028		
WPZL288	WZ	06/01/2023	05/09/2028		
WPZL290	WZ	06/01/2023	05/09/2028		

1) Call Sign(s) or Lease/Sublease Identifier(s)	2) Radio Service Code	3) Commencement Date (MM/DD/YYYY) OR Check box for FCC Grant Date	4) Expiration Date (MM/DD/YYYY)	5) Revised Expiration Date (MM/DD/YYYY)	6) Cancellation Da (MM/DD/YYY) OR Check box if Lease/Subleas Never Commen	Y) f
WPZP958	CL	06/01/2023	10/01/2025			
WPZW674	WZ	06/01/2023	05/09/2028			
WQBQ590	WZ	06/01/2023	05/09/2028			
WQBQ591	WZ	06/01/2023	05/09/2028			Ш
WQDQ001	WE	00/01/2023	03/03/2020			
			27/22/22/2			
WQBQ592	WZ	06/01/2023	05/09/2028			
WQBQ593	WZ	06/01/2023	05/09/2028			
WQBQ595	WZ	06/01/2023	05/09/2028			
WQBQ596	WZ	06/01/2023	05/09/2028			
WQBQ597	WZ	06/01/2023	05/09/2028			
WQBQ598	WZ	06/01/2023	05/09/2028			
WQBQ600	WZ	06/01/2023	05/09/2028			
WQDQ000	VVZ		03/03/2020			
WQBQ601	WZ	06/01/2023	05/09/2028			
WQBQ602	WZ	06/01/2023	05/09/2028			
WQBQ604	WZ	06/01/2023	05/09/2028			
WQBQ605	WZ	06/01/2023	05/09/2028			

1) Call Sign(s) or Lease/Sublease Identifier(s)	2) Radio Service Code	3) Commencement Date (MM/DD/YYYY) OR Check box for FCC Grant Date	4) Expiration Date (MM/DD/YYYY)	5) Revised Expiration Date (MM/DD/YYYY)	6) Cancellation Date (MM/DD/YYYY) OR Check box if Lease/Sublease Never Commence	') e
WQBQ606	WZ	06/01/2023	05/09/2028			
WQBQ609	WZ	06/01/2023	05/09/2028			
WQBQ610	WZ	06/01/2023	05/09/2028			
WQBQ611	WZ	06/01/2023	05/09/2028			\square
WQBQ612	WZ	06/01/2023	05/09/2028			Щ
WQDQ012	VVZ	00/01/2023	03/09/2028			
						Ш
WQBQ614	WZ	06/01/2023	05/09/2028			
WQBQ615	WZ	06/01/2023	05/09/2028			
WQBQ616	WZ	06/01/2023	05/09/2028			
WQBQ617	WZ	06/01/2023	05/09/2028			
						\Box
WQBQ618	WZ	06/01/2023	05/09/2028			
WQBQ619	WZ	06/01/2023	05/09/2028			\Box
WQBQ620	WZ	06/01/2023	05/09/2028			Щ
WOROSZ	WZ	06/01/2023	05/09/2028			Щ
WQBQ622	VVZ	00/01/2023	03/03/2020			
WOROSS	1447		05/00/005			Щ
WQBQ623	WZ	06/01/2023	05/09/2028			
WQBQ624	WZ	06/01/2023	05/09/2028	_		

1) Call Sign(s) or Lease/Sublease Identifier(s)	2) Radio Service Code	3) Commencement Date (MM/DD/YYYY) OR Check box for FCC Grant Date	4) Expiration Date (MM/DD/YYYY)	5) Revised Expiration Date (MM/DD/YYYY)	6) Cancellation Date (MM/DD/YYYY) OR Check box if Lease/Sublease Never Commenced
WQBQ625	WZ	06/01/2023	05/09/2028		
(
WQBQ626	WZ	06/01/2023	05/09/2028		
WQBQ629	WZ	06/01/2023	05/09/2028		
WQBQ637	WZ	06/01/2023	05/09/2028		
WQDQOOT	VVZ	00/01/2023	03/03/2020		
			27/22/22/2		
WQDH434	WZ	06/01/2023	05/09/2028		
WQDX566	WZ	06/01/2023	05/09/2028		
WQDY775	CL	06/01/2023	12/02/2025		
WQGK594	WZ	06/01/2023	05/09/2028		
WQGV418	WZ	06/01/2023	05/09/2028		
WQGV419	WZ	06/01/2023	05/09/2028		
WQHM481	WZ	06/01/2023	05/09/2028		
	,·	55/01/2525	05/05/2525		
IMOLINATOO	\M/7	00/04/0000	05/00/0000		
WQHM482	WZ	06/01/2023	05/09/2028		
WQIZ365	WY	06/01/2023	05/09/2028		
WQIZ366	WY	06/01/2023	05/09/2028		
WQIZ367	WY	06/01/2023	05/09/2028		

1) Call Sign(s) or Lease/Sublease Identifier(s)	2) Radio Service Code	3) Commencement Date (MM/DD/YYYY) OR Check box for FCC Grant Date	4) Expiration Date (MM/DD/YYYY)	5) Revised Expiration Date (MM/DD/YYYY)	6) Cancellation Date (MM/DD/YYYY) OR Check box if Lease/Sublease Never Commenced
WQIZ369	WY	06/01/2023	05/09/2028		
(
WQIZ370	WY	06/01/2023	05/09/2028		
WQIZ372	WY	06/01/2023	05/09/2028		
WQIZ376	WY	06/01/2023	05/09/2028		
WQ12070	VVI	00/01/2023	03/03/2020		
			27/22/22/2		
WQIZ378	WY	06/01/2023	05/09/2028		
WQIZ379	WY	06/01/2023	05/09/2028		
WQIZ380	WY	06/01/2023	05/09/2028		
WQIZ381	WY	06/01/2023	05/09/2028		
WQIZ383	WY	06/01/2023	05/09/2028		
WQIZ411	WY	06/01/2023	05/09/2028		
WQIZ412	WY	06/01/2023	05/09/2028		
		55/01/2020	00,00,2020		
WOI7440	NAD C	00/04/0000	05/00/0000		
WQIZ413	WY	06/01/2023	05/09/2028		
WQIZ414	WY	06/01/2023	05/09/2028		
WQIZ415	WY	06/01/2023	05/09/2028		
WQIZ416	WY	06/01/2023	05/09/2028		

1) Call Sign(s) or Lease/Sublease Identifier(s)	2) Radio Service Code	3) Commencement Date (MM/DD/YYYY) OR Check box for FCC Grant Date	4) Expiration Date (MM/DD/YYYY)	5) Revised Expiration Date (MM/DD/YYYY)	6) Cancellation Date (MM/DD/YYYY) OR Check box if Lease/Sublease Never Commenced
WQIZ419	WY	06/01/2023	05/09/2028		
WQIZ420	WY	06/01/2023	05/09/2028		
WQIZ421	WY	06/01/2023	05/09/2028		
WQIZ437	WY	06/01/2023	05/09/2028		
WQIZ438	WY	06/01/2023	05/09/2028		
WQIZTOO	VVI	00/01/2023	03/03/2020		
WO17440	MAN	00/04/0000	05/00/0000		
WQIZ440	WY	06/01/2023	05/09/2028		
WQIZ441	WY	06/01/2023	05/09/2028		
WQIZ442	WY	06/01/2023	05/09/2028		
WQIZ443	WY	06/01/2023	05/09/2028		
WQIZ444	WY	06/01/2023	05/09/2028		
WQIZ446	WY	06/01/2023	05/09/2028		
WQIZ477	WY	06/01/2023	05/09/2028		
WQIZ478	WY	06/01/2023	05/09/2028		
WQIZ479	WY	06/01/2023	05/09/2028		
WQIZ480	WY	06/01/2023	05/09/2028		
VV QIZTOU	VV 1		03/03/2020		

1) Call Sign(s) or Lease/Sublease Identifier(s)	2) Radio Service Code	3) Commencement Date (MM/DD/YYYY) OR Check box for FCC Grant Date	4) Expiration Date (MM/DD/YYYY)	5) Revised Expiration Date (MM/DD/YYYY)	6) Cancellation Date (MM/DD/YYYY) OR Check box if Lease/Sublease Never Commenced
WQIZ481	WY	06/01/2023	05/09/2028		
WQIZ484	WY	06/01/2023	05/09/2028		_
WQIZ485	WY	06/01/2023	05/09/2028		
WQIZ486	WY	06/01/2023	05/09/2028		
WQIZ487	WY	06/01/2023	05/09/2028		
WQIZ407	VVI	00/01/2023	03/09/2028		
	1407		27/22/22/2		
WQIZ488	WY	06/01/2023	05/09/2028		
WQIZ489	WY	06/01/2023	05/09/2028		
WQIZ490	WY	06/01/2023	05/09/2028		
WQIZ491	WY	06/01/2023	05/09/2028		
WQIZ492	WY	06/01/2023	05/09/2028		
WQIZ494	WY	06/01/2023	05/09/2028		
WQIZ495	WY	06/01/2023	05/09/2028		
WQIZ496	WY	06/01/2023	05/09/2028		
			33/33/2020		
WO17407	MAX	06/04/2022	05/00/2029		
WQIZ497	WY	06/01/2023	05/09/2028		
				·	
WQIZ498	WY	06/01/2023	05/09/2028		

1) Call Sign(s) or Lease/Sublease Identifier(s)	2) Radio Service Code	3) Commencement Date (MM/DD/YYYY) OR Check box for FCC Grant Date	4) Expiration Date (MM/DD/YYYY)	5) Revised Expiration Date (MM/DD/YYYY)	6) Cancellation Date (MM/DD/YYYY) OR Check box if Lease/Sublease Never Commenced
WQIZ499	WY	06/01/2023	05/09/2028		
WQIZ502	WY	06/01/2023	05/09/2028		
WQIZ508	WY	06/01/2023	05/09/2028		
WQIZ510	WY	06/01/2023	05/09/2028		
WQIZSTO	VVI	00/01/2023	03/09/2020		
	1107		27/22/22/2		
WQIZ512	WY	06/01/2023	05/09/2028		
WQIZ513	WY	06/01/2023	05/09/2028		
WQIZ514	WY	06/01/2023	05/09/2028		
WQIZ515	WY	06/01/2023	05/09/2028		
WQIZ516	WY	06/01/2023	05/09/2028		
WQIZ517	WY	06/01/2023	05/09/2028		
WQIZ518	WY	06/01/2023	05/09/2028		
WQIZ519	WY	06/01/2023	05/09/2028		
** &! & J J	V 1	-	05/03/2020		
WQIZ520	WY	06/01/2023	05/09/2028		
WQIZ521	WY	06/01/2023	05/09/2028		
WQIZ523	WY	06/01/2023	05/09/2028		

1) Call Sign(s) or Lease/Sublease Identifier(s)	2) Radio Service Code	3) Commencement Date (MM/DD/YYYY) OR Check box for FCC Grant Date	4) Expiration Date (MM/DD/YYYY)	5) Revised Expiration Date (MM/DD/YYYY)	6) Cancellation Date (MM/DD/YYYY) OR Check box if Lease/Sublease Never Commenced
WQIZ524	WY	06/01/2023	05/09/2028		
(
WQIZ532	WY	06/01/2023	05/09/2028		
WQIZ548	WY	06/01/2023	05/09/2028		
WQIZ550	WY	06/01/2023	05/09/2028		
WQ12000	VVI	00/01/2023	03/03/2020		
			27/22/22/2		
WQIZ551	WY	06/01/2023	05/09/2028		
WQIZ552	WY	06/01/2023	05/09/2028		
WQIZ553	WY	06/01/2023	05/09/2028		
WQIZ555	WY	06/01/2023	05/09/2028		
WQIZ574	WY	06/01/2023	05/09/2028		
WQIZ577	WY	06/01/2023	05/09/2028		
WQIZ584	WY	06/01/2023	05/09/2028		
		55/01/2020	05/05/2525		
MO17500	NAD/	00/04/0000	05/00/0000		
WQIZ586	WY	06/01/2023	05/09/2028		
WQIZ590	WY	06/01/2023	05/09/2028		
WQIZ591	WY	06/01/2023	05/09/2028		
WQIZ592	WY	06/01/2023	05/09/2028		

1) Call Sign(s) or Lease/Sublease Identifier(s)	2) Radio Service Code	3) Commencement Date (MM/DD/YYYY) OR Check box for FCC Grant Date	4) Expiration Date (MM/DD/YYYY)	5) Revised Expiration Date (MM/DD/YYYY)	6) Cancellation Date (MM/DD/YYYY) OR Check box if Lease/Sublease Never Commence	r) e
WQIZ593	WY	06/01/2023	05/09/2028			
WQIZ594	WY	06/01/2023	05/09/2028		'	
WQIZ615	WY	06/01/2023	05/09/2028			\Box
						$_{\Box}$
WQIZ636	WY	06/01/2023	05/09/2028			Ш
WQ12000	W	00/01/2023	03/03/2020			
140.10.000	110/		27/22/22/2			Ш
WQJQ678	WY	06/01/2023	05/09/2028			
WQJQ725	WY	06/01/2023	05/09/2028			
WQJQ732	WY	06/01/2023	05/09/2028			
WQJQ738	WY	06/01/2023	05/09/2028			
WQJQ742	WY	06/01/2023	05/09/2028			_
WQJQ744	WY	06/01/2023	05/09/2028			
WQJQ759	WY	06/01/2023	05/09/2028			\Box
			3375,2325			
WQJQ767	WY	06/01/2023	05/09/2028			Щ
WQJQ767	VV T	00/01/2023	05/09/2026			
WQJQ768	WY	06/01/2023	05/09/2028			
WQJQ769	WY	06/01/2023	05/09/2028			
WQJQ770	WY	06/01/2023	05/09/2028			\neg

1) Call Sign(s) or Lease/Sublease Identifier(s)	2) Radio Service Code	3) Commencement Date (MM/DD/YYYY) OR Check box for FCC Grant Date	4) Expiration Date (MM/DD/YYYY)	5) Revised Expiration Date (MM/DD/YYYY)	6) Cancellation Date (MM/DD/YYYY) OR Check box if Lease/Sublease Never Commenced
WQJQ779	WY	06/01/2023	05/09/2028		
WQJQ793	WY	06/01/2023	05/09/2028		
WQJU424	WY	06/01/2023	05/09/2028		
WQJU429	WY	06/01/2023	05/09/2028		
WQ30423	VVI	00/01/2023	03/03/2020		
140 11110			27/22/22/2		
WQJU432	WY	06/01/2023	05/09/2028		
WQJU433	WY	06/01/2023	05/09/2028		
WQJU442	WY	06/01/2023	05/09/2028		
WQJU443	WY	06/01/2023	05/09/2028		
WQJU444	WY	06/01/2023	05/09/2028		
WQJU449	WY	06/01/2023	05/09/2028		
WQJU451	WY	06/01/2023	05/09/2028		
		55/01/2525	05/05/2525		
N/O II 1454	NAD C	00/04/0000	05/00/0000		
WQJU454	WY	06/01/2023	05/09/2028		
WQJU455	WY	06/01/2023	05/09/2028		
WQJU458	WY	06/01/2023	05/09/2028		
WQJU461	WY	06/01/2023	05/09/2028		

1) Call Sign(s) or Lease/Sublease Identifier(s)	2) Radio Service Code	3) Commencement Date (MM/DD/YYYY) OR Check box for FCC Grant Date	4) Expiration Date (MM/DD/YYYY)	5) Revised Expiration Date (MM/DD/YYYY)	6) Cancellation Date (MM/DD/YYYY) OR Check box if Lease/Sublease Never Commenced
WQJU462	WY	06/01/2023	05/09/2028		
WQJU464	WY	06/01/2023	05/09/2028		
WQJU466	WY	06/01/2023	05/09/2028		
WQJU467	WY	06/01/2023	05/09/2028		
WQJU468	WY	06/01/2023	05/09/2028		
WQJU471	WY	06/01/2023	05/09/2028		
WQ30471	VVI	00/01/2023	03/09/2028		
WO 111470	WY	00/04/0000	05/00/0000		
WQJU473	VV Y	06/01/2023	05/09/2028		
WQJU474	WY	06/01/2023	05/09/2028		
WQJU475	WY	06/01/2023	05/09/2028		
WQJU476	WY	06/01/2023	05/09/2028		
WQJU479	WY	06/01/2023	05/09/2028		
WQJU482	WY	06/01/2023	05/09/2028		
WQJU483	WY	06/01/2023	05/09/2028		
WQJU490	WY	06/01/2023	05/09/2028		
WQJU491	WY	06/01/2023	05/09/2028		

1) Call Sign(s) or Lease/Sublease Identifier(s)	2) Radio Service Code	3) Commencement Date (MM/DD/YYYY) OR Check box for FCC Grant Date	4) Expiration Date (MM/DD/YYYY)	5) Revised Expiration Date (MM/DD/YYYY)	6) Cancellation Date (MM/DD/YYYY) OR Check box if Lease/Sublease Never Commenced
WQJU494	WY	06/01/2023	05/09/2028		
WQJU495	WY	06/01/2023	05/09/2028		
WQJU496	WY	06/01/2023	05/09/2028		
WQJU498	WY	06/01/2023	05/09/2028		
WQJU502	WY	06/01/2023	05/09/2028		
WQ30302	VVI	00/01/2023	03/09/2028		
	1107		27/20/2020		
WQJU509	WY	06/01/2023	05/09/2028		
WQJU510	WY	06/01/2023	05/09/2028		
WQJU513	WY	06/01/2023	05/09/2028		
WQJU514	WY	06/01/2023	05/09/2028		
WQJU523	WY	06/01/2023	05/09/2028		
WQJU524	WY	06/01/2023	05/09/2028		
WQJU526	WY	06/01/2023	05/09/2028		
WQJU527	WY	06/01/2023	05/09/2028		
			33/03/2020		
MO 11 1500	NADY.	00/04/0000	05/00/0000		
WQJU528	WY	06/01/2023	05/09/2028		
				· ·	
WQJU529	WY	06/01/2023	05/09/2028	_	

1) Call Sign(s) or Lease/Sublease Identifier(s)	2) Radio Service Code	3) Commencement Date (MM/DD/YYYY) OR Check box for FCC Grant Date	4) Expiration Date (MM/DD/YYYY)	5) Revised Expiration Date (MM/DD/YYYY)	6) Cancellation Date (MM/DD/YYYY) OR Check box if Lease/Sublease Never Commenced
WQJU534	WY	06/01/2023	05/09/2028		
WQJU540	WY	06/01/2023	05/09/2028		
WQJU541	WY	06/01/2023	05/09/2028		
WQJU542	WY	06/01/2023	05/09/2028		
WQJU544	WY	06/01/2023	05/09/2028		
WQ30344	VVI	00/01/2023	03/09/2028		
	1407		27/22/22/2		
WQJU547	WY	06/01/2023	05/09/2028		
WQJU548	WY	06/01/2023	05/09/2028		
		_			
WQJU549	WY	06/01/2023	05/09/2028		
WQJU550	WY	06/01/2023	05/09/2028		
WQJU558	WY	06/01/2023	05/09/2028		
WQJU559	WY	06/01/2023	05/09/2028		
WQJU560	WY	06/01/2023	05/09/2028		
WQJU561	WY	06/01/2023	05/09/2028		
			33/33/2020		
WO ILIEGA	MAX	06/04/2022	05/00/2029		
WQJU564	WY	06/01/2023	05/09/2028		7
				·	
WQJU567	WY	06/01/2023	05/09/2028		

1) Call Sign(s) or Lease/Sublease Identifier(s)	2) Radio Service Code	3) Commencement Date (MM/DD/YYYY) OR Check box for FCC Grant Date	4) Expiration Date (MM/DD/YYYY)	5) Revised Expiration Date (MM/DD/YYYY)	6) Cancellation Date (MM/DD/YYYY) OR Check box if Lease/Sublease Never Commenced
WQJU569	WY	06/01/2023	05/09/2028		
WQJU574	WY	06/01/2023	05/09/2028		
WQJU575	WY	06/01/2023	05/09/2028		
WQJU582	WY	06/01/2023	05/09/2028		
WQJU583	WY	06/01/2023	05/09/2028		
WQJU584	WY	06/01/2023	05/09/2028		
WQ30364	VVI	00/01/2023	03/09/2028		
WO II IFOF	WY	00/04/0000	05/00/0000		
WQJU585	VV Y	06/01/2023	05/09/2028		
WQJU587	WY	06/01/2023	05/09/2028		
WQJU597	WY	06/01/2023	05/09/2028		
WQJU598	WY	06/01/2023	05/09/2028		
WQJU599	WY	06/01/2023	05/09/2028		
WQJU600	WY	06/01/2023	05/09/2028		
WQJU601	WY	06/01/2023	05/09/2028		
WQJU603	WY	06/01/2023	05/09/2028		
WQJU607	WY	06/01/2023	05/09/2028		

1) Call Sign(s) or Lease/Sublease Identifier(s)	2) Radio Service Code	3) Commencement Date (MM/DD/YYYY) OR Check box for FCC Grant Date	4) Expiration Date (MM/DD/YYYY)	5) Revised Expiration Date (MM/DD/YYYY)	6) Cancellation Date (MM/DD/YYYY) OR Check box if Lease/Sublease Never Commenced
WQJU608	WY	06/01/2023	05/09/2028		
WQJU609	WY	06/01/2023	05/09/2028		
WQJU610	WY	06/01/2023	05/09/2028		
WQJU611	WY	06/01/2023	05/09/2028		
WQJU613	WY	06/01/2023	05/09/2028		
WQJU615	WY	06/01/2023	05/09/2028		
WQ30013	VVI	00/01/2023	03/09/2028		
WO II 1040	WY	00/04/0000	05/00/0000		
WQJU616	VV Y	06/01/2023	05/09/2028		
WQJU622	WY	06/01/2023	05/09/2028		
WQJU623	WY	06/01/2023	05/09/2028		
WQJU631	WY	06/01/2023	05/09/2028		
WQJU632	WY	06/01/2023	05/09/2028		
WQJU633	WY	06/01/2023	05/09/2028		
WQJU634	WY	06/01/2023	05/09/2028		
WQJU635	WY	06/01/2023	05/09/2028		
WQJU636	WY	06/01/2023	05/09/2028		

1) Call Sign(s) or Lease/Sublease Identifier(s)	2) Radio Service Code	3) Commencement Date (MM/DD/YYYY) OR Check box for FCC Grant Date	4) Expiration Date (MM/DD/YYYY)	5) Revised Expiration Date (MM/DD/YYYY)	6) Cancellation Date (MM/DD/YYYY) OR Check box if Lease/Sublease Never Commenced
WQJU657	WY	06/01/2023	05/09/2028		
WQJU658	WY	06/01/2023	05/09/2028		
WQJU662	WY	06/01/2023	05/09/2028		
WQJU666	WY	06/01/2023	05/09/2028		
WQJU671	WY	06/01/2023	05/09/2028		
WQJU672	WY	06/01/2023	05/09/2028		
WQ30072	VVI	00/01/2023	03/09/2028		
MO 11 1070	WY	00/04/0000	05/00/0000		
WQJU673	VV Y	06/01/2023	05/09/2028		
WQJU674	WY	06/01/2023	05/09/2028		
WQJU680	WY	06/01/2023	05/09/2028		
WQJU684	WY	06/01/2023	05/09/2028		
WQJU686	WY	06/01/2023	05/09/2028		
WQJU688	WY	06/01/2023	05/09/2028		
WQJU704	WY	06/01/2023	05/09/2028		
WQJU707	WY	06/01/2023	05/09/2028		
WQJU708	WY	06/01/2023	05/09/2028		

1) Call Sign(s) or Lease/Sublease Identifier(s)	2) Radio Service Code	3) Commencement Date (MM/DD/YYYY) OR Check box for FCC Grant Date	4) Expiration Date (MM/DD/YYYY)	5) Revised Expiration Date (MM/DD/YYYY)	6) Cancellation Date (MM/DD/YYYY) OR Check box if Lease/Sublease Never Commenced
WQJZ319	WY	06/01/2023	05/09/2028		
WQKH486	WY	06/01/2023	05/09/2028		
WQPY814	WZ	06/01/2023	05/09/2028		
WQQI317	WY	06/01/2023	05/09/2028		
WQRD957	CL	06/01/2023	05/09/2028		
WQRN260	WZ	06/01/2023	05/09/2028		
WQTM551	WY	06/01/2023	05/09/2028		
WQWN346	WZ	06/01/2023	05/09/2028		
WRBS571	WZ	06/01/2023	05/09/2028		
WREK331	WZ	06/01/2023	05/09/2028		
WREK332	WZ	06/01/2023	05/09/2028		

Attachment(s):

Туре	Description	Date Entered
0	Exhibit 3 - Technical Information	07/24/2023
P	T-Mobile - Ex Parte on AT&T-AST Lease	05/25/2023
0	Ex. 2 Leased Spectrum	05/10/2023
W	Ex. 1 PIS and Waiver	05/10/2023

Reference Copy Only. Do Not Mail to the FCC as an Application.

Submitted: 01/22/2024 at 15:00:08

File Number: 0010868314

FCC 601

FCC Application for Radio Service Authorization: Wireless Telecommunications Bureau Main Form **Public Safety and Homeland Security Bureau**

Approved by OMB

3060 - 0798

See instructions for

			•	•	pub	olic burden estimate
1) Radio Service Code:		1a) Existing Radio Service Code:			
	CL					
Ge	eneral Information					
2)		Denous Coh.	All Administrative Headate	NT D	anning d NintiGontinus	

NE - New RO - Renewal Only AU - Administrative Update NT - Required N MD - Modification RM - Renewal/Modification WD - Withdrawal of Application EX - Requests f CA - Cancellation of License RL - Registered Location/Link	lotifications or Extension of Time
Ba) If this application is for a Demonstration License or a S pecial Temporary Authorization (STA), enter the code and attach the required exhibit as described in the instructions. Otherwise enter 'N/A' (Not Applicable).	(N) <u>M S N/A</u>
Bb) If this application is for Special Temporary Authority due to an emergency situation, enter 'Y'; otherwise enter 'N'. Refer to Rule 1.915 for an explanation of situations considered to be an emergency.	. (<u>)Y</u> es <u>N</u> o
If this application is for an Amendment or Withdrawal, enter the file number of the pending application currently on file with the FCC.	File Number
b) If this application is for a Modification, Renewal Only, Renewal/Modification, Cancellation of License, or Administrative Update, enter the call sign of the existing FCC license. If this is a request for Registered Location/Link, enter the FCC call sign assigned to the geographic license.	Call Sign KNKN830
Sa) If this application is for a New, Amendment, Renewal Only, or Renewal/Modification, enter the requested authorization expiration date (this item is optional).	MM DD
(b) If this application is for a Renewal Only or Renewal/Modification and the license is a geographic area license, is the license used to provide service to customers (C), or is the license used for private business (internal) purposes or to meet the licensee's public interest/public safety communications needs (P)?	() <u>C P</u>
7) Is this application "major" as defined in § 1.929 of the Commission's Rules when read in conjunction with the applicable radio service rules found in Parls 22 and 90 of the Commission's Rules? (NOTE: This question only applies to certain site-specific applications. See the instructions for applicability and full text of § 1.929).	
3) Are attachments (other than associated schedules) being filed with this application?	(<u>)Y</u> es <u>N</u> o

Fees, Waivers, and Exemptions 9) Is the Applicant exempt from FCC application fees? (N)<u>Y</u>es <u>N</u>o 10) Is the Applicant exempt from FCC regulatory fees? (N)Yes No (N<u>)Y</u>es <u>N</u>o 11) Does this application include a request for a Waiver of the Commission's Rule(s)? If 'Yes', attach an exhibit providing rule number(s) and explaining circumstances. 12) Are the frequencies or parameters requested in this filing covered by grandfathered privileges, <u>)Y</u>es <u>N</u>o previously approved by waiver, or functionally integrated with an existing station?

Applicant Information										
13) FCC Registration Number (FRN):										
0003291192										
14) Applicant/Licensee Legal Entity Type: (Select One ()Individual ()Unincorporated Association		st ()Gov	emn	nent Entity	()Corpora	ation	(X)Limited	Liability	Company
()General Partnership ()Limited Partnersh	nip ()L	.imited	Liability	y Pa	rtnership	()Consort	ium			
			-	•	·	, ,				
() Other:		11.6							1 /	Waa Na
15) If the Licensee name is being updated, is the updated party and for which proper Commission approve	ate a resu al has no	ılt from t been	the sa receiv	le (o /ed (r transter or proper	of control) of the notification not	e licens provid	se(s) to ded?	() <u>Y</u> es <u>N</u> o
16) First Name (if individual):	T	MI:	Last N	lame):				Suffix	-
17) Legal Entity Name (if other than individual):										
NEW CINGULAR WIRELESS PCS, LLC										
18) Attention To:										
National Regulatory Compliance										
19) P.O. Box:	And/Or	20)	Street /	Addr	ess:					
,			208 S	Aka	ard St, 2	0 F				
21) City:						22) State:		23) Zip Coo	de:	
Dallas						тх		75202		
24) Telephone Number:				25) Fax:					
(855)699-7073					•					
26) E-Mail Address:				<u> </u>						
FCCMW@att.com										
27) Demographics (Optional)										
Race:	Ethnic	city:					Gen	der:		
()American Indian or Alaska Native	())Hispar	nic or L	.atino)		()Male		
()Asian	())Not Hi	ispanic	oгL	atino		()Female		
()Black or African-American										
()Native Hawaiian or Other Pacific Islander										
()White										
eal Party in Interest										
28) Name of Real Party in Interest of Applicant (If diffe Applicant):	rent from			29)	FCC Reg	jistration Numbe	er (FRN	l) of Real Pai	ty in Int	erest:
contact Information (If different from the Applicant)										
) Check here if same as Applicant.										
30) First Name:		MI:			ame:					Suffix:
Jessica		J	°)uni						
31) Company Name: AT&T Services, Inc.										
32) Attention To: NRC										
33) P.O. Box:	And		Street A							
	/Or	²	08 S /	Aka	rd S t, 20					
35) City: Dallas				T	36) State TX				Code: 202	
38) Telephone Number: (855)699-7073				39)	Fax:					
40) E-Mail Address: FCCMW@att.com										

R	Regulatory Status										
Γ	41) This filing is for au	ithorization to provide	or use the follow	ving type(s) of ra	dio service	offering (enter al	l that apply):				
	() <u>C</u> ommon Carrier	r (<u>)N</u> on-Cornr	non Carrier () <u>P</u> rivate, inte	rnal comm	unications () <u>B</u> roadcast	Services	(Band M	anager
T	ype of Radio Service	•									
Γ	42) This filing is for au	uthorization to provide	e the following typ	oe(s) of radio ser	vice (choo:	se all that apply):					
	(<u>)F</u> ixed	(<u>)M</u> obile	(<u>)R</u>	adiolocation	() <u>S</u> atellite (sound) () <u>B</u> roadcas	st Servic	es	
Γ	43) Does the Applicar	nt propose to provide	service intercon	nected to the pub	lic telepho	ne network?			() <u>Y</u> es	<u>N</u> o
	alien Ownership Ques	, .	, .		explaining	g the circumstan	ces. In pre	paring the a	attachm	ent, refe	er to
Γ	44) Is the Applicant a	foreign government	or the representa	tive of any foreig	n governm	ent?			() <u>Y</u> es	<u>N</u> o
r	45) Is the Applicant ar	n alien or the represe	ntative of an alie	n?					() <u>Y</u> es	<u>N</u> o
ľ	46) Is the Applicant a	corporation organize	d under the laws	of any foreign go	overnment'	?			{) <u>Y</u> es	<u>N</u> o
l	47) Is the Applicant a their representatives, foreign country?	•					,		() <u>Y</u> es	<u>N</u> o

wned	s the Applicant directly or indirectly controlled by any other corporation of which more than one-fourth of the capital stock () Yes No is of record or voted by aliens or their representatives, or by a foreign government or representative thereof, or by any ration organized under the laws of a foreign country?
48b) I	f the answer to 47 or 48a is 'Y' select one of the choices below.
	The Applicant is exempt from the provisions of Section 310(b).
	It is not necessary to file a petition for declaratory ruling if the Applicant includes in the attachment required by Item 47 or Item 48a a showing that the requested license(s) is exempt from the provisions of Section 310(b).
	The Applicant has received a declaratory ruling(s) approving its foreign ownership, and the application involves only the acquisition of additional spectrum for the provision of a wireless service in a geographic coverage area for which the Applicant has been previously authorized.
	If checked, include in the attachment required by Item 47 or Item 48a the citation(s) of the applicable declaratory ruling(s) by DA/FCC number, the FCC Record citation, if available, release date, and a statement that there has been no change in the foreign ownership of the Applicant since the issuance of its ruling.
	The Applicant: (i) has received a declaratory ruling(s) approving its foreign ownership, but is not able to make the certification specified immediately above; or (ii) is an "affiliate" of a Licensee or Lessee/Sublessee that received a declaratory ruling(s) under 47 CFR § 1.5000(a) and is relying on the affiliate's ruling for purposes of filing this application as permitted under the affiliate's ruling and 47 CFR § 1.5004(b)
	If checked, and if the Applicant received its declaratory ruling(s) on or after August 9, 2013, include in the attachment required by Item 47 or Item 48a the citation(s) of the Applicant's declaratory ruling(s) by DA/FCC number, the FCC Record citation, if available, release date, and a statement that the Applicant is in compliance with the terms and conditions of its ruling and with the Commission's Rules.
	If checked, and if the Applicant received its declaratory ruling(s) prior to August 9, 2013, include in the attachment required by Item 48a a copy of a petition for declaratory ruling filed contemporaneously with the Commission to extend the Applicant's existing ruling(s) to cover the same radio service(s) and geographic coverage area(s) involved in the application. Alternatively, the Applicant may request a new declaratory ruling pursuant to Section 1.5000(a) of the Commission's Rules, 47 CFR § 1.5000 (a). Petitions for declaratory ruling may be filed electronically on the Internet through the International Bureau Filing System (IBFS) (with a copy attached hereto).
	If checked, and if the Applicant is relying on an affiliate's ruling for purposes of filing this application, include in the attachment required by Item 47 or Item 48a the citation(s) of the applicable declaratory ruling(s) by DA/FCC number, the FCC Record citation, if available, release date, and a statement that the Applicant is in compliance with the terms and conditions of the named affiliate's ruling and with the Commission's Rules. The Applicant must also include a certification of compliance signed by the named affiliate or other qualified entity as specified in 47 CFR § 1.5004(b). See Main Form Instructions for Items 47 or 48a, as applicable.
	The Applicant has not received a declaratory ruling approving its foreign ownership and is requesting a declaratory ruling under 47 CFR § 1.5004(b) in a petition filed contemporaneously with the Commission.
	If checked, include in the attachment required by Item 47 or 48a a copy of the petition for declaratory ruling filed contemporaneously with the Commission pursuant to 47 CFR § 1.5004(b). Petitions for declaratory ruling may be filed electronically on the Internet through the International Bureau Filing System (IBFS) (with a copy attached hereto).

Basic Qualification Questions			
49) Has the Applicant or any party to this application had any FCC station authorization, license or construction permit revoked or had any application for an initial, modification or renewal of FCC station authorization, license, or construction permit denied by the Commission?	on () <u>Y</u> es	<u>N</u> o
50) Has the Applicant or any party to this application, or any party directly or indirectly controlling the Applicant, ever been convicted of a felony by any state or federal court?	(<u>)Y</u> es	<u>N</u> o
51) Has any court finally adjudged the Applicant or any party directly or indirectly controlling the Applicant guilty of unlawfully monopolizing or attempting unlawfully to monopolize radio communication, directly or indirectly, through control of manufacture or sale of radio apparatus, exclusive traffic arrangement, or any other means or unfair methods of competition?	() <u>Y</u> es	<u>N</u> o
Note: If the answer to any of 49-51 is 'Y', attach an exhibit explaining the circumstances.			
Aeronautical Advisory Station (Unicom) Certification 52) () I certify that the station will be located on property of the airport to be served, and, in cases where the airport does not be tower, RCO, or FAA flight service station, that I have notified the owner of the airport and all aviation service organizations located within ten days prior to application.			
Broadband Radio Service and Educational Broadband Service Cable Cross-Ownership 53a) Will the requested facilities be used to provide multichannel video programming service?) Y es	Mo
	(7—	
53b) If the answer to question 53a is "Y", does the Applicant operate, control or have an attributable interest (as defined in 47 CFR § 27.1202) in a cable television system whose franchise area is located within the geographic service area of the requested facilities?	(<u>)Y</u> es	<u>M</u> O
Note: If the answer to question 53b is 'Y', attach an exhibit explaining how the Applicant complies with 47 CFR § 27.1202 or justifying a waiver of that rule. If a waiver of the Commission Rule(s) is being requested, Item 11a must be answered 'Y'.			
Broadband Radio Service and Educational Broadband Service (Part 27)			
54) (For EBS only) Does the Applicant comply with the programming requirements contained in 47 CFR § 27.1203?	() <u>Y</u> es	<u>N</u> o
Note: If the answer to item 54 is 'N', attach an exhibit explaining how the Applicant complies with 47 CFR § 27.1203 of the Commission's Rules or justifying a waiver of that rule. If a waiver of the Commission Rule(s) is being requested, Item 11a must answered 'Y'.	be		
55) (For BRS and EBS) Does the Applicant comply with 47 CFR §§ 27.50, 27.55, and 27.1221?	() <u>Y</u> es	<u>N</u> o
Note: If the answer to item 55 is 'N', attach an exhibit justifying a waiver of that rule(s). If a waiver of the Commission Rule(s) is being requested, Item 11a must be answered 'Y'.	>		
For Applicants Who Participated in an Auction			
56) Is the Applicant a qualifying rural wireless partnership or a member of a qualifying rural wireless partnership?	() <u>Y</u> es	<u>N</u> o
Note: If the answer to item 56 is 'Y', attach an exhibit listing all mombers of the qualifying rural wireless partnership, including the FRN numbers.	:heir		
For Renewal Applicants			
_57) Operation/Performance Requirement Certification			
[For a site-based license]: Applicant certifies that it is continuing to operate consistent with its most recently filed construction notification (or most recent authorization, if no construction notification was required).	()	<u>Y</u> es <u>N</u> o	
[For a geographic license, commercial service - licensee in its initial license term with an interim performance requirement]: Applicant certifies that it has met its interim performance requirement, that over the portion of the license term	()	<u>Y</u> es <u>N</u> o	
following the interim performance requirement, it continues to use its facilities to provide at least the level of service required by its interim performance requirement, it has met its final performance requirement, and it continues to use its facilities to provide at least the level of service required by its final performance requirement through the end of the license term.			
For a geographic license, commercial service - licensee in its initial license term with no interim performance requirement]: Applicant certifies that it has met its final performance requirement and it continues to use its facilities to provide at least the level of service required by its final performance requirement through the end of the license term. [Note: licensee must provide a showing demonstrating that the final performance requirement has been met, either separately in a timely application for notification of completion of construction, or as part of its renewal application, depending on the radio service.]	()	<u>Y</u> es <u>N</u> o	
[For a geographic license, commercial service - licensee in any subsequent term]: Applicant certifies that it continues to use its facilities to provide at least the level of service required by its final performance requirement through the end of any subsequent license terms.	()	Yes No	
[For a geographic license, private systems - licensee in its initial license term with an interim performance requirement]: Applicant certifies that it has met its interim performance requirement, that over the portion of the license term following the interim performance requirement, it continues to use its facilities to further its private business or public interest/public safety communications needs at or above the level required to meet its interim performance requirement, it has met its final performance requirement, and it continues to use its facilities to provide at least the level of operation required by its final performance requirement through the end of the license term.	()	<u>Y</u> es <u>N</u> o	
For a geographic license, private systems - licensee in its initial license term with no interim performance requirement]: Applicant certifies that it has met its final performance requirement, it continues to use its facilities to further its private business or public interest/public safefy communications needs, and it continues to use its facilities to provide at least the level of operation required by its final performance requirement through the end of the license term. [Note: licensee must provide a showing demonstrating that the final performance requirement has been met, either separately in a timely application for notification of completion of construction, or as part of its renewal application, depending on the radio service.]	()	<u>Y</u> es <u>N</u> o	

For a geographic license, private systems - licensee in any subsequent term]: Applicant certifies that it continues to use s facilities to further its private business or public interest/public safety communications needs at or above the level required to neet its final performance requirement through the end of any subsequent license terms.	() <u>Y</u> es <u>N</u> o
For a partitioned or disaggregated license without a performance requirement, for the first renewal application filed fter effective date of the rules]: Applicant certifies that the partitioned and/or disaggregated license that is the subject of this enewal application has no separate performance requirement and that this is the first renewal of this license filed subsequent to be effective date of the rules.	() <u>Y</u> es <u>N</u> o
For a partitioned or disaggregated license without a performance requirement, for any subsequent renewal filings]: pplicant certifies that it continues to use its facilities to provide service or to further the applicant's private business or public nterest/public safety needs.	() <u>Y</u> es <u>N</u> o
discontinuance of Service Certification	
58) Applicant certifies that no permanent discontinuance of service or operation, as applicable, occurred during its current license term.	() <u>Y</u> es <u>N</u> o
Note: If the response to either item 57 or item 58 is 'N', attach an exhibit that demonstrates that over the course of the license term, the Applicant provided and continues to provide service to the public, or operated and continues to operate the license to meet the Applicant's private business or public interest/public safety communications needs. This exhibit must include a detailed description of the Applicant's provision of service or, when allowed under the relevant service rules or pursuant to waiver, use of the spectrum for private business or public interest/public safety communications needs, during the entire license period and address, as applicable: 1) the level and quality of service provided by the applicant (e.g., the population served, the area served, the number of subscribers, the services offered); (2) the date service commenced, whether service was ever interrupted, and the duration of any interruption or outage; (3) the extent to which service is provided to rural areas; (4) the extent to which service is provided to qualifying tribal land as defined in 47 CFR § 1.2110(e)(3)(i); and (5) any other factors associated with the level of service to the public. The licensee may note in its exhibit: 1) any grant(s) of waiver or extension of a performance deadline or license renewal subject to meeting a performance requirement; or 2) if the final performance deadline and/or expiration date for the license accelerated because the licensee did not meet an interim performance requirement.	
egulatory Compliance Certification [same for all]	() <u>Y</u> es <u>N</u> o
tegulatory Compliance Certification [same for all] 59) Applicant certifies that it has substantially complied with all applicable FCC rules, policies, and the Communications Act of 1934, as amended.	

General Certification Statements

- 1) The Applicant waives any claim to the use of any particular frequency or of the electromagnetic spectrum as against the regulatory power of the United States because of the previous use of the same, whether by license or otherwise, and requests an authorization in accordance with this application.
- 2) The Applicant certifies that grant of this application would not cause the Applicant to be in violation of any pertinent cross-ownership or attribution rules.*

 *If the Applicant has sought a waiver of any such rule in connection with this application, it may make this certification subject to the outcome of the waiver request.
- 3) The Applicant certifies that all statements made in this application and in the exhibits, attachments, or documents incorporated by reference are material, are part of this application, and are true, complete, correct, and made in good faith.
- 4) The Applicant certifies that neither the Applicant nor any other party to the application is subject to a denial of Federal benefits pursuant to § 5301 of the Anti-Drug Abuse Act of 1988, 21 U.S.C. § 862, because of a conviction for possession or distribution of a controlled substance. This certification does not apply to applications filed in services exempted under § 1.2002(c) of the rules, 47 CFR § 1.2002(c). See 47 CFR § 1.2002(b) for the definition of "party to the application" as used in this certification.
- 5) The Applicant certifies that it either (1) has current required ownership data on file with the Commission, (2) is filing updated ownership data simultaneously with this application, or (3) is not required to file ownership data under the Commission's Rules.
- 6) The Applicant certifies that the facilities, operations, and transmitters for which this authorization is hereby requested are either: (1) categorically excluded from routine environmental evaluation for RF exposure as set forth in 47 CFR § 1.1307(b); or, (2) have been found not to cause human exposure to levels of radiofrequency radiation in excess of the limits specified in 47 CFR §§ 1.1310 and 2.1093; or, (3) are the subject of one or more Environmental Assessments filed with the Commission.
- 7) The Applicant certifies that it has reviewed the appropriate Commission Rules defining eligibility to hold the requested license(s) and is eligible to hold the requested license(s).
- 8) The Applicant certifies that it is not in default on any payment for Commission licenses and that it is not delinquent on any non-tax debt owed to any federal agency.
- The Applicant certifies that the Applicant and all of the related individuals and entities required to be disclosed on this application and FCC Form 602 (FCC Ownership Disclosure Information for the Wireless Telecommunications Services) are not person(s) who have been, for reasons of national security, barred by any agency of the Federal Government from bidding on a contract, participating in an auction, or receiving a grant. This certification applies only to applications for licenses for spectrum that is required by Sections 6103, 6401-6403 of the Middle Class Tax Relief and Job Creation Act of 2012, codified at 47 U.S.C. §§ 309, 1413, 1451-1452, to be assigned by a system of competitive bidding under 47 U.S.C. § 309(j).

Signature 60) Typed or Printed Name of Party Authorized to Sign

First Name:	MI:	Last Name:		Suffix:
Jessica		Dunk		
61) Title: Assistant Secretary - Compliance				
Signature:			62) Date:	
Jessica Dunk			01/22/20)24

FAILURE TO SIGN THIS APPLICATION MAY RESULT IN DISMISSAL OF THE APPLICATION AND FORFEITURE OF ANY FEES PAID.

Upon grant of this license application, the Licensee may be subject to certain construction or coverage requirements. Failure to meet the construction or coverage requirements will result in termination of the license. Consult appropriate FCC regulations to determine the construction or coverage requirements that apply to the type of license requested in this application.

WILLFUL FALSE STATEMENTS MADE ON THIS FORM OR ANY ATTACHMENTS ARE PUNISHABLE BY FINE AND/OR IMPRISONMENT (U.S. Code, Title 18, § 1001) AND/OR REVOCATION OF ANY STATION LICENSE OR CONSTRUCTION PERMIT (U.S. Code, Title 47, § 312(a)(1)), AND/OR FORFEITURE (U.S. Code, Title 47, § 503).

FCC 601 Schedule F

Technical Data Schedule for the Cellular and Air-ground (Commercial Aviation) Radiotelephone Services (Part 22)

Approved by OMB 3060 - 0798 See 601 Main Form Instructions

Cellular Unserved Area Information

	whether this is a Ne	() Yes () No			
Ma	2) arket Designator		3) Market Name	5) Channel Block	
Control P	oints				
6) Action A/M/D	7) Control Poi Number			8) Location wn, County/Borough/Parish, State	9) Telephone Number
Commercia	al Air-ground Tecl	nnical Parameters	(Antenna Data)		
10) Action A/M/D	11) Channel Block	12) Location Number	13) Antenna Number	14) Height to Tip of Antenna AGL (meters)	15) Maximum ERP (watts)

Cellular Radial Data

16) Action: () <u>A</u> dd <u>M</u> odify	D elete 17) Location Numl	ber:	
10) Identify whether this is a New or	Madification application using the	non DCD mothodology (in accordance with	() Non-PSD
		non-PSD methodology (in accordance with ordance with 47 CFR § 22.911(c)).	() Non-PSD () PSD
47 CFR § 22.911(a) of (b)), of u	sing the F3D methodology (in acco	ordance with 47 CFR 3 22.911(c)).	() F3D
19) Sector Number:	0		
10) Code Hambon			
20) Provide the Maximum ERP in wa	atts/MHz (per sector) if the PSD or	otion for determining the CGSA was selected un	der Item 18 of this Schedule F.
		· ·	
			Watts/MHz
		equesting that the CGSA boundary be determine	ed () Yes
		(c)), have you attached the required exhibit?	() No
If 'N/A', attach an exhibit explain	ing the circumstances.		() N/A – Not applicable
22) Antenna Number:			
OO) Describe the Marriage EDD	- Us (s as Folia is a) if the New POF	Destination for determining the OOOA was related	d de a
I tem 18 of this Schedule F.	atts (per emission) if the Non-PSL	O option for determining the CGSA was selected	d under
l litem 16 of this Schedule F.			Watts
			vvatts
24) If this location/Non-PSD antenna	contributes to the CGSA, are you	requesting that the CGSA boundary be determi	ned () Yes No
	under 47 CFR § 22.911(b) (non-F		(, _== ==
If 'Yes', attach an exhibit explaini		- /	
	g		
25-27) If this location contributes to the	ne CGSA and you are requesting t	that the CGSA boundary be determined using th	e Non-
PSD methodology (in accordance wit	th 47 CFR § 22.911(a) or (b)), plea	ase provide the following information:	
		1	
.	25)	26)	27)
Azimuth	Antenna Height AAT	Transmitting ERP	Distance to CGSA
(degrees from true north)	(meters)	(watts)	(kilometers)
0°			
45°	`		
90°			
135°	1		
100			
4000	+		
180°			
225°			
270°			
315°	+		

I certify that the proposed Cellular base or repeater stations comply with the ERP limits and all other applicable requirements in the Commission's rules, including 47 CFR § 22.913.

REFERENCE COPY

This is not an official FCC license. It is a record of public information contained in the FCC's licensing database on the date that this reference copy was generated. In cases where FCC rules require the presentation, posting, or display of an FCC license, this document may not be used in place of an official FCC license.



Federal Communications Commission Wireless Telecommunications Bureau

RADIO STATION AUTHORIZATION

LICENSEE: NEW CINGULAR WIRELESS PCS, LLC

ATTN: NATIONAL REGULATORY COMPLIANCE NEW CINGULAR WIRELESS PCS, LLC 208 S AKARD ST, 20F DALLAS, TX 75202

Call Sigu KNLF256	File Number
Radio	Service
CW - PCS	Broadband

FCC Registration Number (FRN): 0003291192

Grant Date 05-26-2015	Effective Date 01-24-2024	Expiration Date 06-23-2025	Priut Date
Market Number MTA028		nel Block B	Sub-Market Designator 19
	Market Memphis	t Name -Jackson	
st Build-out Date 06-23-2000	2nd Build-out Date 06-23-2005	3rd Build-out Date	4th Build-out Date

Waivers/Conditions:

This authorization is subject to the condition that, in the event that systems using the same frequencies as granted herein are authorized in an adjacent foreign territory (Canada/United States), future coordination of any base station transmitters within 72 km (45 miles) of the United States/Canada border shall be required to eliminate any harmful interference to operations in the adjacent foreign territory and to ensure continuance of equal access to the frequencies by both countries.

This authorization is subject to the condition that the remaining balance of the winning bid amount will be paid in accordance with Part 1 of the Commission's rules, 47 C.F.R. Part 1.

Conditions:

Pursuant to §309(h) of the Communications Act of 1934, as amended, 47 U.S.C. §309(h), this license is subject to the following conditions: This license shall not vest in the licensee any right to operate the station nor any right in the use of the frequencies designated in the license beyond the term thereof nor in any other manner than authorized herein. Neither the license nor the right granted thereunder shall be assigned or otherwise transferred in violation of the Communications Act of 1934, as amended. See 47 U.S.C. § 310(d). This license is subject in terms to the right of use or control conferred by §706 of the Communications Act of 1934, as amended. See 47 U.S.C. §606.

This license may not authorize operation throughout the entire geographic area or spectrum identified on the hardcopy version. To view the specific geographic area and spectrum authorized by this license, refer to the Spectrum and Market Area information under the Market Tab of the license record in the Universal Licensing System (ULS). To view the license record, go to the ULS homepage at http://wireless.fcc.gov/uls/index.htm?job=home and select "License Search". Follow the instructions on how to search for license information.

Licensee Name: NEW CINGULAR WIRELESS PCS, LLC

Call Sign: KNLF256 File Number: Print Date:

This license is conditioned upon compliance with the provisions of Applications of AT&T Wireless Services, Inc. and Cingular Wireless Corporation For Consent to Transfer Control of Licenses and Authorizations, Memorandum Opinion and Order, FCC 04-255 (rel. Oct. 26, 2004).

Spectrum Lease Associated with this License. See Spectrum Leasing Arrangement Letter dated 12/06/2004 and File # 0001918522.

The Spectrum Leasing Arrangement, which became effective upon approval of application file number 0001918522 was terminated, in part, on 03/03/2005. See file number 0002072114.

The Spectrum Leasing Arrangement, which became effective upon approval of application file number 0001918522 was terminated, in part, on 03/10/2005. See file number 0002092570.

The Spectrum Leasing Arrangement, which became effective upon approval of application file number 0001918522, was terminated on 04/14/2005. See file number 0002135370.

Commission approval of this application and the licenses contained therein are subject to the conditions set forth in the Memorandum Opinion and Order, adopted on December 29, 2006 and released on March 26, 2007, and revised in the Order on Reconsideration, adopted and released on March 26, 2007. See AT&T Inc. and BellSouth Corporation Application for Transfer of Control, WC Docket No. 06-74, Memorandum Opinion and Order, FCC 06-189 (rel. Mar. 26, 2007); AT&T Inc. and BellSouth Corporation, WC Docket No. 06-74, Order on Reconsideration, FCC 07-44 (rel. Mar. 26, 2007).

Licensee Name: NEW CINGULAR WIRELESS PCS, LLC

Call Sign: KNLF256 File Number: Print Date:

700 MHz Relicensed Area Information:

Market Name Buildout Deadline Buildout Notification Status

Reference Copy Only. Do Not Mail to the FCC as an Application.

Submitted: 01/23/2024 at 17:43:02

File Number: 0010873710

FCC 601 Main Form

FCC Application for Radio Service Authorization: Wireless Telecommunications Bureau Public Safety and Homeland Security Bureau

Approved by OMB

3060 - 0798

See instructions for public burden estimate

1)	Radio Service Code:		1a) Existing Radio 9	Service Code:			
	CW						
	eral Information						
2)	MD - Modification RM	- Renewal Only I - Renewal/Modificati - Cancellation of Lice	ion WD - Withdra	trative Update wal of Application red Location/Link		ed Notifications sts for Extension (of Time
3a)	If this application is for a Dem attach the required exhibit as					ind (N) <u>M S N/A</u>
3b)	If this application is for Spec Refer to Rule 1.915 for an ex				'Y'; otherwise enter	'N'. () <u>Y</u> es <u>N</u> o
4)	If this application is for an Arcurrently on file with the FCC		wal, enter the file n	umber of the pending	g application	Fil	e Number
5)	If this application is for a Moor Administrative Update, en If this is a request for Registe	iter the call sign of the	e existing FCC licen	se.		I	Call Sign NLF256
6a)	If this application is for a New authorization expiration date			al/Modification, ente	r the requested	MN	I DD
6b)	If this application is for a Rer is the license used to provid purposes or to meet the lice	e service to customer	s (C), or is the licen	se used for private b	usiness (internal)	, () <u>C</u> <u>P</u>
7) Is	this application "major" as del radio service rules found in certain site-specific applicati	Parts 22 and 90 of t	the Commission's F	Rules? (NOTE: This	question only appli	cable (es to) <u>Y</u> es <u>N</u> o
8)	Are attachments (other than a	ssociated schedules)	being filed with this	application?		() <u>Y</u> es <u>N</u> o
Fees	, Waivers, and Exemptions						
	s the Applicant exempt from F	CC application fees?				(1	N <u>)Y</u> es <u>N</u> o
10)	Is the Applicant exempt from	FCC regulatory fees'	?			(1	N <u>)Y</u> es <u>N</u> o
11)	Does this application include Rule(s)? If 'Yes', attach an e circumstances.	a request for a Waive exhibit providing rule	er of the Commissio number(s) and expl	n's aining		(1	N <u>)Y</u> es <u>N</u> o
12)	Are the frequencies or param previously approved by wait	neters requested in th ver, or functionally int	is filing covered by egrated with an exis	grandfathered privile sting station?	ges,	(<u>)Y</u> es <u>N</u> o

Applicant Information										
13) FCC Registration Number (FRN):										
0003291192										
14) Applicant/Licensee Legal Entity Type: (Select One ()Individual ()Unincorporated Association		st ()Gov	emr	ment Entity	(X)Corpora	ation	()Limited	Liability	Company
()General Partnership ()Limited Partnersh	nip ()L	imited	Liabilit	у Ра	ırtnership	()Consort	tium			
				-	·					
() Other:									1 /	W N-
15) If the Licensee name is being updated, is the updated and for which proper Commission approve	ate a resu al has no	ılt from t been	the sa receiv	ile (d ved	or transfer or proper	of control) of the notification no	e licens t provid	se(s) to led?	(<u>)Y</u> es <u>N</u> o
16) First Name (if individual):	1	MI:	Last N	Name	e:				Suffix	-
17) Legal Entity Name (if other than individual):										
NEW CINGULAR WIRELESS PCS, LLC										
18) Attention To:										
National Regulatory Compliance										
19) P.O. Box:	And/Or	20)	Street	Add	ress:					
			208 S	Ak	ard St, 2)F				
21) City:						22) State:		23) Zip Coo	le:	
Dallas						TX		75202		
24) Telephone Number:				25) Fax:					
(855)699-7073					(214)74	6-6410				
26) E-Mail Address:										
FCCMW@att.com										
27) Demographics (Optional)										
Race:	Ethnic						Gen			
()American Indian or Alaska Native)Hispaı	nic or L	_atın	0		1)Male		
()Asian	())Not Hi	ispanic	or L	_atino		()Female		
()Black or African-American										
()Native Hawaiian or Other Pacific Islander										
()White										
eal Party in Interest										
28) Name of Real Party in Interest of Applicant (If diffe Applicant):	erent from			29) FCC Reg	istration Numb	er (FRN	l) of Real Par	ty in Int	erest:
 contact Information (If different from the Applicant)) Check here if same as Applicant. 										
30) First Name:		MI:			lame:					Suffix:
Jessica		J		Dun	k					
31) Company Name: AT&T Services, Inc.										
32) Attention To: NRC										
33) P.O. Box:	And	34) S	Street A	\ddr	ess:					
	/Or	2	08 S /	Aka	rd S t, 20	F				
35) City: Dallas					36) State TX				Code: 202	
38) Telephone Number: (855)699-7073				39)	Fax: (214)740	5-6410		'		
40) E-Mail Address: FCCMW@att.com					·					

Re	gulatory Status	3												
4	1) This filing is fo	or authoriz	ation to provide	or use the f	ollowii	ng type(s) of	radio servic	e offering (e	nter all th	nat apply):				
(<u>)C</u> ommon Ca	arrier () <u>N</u> on-Comm	on Carrier	() <u>P</u> rivate, in	iternal comm	nunications	()	<u>Broadcast</u>	Services	() <u>B</u> and <u>N</u>	anager
Туј	pe of Radio Sei	rvice												
42	2) This filing is fo	or authoriz	ation to provide	the following	g type	(s) of radio s	ervice (choo	se all that a	pply):					
(<u>)F</u> ixed	(<u>)M</u> obile	(<u>)R</u> ad	liolocation	() <u>S</u> atellite (sound)	() <u>B</u> roadca	st Servi	ces	
43	3) Does the App	olicant prop	ose to provide s	ervice inter	conne	cted to the p	ublic telepho	ne network	?			{) <u>Y</u> es	<u>N</u> o
			(If any answer				nt explainin	g the circu	mstance	es. In pre	paring the	attachn	nent, ref	er to
44	4) Is the Applica	int a foreig	n government or	the represe	entativ	e of any fore	eign governn	nent?				() <u>Y</u> es	<u>N</u> o
43	5) Is the Applica	int an alier	or the represen	tative of an	alien?	,						() <u>Y</u> es	<u>N</u> o
46	6) Is the Applica	int a corpo	ration organized	under the l	aws o	f any foreign	government	?				{) <u>Y</u> es	<u>N</u> o
th			ration of which n a foreign govern							-		() <u>Y</u> e:	<u> М</u> о

wned	s the Applicant directly or indirectly controlled by any other corporation of which more than one-fourth of the capital stock () Yes No is of record or voted by aliens or their representatives, or by a foreign government or representative thereof, or by any ration organized under the laws of a foreign country?
48b) I	f the answer to 47 or 48a is 'Y' select one of the choices below.
	The Applicant is exempt from the provisions of Section 310(b).
	It is not necessary to file a petition for declaratory ruling if the Applicant includes in the attachment required by Item 47 or Item 48a a showing that the requested license(s) is exempt from the provisions of Section 310(b).
	The Applicant has received a declaratory ruling(s) approving its foreign ownership, and the application involves only the acquisition of additional spectrum for the provision of a wireless service in a geographic coverage area for which the Applicant has been previously authorized.
	If checked, include in the attachment required by Item 47 or Item 48a the citation(s) of the applicable declaratory ruling(s) by DA/FCC number, the FCC Record citation, if available, release date, and a statement that there has been no change in the foreign ownership of the Applicant since the issuance of its ruling.
	The Applicant: (i) has received a declaratory ruling(s) approving its foreign ownership, but is not able to make the certification specified immediately above; or (ii) is an "affiliate" of a Licensee or Lessee/Sublessee that received a declaratory ruling(s) under 47 CFR § 1.5000(a) and is relying on the affiliate's ruling for purposes of filing this application as permitted under the affiliate's ruling and 47 CFR § 1.5004(b)
	If checked, and if the Applicant received its declaratory ruling(s) on or after August 9, 2013, include in the attachment required by Item 47 or Item 48a the citation(s) of the Applicant's declaratory ruling(s) by DA/FCC number, the FCC Record citation, if available, release date, and a statement that the Applicant is in compliance with the terms and conditions of its ruling and with the Commission's Rules.
	If checked, and if the Applicant received its declaratory ruling(s) prior to August 9, 2013, include in the attachment required by Item 48a a copy of a petition for declaratory ruling filed contemporaneously with the Commission to extend the Applicant's existing ruling(s) to cover the same radio service(s) and geographic coverage area(s) involved in the application. Alternatively, the Applicant may request a new declaratory ruling pursuant to Section 1.5000(a) of the Commission's Rules, 47 CFR § 1.5000 (a). Petitions for declaratory ruling may be filed electronically on the Internet through the International Bureau Filing System (IBFS) (with a copy attached hereto).
	If checked, and if the Applicant is relying on an affiliate's ruling for purposes of filing this application, include in the attachment required by Item 47 or Item 48a the citation(s) of the applicable declaratory ruling(s) by DA/FCC number, the FCC Record citation, if available, release date, and a statement that the Applicant is in compliance with the terms and conditions of the named affiliate's ruling and with the Commission's Rules. The Applicant must also include a certification of compliance signed by the named affiliate or other qualified entity as specified in 47 CFR § 1.5004(b). See Main Form Instructions for Items 47 or 48a, as applicable.
	The Applicant has not received a declaratory ruling approving its foreign ownership and is requesting a declaratory ruling under 47 CFR § 1.5004(b) in a petition filed contemporaneously with the Commission.
	If checked, include in the attachment required by Item 47 or 48a a copy of the petition for declaratory ruling filed contemporaneously with the Commission pursuant to 47 CFR § 1.5004(b). Petitions for declaratory ruling may be filed electronically on the Internet through the International Bureau Filing System (IBFS) (with a copy attached hereto).

Basic Qualification Questions			
49) Has the Applicant or any party to this application had any FCC station authorization, license or construction permit revoked or had any application for an initial, modification or renewal of FCC station authorization, license, or construction permit denied by the Commission?	on () <u>Y</u> es	<u>N</u> o
50) Has the Applicant or any party to this application, or any party directly or indirectly controlling the Applicant, ever been convicted of a felony by any state or federal court?	(<u>)Y</u> es	<u>N</u> o
51) Has any court finally adjudged the Applicant or any party directly or indirectly controlling the Applicant guilty of unlawfully monopolizing or attempting unlawfully to monopolize radio communication, directly or indirectly, through control of manufacture or sale of radio apparatus, exclusive traffic arrangement, or any other means or unfair methods of competition?	() <u>Y</u> es	<u>N</u> o
Note: If the answer to any of 49-51 is 'Y', attach an exhibit explaining the circumstances.			
Aeronautical Advisory Station (Unicom) Certification 52) () I certify that the station will be located on property of the airport to be served, and, in cases where the airport does not be tower, RCO, or FAA flight service station, that I have notified the owner of the airport and all aviation service organizations located within ten days prior to application.			
Broadband Radio Service and Educational Broadband Service Cable Cross-Ownership 53a) Will the requested facilities be used to provide multichannel video programming service?) Y es	No
	(7—	
53b) If the answer to question 53a is "Y", does the Applicant operate, control or have an attributable interest (as defined in 47 CFR § 27.1202) in a cable television system whose franchise area is located within the geographic service area of the requested facilities?	(<u>)Y</u> es	<u>N</u> O
Note: If the answer to question 53b is 'Y', attach an exhibit explaining how the Applicant complies with 47 CFR § 27.1202 or justifying a waiver of that rule. If a waiver of the Commission Rule(s) is being requested, Item 11a must be answered 'Y'.			
Broadband Radio Service and Educational Broadband Service (Part 27)			
54) (For EBS only) Does the Applicant comply with the programming requirements contained in 47 CFR § 27.1203?	() <u>Y</u> es	<u>N</u> o
Note: If the answer to item 54 is 'N', attach an exhibit explaining how the Applicant complies with 47 CFR § 27.1203 of the Commission's Rules or justifying a waiver of that rule. If a waiver of the Commission Rule(s) is being requested, Item 11a must answered 'Y'.	be		
55) (For BRS and EBS) Does the Applicant comply with 47 CFR §§ 27.50, 27.55, and 27.1221?	() <u>Y</u> es	<u>N</u> o
Note: If the answer to item 55 is 'N', attach an exhibit justifying a waiver of that rule(s). If a waiver of the Commission Rule(s) is being requested, Item 11a must be answered 'Y'.	>		
For Applicants Who Participated in an Auction			
56) Is the Applicant a qualifying rural wireless partnership or a member of a qualifying rural wireless partnership?	() <u>Y</u> es	<u>N</u> o
Note: If the answer to item 56 is 'Y', attach an exhibit listing all mombers of the qualifying rural wireless partnership, including the FRN numbers.	:heir		
For Renewal Applicants			
_57) Operation/Performance Requirement Certification			
[For a site-based license]: Applicant certifies that it is continuing to operate consistent with its most recently filed construction notification (or most recent authorization, if no construction notification was required).	()	<u>Y</u> es <u>N</u> o	
[For a geographic license, commercial service - licensee in its initial license term with an interim performance requirement]: Applicant certifies that it has met its interim performance requirement, that over the portion of the license term	()	<u>Y</u> es <u>N</u> o	
following the interim performance requirement, it continues to use its facilities to provide at least the level of service required by its interim performance requirement, it has met its final performance requirement, and it continues to use its facilities to provide at least the level of service required by its final performance requirement through the end of the license term.			
For a geographic license, commercial service - licensee in its initial license term with no interim performance requirement]: Applicant certifies that it has met its final performance requirement and it continues to use its facilities to provide at least the level of service required by its final performance requirement through the end of the license term. [Note: licensee must provide a showing demonstrating that the final performance requirement has been met, either separately in a timely application for notification of completion of construction, or as part of its renewal application, depending on the radio service.]	()	<u>Y</u> es <u>N</u> o	
[For a geographic license, commercial service - licensee in any subsequent term]: Applicant certifies that it continues to use its facilities to provide at least the level of service required by its final performance requirement through the end of any subsequent license terms.	()	Yes No	
[For a geographic license, private systems - licensee in its initial license term with an interim performance requirement]: Applicant certifies that it has met its interim performance requirement, that over the portion of the license term following the interim performance requirement, it continues to use its facilities to further its private business or public interest/public safety communications needs at or above the level required to meet its interim performance requirement, it has met its final performance requirement, and it continues to use its facilities to provide at least the level of operation required by its final performance requirement through the end of the license term.	()	<u>Y</u> es <u>N</u> o	
For a geographic license, private systems - licensee in its initial license term with no interim performance requirement]: Applicant certifies that it has met its final performance requirement, it continues to use its facilities to further its private business or public interest/public safefy communications needs, and it continues to use its facilities to provide at least the level of operation required by its final performance requirement through the end of the license term. [Note: licensee must provide a showing demonstrating that the final performance requirement has been met, either separately in a timely application for notification of completion of construction, or as part of its renewal application, depending on the radio service.]	()	<u>Y</u> es <u>N</u> o	

For a geographic license, private systems - licensee in any subsequent term]: Applicant certifies that it continues to use s facilities to further its private business or public interest/public safety communications needs at or above the level required to neet its final performance requirement through the end of any subsequent license terms.	() <u>Y</u> es <u>N</u> o
For a partitioned or disaggregated license without a performance requirement, for the first renewal application filed fter effective date of the rules]: Applicant certifies that the partitioned and/or disaggregated license that is the subject of this enewal application has no separate performance requirement and that this is the first renewal of this license filed subsequent to be effective date of the rules.	() <u>Y</u> es <u>N</u> o
For a partitioned or disaggregated license without a performance requirement, for any subsequent renewal filings]: pplicant certifies that it continues to use its facilities to provide service or to further the applicant's private business or public nterest/public safety needs.	() <u>Y</u> es <u>N</u> o
discontinuance of Service Certification	
58) Applicant certifies that no permanent discontinuance of service or operation, as applicable, occurred during its current license term.	() <u>Y</u> es <u>N</u> o
Note: If the response to either item 57 or item 58 is 'N', attach an exhibit that demonstrates that over the course of the license term, the Applicant provided and continues to provide service to the public, or operated and continues to operate the license to meet the Applicant's private business or public interest/public safety communications needs. This exhibit must include a detailed description of the Applicant's provision of service or, when allowed under the relevant service rules or pursuant to waiver, use of the spectrum for private business or public interest/public safety communications needs, during the entire license period and address, as applicable: 1) the level and quality of service provided by the applicant (e.g., the population served, the area served, the number of subscribers, the services offered); (2) the date service commenced, whether service was ever interrupted, and the duration of any interruption or outage; (3) the extent to which service is provided to rural areas; (4) the extent to which service is provided to qualifying tribal land as defined in 47 CFR § 1.2110(e)(3)(i); and (5) any other factors associated with the level of service to the public. The licensee may note in its exhibit: 1) any grant(s) of waiver or extension of a performance deadline or license renewal subject to meeting a performance requirement; or 2) if the final performance deadline and/or expiration date for the license accelerated because the licensee did not meet an interim performance requirement.	
egulatory Compliance Certification [same for all]	() <u>Y</u> es <u>N</u> o
tegulatory Compliance Certification [same for all] 59) Applicant certifies that it has substantially complied with all applicable FCC rules, policies, and the Communications Act of 1934, as amended.	

General Certification Statements

- 1) The Applicant waives any claim to the use of any particular frequency or of the electromagnetic spectrum as against the regulatory power of the United States because of the previous use of the same, whether by license or otherwise, and requests an authorization in accordance with this application.
- 2) The Applicant certifies that grant of this application would not cause the Applicant to be in violation of any pertinent cross-ownership or attribution rules.*

 *If the Applicant has sought a waiver of any such rule in connection with this application, it may make this certification subject to the outcome of the waiver request.
- 3) The Applicant certifies that all statements made in this application and in the exhibits, attachments, or documents incorporated by reference are material, are part of this application, and are true, complete, correct, and made in good faith.
- 4) The Applicant certifies that neither the Applicant nor any other party to the application is subject to a denial of Federal benefits pursuant to § 5301 of the Anti-Drug Abuse Act of 1988, 21 U.S.C. § 862, because of a conviction for possession or distribution of a controlled substance. This certification does not apply to applications filed in services exempted under § 1.2002(c) of the rules, 47 CFR § 1.2002(c). See 47 CFR § 1.2002(b) for the definition of "party to the application" as used in this certification.
- 5) The Applicant certifies that it either (1) has current required ownership data on file with the Commission, (2) is filing updated ownership data simultaneously with this application, or (3) is not required to file ownership data under the Commission's Rules.
- 6) The Applicant certifies that the facilities, operations, and transmitters for which this authorization is hereby requested are either: (1) categorically excluded from routine environmental evaluation for RF exposure as set forth in 47 CFR § 1.1307(b); or, (2) have been found not to cause human exposure to levels of radiofrequency radiation in excess of the limits specified in 47 CFR §§ 1.1310 and 2.1093; or, (3) are the subject of one or more Environmental Assessments filed with the Commission.
- 7) The Applicant certifies that it has reviewed the appropriate Commission Rules defining eligibility to hold the requested license(s) and is eligible to hold the requested license(s).
- 8) The Applicant certifies that it is not in default on any payment for Commission licenses and that it is not delinquent on any non-tax debt owed to any federal agency.
- The Applicant certifies that the Applicant and all of the related individuals and entities required to be disclosed on this application and FCC Form 602 (FCC Ownership Disclosure Information for the Wireless Telecommunications Services) are not person(s) who have been, for reasons of national security, barred by any agency of the Federal Government from bidding on a contract, participating in an auction, or receiving a grant. This certification applies only to applications for licenses for spectrum that is required by Sections 6103, 6401-6403 of the Middle Class Tax Relief and Job Creation Act of 2012, codified at 47 U.S.C. §§ 309, 1413, 1451-1452, to be assigned by a system of competitive bidding under 47 U.S.C. § 309(j).

Signature 60)Typed or Printed Name of Party Authorized to Sign First Name: MI: Last Name:

First Name:	MI:	Last Name:	Suffix:
Jessica		Dunk	
61) Title: Assistant Secretary - Compliance			
Signature:			62) Date:
Jessica Dunk			01/23/2024
FAILURE TO SIGN THIS APPLICATION MAY RESULT IN D	ISMISSAL	OF THE APPLICATION AND FORFEITURE OF	ANY FEES PAID.

Upon grant of this license application, the Licensee may be subject to certain construction or coverage requirements. Failure to meet the construction or coverage requirements will result in termination of the license. Consult appropriate FCC regulations to determine the construction or coverage requirements that apply to the type of license requested in this application.

WILLFUL FALSE STATEMENTS MADE ON THIS FORM OR ANY ATTACHMENTS ARE PUNISHABLE BY FINE AND/OR IMPRISONMENT (U.S. Code, Title 18, § 1001) AND/OR REVOCATION OF ANY STATION LICENSE OR CONSTRUCTION PERMIT (U.S. Code, Title 47, § 312(a)(1)), AND/OR FORFEITURE (U.S. Code, Title 47, § 503).

Reference Copy Only. Do Not Mail to the FCC as an Application.

FCC Application or Notification for Spectrum Leasing Arrangement/ FCC Form 608 Notification of a Private Commons Arrangement Main Form

Wireless Telecommunications Bureau

3060-1058

Submitted: 01/23/2023 at

18:42:37

File Number: 0010338098

Public Safety and Homeland Security Bureau

See 608 Main Form Instructions For public burden estimate

General Information			
Application/Notification Purpose			
1a) Purpose of Filing (Select only one):			
(X) LN – New	() LM – Modification	on () L	J – Administrative Update
() LT – Transfer of Control	() LE – Extend the	e Term () L	.C – Cancel
() LI – Light Touch Leasing Certification	() AM – Amendm	ent () V	VD –Withdraw
1b) If this filing is for an Amendment (AM) or W Application/Notification currently on file with		Number of the pending	File Number:
Classification of Filing			
For Leases/Subleases Only			
2a) Classification of Filing (Select only one):		2b) Type of Filing	
() ML – Spectrum Manager Lease		(X)L-Lease	<i>(</i> 1 - 1 1), 3
(X)TL - De Facto Transfer Lease		() S – Sublease (Must be	nied manually)
For Private Commons Arrangements Only (Mi	ust be filed Manually)		
2c) This filing will be a Private Commons Arrang only one):		2d) If a Private Commons Arr Sublease, choose the legal ty	angement pursuant to a Lease or pe (Select only one):
() N— License		() M -Spectrum Manager	
() L — Lease		() T –De Facto Transfer	
() S — Sublease			
Term of Lease/Sublease			
3) Indicate whether the existing Lease/Subleas	eis: (X) Long-Term or	() Short-Term
Other Wireless Licenses			
4a) Is this filing part of a series of filings invol- affiliates of the Licensee (e.g., parents, su are not included on this filing and for which	bsidiaries, or commonly-cont	rolled entities), or third parties that	(N) <u>Y</u> es <u>N</u> o
4b) If the answer to 4a is 'Y', is this filing the lea	d Application/Notification?		() <u>Y</u> es <u>N</u> o
4c) If the answer to 4a is 'Y' and the answer to Application/Notification.	4b is 'N', provide the File Nu	imber of the lead	File Number:

Attachments	
5) Are attachments (other than associated schedules) being filed with this Application/Notification?	(_Y) <u>Y</u> es <u>N</u> o
Fees and Waivers	
Exemption from Application Fees	
6) Is the Applicant exempt from FCC application fees?	(N) Yes No
If the answer to 6 is 'Y', attach an exhibit demonstrating how the applicant is exempt from FCC application fees.	
Waiver/Deferral of Fees	
7) Is a waiver/deferral of the FCC application fees being requested?	(N) Yes No
If the answer to 7 is 'Y', attach a date-stamped copy of the request for waiver/deferral of the FCC application fees.	
Waiver of Commission Rules	
8) Does this filing include a request for waiver of the Commission's Rules (other than a request for application fee waivers)?	(N) <u>Y</u> es <u>N</u> o
If the answer to 8 is 'Y', attach an exhibit specifying the rule section(s) for which a waiver is being	
requested and including a justification for the waiver request.	
Regulatory Status and Offerings	
Radio Service Offerings	
9) The Applicant will provide the following type(s) of radio service offerings (select all that apply):	
() Common Carrier () Non-common Carrier () Private, internal communication	ns () Broadcast Service:
All entities that are planning to use the leased spectrum for telecommunications services should select common of telecommunications services means the offering of telecommunications (i.e., the transmission, between or among information of the user's choosing, without change in the form or content of the information as sent and received) classes of users as to be effectively available directly to the public, regardless of the facilities used. Non-common indiscriminately for hire as carriers of communications provided by the customer. A person engaged in radio broad person is so engaged, be deemed a common carrier. Thus, those entities meeting this definition would select no internal users are those entities that utilize telecommunications services purely for internal business purposes or a for-hire or for-profit basis. Such entities should select 'Private' for this item. The term 'Broadcast Services' sha "broadcasting" in § 3(6) of the Communications Act of 1934, i.e., the dissemination of radio communications interior by the intermediary of relay stations." 47 U.S.C. § 153(6).	g points specified by the user, of for a fee directly to the public, or to such carriers do not hold themselves out adcasting shall not, insofar as such in-common carrier for this item. Private public safety communications and not oill have the same meaning as that for
If the Applicant is modifying the type of radio service offerings it provides, please provide an exhibit explaining the	nodification.
Radio Service	
10) The Applicant will provide the following type(s) of radio service (select all that apply):	
() Fixed () Mobile () Radiolocation () Satellite (sour	nd) () Broadcast Services
11) Does the Applicant propose to provide service interconnected to the public telephone network?	() <u>Y</u> es <u>N</u> o

Designated Entity Information (If the answer to 12a, 12b or 12c is 'Y', Schedule A must be completed.) **Bidding Credits** 12a) Does this filing involve any spectrum associated with any licenses that were awarded with bidding credits (N) Yes No within the last five years? If the response to this item is 'Y', the licenses may be subject to the FCC's unjust enrichment rules, and the Applicant should answer relevant bidding credit questions. Closed Bidding 12b) Does this filing involve any spectrum associated with any licenses that were originally granted pursuant to closed bidding within the last five years? (N) Yes No If the response to this item is 'Y', the Applicant should answer relevant closed bidding questions. Competition-Related Information 13) Does this filing involve a license authorization or Spectrum Lease/Sublease that may be used to provide (γ) <u>Y</u>es <u>N</u>o interconnected mobile voice and/or data services that would create a geographic overlap with another license authorization(s) or spectrum leasing arrangement(s), that also could be used to provide interconnected mobile voice and/or data services, in which the Applicant already holds attributable interests, as defined in Section 20.22(b) of the Commission's Rules, either as a licensee or spectrum lessee/sublessee? If 'Y', specify in an exhibit all geographic areas/markets (e.g., BTA, CMA, county, etc.) where there are spectrum overlaps and the total amount of spectrum that the Assignee/Transferee will hold and/or lease in each geographic area/market. 14) If the answer to Item 13 is 'Y', would/does this application for a spectrum leasing or subleasing arrangement (**N**) <u>Y</u>es <u>N</u>o reduce the number of entities providing service in the affected market(s)? **Broadband Radio Service and Educational Broadband Service Information** 15a) Will the requested facilities be used to provide multichannel video programming service?) <u>Y</u>es <u>N</u>o (15b) If the answer to 15a is 'Y', does the Applicant operate, control or have an attributable interest (as defined in) <u>Y</u>es <u>N</u>o Section 27.1202 of the Commission's Rules) in a cable television system whose franchise area is located within the geographic service area of the requested facilities? If 'Y', provide an exhibit explaining how the Applicant (Lessee/Sublessee) complies with Section 27.1202 of the Commission's Rules or justifying a waiver of that rule. If a waiver of the Commission's Rule(s) is being requested, 8a must be answered 'Y'. 16) Does the Applicant comply with the programming requirements contained in Section 27.1203 of the) Yes No Commission's Rules? If 'N', provide an exhibit explaining how the Applicant complies with Section 27.1203 of the Commission's Rules or justifying a waiver of that rule. If a waiver of the Commission's Rule(s) is being requested, 8a must be answered 'Y'. Part 90 Public Safety Services

17) Is the Applicant a public safety entity or otherwise an entity that will use the leased spectrum to provide

communications in support of public safety operations pursuant to Section 90.523 of the Commission's

Eligibility

Rules?

FCC Form 608 - Main Form April 2022 - Page 3

) Yes No

600 MHz Band Information

18) Is the spectrum leasing/subleasing arrangement for a term of one year or more (either initially or cumulatively) and involves any licenses in the 600 MHz Band initially granted in the last six years that would, if leased, create a geographic overlap with another licenses(s) in which the Lessee/Sublessee already holds attributable interests, as defined in Section 20.22(b) of the Commission's Rules, either as a licensee or spectrum Lessee/Sublessee, and that would result in the Lessee/Sublessee holding an attributable interest, as defined in Section 20.22(b) of the Commission's Rules, in one-third or more of the total suitable and available below-1-GHz spectrum as calculated on a county-by-county population-weighted basis in the relevant license area, utilizing 2010 U.S. Census data?	
The initial grant date is the date that the license was originally granted by the Commission after an auction, even if the license was acquired in the secondary market. The initial grant date is not the date on which the Commission granted an assignment or transfer of control of the license.	
If 'Y', provide an exhibit detailing the proposed spectrum leasing/subleasing exchange of 600 MHz band spectrum in the same market(s), including a list of all file numbers for applications associated with the proposed spectrum leasing arrangement exchange, or describing the <i>pro forma</i> nature of the spectrum leasing arrangement, as appropriate.	
19) Is the spectrum leasing/subleasing arrangement for a term of one year or more (either initially or cumulatively) and involves any licenses that were initially granted as reserved spectrum licenses in the 600 MHz Band in the last six years? Otherwise, enter 'N'.	
The initial grant date is the date that the license was originally granted by the Commission after an auction, even if the license was acquired in the secondary market. The initial grant date is not the date on which the Commission granted an assignment or transfer of control of the license.	
If 'Y', provide an exhibit demonstrating how the Lessee/Sublessee would have qualified to bid on that reserved spectrum license(s) in Auction 1002 as of the FCC Form 175 filing deadline (February 10, 2016) for Auction 1002, the forward auction of the Broadcast Incentive Auction.	

Licensee Information FRN 20) FCC Registration Number: 0003291192 **Entity** 21) Licensee is a(n) (Select One):)Corporation (X)Limited Liability Company)Individual ()Unincorporated Association ()Trust ()Government Entity ()General Partnership ()Limited Partnership ()Limited Liability Partnership Licensee Name 22) Licensee Name (if entity): New Cingular Wireless PCS, LLC 23) Licensee Name (if individual): MI: Last: Suffix: 24) Attention To: Cecil J. Mathew Address 26) Street Address: 208 S. Akard Street, RM 1016 And 25) P.O. Box: 27) City: Dallas 28) State: TX 29) Zip Code: **75202** (855)699-7073 30) Telephone Number: 31) FAX Number: (214)746-6410 32) E-Mail Address: FCCMW@att.com 33) Demographics (Optional): Ethnicity: Gender: Race:)American Indian or Alaska Native)Hispanic or Latino)Male)Not Hispanic or Latino)Female)Black or African-American)Native Hawaiian or Other Pacific Islander)White **Licensee Contact Information** Contact Name (if other than Licensee)) Check here if same as Licensee Information Suffix: 34) Name: MI: Last: First: 35) Company Name: AT&T Mobility LLC 36) Attention To: Michael P. Goggin

Address					
37) P.O. Box:	And /Or	38) Street	Address:	1120 20th Street NW, Suit	te 1000
39) City: Washington				40) State: DC	41) Zip Code: 20036
42) Telephone Number: (202)457-2055			43) FAX	Number:	
44) E-Mail Address: michael.p.goggin@att.com		_			

Lessee Information 45) FCC Registration Number: 0030856223 **Entity** 46) Lessee is a(n) (Select One):)Individual ()Unincorporated Association ()Trust)Government Entity)Corporation (X)Limited Liability Company ()Limited Partnership)Limited Liability Partnership)Other: . Lessee Name 47) If the Lessee name is being updated, is the update a result of a change in ownership, corporate structure, or entity for) Yes No which proper Commission approval has not been received or proper notification not provided?" 48) Lessee Name (if entity): Trace-Tek 49) Lessee Name (if individual): MI: Last: Suffix: 50) Attention To: licenses@trace-tek.com Name of Real Party in Interest 51) Name of Real Party in Interest: Trace-Tek 52) FCC Registration Number (FRN): 0030856223 Address 53) P.O. Box: 54) Street Address: And 2625 Commons Boulevard /Or 55) City: Beavercreek 56) State: OH 57) Zip Code: 45341 58) Telephone Number: (972)672-0477 59) FAX Number: 60) E-Mail Address: licenses@trace-tek.com 61) Demographics (Optional): Race: Ethnicity: Gender:)American Indian or Alaska Native)Hispanic or Latino)Male)Asian)Not Hispanic or Latino)Female)Black or African-American)Native Hawaiian or Other Pacific Islander)White Lessee Contact Information Contact Name (if other than Lessee)) Check here if same as Lessee Information First: Dan MI: Suffix: 62) Name: Last: Burgess 63) Company Name: Trace-Tek

64) Attention To: licenses@trace-tek.com

Sublessee Information

_	_	в. і

FRN					
73) FCC Registration Number:					
Entity					
74) Sublessee is a(n) (Select One):	()Trust (nment Entity ()C	orporation ()Lim	ited Liability Company
	()Ellillo	a Liability I	artioismp		
()Other:					
Sublessee Name 75) If the Sublessee name is being updated, is the updated for which proper Commission approval has not been				ture, or entity	() <u>Y</u> es <u>N</u> o
76) Sublessee Name (if entity):					
77) Sublessee Name (if individual): First:		MI:	Last:		Suffix:
78) Attention To:			•		•
Name of Real Party in Interest					
79) Name of Real Party in Interest:					
80) FCC Registration Number (FRN):					
Address					
	And 82) Street	t Address:			
83) City:	Or		84) State:	85) Zip Code:	
86) Telephone Number:		1 87) FAX	K Number:		
88) E-Mail Address:		1 ,			
CO, E-Mail Address.					
89) Demographics (Optional):					
Race: ()American Indian or Alaska Native	Ethnicity ()His	: spanic or La	atino	Gender: ()Male	
()Asian	()Not	t Hispanic (or Latino	()Female)
()Black or African-American					
()Native Hawaiian or Other Pacific Islander					
()White					
Sublessee Contact Information Contact Name (if other than Sublessee) () Check here if same as Sublessee II	nformation				
90) Name: First:		MI:	Last:		Suffix:
91) Company Name:			•		<u> </u>
92) Attention To:					
Address					
	And 94) Street Or	t Address:			
95) City:			96) State:	97) Zip Code:	
98) Telephone Number:		99) FAX	Number:	-	
100) E-Mail Address:		_			

Transferee Information 101) FCC Registration Number: Entity 102) Transferee is a(n) (Select One):)Individual ()Unincorporated Association ()Trust ()Government Entity ()Corporation ()Limited Liability Company)General Partnership ()Limited Partnership)Limited Liability Partnership)Other: __ Transferee Name 103) Transferee Name (if entity): 104) Transferee Name (if individual): First: MI: Last: Suffix: 105) Attention To: Name of Real Party in Interest 106) Name of Real Party in Interest: 107) FCC Registration Number (FRN): Address 108) P.O. Box: And 109) Street Address: /Or 110) City: 111) State: 112) Zip Code: 113) Telephone Number: 114) FAX Number: 115) E-Mail Address: 116) Demographics (Optional): Ethnicity: Gender:)American Indian or Alaska Native)Hispanic or Latino)Male)Female)Not Hispanic or Latino)Asian)Black or African-American)Native Hawaiian or Other Pacific Islander)White **Transferee Contact Information** Contact Name (if other than Transferee)) Check here if same as Transferee Information 117) Name: MI: Last: Suffix: 118) Company Name: 119) Attention To: Address

121) Street Address:

123) State:

126) FAX Number:

And /Or

120) P.O. Box:

125) Telephone Number:

127) E-Mail Address:

122) City:

124) Zip Code:

Transferor Information 128) FCC Registration Number: **Entity** 129) Transferor is a(n) (Select One):)Unincorporated Association ()Limited Liability Company)Individual ()Trust ()Government Entity ()Corporation (()Limited Partnership)General Partnership ()Limited Liability Partnership)Other: __ Transferor Name 130) Transferor Name (if entity): 131) Transferor Name (if individual): First: MI: Last: Suffix: 132) Attention To: Address 133) P.O. Box: 134) Street Address: And /Ог 135) City: 136) State: 137) Zip Code: 138) Telephone Number: 139) FAX Number: 140) E-Mail Address: 139) Demographics (Optional): Ethnicity: Gender: Race:)American Indian or Alaska Native)Hispanic or Latino)Male)Asian)Not Hispanic or Latino)Female)Black or African-American)Native Hawaiian or Other Pacific Islander)White Transferor Contact Information Contact Name (if other than Transferor)) Check here if same as Transferor Information 140) Name: MI: Suffix: Last: 141) Company Name: 142) Attention To: Address 143) P.O. Box: 144) Street Address: And

146) State:

149) FAX Number:

145) City:

148) Telephone Number:

150) E-Mail Address:

147) Zip Code:

Ownership Disclosure Information

FCC Form 602

153a) Is the Applicant required to file FCC Form 602, Ownership Disclosure Information for the Wireless Telecommunications Services?	(Y) <u>Y</u> es <u>N</u> o
153b) If the answer to 151a is 'Y', provide the File Number of FCC Form 602 that has been filed in conjunction with application or is already on file with the FCC.	File Number: 0009774970

Alien Ownership Questions

Alien Ownership (If any answer is 'Y", provide an attachment explaining the circumstances. In preparing the attachment, refer to the Main Form Instructions for the "Alien Ownership Questions".)

IVICIII	Form instructions for the "Alien Ownership Questions".)			
154)	Is the Lessee/Sublessee or Post-Transfer Lessee/Sublessee a foreign government or the representative of any foreign government?	(N) <u>Y</u> es	<u>N</u> o
155)	Is the Lessee/Sublessee or Post-Transfer Lessee/Sublessee an alien or the representative of an alien?	(N) <u>Y</u> es	<u>N</u> o
156)	Is the Lessee/Sublessee or Post-Transfer Lessee/Sublessee a corporation organized under the laws of a foreign government?	(N) <u>Y</u> es	<u>N</u> o
157)	Is the Lessee/Sublessee or Post-Transfer Lessee/Sublessee a corporation of which more than one-fifth of the capital stock is owned of record or voted by aliens or their representatives, or by a foreign government or representative thereof, or by any corporation organized under the laws of a foreign country?	,) <u>Y</u> es	<u>N</u> o
158a) Is the Lessee/Sublessee or Post-Transfer Lessee/Sublessee directly or indirectly controlled by any other corporation of which more than one-fourth of the capital stock is owned of record or voted by aliens or their representatives, or by a foreign government or representative thereof, or by any corporation organized under the laws of a foreign country?	,) <u>Y</u> es	<u>N</u> o

158b)	If the answer to 155 or 156a is 'Y' select one of the choices below.
	The Lessee/Sublessee or Post-Transfer Lessee/Sublessee is exempt from the provisions of Section 310(b).
	It is not necessary to file a petition for declaratory ruling if the Lessee/Sublessee or Post-Transfer Lessee/Sublessee includes in the attachment required by Item 155 or Item 156a a showing that the subject Lease(s) is exempt from the provisions of Section 310(b).
	The Lessee/Sublessee or Post-Transfer Lessee/Sublessee has received a declaratory ruling(s) approving its foreign ownership, and the application/notification involves only the acquisition/use of additional spectrum for the provision of a wireless service in a geographic coverage area for which the Lessee/Sublessee or Post-Transfer Lessee/Sublessee has been previously authorized.
	If checked, include in the attachment required by Item 155 or Item 156a the citation(s) of the applicable declaratory ruling(s) by DA/FCC number, the FCC Record citation, if available, release date, and a statement that there has been no change in the foreign ownership of the Lessee/Sublessee or Post-Transfer Lessee/Sublessee since the issuance of its ruling.
	The Lessee/Sublessee or Post-Transfer Lessee/Sublessee: (i) has received a declaratory ruling(s) approving its foreign ownership, but is not able to make the certification specified immediately above; or (ii) is an "affiliate" of a Licensee or Lessee/SubLessee that received a declaratory ruling(s) under Section 1.990(a) of the Commission's Rules, 47 CFR § 1.990(a), and is relying on the affiliate's ruling for purposes of filing this application/notification as permitted under the affiliate's ruling and Section 1.994(b) of the Rules, 47 CFR § 1.994(b).
	If checked, and if the Lessee/Sublessee or Post-Transfer Lessee/Sublessee received its declaratory ruling(s) on or after August 9, 2013, include in the attachment required by Item 155 or Item 156a the citation(s) of the Lessee/Sublessee or Post-Transfer Lessee/Sublessee's declaratory ruling(s) by DA/FCC number, the FCC Record citation, if available, release date, and a statement that the Lessee/Sublessee or Post-Transfer Lessee/Sublessee is in compliance with the terms and conditions of its ruling and with the Commission's Rules.
	If checked, and if the Lessee/Sublessee or Post-Ttransfer Lessee/Sublessee received its declaratory ruling(s) prior to August 9, 2013, include in the attachment required by Item 156a a copy of a petition for declaratory ruling filed contemporaneously with the Commission to extend the Lessee/Sublessee or Post-Transfer Lessee/Sublessee's existing ruling(s) to cover the same radio service(s) and geographic coverage area(s) involved in the application/notification. Alternatively, the Lessee/Sublessee or Post-Transfer Lessee/Sublessee may request a new declaratory ruling pursuant to Section 1.990(a) of the Commission's Rules, 47 CFR § 1.990(a). Petitions for declaratory ruling may be filed electronically on the Internet through the International Bureau Filing System (IBFS) (with a copy attached hereto).
	If checked, and if the Lessee/Sublessee or Post-Transfer Lessee/Sublessee is relying on an affiliate's ruling for purposes of filing this application/notification, include in the attachment required by Item 155 or Item 156a the citation(s) of the applicable declaratory ruling(s) by DA/FCC number, the FCC Record citation, if available, release date, and a statement that the Lessee/Sublessee or Post-Transfer Lessee/Sublessee is in compliance with the terms and conditions of the named affiliate's ruling and with the Commission's Rules. The Lessee/Sublessee or Post-Transfer Lessee/Sublessee must also include a certification of compliance signed by the named affiliate or other qualified entity as specified in Section 1.994(b) of the Rules, 47 CFR § 1.994(b). See Main Form Instructions for Items 155 or 156a, as applicable.
	The Lessee/Sublessee or Post-Transfer Lessee/Sublessee has not received a declaratory ruling approving its foreign ownership and is requesting a declaratory ruling under Section 1.990(a) of the Commission's Rules, 47 CFR § 1.990(a), in a petition filed contemporaneously with the Commission.
	If checked, include in the attachment required by Item 155 or 156a a copy of the petition for declaratory ruling filed contemporaneously with the Commission pursuant to Section 1.990(a) of the Commission's Rules, 47 CFR § 1.990(a). Petitions for declaratory ruling may be filed electronically on the Internet through the International Bureau Filing System (IBFS) (with a copy attached hereto).
	ic Qualification Information Qualification Questions (If any answer is 'Y', provide an attachment explaining the circumstances)
	Has the Applicant or any party to this application had any FCC station authorization, license, or construction permit revoked or had any application for an initial, modification, or renewal of FCC station authorization, license, or construction permit denied by the Commission?
160)	Has the Applicant or any party to this filing, or any party directly or indirectly controlling the Applicant or any party to this filing ever been convicted of a felony by any state or federal court?
161)	Has any court finally adjudged the Applicant or any party directly or indirectly controlling the Applicant guilty of unlawfully monopolizing or attempting unlawfully to monopolize radio communication, directly or indirectly, through control of manufacture or sale of radio apparatus, exclusive traffic arrangement, or any other means or unfair methods of competition?

Spectrum Aggregation Limit Certification(s)	
162) The Licensee/Lessor/Sublessor certifies that grant of this application would not cause the Licensee/Lessor/Sublessor to be in violation of the 40 megahertz in-band spectrum aggregation limit set forth under section 96.31 of the Commission's rules for 3.5 GHz licenses, taking into consideration the spectrum attribution rules under section 20.22(b) of the Commission's rules. If the Licensee/Lessor/Sublessor has sought a waiver of section 96.31 in connection with this application, it may make this certification subject to the outcome of the waiver request.	() <u>Y</u> es <u>N</u> o
163) The Licensee/Lessor/Sublessor certifies that grant of this application would not cause the Licensee/Lessor/Sublessor to be in violation of the 40 megahertz in-band spectrum aggregation limit set forth under section 27.1606 of the Commission's rules for 3.45 GHz licenses, taking into consideration the spectrum attribution rules under section 20.22(b) of the Commission's rules. If the Licensee/Lessor/Sublessor has sought a waiver of section 27.1606 in connection with this application, it may make this certification subject to the outcome of the waiver request.	() <u>Y</u> es <u>N</u> o
164) The Lessee/Sublessee/Transferee certifies that grant of this application would not cause the Lessee/Sublessee/Transferee to be in violation of the 40 megahertz in-band spectrum aggregation limit set forth under section 96.31 of the Commission's rules for 3.5 GHz licenses, taking into consideration the spectrum attribution rules under section 20.22(b) of the Commission's rules. If the Lessee/Sublessee/Transferee has sought a waiver of section 96.31 in connection with this application, it may make this certification subject to the outcome of the waiver request.	() <u>Y</u> es <u>N</u> o
165) The Lessee/Sublessee/Transferee certifies that grant of this application would not cause the Lessee/Sublessee/Transferee to be in violation of the 40 megahertz in-band spectrum aggregation limit set forth under section 27.1606 of the Commission's rules for 3.45 GHz licenses, taking into consideration the spectrum attribution rules under section 20.22(b) of the Commission's rules.	() <u>Y</u> es <u>N</u> o

Licensee Certification Statements

1)	The Licensee agrees that the Lease is not a sale or transfer of the license itself.
2)	The Licensee certifies that it will not consent to assignment of the Lease except to the extent such assignment complies with the Commission's Rules and Regulations.
3)	The Licensee certifies that it holds exclusive use rights to use the licensed spectrum.
4)	The Licensee certifies that it is not in default on any payment for Commission licenses and that it is not delinquent on any non-tax debt owed to any federal agency.

The Licensee certifies that all of its statements made in this Application/Notification and in the schedules, exhibits, attachments, or documents incorporated by reference are material, are part of this Application/Notification, and are true, complete, correct, and made in good faith.

Type or Printed Name of Party Authorized	to Sign				
166) First Name:	MI:	Last Name:		Suffix:	
Jessica	В	Lyons			
167) Title: Asst. Secretary of Manager					
168) Signature: Jessica B Lyons		165) Date:	01/23/2023		
FAILURE TO SIGN THIS APPLICATION MAY RESULT IN DISMISSAL OF THE APPLICATION AND FORFEITURE OF ANY FEES PAID.					
WILLFUL FALSE STATEMENTS MADE ON THIS FORM OR ANY ATTACHMENTS ARE PUNISHABLE BY FINE AND/OR IMPRISONMENT (U.S.					
Code, Title 18, Section 1001) AND/OR REVOCATION OF ANY STATION LICENSE OR CONSTRUCTION PERMIT (U.S. Code, Title 47, Section					
312(a)(1)), AND/OR FORFEITURE (U.S. Code, Title 47, Section 503).					

_000	50 GOTTINGATION GUATOMIONE			
1)	The Lessee agrees that the Lease is not a	sale or transf	er of the license itself.	
2)			vith the Commission's Rules and Regulation y be revoked, cancelled, or terminated by ei	
3)	Section 5301 of the Anti-Drug Abuse Act of substance. This certification does not app	of 1988, 21 U.S oly to application	the Application/Notification is subject to a d S.C. § 862, because of a conviction for possons filed in services exempted under Sectice definition of "party to the application" as use	ession or distribution of a controlled on 1.2002(c) of the Commission's Rules.
4)	acknowledges that it must cooperate fully Commission or the Licensee to conduct or	with any inves n-site inspection	enforcement consistent with the license and tigation or inquiry conducted either by the Cons of transmission facilities, and suspend o suspension of operation would be consister	ommission or the Licensee, allow the perations at the direction of the
5)	that is the subject of this filing is revoked,	cancelled, tern will be required	ation held by a Licensee that has associated ninated, or otherwise ceases to be in effect, to terminate its operations no later than the otherwise authorized by the Commission.	the Lessee will have no continuing
6)	The Lessee agrees the Lease shall not be under the Commission's Rules and Regula		ny entity that is not eligible or qualified to er	nter into a spectrum leasing arrangement
7)	The Lessee waives any claim to the use o United States because of the previous use		r frequency or of the electromagnetic spectr whether by spectrum lease or otherwise.	um as against the regulatory power of the
8)	The Lessee certifies that it is not in default any federal agency.	t on any paymo	ent for Commission licenses and that it is no	ot delinquent on any non-tax debt owed to
9)	Ownership Disclosure Information for the security, barred by any agency of the Fede certification applies only to applications for	Wireless Telece eral Governme r licenses for s	als and entities required to be disclosed on communications Services) are not person(s) ent from bidding on a contract, participating pectrum that is required by Sections 6103, 009, 1413, 1451-1452, to be assigned by a sec	who have been, for reasons of national in an auction, or receiving a grant. This 6401-6403 of the Middle Class Tax Relief
	essee certifies that all of its statements ments incorporated by reference are materialth.			
Type	or Printed Name of Party Authoriz	ed to Sian		
168)	First Name: Dan	MI:	Last Name: Burgess	Suffix:
169)	Title: Manager			

Lessee Certification Statements

170) Signature: Dan Burgess

171) Date: 01/23/2023

FAILURE TO SIGN THIS APPLICATION MAY RESULT IN DISMISSAL OF THE APPLICATION AND FORFEITURE OF ANY FEES PAID.

WILLFUL FALSE STATEMENTS MADE ON THIS FORM OR ANY ATTACHMENTS ARE PUNISHABLE BY FINE AND/OR IMPRISONMENT (U.S. Code, Title 18, Section 1001) AND/OR REVOCATION OF ANY STATION LICENSE OR CONSTRUCTION PERMIT (U.S. Code, Title 47, Section 312(a)(1)), AND/OR FORFEITURE (U.S. Code, Title 47, Section 503).

1)	The Sublessee agrees that the Lease is not a, sale or tra	nsfer of the license itself.		
2)	The Sublessee acknowledges that it is required to comply and if the Sublessee fails to so comply, the Lease may be			
3)	The Sublessee certifies that neither it nor any other par Section 5301 of the Anti-Drug Abuse Act of 1988, 21 substance. This certification does not apply to application Section 1.2002(b) of the Commission's Rules for the defin	U.S.C. § 862, because of a as filed in services exempted to	conviction for possession or dist under Section 1.2002(c) of the Cor	ribution of a controlled
4)	The Sublessee hereby accepts Commission oversig acknowledges that it must cooperate fully with any involved Commission or the licensee to conduct on-site inspection or the Licensee and to the extent that such suspension	estigation or inquiry conducte s of transmission facilities, and	ed either by the Commission or the discretion of the discretions at the directions at the directions.	he Licensee, allow the on of the Commission
5)	The Sublessee acknowledges that in the event an auth- revoked, cancelled, terminated, or otherwise ceases to spectrum and will be required to terminate its operations under the license, unless otherwise authorized by the Cor	be in effect, the Sublesse no later than the date on whi	e will have no continuing autho	rity to use the leased
6)	The Sublessee agrees the Lease/Sublease shall not be a arrangement under the Commission's Rules and regulation		ot eligible or qualified to enter into	a spectrum leasing
7)	The Sublessee waives any claim to the use of any particular the United States because of the previous use of the sam			regulatory power of
8)	The Sublessee certifies that it is not in default on any pay to any federal agency.	ment for Commission licenses	and that it is not delinquent on any	y non-tax debt owed
9)	The Sublessee certifies that it and all of the related individ (FCC Ownership Disclosure Information for the Wireless national security, barred by any agency of the Federal Go This certification applies only to applications for licenses f Relief and Job Creation Act of 2012, codified at 47 U.S.C 47 U.S.C. § 309(j).	Telecommunications Services vernment from bidding on a c or spectrum that is required by) are not person(s) who have beer ontract, participating in an auction, y Sections 6103, 6401-6403 of the	n, for reasons of or receiving a grant. Middle Class Tax
	Sublessee certifies that all of its statements made in uments incorporated by reference are material, are part of .		•	
Туре о	or Printed Name of Party Authorized to Sign			
172) Fi	First Name: MI:	Last Name:		Suffix:
173) Ti	Title:			
174) Sig	Signature:	175) D	ate:	
FAILUR	URE TO SIGN THIS APPLICATION MAY RESULT IN DISMI	SSAL OF THE APPLICATION	AND FORFEITURE OF ANY FE	ES PAID.

WILLFUL FALSE STATEMENTS MADE ON THIS FORM OR ANY ATTACHMENTS ARE PUNISHABLE BY FINE AND/OR IMPRISONMENT (U.S. Code, Title 18, Section 1001) AND/OR REVOCATION OF ANY STATION LICENSE OR CONSTRUCTION PERMIT (U.S. Code, Title 47, Section 312(a)(1)), AND/OR FORFEITURE (U.S. Code, Title 47, Section 503).

Sublessee Certification Statements

FCC Form 608 – Main Form April 2022 - Page 15

Transferee Certification Statements The Transferee agrees that the Lease/Sublease is not a sale or transfer of the license itself. The Transferee acknowledges that it is required to comply with the Commission's Rules and Regulations and other applicable law at all times, 2) and if the Transferee fails to so comply, the Lease/Sublease may be revoked, cancelled, or terminated by either the licensee or the The Transferee certifies that neither it nor any other party to the Application/Notification is subject to a denial of Federal benefits pursuant to 3) Section 5301 of the Anti-Drug Abuse Act of 1988, 21 U.S.C. § 862, because of a conviction for possession or distribution of a controlled substance. This certification does not apply to applications filed in services exempted under Section 1.2002(c) of the Commission's Rules. See Section 1.2002(b) of the Commission's Rules for the definition of "party to the application" as used in this certification.) The Transferee hereby accepts Commission oversight and enforcement consistent with the license authorization. 4) acknowledges that it must cooperate fully with any investigation or inquiry conducted either by the Commission or the Licensee, allow the Commission or the licensee to conduct on-site inspections of transmission facilities, and suspend operations at the direction of the Commission or the Licensee and to the extent that such suspension of operation would be consistent with the applicable Commission policies. 5) The Transferee acknowledges that in the event an authorization held by a Licensee that has entered into a spectrum leasing arrangement is revoked, cancelled, terminated, or otherwise ceases to be in effect, the Transferee will have no continuing authority to use the leased spectrum and will be required to terminate its operations no later than the date on which the Licensee ceases to have any authority to operate under the license, unless otherwise authorized by the Commission. The Transferee agrees the Lease shall not be assigned to any entity that is not eligible or qualified to enter into a spectrum leasing 6) arrangement under the Commission's Rules and Regulations. The Transferee waives any claim to the use of any particular frequency or of the electromagnetic spectrum as against the regulatory power of 7) the United States because of the previous use of the same, whether by spectrum lease or otherwise. The Transferee certifies that it is not in default on any payment for Commission licenses and that it is not delinquent on any non-tax debt owed 8) to any federal agency. 9) The Transferee certifies that it and all of the related individuals and entities required to be disclosed on this application and FCC Form 602 (FCC Ownership Disclosure Information for the Wireless Telecommunications Services) are not person(s) who have been, for reasons of national security, barred by any agency of the Federal Government from bidding on a contract, participating in an auction, or receiving a grant. This certification applies only to applications for licenses for spectrum that is required by Sections 6103, 6401-6403 of the Middle Class Tax Relief and Job Creation Act of 2012, codified at 47 U.S.C. §§ 309, 1413, 1451-1452, to be assigned by a system of competitive bidding under 47 U.S.C. § 309(j). The Transferee certifies that all of its statements made in this Application/Notification and in the schedules, exhibits, attachments, or documents incorporated by reference are material, are part of this Application/Notification, and are true, complete, correct, and made in good faith. Type or Printed Name of Party Authorized to Sign 176) First Name: Last Name: Suffix:

312(a)(1)), AND/OR FORFEITURE (U.S. Code, Title 47, Section 503).

Transferor Certification Statements

1)	The Transferor certifies either (1) that control of the Lessee/Sublessee will not be transferred until consent of the Federal Communications
	Commission has been given, or (2) that prior Commission consent is not required because the Lease/Sublease is subject to streamlined
	notification procedures for pro forma transfers of control. See Federal Communications Bar Association's Petition for Forbearance from Section
	310(d) of the Communications Act Regarding Non-Substantial Assignments of Wireless Licenses and Transfers of Control Involving
	Telecommunications Carriers and Personal Communications Industry Association's Broadband Personal Communications Services Alliance's
	Petition for Forbearance For Broadband Personal Communications Services, Memorandum Opinion and Order, 13 FCC Rcd 6293 (1998)
2)	The Transferor certifies that it is not in default on any payment for Commission licenses and that it is not delinquent on any non-tax debt owed
•	to any federal agency.

The Transferor certifies that all of its statements made in this Application/Notification and in the schedules, exhibits, attachments, or documents incorporated by reference are material, are part of this Application/Notification, and are true, complete, correct, and made in good faith.

Type or Printed Name of Party 180) First Name:	y Authorized to Sign	Last Name:	Suffix:
181) Title:			
182) Signature:	_(- \ -)	183) Date:	
FAILURE TO SIGN THIS APPLICATI	ON MAY RESULT IN DISN	 	DRFEITURE OF ANY FEES PAID.
	OR REVOCATION OF AN	NY STATION LICENSE OR CONSTRU	BLE BY FINE AND/OR IMPRISONMENT (U.S. CTION PERMIT (U.S. Code, Title 47, Section

Private Commons Manager Certification Statements

- 1) The Licensee/Lessee/Sublessee manager of the Private Commons certifies that it will retain *de facto* control of the use of the spectrum under the Private Commons arrangement, including that it will maintain reasonable oversight over the users' use of the spectrum under the arrangement so as to ensure that the use of the spectrum, and communications equipment employed, comply with all technical and service rules applicable under the license authorization.
- 2) The Licensee/Lessee/Sublessee manager of the Private Commons arrangement certifies that it will maintain the ability to ensure that users under the arrangement comply with all the technical and service rules applicable under the license authorization.
- The Licensee/Lessee/Sublessee manager of the Private Commons certifies that it and all of the related individuals and entities required to be disclosed on this application and FCC Form 602 (FCC Ownership Disclosure Information for the Wireless Telecommunications Services) are not person(s) who have been, for reasons of national security, barred by any agency of the Federal Government from bidding on a contract, participating in an auction, or receiving a grant. This certification applies only to applications for licenses for spectrum that is required by Sections 6103, 6401-6403 of the Middle Class Tax Relief and Job Creation Act of 2012, codified at 47 U.S.C. §§ 309, 1413, 1451-1452, to be assigned by a system of competitive bidding under 47 U.S.C. § 309(j).

The Licensee/Lessee/Sublessee manager of the Private Commons arrangement certifies that all of its statements made in this Notification and in the schedules, exhibits, attachments, or documents incorporated by reference are material, are part of this Notification, and are true, complete, correct, and made in good faith.

Type or Printed Name of Party Authorized to Sign					
184) First Name:	MI: Last Nar	ne:	Suffix:		
	4				
185) Title:					
186) Signature:		187) Date:			
FAILURE TO SIGN THIS APPLICATION MAY RE					
WILLFUL FALSE STATEMENTS MADE ON THI					
Code, Title 18, Section 1001) AND/OR REVOCA		I LICENSE OR CONSTRUCTION	PERMIT (U.S. Code, Title 47, Section		

License Authorization(s) or Identifiers (pertaining to Lease(s)/Sublease(s)/Private Commons) Associated with the Spectrum To Be Included in the Filing

188) Call Sign(s) or Lease/Sublease/ Private Commons Identifier(s)	189) Radio Service Code	190) Location Number	191) Path Number (Microwave only)	192) Frequency Number	193) Lower Frequency (MHz)	194) Upper Frequency (MHz)
KNLF235	CW - PCS Broadband					
KNLF237	CW - PCS Broadband					
KNLF251	CW - PCS Broadband					
KNLF256	CW - PCS Broadband	13.5				
KNLF367	CW - PCS Broadband					
KNLF367	CW - PCS Broadband		7			
KNLF391	CW - PCS Broadband					
KNLF467	CW - PCS Broadband					
KNLF882	CW - PCS Broadband					
KNLF928	CW - PCS Broadband		- 1	0		
KNLF948	CW - PCS Broadband			4		
KNLF948	CW - PCS Broadband			-6		
KNLG485	CW - PCS Broadband					
KNLG502	CW - PCS Broadband					
KNLG518	CW - PCS Broadband					

^{*} Note: Items 190 – 194 are for New Leases involving spectrum associated with site-based authorizations when only a portion of the licensed locations, paths and/or frequencies will be leased.

FCC Form 608 Schedule A

Federal Communications Commission

Approved by OMB 3060 - 1058 See 608 Main Form Instructions for public burden estimate

Schedule for Licensees that Received Bidding Credits or Involving Licenses Won in Closed Bidding

Designated Entity Information Bidding Credits	
Has the full amount of the bidding credits awarded with regard to each of the subject license(s) been paid as part of unjust enrichment payment(s) in previous transaction(s)?	() <u>Y</u> es <u>N</u> o
If the response to Item 1 is 'Y', Items 2 and 3 are not required to be completed.	
Bidding Credits - (Spectrum Manager Leases Only)	
2a) Does the Applicant have a general partnership interest or have a direct or indirect ownership interests of ten percent or greater in the Licensee?	()Yes No
2b) Is the Applicant a "controlling interest holder" or "affiliate" of the current Licensee?	()Yes No
For purposes of determining whether the Licensee has retained the requisite degree of ownership and control over the leased spectrum in order to remain eligible for the license or for bidding credits, the <i>de jure</i> control standard in 47 CFR § 1.2110 and the <i>de facto</i> control standard in 47 CFR § 1.9010 will be applied (pursuant to the conditions set forth in 47 CFR § 1.9020).	
2c) Does the Applicant share office space, equipment, or other facilities with any party controlling the entity from which spectrum is being leased/subleased?	()Yes No
2d) Is the Applicant a disclosable interest holder that holds a ten percent or greater interest of any kind in the Licensee and is the Lease/Sublease for more than 25% of the spectrum capacity of the subject license(s)?	()Yes No
2e) Does the Licensee certify that the Lease/Sublease does not affect its continuing eligibility to retain bidding credit(s)?	() Yes No
Bidding Credits – (Long-Term <i>De Facto</i> Transfer Leases Only) Eligibility	
3a) With respect to each of the subject licenses, the Applicant:	
() qualifies for the same designated entity benefit as the current Licensee	
() qualifies for a different designated entity benefit than the current Licensee	
() does not qualify for any designated entity status	
3b) If the Applicant states in Item 3a that it qualifies for the same designated entity benefit as the current Licensee or designated entity status than the current Licensee, the Applicant qualifies for a (select one):	qualifies for a different
() small business bidding credit (%)	
() rural service provider bidding credit	
3c) Is the Applicant a disclosable interest holder that holds a ten percent or greater interest of any kind in the Licensee and is the Lease/Sublease for more than 25% of the spectrum capacity of the subject license(s)?	() Yes No

Closed Bidding Licenses	
4) Have construction notifications been submitted as required by the Commission's Rules for each of the subject licenses?	() Yes No
If the response to Item 4 is 'Y', Items 5 and 6 are not required to be completed.	
Closed Bidding Licenses – (Spectrum Manager Leases Only)	
5a) Does the Applicant have a general partnership interest or have a direct or indirect ownership interest of ten percent or greater in the Licensee?	()Yes No
5b) Is the Applicant a "controlling interest holder" or "affiliate" of the current Licensee?	() <u>Y</u> es <u>N</u> o
5c) Does the Applicant share office space, equipment or other facilities with any party controlling the entity from which spectrum is being leased?	() Y es N o
5d) Does the Licensee certify that the Lease/Sublease does not affect its continuing eligibility to retain closed bidding licenses?	() Y es N o
Closed Bidding Licenses – (Long-Term <i>De Facto</i> Transfer Leases Only) Eligibility	
With respect to each of the subject licenses, the Applicant: () a) qualifies for closed bidding	1
() b) does not qualify for closed bidding	

7) Revenue and Asset Informati Purpose (Check Modify if filing a provided on the original filing)		t ation and changing the Revenue and Asset Informat	ion from what was
Modify			
)		
Gross Revenue Disclosure	Nost Recent Repo	rtable Year	
8a) Were the Applicant and any pred If 'N', explain why in an attach		existence for a full year of the relevant period?	() <u>Y</u> es <u>N</u> o
If 'Y', provide the following infor	mation.		
8b) Gross Revenues	\$	(Format: 99,999.99)	
8c) Year-end Date:		(Date Format: MM/DD/YYYY)	
One Year Prior to Most Recent	Reportable Year		
9a) Were the Applicant and any pred If 'N', explain why in an attach		existence for a full year of the relevant period?	() <u>Y</u> es <u>N</u> o
If 'Y', provide the following inform	mation.		
9b) Gross Revenues	\$	(Format: 99,999.99)	
9c) Year-end Date:		(Date Format: MM/DD/YYYY)	
Two Years Prior to Most Recen	t Reportable Year		
	edecessors-in-interest in	existence for a full year of the relevant period?	() <u>Y</u> es <u>N</u> o
If 'Y', provide the following infor	mation.		
10b) Gross Revenues	\$	(Format: 99,999.99)	
10c) Year-end Date:		(Date Format: MM/DD/YYYY)	
Three Years Prior to Most Rece	ent Reportable Year		
	edecessors-in-interest in	existence for a full year of the relevant period? If	() <u>Y</u> es <u>N</u> o
If 'Y', provide the following information	n.		
11b) Gross Revenues	\$	(Format: 99,999.99)	
11c) Year-end Date:		(Date Format: MM/DD/YYYY)	
Four Years Prior to Most Recer	nt Reportable Year		
	edecessors-in-interest in	existence for a full year of the relevant period? If	() <u>Y</u> es <u>N</u> o
If 'Y', provide the following information	n.		
12b) Gross Revenues	\$	(Format: 99,999.99)	
12c) Year-end Date:		(Date Format: MM/DD/YYYY)	

Average Gross Revenue	
13) Average Gross Revenue of Reported Years: \$	(Format: 99,999.99)
Asset Disclosure	
14) Total Assets as of Application Filing Date: \$	
Financial Statements	
15) Audited or Unaudited (Check One)	
The Applicant used audited financial statements.	
The Applicant used unaudited financial statements prepared in accordance with certified by the Applicant's chief financial officer or the equivalent.	h Generally Accepted Accounting Principles (GAAP) and

Closed Bidding/Designated Entity Eligibility

Total Gross Revenues for M	Most Recent Reportab	le Year
36a) Gross Revenues	\$	(Format: 99,99 9.99)
36b) Year-end Date:		(Date Format: MM/DD/YYYY)
Total Gross Revenues for C	One Year Prior to Most	t Recent Reportable Year
37a) Gross Revenues:	\$	(Format: 99,999.99)
37b) Year-end Date:		(Date Format: MM/DD/YYYY)
Total Gross Revenues for I	Two Years Prior to Mo	st Recent Reportable Year
38a) Gross Revenues:	\$	(Format: 99,999.99)
38b) Year-end Date:		(Date Format: MM/DD/YYYY)
Total Gross Revenues for	or Three Years Prio	r to the Most Recent Reportable Year
39a) Gross Revenues:	\$	(Format:
39b) Year-end Date:	1114700 10101	(Date Format:
otal Gross Revenues for	Four Years Prior to t	he Most Recent Reportable Year
40a) Gross Revenues:	\$	(Format: 99,999.99)
40b) Year-end Date:		(Date Format: MM/DD/YYYY)
Total Aggregate Average G Revenue Data)	iross Revenues for De	signated Entity (License(s) Requiring Disclosure of Three Years of Gross
41) Aggregate Average Gross F	Revenue: \$	(Format: 99,999.99)
Total Aggregate Average G Revenue Data)	ross Revenues for De	signated Entity (License(s) Requiring Disclosure of Five Years of Gross
41) Aggregate Average Gross	Revenue: \$	(Format: 99,999.99)
Total Aggregate Average G	ross Revenues for Clo	osed Bidding
42) Aggregate Average Gross F	Revenue: \$	(Format: 99, 999.99)
Total Assets Disclosure for	Closed Bidding	
	\$	_(Format: 99,999.99)

Rural Service Provider Bidding Credit	
36) Is the Applicant seeking a Rural Service Provider (RSP) bidding credit?	() <u>Y</u> es <u>N</u> o
If the Applicant (the Lessee/Sublessee/Transferee) is seeking a rural service provider (RSP) bidding credit, provid requested in a-e.	Let in an exhibit the following information
a) for the Applicant, submit the combined number of commercial communications service subscribers to wireless, that the Applicant serves and provide a list of the name(s) and the Federal Information Processing Standard (FIPS the Applicant has at least one commercial wireless, wireline, broadband, or cable subscriber; b) for each of the Applicant's Affiliates, Controlling Interests, and the Affiliates of its Controlling Interests, submit th Registration Number (FRN), its relationship to the Applicant, and its combined number of commercial communicat wireline, broadband, and cable services. For each of the Applicant's Affiliates, Controlling Interests, and the Affiliate provide a list of the name(s) and the FIPS number(s) for each county in which it has at least one commercial wirel subscriber; c) if neither the Applicant, nor any of its Affiliates, its Controlling Interests, or the Affiliates of its Controlling Interest broadband, or cable subscriber in a market for which the Applicant is applying for a license, list the market(s) in will Controlling Interests, and the Affiliates of its Controlling Interests have no such subscribers; d) a detailed explanation demonstrating that: (i) the Applicant is in the business of providing commercial communiserves predominantly rural areas; and (iii) the primary focus of the Applicant's business activity is the provision of counties with a population density of 100 or fewer persons per square mile); and e) If the Applicant is an existing rural partnership that was providing service as of July 16, 2015, provide a detailed member of the partnership is independently eligible for the RSP bidding credit by providing, with respect to each minformation as is required in a-d above.	S) number(s) for each county in which the individual or entity's name, its FCC tions service subscribers to wireless, attes of its Controlling Interests, also less, wireline, broadband, or cable the shave at least one wireless, wireline, which the Applicant, its Affiliates, its ideations services; (ii) the Applicant services to rural areas (defined as dexplanation demonstrating that each

Federal Communications Commission

Approved by OMB 3060 - 1058 See 608 Main Form Instructions for public burden estimate

Schedule for New Lease or New Sublease

Term of Lease [For New Leases Only]	
1) Indicate whether the Lease is:	
(x) Long-Term or () Short-Term*	
* The cumulative lease period for a Short-Term Lease cannot exceed 365 days from the original commencement da	te.
2) If this filing is for a Long-Term <i>De Facto</i> Transfer Lease, have the Licensee and Lessee entered into any Short-Term <i>De Facto</i> Transfer Lease(s) with regard to any spectrum covered by the license(s) that are part of this filing or within the same geographic area(s) of the license(s) that are part of this filing?	(N) Yes No
Leased Spectrum (For Geographically-Licensed Services) [For New Leases Only]	
3a) Does this filing involve geographic-area licenses where only a portion of the licensed spectrum and/or the licensed geographic area will be leased?	(ү) <u>Y</u> es <u>N</u> o
3b) If the answer to 3a is 'Yes', does this filing involve one or more individual point-to-point microwave links that will be leased?	(N) <u>Y</u> es <u>N</u> o
If the response to 3b is 'Yes', complete Schedule H. If the response to 3b is 'No', complete Schedule F and, if applicable, Schedule G.	
Leased Spectrum (For Site-Based Services) [For New Leases Only]	
3c) Does this filing involve site-based licenses where only a portion of the licensed locations, paths and/or frequencies	
will be leased?	() <u>Y</u> es <u>N</u> o
If the response to 3c is 'No', complete Items 184 (Call Sign) and 185 (Radio Service Code) on the Main Form. If the response to 3c is 'Yes', in addition to Items 184 (Call Sign) and 185 (Radio Service Code), complete Items 186-190 (Location Number, Path Number, Frequency Number, Lower Frequency and Upper Frequency), as appropriate, on the Main Form.	
Type and Term of Sublease [For New Subleases Only]	
4a) If the existing Lease is a Long-Term <i>De Facto</i> Transfer Lease, are the Lessee and Sublessee entering into a Spectru or a Long-Term <i>De Facto</i> Transfer Sublease?	m Manager Sublease
of a Long-Term De Facto Harister Sublease:	
() Spectrum Manager Sublease or () Long-Term <i>De Facto</i> Transfer Sublease	
4b) If the answer to 4a is 'Spectrum Manager Sublease', indicate whether the Sublease is:	
() Long-Term or () Short-Term	
5) If the existing Lease is a Long-Term Spectrum Manager Lease, indicate whether the Spectrum Manager Sublease is:	
() Long-Term or () Short-Term	

Federal Communications Commission

Approved by OMB 3060 - 1058 See 608 Main Form Instructions for public burden estimate

Schedule for Supplemental Information Pertaining to a New Lease, New Sublease, Revision to Extend the Term of an Existing Lease or Sublease, or Revision to Cancel an Existing Lease or Sublease

License Authorizations/Lease Identifiers/Sublease Identifiers (Complete as many Schedule E's as necessary)

LICCHSC Additionizatio	martinerare	bubicase identificis (Complete as many Col	icadic L 3 as ricocssai	y <i>)</i>
1) Call Sign(s) or Lease/Sublease Identifier(s)	2) Radio Service Code	3) Commencement Date (MM/DD/YYYY) OR Check box for FCC Grant Date	4) Expiration Date (MM/DD/YYYY)	5) Revised Expiration Date (MM/DD/YYYY)	6) Cancellation Date (MM/DD/YYYY) OR Check box if Lease/Sublease Never Commenced
KNLF235	CW	X	06/23/2025		
KNLF237	CW	X	06/23/2025		
KNLF251	CW	<u>x</u> ,	06/23/2025		
KNLF256	CW	X	06/23/2025		
KNLF367	CW	X	09/16/2026		
KNLF391	CW	X	09/16/2026		
KNLF467	CW	X	09/16/2026		
KNLF882	CW	X	09/16/2026		
KNLF928	CW	X	09/16/2026		
KNLF948	cw	X	09/16/2026		
KNLG485	CW	X	09/16/2026		
KNLG502	CW	X	09/16/2026	~	

1) Call Sign(s) or Lease/Sublease Identifier(s)	2) Radio Service Code	3) Commencement Date (MM/DD/YYYY) OR Check box for FCC Grant Date	4) Expiration Date (MM/DD/YYYY)	5) Revised Expiration Date (MM/DD/YYYY)	6) Cancellation Date (MM/DD/YYYY) OR Check box if Lease/Sublease Never Commenced
KNLG518	CW		09/16/2026		
		X			

Federal Communications Commission

Approved by OMB 3060 - 1058 See 608 Main Form Instructions for public burden estimate

	for Defined Geographic Area To Be Leased eographically-Licensed Services)	I
Call Sign		
1) Call Sign: <u>KNLF235</u>		
Geographic Area of Spectrum To Be Inc	cluded in Lease	
2) Defined Area to be Leased	3) Undefined Area to be Leased (Complete Schedule G)	4a) Population of Leased Area
	Schedule G # Attached:1	

5) Frequencies of Spectrum To Be Included in Lease (MHz)

Spectrum Leased	
Lower Frequency/Bandwidth	Upper Frequency/Bandwidth
001850.00000000	001860.00000000
001930.0000000	001940.00000000

Federal Communications Commission

Call Sign	graphically-Licensed Services)	
1) Call Sign: <u>KNLF237</u>		
Geographic Area of Spectrum To Be Inclu	ded in Lease	
2) Defined Area to be Leased	3) Undefined Area to be Leased (Complete Schedule G)	4a) Population of Leased Area
	Schedule G # Attached:2	
Frequencies of Spectrum To Be Includ	ed in Lease (MHz)	
pectrum Leased		
Lower Frequency/Bandw	idth Upper	Frequency/Bandwidth

Federal Communications Commission

uded in Lease	
3) Undefined Area to be Leased (Complete Schedule G)	4a) Population of Leased Area
Schedule G # Attached:3	
ded in Lease (MHz)	
width Upper	Frequency/Bandwidth
	Undefined Area to be Leased (Complete Schedule G) Schedule G # Attached:3 ded in Lease (MHz)

Federal Communications Commission

(G	for Defined Geographic Area To Be Leased eographically-Licensed Services)	1
call Sign		
) Call Sign: KNLF256		
eographic Area of Spectrum To Be In	cluded in Lease	
2) Defined Area to be Leased	3) Undefined Area to be Leased (Complete Schedule G)	4a) Population of Leased Area
	Schedule G # Attached:4	
Frequencies of Spectrum To Be Incl	uded in Lease (MHz)	
ectrum Leased		
Lower Frequency/Band	dwidth Upper	Frequency/Bandwidth

Federal Communications Commission

	e for Defined Geographic Area To Be Leased Geographically-Licensed Services)	d
Call Sign		
1) Call Sign: <u>KNLF367</u>		
Geographic Area of Spectrum To Be In	ncluded in Lease	
2) Defined Area to be Leased	3) Undefined Area to be Leased (Complete Schedule G)	4a) Population of Leased Area
	Schedule G # Attached:5	
5) Frequencies of Spectrum To Be Inc	luded in Lease (MHz)	
Spectrum Leased		
Lower Frequency/Bar	ndwidth Upper	Frequency/Bandwidth

Federal Communications Commission

	eographically-Licensed Services)	
call Sign		
) Call Sign: <u>KNLF367</u>		
eographic Area of Spectrum To Be In	cluded in Lease	
2) Defined Area to be Leased	3) Undefined Area to be Leased (Complete Schedule G)	4a) Population of Leased Area
	Schedule G # Attached:6	
Frequencies of Spectrum To Be Incoectrum Leased	luded in Lease (MHz)	
Lower Frequency/Bar	dwidth	Frequency/Bandwidth

Federal Communications Commission

Call Sign		
1) Coll Cign. Man 5004		
1) Call Sign: KNLF391		
eographic Area of Spectrum To Be Inc	luded in Lease	
2) Defined Area to be Leased	3) Undefined Area to be Leased (Complete Schedule G)	4a) Population of Leased Area
	Schedule G # Attached:7	
Frequencies of Spectrum To Be Incl	uded in Lease (MHz)	
pectrum Leased		
Lower Frequency/Band	lwidth Upper	Frequency/Bandwidth

Federal Communications Commission

	eographically-Licensed Services)	
call Sign		
Call Sign: <u>KNLF467</u>		
eographic Area of Spectrum To Be Inc	luded in Lease	
2) Defined Area to be Leased	3) Undefined Area to be Leased (Complete Schedule G)	4a) Population of Leased Area
	Schedule G # Attached:8	
Frequencies of Spectrum To Be Incl	uded in Lease (MHz)	
	luidat. Hanna	Francisco es //Dan desidable
Lower Frequency/Band	opper	Frequency/Bandwidth

Federal Communications Commission

	for Defined Geographic Area To Be Lease eographically-Licensed Services)	ed
Call Sign		
1) Call Sign: <u>KNLF882</u>		
Geographic Area of Spectrum To Be Inc	luded in Lease	
2) Defined Area to be Leased	3) Undefined Area to be Leased (Complete Schedule G)	4a) Population of Leased Area
	Schedule G # Attached:9	
5) Frequencies of Spectrum To Be Incl	uded in Lease (MHz)	
Spectrum Leased		
Lower Frequency/Band	Width Uppe	r Frequency/Bandwidth

Federal Communications Commission

Call Sign		
1) Coll Cigny MAII FOOD		
1) Call Sign: <u>KNLF928</u>		
eographic Area of Spectrum To Be Inc	luded in Lease	
2) Defined Area to be Leased	3) Undefined Area to be Leased (Complete Schedule G)	4a) Population of Leased Area
	Schedule G # Attached:10	
Frequencies of Spectrum To Be Inclu	uded in Lease (MHz)	
pectrum Leased		
Lower Frequency/Band	width Upper	Frequency/Bandwidth

Federal Communications Commission

Call Sign		
) Call Sign: <u>KNLF948</u>		
eographic Area of Spectrum To Be Inc	luded in Lease	
2) Defined Area to be Leased	3) Undefined Area to be Leased (Complete Schedule G)	4a) Population of Leased Area
	Schedule G # Attached:11	
Frequencies of Spectrum To Be Inclu	ıded in Lease (MHz)	
pectrum Leased		
Lower Frequency/Band	width Upper	Frequency/Bandwidth

Federal Communications Commission

	for Defined Geographic Area To Be Lease eographically-Licensed Services)	d
Call Sign		
1) Call Sign: <u>KNLF948</u>		
Geographic Area of Spectrum To Be Inc	cluded in Lease	
2) Defined Area to be Leased	3) Undefined Area to be Leased (Complete Schedule G)	4a) Population of Leased Area
	Schedule G # Attached:12	
5) Frequencies of Spectrum To Be Incl	uded in Lease (MHz)	
Spectrum Leased		
Lower Frequency/Band	dwidth	Frequency/Bandwidth

Federal Communications Commission

	eographically-Licensed Services)	
Call Sign		
1) Call Sign: KNLG485		
Geographic Area of Spectrum To Be Inc	cluded in Lease	
2) Defined Area to be Leased	3) Undefined Area to be Leased (Complete Schedule G)	4a) Population of Leased Area
	Schedule G # Attached:13	
5) Frequencies of Spectrum To Be Incl	uded in Lease (MHz)	
Spectrum Leased		
Lower Frequency/Band	dwidth Uppe	Frequency/Bandwidth

Federal Communications Commission

	for Defined Geographic Area To Be Lease eographically-Licensed Services)	ed
Call Sign		
1) Call Sign: <u>KNLG502</u>		
Geographic Area of Spectrum To Be Inc	cluded in Lease	
2) Defined Area to be Leased	3) Undefined Area to be Leased (Complete Schedule G)	4a) Population of Leased Area
	Schedule G # Attached:14	
5) Frequencies of Spectrum To Be Incl	uded in Lease (MHz)	
Spectrum Leased		
Lower Frequency/Band	dwidth Uppe	r Frequency/Bandwidth

Federal Communications Commission

	or Defined Geographic Area To Be Lease eographically-Licensed Services)	ed
Call Sign		
1) Call Sign: KNLG518		
Geographic Area of Spectrum To Be Inc	luded in Lease	
2) Defined Area to be Leased	3) Undefined Area to be Leased (Complete Schedule G)	4a) Population of Leased Area
	Schedule G # Attached:15	
5) Frequencies of Spectrum To Be Inclu	ided in Lease (MHz)	
Spectrum Leased		
Lower Frequency/Band	Width	er Frequency/Bandwidth

F	CC	60	8
S	ched	lule	G

Approved by OMB 3060-1058 See 608 Main Form Instructions for public burden estimate

Number:	1

Schedule for Leases that Involve an Undefined Geographic Area

For each undefined geographic area, complete up to 300 Latitude/Longitude combinations for every 3 degrees azimuth, using NAD83 Datum.

Latitude (DD-MM-SS.S-D)

1	38-26-13.5 N	082-42-26.7 W	
2	38-26-12.8 N	082-42-08.2 W	
3	38-26-05.8 N	082-42-06.6 W	
4	38-26-00.5 N	082-42-13.5 W	
5	38-26-00.7 N	082-42-25.2 W	
6	38-26-13.5 N	082-42-26.7 W	

F	CC	60	8
S	chec	lule	G

Approved by OMB 3060-1058 See 608 Main Form Instructions for public burden estimate

Number: 2	
-----------	--

Schedule for Leases that Involve an Undefined Geographic Area

For each undefined geographic area, complete up to 300 Latitude/Longitude combinations for every 3 degrees azimuth, using NAD83 Datum.

Latitude (DD-MM-SS.S-D)

1	38-52-15.4 N	089-24-33.8 W
2	38-52-15.4 N	089-24-23.5 W
3	38-51-59.9 N	089-24-19.2 W
4	38-51-51.5 N	089-24-26.0 W
5	38-51-51.5 N	089-24-43.2 W
6	38-52-00.8 N	089-24-43.2 W
7	38-52-15.4 N	089-24-33.8 W

FCC	60	8
Sched	ule	G

Approved by OMB 3060-1058 See 608 Main Form Instructions for public burden estimate

Number:	3
---------	---

Schedule for Leases that Involve an Undefined Geographic Area

For each undefined geographic area, complete up to 300 Latitude/Longitude combinations for every 3 degrees azimuth, using NAD83 Datum.

Latitude (DD-MM-SS.S-D)

1	37-10-52.2 N	083-47-34.4 W
2	37-10-55.7 N	083-47-29.6 W
3	37-10-50.5 N	083-47-15.2 W
4	37-10-44.4 N	083-47-12.3 W
5	37-10-38.8 N	083-47-16.8 W
6	37-10-37.7 N	083-47-24.1 W
7	37-10-41.2 N	083-47-28.2 W
8	37-10-52.2 N	083-47-34.4 W

F	C	C	6	0	8
S	ch	ed	u	le	G

Approved by OMB 3060-1058 See 608 Main Form Instructions for public burden estimate

Num	her:	4	
Nulli	NEI.	-	

Schedule for Leases that Involve an Undefined Geographic Area

For each undefined geographic area, complete up to 300 Latitude/Longitude combinations for every 3 degrees azimuth, using NAD83 Datum.

Latitude (DD-MM-SS.S-D)

1	32-53-41.3 N	090-27-04.6 W
2	32-53-44.5 N	090-25-39.4 W
3	32-52-45.6 N	090-25-38.1 W
4	32-52-47.0 N	090-27-01.3 W
5	32-53-41.3 N	090-27-04.6 W
	02 30 41.0 N	000 ZF 04.0 W

FC(C	60	8
Sch	edi	ule	G

Approved by OMB 3060-1058 See 608 Main Form Instructions for public burden estimate

Number:	5	
---------	---	--

Schedule for Leases that Involve an Undefined Geographic Area

For each undefined geographic area, complete up to 300 Latitude/Longitude combinations for every 3 degrees azimuth, using NAD83 Datum.

Latitude (DD-MM-SS.S-D)

32-43-31.6 N	081-15-29.8 W
32-43-28.5 N	081-14-56.8 W
32-43-01.5 N	081-14-59.6 W
32-43-04.3 N	081-15-33.8 W
32-43-31.6 N	081-15-29.8 W
	32-43-28.5 N 32-43-01.5 N 32-43-04.3 N

F	CC	60	8
S	chec	lule	G

Approved by OMB 3060-1058 See 608 Main Form Instructions for public burden estimate

Number:	6
---------	---

Schedule for Leases that Involve an Undefined Geographic Area

For each undefined geographic area, complete up to 300 Latitude/Longitude combinations for every 3 degrees azimuth, using NAD83 Datum.

Latitude (DD-MM-SS.S-D)

1	31-33-55.8 N	081-54-19.2 W
2	31-33-56.7 N	081-54-11.4 W
3	31-33-52.0 N	081-53-55.9 W
4	31-33-45.5 N	081-53-55.0 W
5	31-33-43.7 N	081-54-18.2 W
6	31-33-55.8 N	081-54-19.2 W

FC	C	60	8
Sch	ed	ule	G

Approved by OMB 3060-1058 See 608 Main Form Instructions for public burden estimate

Number:	7
---------	---

Schedule for Leases that Involve an Undefined Geographic Area

For each undefined geographic area, complete up to 300 Latitude/Longitude combinations for every 3 degrees azimuth, using NAD83 Datum.

Latitude (DD-MM-SS.S-D)

1	31-28-20.6 N	092-27-03.8 W
2	31-28-20.4 N	092-25-59.5 W
3	31-27-39.4 N	092-26-05.1 W
4	31-27-41.9 N	092-27-06.3 W
5	31-28-20.6 N	092-27-03.8 W
5	31-28-20.6 N	092-27-03.8 W

FC	C	60	8
Sch	ed	ule	G

Approved by OMB 3060-1058 See 608 Main Form Instructions for public burden estimate

Num	ber:	8	
INMIII	DCI.	•	

Schedule for Leases that Involve an Undefined Geographic Area

For each undefined geographic area, complete up to 300 Latitude/Longitude combinations for every 3 degrees azimuth, using NAD83 Datum.

Latitude (DD-MM-SS.S-D)

1	34-59-04.6 N	090-48-28.4 W
2	34-59-03.1 N	090-47-26.3 W
3	34-58-23.7 N	090-47-26.6 W
4	34-58-25.8 N	090-48-30.6 W
5	34-59-04.6 N	090-48-28.4 W

FC	C	60	8
Sch	ed	ule	G

Approved by OMB 3060-1058 See 608 Main Form Instructions for public burden estimate

Num	ber:	9	
144111	$\sim \sim 1$.	-	

Schedule for Leases that Involve an Undefined Geographic Area

For each undefined geographic area, complete up to 300 Latitude/Longitude combinations for every 3 degrees azimuth, using NAD83 Datum.

Latitude (DD-MM-SS.S-D)

1	34-40-11.1 N	079-43-15.3 W
2	34-40-30.9 N	079-43-11.2 W
3	34-40-28.8 N	079-42-56.7 W
4	34-40-08.9 N	079-43-01.1 W
5	34-40-11.1 N	079-43-15.3 W

F	CC	60	8
S	ched	lule	G

Approved by OMB 3060-1058 See 608 Main Form Instructions for public burden estimate

Number: 10	lumber: 10	
------------	------------	--

Schedule for Leases that Involve an Undefined Geographic Area

For each undefined geographic area, complete up to 300 Latitude/Longitude combinations for every 3 degrees azimuth, using NAD83 Datum.

Latitude (DD-MM-SS.S-D)

1	31-28-20.6 N	092-27-03.8 W
2	31-28-20.4 N	092-25-59.5 W
3	31-27-39.4 N	092-26-05.1 W
4	31-27-41.9 N	092-27-06.3 W
5	31-28-20.6 N	092-27-03.8 W

F	CC	60	8
S	chec	lule	G

Approved by OMB 3060-1058 See 608 Main Form Instructions for public burden estimate

Number: 11

Schedule for Leases that Involve an Undefined Geographic Area

For each undefined geographic area, complete up to 300 Latitude/Longitude combinations for every 3 degrees azimuth, using NAD83 Datum.

Latitude (DD-MM-SS.S-D)

32-43-31.6 N	081-15-29.8 W
32-43-28.5 N	081-14-56.8 W
32-43-01.5 N	081-14-59.6 W
32-43-04.3 N	081-15-33.8 W
32-43-31.6 N	081-15-29.8 W
	32-43-28.5 N 32-43-01.5 N 32-43-04.3 N

F	CC	60	8
S	ched	lule	G

Approved by OMB 3060-1058 See 608 Main Form Instructions for public burden estimate

Number:	12
---------	----

Schedule for Leases that Involve an Undefined Geographic Area

For each undefined geographic area, complete up to 300 Latitude/Longitude combinations for every 3 degrees azimuth, using NAD83 Datum.

Latitude (DD-MM-SS.S-D)

1	31-33-55.8 N	081-54-19.2 W
2	31-33-56.7 N	081-54-11.4 W
3	31-33-52.0 N	081-53-55.9 W
4	31-33-45.5 N	081-53-55.0 W
5	31-33-43.7 N	081-54-18.2 W
6	31-33-55.8 N	081-54-19.2 W

F	CC	60	8
S	chec	lule	G

Approved by OMB 3060-1058 See 608 Main Form Instructions for public burden estimate

Number: 13	iber: 13	13	ber:	uml	N
------------	----------	----	------	-----	---

Schedule for Leases that Involve an Undefined Geographic Area

For each undefined geographic area, complete up to 300 Latitude/Longitude combinations for every 3 degrees azimuth, using NAD83 Datum.

Latitude (DD-MM-SS.S-D)

1	25-37-06.5 N	080-24-48.7 W
2	25-37-14.5 N	080-24-41.2 W
3	25-37-07.9 N	080-24-28.2 W
4	25-36-59.4 N	080-24-27.9 W
5	25-36-58.9 N	080-24-39.8 W
6	25-37-06.5 N	080-24-48.7 W

F	CC	60	8
S	chec	lule	G

FEDERAL COMMUNICATIONS COMMISSION

Approved by OMB 3060-1058 See 608 Main Form Instructions for public burden estimate

Number: 14		
------------	--	--

Schedule for Leases that Involve an Undefined Geographic Area

For each undefined geographic area, complete up to 300 Latitude/Longitude combinations for every 3 degrees azimuth, using NAD83 Datum.

Latitude (DD-MM-SS.S-D)

Longitude (DDD-MM-SS.S-D)

1	41-26-18.6 N	073-28-18.5 W
2	41-26-19.8 N	073-27-51.5 W
3	41-26-02.2 N	073-27-50.9 W
4	41-26-00.4 N	073-28-06.5 W
5	41-26-18.6 N	073-28-18.5 W
	· ·	

FCC	60	8
Sched	ule	G

FEDERAL COMMUNICATIONS COMMISSION

Approved by OMB 3060-1058 See 608 Main Form Instructions for public burden estimate

Mullibel. '	Number:	15	
-------------	---------	----	--

Schedule for Leases that Involve an Undefined Geographic Area

For each undefined geographic area, complete up to 300 Latitude/Longitude combinations for every 3 degrees azimuth, using NAD83 Datum.

Latitude (DD-MM-SS.S-D)

Longitude (DDD-MM-SS.S-D)

1	45-05-13.0 N	123-23-26.1 W
2	45-05-12.7 N	123-22-40.1 W
3	45-04-55.2 N	123-22-38.7 W
4	45-04-55.6 N	123-23-28.0 W
5	45-05-13.0 N	123-23-26.1 W

Attachment(s):

Туре	Description	Date Entered
0	Exhibit 3 - Site Information	01/04/2023
0	Exhibit 2 - Description of Licenses	01/04/2023
0	Exhibit 1 - Description of Transaction	01/04/2023

REFERENCE COPY

This is not an official FCC license. It is a record of public information contained in the FCC's licensing database on the date that this reference copy was generated. In cases where FCC rules require the presentation, posting, or display of an FCC license, this document may not be used in place of an official FCC license.



Federal Communications Commission Wireless Telecommunications Bureau

RADIO STATION AUTHORIZATION

LICENSEE: NEW CINGULAR WIRELESS PCS, LLC

ATTN: NATIONAL REGULATORY COMPLIANCE NEW CINGULAR WIRELESS PCS, LLC 208 S AKARD ST, 20F DALLAS, TX 75202

Call Sigu KNLF286	File Number
Radio	Service
CW - PCS	Broadband

FCC Registration Number (FRN): 0003291192

Grant Date 06-05-2015	Effective Date 01-24-2024					
Market Number MTA043		nel Block B	Sub-Market Designator 5			
		t Name wille				
st Build-out Date 06-23-2000	2nd Build-out Date 06-23-2005	3rd Build-out Date	4th Build-out Date			

Waivers/Conditions:

This authorization is subject to the condition that, in the event that systems using the same frequencies as granted herein are authorized in an adjacent foreign territory (Canada/United States), future coordination of any base station transmitters within 72 km (45 miles) of the United States/Canada border shall be required to eliminate any harmful interference to operations in the adjacent foreign territory and to ensure continuance of equal access to the frequencies by both countries.

This authorization is subject to the condition that the remaining balance of the winning bid amount will be paid in accordance with Part 1 of the Commission's rules, 47 C.F.R. Part 1.

Conditions:

Pursuant to §309(h) of the Communications Act of 1934, as amended, 47 U.S.C. §309(h), this license is subject to the following conditions: This license shall not vest in the licensee any right to operate the station nor any right in the use of the frequencies designated in the license beyond the term thereof nor in any other manner than authorized herein. Neither the license nor the right granted thereunder shall be assigned or otherwise transferred in violation of the Communications Act of 1934, as amended. See 47 U.S.C. § 310(d). This license is subject in terms to the right of use or control conferred by §706 of the Communications Act of 1934, as amended. See 47 U.S.C. §606.

This license may not authorize operation throughout the entire geographic area or spectrum identified on the hardcopy version. To view the specific geographic area and spectrum authorized by this license, refer to the Spectrum and Market Area information under the Market Tab of the license record in the Universal Licensing System (ULS). To view the license record, go to the ULS homepage at http://wireless.fcc.gov/uls/index.htm?job=home and select "License Search". Follow the instructions on how to search for license information.

Licensee Name: NEW CINGULAR WIRELESS PCS, LLC

Call Sign: KNLF286 File Number: Print Date:

This license is conditioned upon compliance with the provisions of Applications of AT&T Wireless Services, Inc. and Cingular Wireless Corporation For Consent to Transfer Control of Licenses and Authorizations, Memorandum Opinion and Order, FCC 04-255 (rel. Oct. 26, 2004).

Commission approval of this application and the licenses contained therein are subject to the conditions set forth in the Memorandum Opinion and Order, adopted on December 29, 2006 and released on March 26, 2007, and revised in the Order on Reconsideration, adopted and released on March 26, 2007. See AT&T Inc. and BellSouth Corporation Application for Transfer of Control, WC Docket No. 06-74, Memorandum Opinion and Order, FCC 06-189 (rel. Mar. 26, 2007); AT&T Inc. and BellSouth Corporation, WC Docket No. 06-74, Order on Reconsideration, FCC 07-44 (rel. Mar. 26, 2007).

Licensee Name: NEW CINGULAR WIRELESS PCS, LLC

Call Sign: KNLF286 File Number: Print Date:

700 MHz Relicensed Area Information:

Market Name Buildout Deadline Buildout Notification Status

Submitted: 01/23/2024 at 17:43:02

File Number: 0010873512

FCC 601 Main Form

FCC Application for Radio Service Authorization: Wireless Telecommunications Bureau Public Safety and Homeland Security Bureau

Approved by OMB

3060 - 0798

1)	Radio Service Code:	1a) Existing Radio Service Code:	
	cw		
	eral Information		
2)	(Select only one) (AU) NE - New RO - Renewal Only MD - Modification AM - Amendment CA - Cancellation of Lie		quired Notifications quests for Extension of Time
3a)		or a S pecial Temporary Authorization (STA), enter the co structions. Otherwise enter 'N/A' (Not Applicable).	de and (N) <u>MSN/A</u>
3b)	If this application is for Special Temporary Author Refer to Rule 1.915 for an explanation of situation	ority due to an emergency situation, enter 'Y'; otherwise enter some considered to be an emergency.	nter 'N'. (<u>)Y</u> es <u>N</u> o
4)	If this application is for an Amendment or Withdr currently on file with the FCC.	awal, enter the file number of the pending application	File Number
5)	or Administrative Update, enter the call sign of the	Only, Renewal/Modification, Cancellation of License, , he existing FCC license. enter the FCC call sign assignod to the geographic licens	Call Sign KNLF286 e.
6a)	If this application is for a New, Amendment, Ren authorization expiration date (this item is optional)	ewal Only, or Renewal/Modification, enter the requested al).	MM DD /
6b)	If this application is for a Renewal Only or Renewis the license used to provide service to custome purposes or to meet the licensee's public interest.	wal/Modification and the license is a geographic area lice ers (C), or is the license used for private business (international) bi/public safely communications needs (P)?	nse, (<u>)C P</u> al)
7) Is		e Commission's Rules when read in conjunction with the a the Commission's Rules? (NOTE: This question only a tions for applicability and full text of § 1.929).	
8)	Are attachments (other than associated schedule	s) being filed with this application?	(<u>)Y</u> es <u>N</u> o
Fees	, Waivers, and Exemptions		
9)	s the Applicant exempt from FCC application fees		(N <u>)Y</u> es <u>N</u> o
10)	Is the Applicant exempt from FCC regulatory fee	s?	(N <u>)Y</u> es <u>N</u> o
11)	Does this application include a request for a Wai Rule(s)? If 'Yes', attach an exhibit providing rule circumstances.		(N <u>)Y</u> es <u>N</u> o
12)	Are the frequencies or parameters requested in to previously approved by waiver, or functionally in		(<u>)Y</u> es <u>N</u> o

Applicant Information										
13) FCC Registration Number (FRN):										
0003291192										
14) Applicant/Licensee Legal Entity Type: (Select One) ()Individual ()Unincorporated Association (st ()Gov	emr	nent Entity	(X)Corpora	ation	()Limited	Liability	Company
()General Partnership ()Limited Partnership	p ()Li	imited	Liabilit	у Ра	rtnership	()Consort	tium			
() Other:	L	L 6	44	1- /-	- 4	-£!\ -£4L	- 6	/-> 4-	1 /	Was No
 If the Licensee name is being updated, is the update party and for which proper Commission approval 	te a resu has not	been	receiv	ne (d /ed	or proper	notification no	e licens E provid	se(s) to ded?	,	<u>)Y</u> es <u>N</u> o
16) First Name (if individual):	- I	AI:	: Last Name:						Suffix	
17) Legal Entity Name (if other than individual):										
New Cingular Wireless PCS, LLC										
18) Attention To:										
National Regulatory Compliance										
19) P.O. Box:	And/Or	′	Street							
		1	208 S	Ak	ard St, 2	F				
21) City:						22) State:		23) Zip Coo	le:	
Dallas						TX		75202		
24) Telephone Number:		25) Fax:							
(855)699-7073	(214)746-6410									
26) E-Mail Address:										
FCCMW@att.com										
27) Demographics (Optional)										
Race:	Ethnic		sio or I	otio			Gen			
)American Indian or Alaska Native	' '	пізраі	IIC OF L	· Latino (1,)Male		
)Asian	()	Not His	spanic	c or Latino		()Female			
)Black or African-American										
()Native Hawaiian or Other Pacific Islander										
()White										
eal Party in Interest										
28) Name of Real Party in Interest of Applicant (If difference) Applicant):	ent from			29) FCC Reg	istration Numb	er (FRN	l) of Real Par	ty in Inte	erest:
приванц.										
ontact Information (If different from the Applicant)										
) Check here if same as Applicant.										0.6
30) First Name: Jessica					ast Name: Dunk				Suffix: Esq	
			<u> </u>	/uii						E34
31) Company Name: AT&T Services, Inc.										
32) Attention To: NRC										
33) P.O. Box:	And	34) S	treet A	ddre	ess:					
	/Or	2	08 S /	Aka	rd S t, 20	F				
35) City:				П	36) State				Code:	
Dallas					TX			75	202	
38) Telephone Number: (855)699-7073				39)	Fax: (214)740	i-6 4 10		•		
40) E-Mail Address: FCCMW@att.com										

Re	gulatory Status	3												
4	1) This filing is fo	or authoriz	ation to provide	or use the f	ollowii	ng type(s) of	radio servic	e offering (e	nter all th	nat apply):				
(<u>)C</u> ommon Ca	arrier () <u>N</u> on-Comm	on Carrier	() <u>P</u> rivate, in	iternal comm	nunications	()	<u>Broadcast</u>	Services	() <u>B</u> and <u>N</u>	anager
Туј	pe of Radio Sei	rvice												
42	2) This filing is fo	or authoriz	ation to provide	the following	g type	(s) of radio s	ervice (choo	se all that a	pply):					
(<u>)F</u> ixed	(<u>)M</u> obile	(<u>)R</u> ad	liolocation	() <u>S</u> atellite (sound)	() <u>B</u> roadca	st Servi	ces	
43	3) Does the App	olicant prop	ose to provide s	ervice inter	conne	cted to the p	ublic telepho	ne network	?			{) <u>Y</u> es	<u>N</u> o
			(If any answer				nt explainin	g the circu	mstance	es. In pre	paring the	attachn	nent, ref	er to
44	4) Is the Applica	int a foreig	n government or	the represe	entativ	e of any fore	eign governn	nent?				() <u>Y</u> es	<u>N</u> o
43	5) Is the Applica	int an alier	or the represen	tative of an	alien?	,						() <u>Y</u> es	<u>N</u> o
46	6) Is the Applica	int a corpo	ration organized	under the l	aws o	f any foreign	government	?				{) <u>Y</u> es	<u>N</u> o
th			ration of which n a foreign govern							-		() <u>Y</u> e:	<u> М</u> о

wned	s the Applicant directly or indirectly controlled by any other corporation of which more than one-fourth of the capital stock () Yes No is of record or voted by aliens or their representatives, or by a foreign government or representative thereof, or by any ration organized under the laws of a foreign country?
48b) I	f the answer to 47 or 48a is 'Y' select one of the choices below.
	The Applicant is exempt from the provisions of Section 310(b).
	It is not necessary to file a petition for declaratory ruling if the Applicant includes in the attachment required by Item 47 or Item 48a a showing that the requested license(s) is exempt from the provisions of Section 310(b).
	The Applicant has received a declaratory ruling(s) approving its foreign ownership, and the application involves only the acquisition of additional spectrum for the provision of a wireless service in a geographic coverage area for which the Applicant has been previously authorized.
	If checked, include in the attachment required by Item 47 or Item 48a the citation(s) of the applicable declaratory ruling(s) by DA/FCC number, the FCC Record citation, if available, release date, and a statement that there has been no change in the foreign ownership of the Applicant since the issuance of its ruling.
	The Applicant: (i) has received a declaratory ruling(s) approving its foreign ownership, but is not able to make the certification specified immediately above; or (ii) is an "affiliate" of a Licensee or Lessee/Sublessee that received a declaratory ruling(s) under 47 CFR § 1.5000(a) and is relying on the affiliate's ruling for purposes of filing this application as permitted under the affiliate's ruling and 47 CFR § 1.5004(b)
	If checked, and if the Applicant received its declaratory ruling(s) on or after August 9, 2013, include in the attachment required by Item 47 or Item 48a the citation(s) of the Applicant's declaratory ruling(s) by DA/FCC number, the FCC Record citation, if available, release date, and a statement that the Applicant is in compliance with the terms and conditions of its ruling and with the Commission's Rules.
	If checked, and if the Applicant received its declaratory ruling(s) prior to August 9, 2013, include in the attachment required by Item 48a a copy of a petition for declaratory ruling filed contemporaneously with the Commission to extend the Applicant's existing ruling(s) to cover the same radio service(s) and geographic coverage area(s) involved in the application. Alternatively, the Applicant may request a new declaratory ruling pursuant to Section 1.5000(a) of the Commission's Rules, 47 CFR § 1.5000 (a). Petitions for declaratory ruling may be filed electronically on the Internet through the International Bureau Filing System (IBFS) (with a copy attached hereto).
	If checked, and if the Applicant is relying on an affiliate's ruling for purposes of filing this application, include in the attachment required by Item 47 or Item 48a the citation(s) of the applicable declaratory ruling(s) by DA/FCC number, the FCC Record citation, if available, release date, and a statement that the Applicant is in compliance with the terms and conditions of the named affiliate's ruling and with the Commission's Rules. The Applicant must also include a certification of compliance signed by the named affiliate or other qualified entity as specified in 47 CFR § 1.5004(b). See Main Form Instructions for Items 47 or 48a, as applicable.
	The Applicant has not received a declaratory ruling approving its foreign ownership and is requesting a declaratory ruling under 47 CFR § 1.5004(b) in a petition filed contemporaneously with the Commission.
	If checked, include in the attachment required by Item 47 or 48a a copy of the petition for declaratory ruling filed contemporaneously with the Commission pursuant to 47 CFR § 1.5004(b). Petitions for declaratory ruling may be filed electronically on the Internet through the International Bureau Filing System (IBFS) (with a copy attached hereto).

Basic Qualification Questions				
49) Has the Applicant or any party to this application had any FCC station authorization, license or construction permit revoked or had any application for an initial, modification or renewal of FCC station authorization, license, or construct permit denied by the Commission?	ion (() <u>Y</u> es	<u>N</u> o
50) Has the Applicant or any party to this application, or any party directly or indirectly controlling the Applicant, ever been convicted of a felony by any state or federal court?		(<u>)Y</u> es	<u>N</u> o
51) Has any court finally adjudged the Applicant or any party directly or indirectly controlling the Applicant guilty of unlawfully monopolizing or attempting unlawfully to monopolize radio communication, directly or indirectly, through control of manufacture or sale of radio apparatus, exclusive traffic arrangement, or any other means or unfair methods of competition?		() <u>Y</u> es	<u>N</u> o
Note: If the answer to any of 49-51 is 'Y', attach an exhibit explaining the circumstances.				
Aeronautical Advisory Station (Unicom) Certification 52) () I certify that the station will be located on property of the airport to be served, and, in cases where the airport does not have, RCO, or FAA flight service station, that I have notified the owner of the airport and all aviation service organizations to within ten days prior to application.				:
Broadband Radio Service and Educational Broadband Service Cable Cross-Ownership			12.5	
53a) Will the requested facilities be used to provide multichannel video programming service?		(<u>)Y</u> es	
53b) If the answer to question 53a is 'Y', does the Applicant operate, control or have an attributable interest (as defined in 47 CFR § 27.1202) in a cable television system whose franchise area is located within the geographic service area of the requested facilities?		(<u>)Y</u> es	<u>N</u> o
Note: If the answer to question 53b is 'Y', attach an exhibit explaining how the Applicant complies with 47 CFR § 27.1202 or justifying a waiver of that rule. If a waiver of the Commission Rule(s) is being requested, Item 11a must be answered 'Y'.				
Broadband Radio Service and Educational Broadband Service (Part 27)				
54) (For EBS only) Does the Applicant comply with the programming requirements contained in 47 CFR § 27.1203?	((<u>)Y</u> es	<u>N</u> o
Note: If the answer to item 54 is 'N', attach an exhibit explaining how the Applicant complies with 47 CFR § 27.1203 of the Commission's Rules or justifying a waiver of that rule. If a waiver of the Commission Rule(s) is being requested, Item 11a must answered 'Y'.	t be			
55) (For BRS and EBS) Does the Applicant comply with 47 CFR §§ 27.50, 27.55, and 27.1221?	- (() <u>Y</u> es	<u>N</u> o
Note: If the answer to item 55 is 'N', attach an exhibit justifying a waiver of that rule(s). If a waiver of the Commission Rule(s) is being requested, Item 11a must be answered 'Y'.	S			
For Applicants Who Participated in an Auction				
56) Is the Applicant a qualifying rural wireless partnership or a member of a qualifying rural wireless partnership?		() <u>Y</u> es	<u>N</u> o
Note: If the answer to item 56 is 'Y' , attach an exhibit listing all mombers of the qualifying rural wireless partnership, including FRN numbers.	their			
For Renewal Applicants				
57) Operation/Performance Requirement Certification				
[For a site-based license]: Applicant certifies that it is continuing to operate consistent with its most recently filed construction notification (or most recent authorization, if no construction notification was required).	() <u>Y</u> e	s <u>N</u> o	
[For a geographic license, commercial service - licensee in its initial license term with an interim performance requirement]. Applicant certifies that it has met its interim performance requirement, that over the portion of the license term	() <u>Y</u> e	s <u>N</u> o	
following the interim performance requirement, it continues to use its facilities to provide at least the level of service required by its interim performance requirement, it has met its final performance requirement, and it continues to use its facilities to provide at least the level of service required by its final performance requirement through the end of the license term.				
For a geographic license, commercial service - licensee in its initial license term with no interim performance requirement]: Applicant certifies that it has met its final performance requirement and it continues to use its facilities to provide at least the level of service required by its final performance requirement through the end of the license term. [Note: licensee must provide a showing demonstrating that the final performance requirement has been met, either separately in a timely application for notification of completion of construction, or as part of its renewal application, depending on the radio service.]	() <u>Y</u> e	s <u>N</u> o	
For a geographic license, commercial service - licensee in any subsequent term]: Applicant certifies that it continues to use its facilities to provide at least the level of service required by its final performance requirement through the end of any subsequent license terms.	() <u>Y</u> e	s <u>N</u> o	
[For a geographic license, private systems - licensee in its initial license term with an interim performance requirement]: Applicant certifies that it has met its interim performance requirement, that over the portion of the license term following the interim performance requirement, it continues to use its facilities to further its private business or public interest/public safety communications needs at or above the level required to meet its interim performance requirement, it has met its final performance requirement, and it continues to use its facilities to provide at least the level of operation required by its final performance requirement through the end of the license term.	() <u>Y</u> e	s <u>N</u> o	
For a geographic license, private systems - licensee in its initial license term with no interim performance requirement]: Applicant certifies that it has met its final performance requirement, it continues to use its facilities to further its private business or public interest/public safefy communications needs, and it continues to use its facilities to provide at least the level of operation required by its final performance requirement through the end of the license term. [Note: licensee must provide a showing demonstrating that the final performance requirement has been met, either separately in a timely application for notification of completion of construction, or as part of its renewal application, depending on the radio service.]	() <u>Y</u> e	s <u>N</u> o	

For a geographic license, private systems - licensee in any subsequent term]: Applicant certifies that it continues to use s facilities to further its private business or public interest/public safety communications needs at or above the level required to neet its final performance requirement through the end of any subsequent license terms.	() <u>Y</u> es <u>N</u> o
For a partitioned or disaggregated license without a performance requirement, for the first renewal application filed fter effective date of the rules]: Applicant certifies that the partitioned and/or disaggregated license that is the subject of this enewal application has no separate performance requirement and that this is the first renewal of this license filed subsequent to be effective date of the rules.	() <u>Y</u> es <u>N</u> o
For a partitioned or disaggregated license without a performance requirement, for any subsequent renewal filings]: pplicant certifies that it continues to use its facilities to provide service or to further the applicant's private business or public nterest/public safety needs.	() <u>Y</u> es <u>N</u> o
discontinuance of Service Certification	
58) Applicant certifies that no permanent discontinuance of service or operation, as applicable, occurred during its current license term.	() <u>Y</u> es <u>N</u> o
Note: If the response to either item 57 or item 58 is 'N', attach an exhibit that demonstrates that over the course of the license term, the Applicant provided and continues to provide service to the public, or operated and continues to operate the license to meet the Applicant's private business or public interest/public safety communications needs. This exhibit must include a detailed description of the Applicant's provision of service or, when allowed under the relevant service rules or pursuant to waiver, use of the spectrum for private business or public interest/public safety communications needs, during the entire license period and address, as applicable: 1) the level and quality of service provided by the applicant (e.g., the population served, the area served, the number of subscribers, the services offered); (2) the date service commenced, whether service was ever interrupted, and the duration of any interruption or outage; (3) the extent to which service is provided to rural areas; (4) the extent to which service is provided to qualifying tribal land as defined in 47 CFR § 1.2110(e)(3)(i); and (5) any other factors associated with the level of service to the public. The licensee may note in its exhibit: 1) any grant(s) of waiver or extension of a performance deadline or license renewal subject to meeting a performance requirement; or 2) if the final performance deadline and/or expiration date for the license accelerated because the licensee did not meet an interim performance requirement.	
egulatory Compliance Certification [same for all]	() <u>Y</u> es <u>N</u> o
tegulatory Compliance Certification [same for all] 59) Applicant certifies that it has substantially complied with all applicable FCC rules, policies, and the Communications Act of 1934, as amended.	

- 1) The Applicant waives any claim to the use of any particular frequency or of the electromagnetic spectrum as against the regulatory power of the United States because of the previous use of the same, whether by license or otherwise, and requests an authorization in accordance with this application.
- 2) The Applicant certifies that grant of this application would not cause the Applicant to be in violation of any pertinent cross-ownership or attribution rules.*

 *If the Applicant has sought a waiver of any such rule in connection with this application, it may make this certification subject to the outcome of the waiver request.
- 3) The Applicant certifies that all statements made in this application and in the exhibits, attachments, or documents incorporated by reference are material, are part of this application, and are true, complete, correct, and made in good faith.
- 4) The Applicant certifies that neither the Applicant nor any other party to the application is subject to a denial of Federal benefits pursuant to § 5301 of the Anti-Drug Abuse Act of 1988, 21 U.S.C. § 862, because of a conviction for possession or distribution of a controlled substance. This certification does not apply to applications filed in services exempted under § 1.2002(c) of the rules, 47 CFR § 1.2002(c). See 47 CFR § 1.2002(b) for the definition of "party to the application" as used in this certification.
- 5) The Applicant certifies that it either (1) has current required ownership data on file with the Commission, (2) is filing updated ownership data simultaneously with this application, or (3) is not required to file ownership data under the Commission's Rules.
- 6) The Applicant certifies that the facilities, operations, and transmitters for which this authorization is hereby requested are either: (1) categorically excluded from routine environmental evaluation for RF exposure as set forth in 47 CFR § 1.1307(b); or, (2) have been found not to cause human exposure to levels of radiofrequency radiation in excess of the limits specified in 47 CFR §§ 1.1310 and 2.1093; or, (3) are the subject of one or more Environmental Assessments filed with the Commission.
- 7) The Applicant certifies that it has reviewed the appropriate Commission Rules defining eligibility to hold the requested license(s) and is eligible to hold the requested license(s).
- 8) The Applicant certifies that it is not in default on any payment for Commission licenses and that it is not delinquent on any non-tax debt owed to any federal agency.
- The Applicant certifies that the Applicant and all of the related individuals and entities required to be disclosed on this application and FCC Form 602 (FCC Ownership Disclosure Information for the Wireless Telecommunications Services) are not person(s) who have been, for reasons of national security, barred by any agency of the Federal Government from bidding on a contract, participating in an auction, or receiving a grant. This certification applies only to applications for licenses for spectrum that is required by Sections 6103, 6401-6403 of the Middle Class Tax Relief and Job Creation Act of 2012, codified at 47 U.S.C. §§ 309, 1413, 1451-1452, to be assigned by a system of competitive bidding under 47 U.S.C. § 309(j).

Signature 60)Typed or Printed Name of Party Authorized to Sign First Name: MI: Last Name:

First Name:	MI:	Last Name:	Suffix:
Jessica		Dunk	
61) Title: Assistant Secretary - Compliance			
Signature:			62) Date:
Jessica Dunk			01/23/2024
FAILURE TO SIGN THIS APPLICATION MAY RESULT IN D	ISMISSAL	OF THE APPLICATION AND FORFEITURE OF	ANY FEES PAID.

Upon grant of this license application, the Licensee may be subject to certain construction or coverage requirements. Failure to meet the construction or coverage requirements will result in termination of the license. Consult appropriate FCC regulations to determine the construction or coverage requirements that apply to the type of license requested in this application.

Submitted: 01/13/2023 at 18:08:22

File Number: 0010371577

FCC 601

Main Form

1) Radio Service Code:

FCC Application for Radio Service Authorization: Wireless Telecommunications Bureau Public Safety and Homeland Security Bureau

1a) Existing Radio Service Code:

Approved by OMB

3060 - 0798

cw	
General Information	
2) (Select only one) (AU) NE - New RO - Renewal Only AU - Administrative Update MT - Required Notifi MD - Modification RM - Renewal/Modification WD - Withdrawal of Application EX - Requests for E AM - Amendment CA - Cancellation of License	
3a) If this application is for a Demonstration License or a S pecial Temporary Authorization (STA), enter the code and attach the required exhibit as described in the instructions. Otherwise enter 'N/A' (Not Applicable).	(N) <u>M S N/A</u>
3b) If this application is for Special Temporary Authority due to an emergency situation, enter 'Y'; otherwise enter 'N'. Refer to Rule 1.915 for an explanation of situations considered to be an emergency.	(<u>)Y</u> es <u>N</u> o
If this application is for an Amendment or Withdrawal, enter the file number of the pending application currently on file with the FCC.	File Number
5) If this application is for a Modification, Renewal Only, Renewal/Modification, Cancellation of License, , or Administrative Update, enter the call sign of the existing FCC license. If this is a request for Registered Location/Link, enter the FCC call sign assigned to the geographic license.	Call Sign KNLF286
6a) If this application is for a New, Amendment, Renewal Only, or Renewal/Modification, enter the requested authorization expiration date (this item is optional).	MM DD
6b) If this application is for a Renewal Only or Renewal/Modification and the license is a geographic area license, is the license used to provide service to customers (C), or is the license used for private business (internal) purposes or to meet the licensee's public interest/public safety communications needs (P)?	(<u>)C P</u>
7) Is this application "major" as defined in § 1.929 of the Commission's Rules when read in conjunction with the applicable radio service rules found in Parts 22 and 90 of the Commission's Rules? (NOTE: This question only applies to certain site-specific applications. See the instructions for applicability and full text of § 1.929).	(<u>)Y</u> es <u>N</u> o
8) Are attachments (other than associated schedules) being filed with this application?	(<u>)Y</u> es <u>N</u> o
Fees, Waivers, and Exemptions	
9) Is the Applicant exempt from FCC application fees?	(N <u>)Y</u> es <u>N</u> o
10) Is the Applicant exempt from FCC regulatory fees?	(N <u>)Y</u> es <u>N</u> o
11) Does this application include a request for a Waiver of the Commission's Rule(s)? If 'Yes', attach an exhibit providing rule number(s) and explaining circumstances.	(N <u>)Y</u> es <u>N</u> o
12) Are the frequencies or parameters requested in this filing covered by grandfathered privileges, previously approved by waiver, or functionally integrated with an existing station?	(<u>)Y</u> es <u>N</u> o

Applicant Information										
13) FCC Registration Number (FRN):										
0003291192										
14) Applicant/Licensee Legal Entity Type: (Select One ()Individual ()Unincorporated Association		st ()Gov	emi	ment Entity	(X)Corpora	ation	()Limited	Liability	Company
()General Partnership ()Limited Partners	hip ()L	imited.	Liability	у Ра	artnership	()Consort	ium			
/ \ \ \ \ \ \ \ \ \ \ \ \ \ \ \ \ \ \ \										
() Other:	late a resu al has no	ılt from t been	the sa	ile (d ved	or transfer or proper	of control) of th notification not	e licens provid	se(s) to led?	(<u>)Y</u> es <u>N</u> o
16) First Name (if individual):		MI:	Last N	lam	e:				Suffix	:
17) Legal Entity Name (if other than individual):										
NEW CINGULAR WIRELESS PCS, LLC										
18) Attention To:										
FCC Group										
19) P.O. Box:	And/Or	20)	Street	Add	ress:					
			208 S .	. Al	kard St. 2	0 F				
21) City:						22) State:		23) Zip Coo	le:	
Dallas						тх		75202		
24) Telephone Number:				25	5) Fax:					
(855)699-7073					(214)74	6-6410				
6) E-Mail Address:										
FCCMW@att.com										
27) Demographics (Optional)										
Race: ()American Indian or Alaska Native	Ethnie		nic or I	otin	10		Gen	der:)Male		
jamencan mulan or Alaska Native		Jinispai	nic or L	.aum	Ю		'	•		
)Asian	())Not H	ispanic	OF L	_atino		()Female		
)Black or African-American										
)Native Hawaiian or Other Pacific Islander										
)White										
eal Party in Interest										
28) Name of Real Party in Interest of Applicant (If diffe Applicant):	erent from			29) FCC Reg	istration Numbe	er (FRN	l) of Real Par	ty in Inte	erest:
ontact Information (If different from the Applicant)) Check here if same as Applicant.										
30) First Name:		MI:	La	ast N	Name:					Suffix:
Cecil		J	l N	/lati	hew					Esq
31) Company Name: AT&T Services, Inc.										
32) Attention To: FCC Group										
33) P.O. Box:	And /Or		Street A)E				
05/04	1,0		.00 3.		ard St. 20			0717	. 0-1-	
35) City: Dallas					36) State TX	<u> </u>			Code: 202	
38) Telephone Number: (855)699-7073				39)	Fax: (214)740	5-6410		_		
40) E-Mail Address: FCCMW@att.com										

R	Regulatory Status										
Γ	41) This filing is for au	ithorization to provide	or use the follow	ving type(s) of ra	dio service	offering (enter al	l that apply):				
	() <u>C</u> ommon Carrier	r (<u>)N</u> on-Cornr	non Carrier () <u>P</u> rivate, inte	rnal comm	unications () <u>B</u> roadcast	Services	(Band M	anager
T	ype of Radio Service	•									
Γ	42) This filing is for au	uthorization to provide	e the following typ	oe(s) of radio ser	vice (choo:	se all that apply):					
	(<u>)F</u> ixed	(<u>)M</u> obile	(<u>)R</u>	adiolocation	() <u>S</u> atellite (sound) () <u>B</u> roadcas	st Servic	es	
Γ	43) Does the Applicar	nt propose to provide	service intercon	nected to the pub	lic telepho	ne network?			() <u>Y</u> es	<u>N</u> o
	lien Ownership Ques	, .	, .		explaining	g the circumstan	ces. In pre	paring the a	attachm	ent, refe	er to
Γ	44) Is the Applicant a	foreign government	or the representa	tive of any foreig	n governm	ent?			() <u>Y</u> es	<u>N</u> o
r	45) Is the Applicant ar	n alien or the represe	ntative of an alie	n?					() <u>Y</u> es	<u>N</u> o
ľ	46) Is the Applicant a	corporation organize	d under the laws	of any foreign go	overnment'	?			{) <u>Y</u> es	<u>N</u> o
l	47) Is the Applicant a their representatives, foreign country?	•					,		() <u>Y</u> es	<u>N</u> o

wned	s the Applicant directly or indirectly controlled by any other corporation of which more than one-fourth of the capital stock () Yes No is of record or voted by aliens or their representatives, or by a foreign government or representative thereof, or by any ration organized under the laws of a foreign country?
48b) I	f the answer to 47 or 48a is 'Y' select one of the choices below.
	The Applicant is exempt from the provisions of Section 310(b).
	It is not necessary to file a petition for declaratory ruling if the Applicant includes in the attachment required by Item 47 or Item 48a a showing that the requested license(s) is exempt from the provisions of Section 310(b).
	The Applicant has received a declaratory ruling(s) approving its foreign ownership, and the application involves only the acquisition of additional spectrum for the provision of a wireless service in a geographic coverage area for which the Applicant has been previously authorized.
	If checked, include in the attachment required by Item 47 or Item 48a the citation(s) of the applicable declaratory ruling(s) by DA/FCC number, the FCC Record citation, if available, release date, and a statement that there has been no change in the foreign ownership of the Applicant since the issuance of its ruling.
	The Applicant: (i) has received a declaratory ruling(s) approving its foreign ownership, but is not able to make the certification specified immediately above; or (ii) is an "affiliate" of a Licensee or Lessee/Sublessee that received a declaratory ruling(s) under 47 CFR § 1.5000(a) and is relying on the affiliate's ruling for purposes of filing this application as permitted under the affiliate's ruling and 47 CFR § 1.5004(b)
	If checked, and if the Applicant received its declaratory ruling(s) on or after August 9, 2013, include in the attachment required by Item 47 or Item 48a the citation(s) of the Applicant's declaratory ruling(s) by DA/FCC number, the FCC Record citation, if available, release date, and a statement that the Applicant is in compliance with the terms and conditions of its ruling and with the Commission's Rules.
	If checked, and if the Applicant received its declaratory ruling(s) prior to August 9, 2013, include in the attachment required by Item 48a a copy of a petition for declaratory ruling filed contemporaneously with the Commission to extend the Applicant's existing ruling(s) to cover the same radio service(s) and geographic coverage area(s) involved in the application. Alternatively, the Applicant may request a new declaratory ruling pursuant to Section 1.5000(a) of the Commission's Rules, 47 CFR § 1.5000 (a). Petitions for declaratory ruling may be filed electronically on the Internet through the International Bureau Filing System (IBFS) (with a copy attached hereto).
	If checked, and if the Applicant is relying on an affiliate's ruling for purposes of filing this application, include in the attachment required by Item 47 or Item 48a the citation(s) of the applicable declaratory ruling(s) by DA/FCC number, the FCC Record citation, if available, release date, and a statement that the Applicant is in compliance with the terms and conditions of the named affiliate's ruling and with the Commission's Rules. The Applicant must also include a certification of compliance signed by the named affiliate or other qualified entity as specified in 47 CFR § 1.5004(b). See Main Form Instructions for Items 47 or 48a, as applicable.
	The Applicant has not received a declaratory ruling approving its foreign ownership and is requesting a declaratory ruling under 47 CFR § 1.5004(b) in a petition filed contemporaneously with the Commission.
	If checked, include in the attachment required by Item 47 or 48a a copy of the petition for declaratory ruling filed contemporaneously with the Commission pursuant to 47 CFR § 1.5004(b). Petitions for declaratory ruling may be filed electronically on the Internet through the International Bureau Filing System (IBFS) (with a copy attached hereto).

Basic Qualification Questions			
49) Has the Applicant or any party to this application had any FCC station authorization, license or construction permit revoked or had any application for an initial, modification or renewal of FCC station authorization, license, or construction permit denied by the Commission?	on () <u>Y</u> es	<u>N</u> o
50) Has the Applicant or any party to this application, or any party directly or indirectly controlling the Applicant, ever been convicted of a felony by any state or federal court?	(<u>)Y</u> es	<u>N</u> o
51) Has any court finally adjudged the Applicant or any party directly or indirectly controlling the Applicant guilty of unlawfully monopolizing or attempting unlawfully to monopolize radio communication, directly or indirectly, through control of manufacture or sale of radio apparatus, exclusive traffic arrangement, or any other means or unfair methods of competition?	() <u>Y</u> es	<u>N</u> o
Note: If the answer to any of 49-51 is 'Y', attach an exhibit explaining the circumstances.			
Aeronautical Advisory Station (Unicom) Certification 52) () I certify that the station will be located on property of the airport to be served, and, in cases where the airport does not be tower, RCO, or FAA flight service station, that I have notified the owner of the airport and all aviation service organizations located within ten days prior to application.			
Broadband Radio Service and Educational Broadband Service Cable Cross-Ownership 53a) Will the requested facilities be used to provide multichannel video programming service?) Y es	No
	(7—	
53b) If the answer to question 53a is "Y", does the Applicant operate, control or have an attributable interest (as defined in 47 CFR § 27.1202) in a cable television system whose franchise area is located within the geographic service area of the requested facilities?	(<u>)Y</u> es	<u>N</u> O
Note: If the answer to question 53b is 'Y', attach an exhibit explaining how the Applicant complies with 47 CFR § 27.1202 or justifying a waiver of that rule. If a waiver of the Commission Rule(s) is being requested, Item 11a must be answered 'Y'.			
Broadband Radio Service and Educational Broadband Service (Part 27)			
54) (For EBS only) Does the Applicant comply with the programming requirements contained in 47 CFR § 27.1203?	() <u>Y</u> es	<u>N</u> o
Note: If the answer to item 54 is 'N', attach an exhibit explaining how the Applicant complies with 47 CFR § 27.1203 of the Commission's Rules or justifying a waiver of that rule. If a waiver of the Commission Rule(s) is being requested, Item 11a must answered 'Y'.	be		
55) (For BRS and EBS) Does the Applicant comply with 47 CFR §§ 27.50, 27.55, and 27.1221?	() <u>Y</u> es	<u>N</u> o
Note: If the answer to item 55 is 'N', attach an exhibit justifying a waiver of that rule(s). If a waiver of the Commission Rule(s) is being requested, Item 11a must be answered 'Y'.	>		
For Applicants Who Participated in an Auction			
56) Is the Applicant a qualifying rural wireless partnership or a member of a qualifying rural wireless partnership?	() <u>Y</u> es	<u>N</u> o
Note: If the answer to item 56 is 'Y', attach an exhibit listing all mombers of the qualifying rural wireless partnership, including the FRN numbers.	:heir		
For Renewal Applicants			
_57) Operation/Performance Requirement Certification			
[For a site-based license]: Applicant certifies that it is continuing to operate consistent with its most recently filed construction notification (or most recent authorization, if no construction notification was required).	()	<u>Y</u> es <u>N</u> o	
[For a geographic license, commercial service - licensee in its initial license term with an interim performance requirement]: Applicant certifies that it has met its interim performance requirement, that over the portion of the license term	()	<u>Y</u> es <u>N</u> o	
following the interim performance requirement, it continues to use its facilities to provide at least the level of service required by its interim performance requirement, it has met its final performance requirement, and it continues to use its facilities to provide at least the level of service required by its final performance requirement through the end of the license term.			
For a geographic license, commercial service - licensee in its initial license term with no interim performance requirement]: Applicant certifies that it has met its final performance requirement and it continues to use its facilities to provide at least the level of service required by its final performance requirement through the end of the license term. [Note: licensee must provide a showing demonstrating that the final performance requirement has been met, either separately in a timely application for notification of completion of construction, or as part of its renewal application, depending on the radio service.]	()	<u>Y</u> es <u>N</u> o	
[For a geographic license, commercial service - licensee in any subsequent term]: Applicant certifies that it continues to use its facilities to provide at least the level of service required by its final performance requirement through the end of any subsequent license terms.	()	Yes No	
[For a geographic license, private systems - licensee in its initial license term with an interim performance requirement]: Applicant certifies that it has met its interim performance requirement, that over the portion of the license term following the interim performance requirement, it continues to use its facilities to further its private business or public interest/public safety communications needs at or above the level required to meet its interim performance requirement, it has met its final performance requirement, and it continues to use its facilities to provide at least the level of operation required by its final performance requirement through the end of the license term.	()	<u>Y</u> es <u>N</u> o	
For a geographic license, private systems - licensee in its initial license term with no interim performance requirement]: Applicant certifies that it has met its final performance requirement, it continues to use its facilities to further its private business or public interest/public safefy communications needs, and it continues to use its facilities to provide at least the level of operation required by its final performance requirement through the end of the license term. [Note: licensee must provide a showing demonstrating that the final performance requirement has been met, either separately in a timely application for notification of completion of construction, or as part of its renewal application, depending on the radio service.]	()	<u>Y</u> es <u>N</u> o	

For a geographic license, private systems - licensee in any subsequent term]: Applicant certifies that it continues to use s facilities to further its private business or public interest/public safety communications needs at or above the level required to neet its final performance requirement through the end of any subsequent license terms.	() <u>Y</u> es <u>N</u> o
For a partitioned or disaggregated license without a performance requirement, for the first renewal application filed fter effective date of the rules]: Applicant certifies that the partitioned and/or disaggregated license that is the subject of this enewal application has no separate performance requirement and that this is the first renewal of this license filed subsequent to be effective date of the rules.	() <u>Y</u> es <u>N</u> o
For a partitioned or disaggregated license without a performance requirement, for any subsequent renewal filings]: pplicant certifies that it continues to use its facilities to provide service or to further the applicant's private business or public nterest/public safety needs.	() <u>Y</u> es <u>N</u> o
discontinuance of Service Certification	
58) Applicant certifies that no permanent discontinuance of service or operation, as applicable, occurred during its current license term.	() <u>Y</u> es <u>N</u> o
Note: If the response to either item 57 or item 58 is 'N', attach an exhibit that demonstrates that over the course of the license term, the Applicant provided and continues to provide service to the public, or operated and continues to operate the license to meet the Applicant's private business or public interest/public safety communications needs. This exhibit must include a detailed description of the Applicant's provision of service or, when allowed under the relevant service rules or pursuant to waiver, use of the spectrum for private business or public interest/public safety communications needs, during the entire license period and address, as applicable: 1) the level and quality of service provided by the applicant (e.g., the population served, the area served, the number of subscribers, the services offered); (2) the date service commenced, whether service was ever interrupted, and the duration of any interruption or outage; (3) the extent to which service is provided to rural areas; (4) the extent to which service is provided to qualifying tribal land as defined in 47 CFR § 1.2110(e)(3)(i); and (5) any other factors associated with the level of service to the public. The licensee may note in its exhibit: 1) any grant(s) of waiver or extension of a performance deadline or license renewal subject to meeting a performance requirement; or 2) if the final performance deadline and/or expiration date for the license accelerated because the licensee did not meet an interim performance requirement.	
egulatory Compliance Certification [same for all]	() <u>Y</u> es <u>N</u> o
tegulatory Compliance Certification [same for all] 59) Applicant certifies that it has substantially complied with all applicable FCC rules, policies, and the Communications Act of 1934, as amended.	

- 1) The Applicant waives any claim to the use of any particular frequency or of the electromagnetic spectrum as against the regulatory power of the United States because of the previous use of the same, whether by license or otherwise, and requests an authorization in accordance with this application.
- 2) The Applicant certifies that grant of this application would not cause the Applicant to be in violation of any pertinent cross-ownership or attribution rules.*

 *If the Applicant has sought a waiver of any such rule in connection with this application, it may make this certification subject to the outcome of the waiver request.
- 3) The Applicant certifies that all statements made in this application and in the exhibits, attachments, or documents incorporated by reference are material, are part of this application, and are true, complete, correct, and made in good faith.
- 4) The Applicant certifies that neither the Applicant nor any other party to the application is subject to a denial of Federal benefits pursuant to § 5301 of the Anti-Drug Abuse Act of 1988, 21 U.S.C. § 862, because of a conviction for possession or distribution of a controlled substance. This certification does not apply to applications filed in services exempted under § 1.2002(c) of the rules, 47 CFR § 1.2002(c). See 47 CFR § 1.2002(b) for the definition of "party to the application" as used in this certification.
- 5) The Applicant certifies that it either (1) has current required ownership data on file with the Commission, (2) is filing updated ownership data simultaneously with this application, or (3) is not required to file ownership data under the Commission's Rules.
- 6) The Applicant certifies that the facilities, operations, and transmitters for which this authorization is hereby requested are either: (1) categorically excluded from routine environmental evaluation for RF exposure as set forth in 47 CFR § 1.1307(b); or, (2) have been found not to cause human exposure to levels of radiofrequency radiation in excess of the limits specified in 47 CFR §§ 1.1310 and 2.1093; or, (3) are the subject of one or more Environmental Assessments filed with the Commission.
- 7) The Applicant certifies that it has reviewed the appropriate Commission Rules defining eligibility to hold the requested license(s) and is eligible to hold the requested license(s).
- 8) The Applicant certifies that it is not in default on any payment for Commission licenses and that it is not delinquent on any non-tax debt owed to any federal agency.
- The Applicant certifies that the Applicant and all of the related individuals and entities required to be disclosed on this application and FCC Form 602 (FCC Ownership Disclosure Information for the Wireless Telecommunications Services) are not person(s) who have been, for reasons of national security, barred by any agency of the Federal Government from bidding on a contract, participating in an auction, or receiving a grant. This certification applies only to applications for licenses for spectrum that is required by Sections 6103, 6401-6403 of the Middle Class Tax Relief and Job Creation Act of 2012, codified at 47 U.S.C. §§ 309, 1413, 1451-1452, to be assigned by a system of competitive bidding under 47 U.S.C. § 309(j).

Signature

60)Typed or Printed Name of Party Authorized to Sign First Name: MI: Last Name: Suffix: Cecil Mathew 61) Title: **Assistant Secretary - Compliance** Signature: 62) Date: Cecil 01/13/2023 Mathew FAILURE TO SIGN THIS APPLICATION MAY RESULT IN DISMISSAL OF THE APPLICATION AND FORFEITURE OF ANY FEES PAID. Upon grant of this license application, the Licensee may be subject to certain construction or coverage requirements. Failure to meet the construction or coverage requirements will result in termination of the license. Consult appropriate FCC regulations to determine the construction or coverage requirements that apply to the type of license requested in this application.

REFERENCE COPY

This is not an official FCC license. It is a record of public information contained in the FCC's licensing database on the date that this reference copy was generated. In cases where FCC rules require the presentation, posting, or display of an FCC license, this document may not be used in place of an official FCC license.



Federal Communications Commission Wireless Telecommunications Bureau

RADIO STATION AUTHORIZATION

LICENSEE: NEW CINGULAR WIRELESS PCS, LLC

ATTN: NATIONAL REGULATORY COMPLIANCE NEW CINGULAR WIRELESS PCS, LLC 208 S AKARD ST, 20F DALLAS, TX 75202

Call Sigu KNLF469	File Number
Radio	Service
CW - PCS	Broadband

FCC Registration Number (FRN): 0003291192

Grant Date 09-01-2016	Effective Date 01-24-2024	Expiration Date 09-17-2026	Priut Date
Market Number BTA314		nel Block C	Sub-Market Designator
		t Name lle, TN	
lst Build-out Date 09-17-2001	2nd Build-out Date	3rd Build-out Date	4th Build-out Dat

Waivers/Conditions:

This authorization is subject to the condition that, in the event that systems using the same frequencies as granted herein are authorized in an adjacent foreign territory (Canada/United States), future coordination of any base station transmitters within 72 km (45 miles) of the United States/Canada border shall be required to eliminate any harmful interference to operations in the adjacent foreign territory and to ensure continuance of equal access to the frequencies by both countries.

This authorization is conditioned upon the full and timely payment of all monies due pursuant to Sections 1.2110 and 24.711 of the Conumission's Rules and the terms of the Conumission's installment plan as set forth in the Note and Security Agreement executed by the licensee. Failure to comply with this condition will result in the automatic cancellation of this authorization.

Conditions:

Pursuant to §309(h) of the Communications Act of 1934, as amended, 47 U.S.C. §309(h), this license is subject to the following conditions: This license shall not vest in the licensee any right to operate the station nor any right in the use of the frequencies designated in the license beyond the term thereof nor in any other manner than authorized herein. Neither the license nor the right granted thereunder shall be assigned or otherwise transferred in violation of the Communications Act of 1934, as amended. See 47 U.S.C. § 310(d). This license is subject in terms to the right of use or control conferred by §706 of the Communications Act of 1934, as amended. See 47 U.S.C. §606.

This license may not authorize operation throughout the entire geographic area or spectrum identified on the hardcopy version. To view the specific geographic area and spectrum authorized by this license, refer to the Spectrum and Market Area information under the Market Tab of the license record in the Universal Licensing System (ULS). To view the license record, go to the ULS homepage at http://wireless.fcc.gov/uls/index.htm?job=home and select "License Search". Follow the instructions on how to search for license information.

Licensee Name: NEW CINGULAR WIRELESS PCS, LLC

Call Sign: KNLF469 File Number: Print Date:

700 MHz Relicensed Area Information:

Market Name Buildout Deadline Buildout Notification Status

Submitted: 01/13/2023 at 18:08:22

File Number: 0010372362

FCC 601 Main Form

FCC Application for Radio Service Authorization: Wireless Telecommunications Bureau Public Safety and Homeland Security Bureau

Approved by OMB

3060 - 0798

1)	Radio Service Code.	Ta) Existing Radio Service Code.		
	cw			
Gen	eral Information			
2)	(Select only one) (AU) NE - New RO - Renewal Only MD - Modification RM - Renewal/Modification AM - Amendment CA - Cancellation of Lice		Required Notificati Requests for Exte	
3a)		or a Special Temporary Authorization (STA), enter the structions. Otherwise enter 'N/A' (Not Applicable).	code and	(N) <u>M S N/A</u>
3b)	If this application is for Special Temporary Author Refer to Rule 1.915 for an explanation of situation	rity due to an emergency situation, enter 'Y'; otherwis ns considered to be an emergency.	e enter 'N'.	(<u>)Y</u> es <u>N</u> o
4)	If this application is for an Amendment or Withdr currently on file with the FCC.	awal, enter the file number of the pending application		File Number
5)	or Administrative Update, enter the call sign of the	Only, Renewal/Modification, Cancellation of License, , ne existing FCC license. enter the FCC call sign assignod to the geographic lice	ense.	Call Sign KNLF469
6a)	If this application is for a New, Amendment, Ren authorization expiration date (this item is optional	ewal Only, or Renewal/Modification, enter the request il).	ed	MM DD
6b)		wal/Modification and the license is a geographic area less (C), or is the license used for private business (intest/public safely communications needs (P)?		() <u>C P</u>
7) Is		e Commission's Rules when read in conjunction with the the Commission's Rules? (NOTE: This question onlitions for applicability and full text of § 1.929).		(<u>)Y</u> es <u>N</u> o
8)	re attachments (other than associated schedules	s) being filed with this application?		(<u>)Y</u> es <u>N</u> o
	, Waivers, and Exemptions			
9)	s the Applicant exempt from FCC application fees	?		(N <u>)Y</u> es <u>N</u> o
10)	Is the Applicant exempt from FCC regulatory feet	5?		(N <u>)Y</u> es <u>N</u> o
	Does this application include a request for a Wair Rule(s)? If 'Yes', attach an exhibit providing rule circumstances.	number(s) and explaining		(N) <u>Y</u> es <u>N</u> o
12)	Are the frequencies or parameters requested in t previously approved by waiver, or functionally in	his filing covered by grandfathered privileges, ntegrated with an existing station?		(<u>)Y</u> es <u>N</u> o

Applicant Information										
13) FCC Registration Number (FRN):										
0003291192										
14) Applicant/Licensee Legal Entity Type: (Select One) ()Individual ()Unincorporated Association		st ()Gov	emi	nent Entity	()Corpore	ation	(X)Limited	Liability	Company
()General Partnership ()Limited Partnersh	ip ()L	imited	Liability	у Ра	ırtnership	()Consort	ium			
				•	·	, ,				
() Other:					4 6				1 /	Waa Na
 If the Licensee name is being updated, is the updated party and for which proper Commission approva 	ate a resu al has no	ılt from t been	the sa receiv	le (d red	or transfer or proper	of control) of the notification not	e licens : provid	se(s) to ded?	(<u>)Y</u> es <u>N</u> o
16) First Name (if individual):	1	MI:	Last N	lam	e:				Suffix	:
17) Legal Entity Name (if other than individual):										
NEW CINGULAR WIRELESS PCS, LLC										
18) Attention To:										
FCC Group										
19) P.O. Box:	And/Or	20)	Street /	Add	ress:					
			208 S .	. Al	card St. 2	:0F				
21) City:						22) State:		23) Zip Coo	de:	
Dallas						TX		75202		
24) Telephone Number:				25	5) Fax:			<u> </u>		
(855)699-7073					(214)74	6-6410				
26) E-Mail Address:					• •					
FCCMW@att.com										
27) Demographics (Optional)										
Race:	Ethnic						Gen			
()American Indian or Alaska Native)Hispar	nic or L	.atin	0		()Male		
()Asian	())Not Hi	ispanic	огl	_atino		()Female		
()Black or African-American										
()Native Hawaiian or Other Pacific Islander										
()White										
eal Party in Interest										
28) Name of Real Party in Interest of Applicant (If differ Applicant):	rent from			29) FCC Reg	jistration Numb	er (FRN	l) of Real Par	rty in Int	erest:
ontact Information (If different from the Applicant)) Check here if same as Applicant.										
30) First Name:		MI:	La	st N	Name:					Suffix:
Cecil		J	N N	/lati	new					
31) Company Name: AT&T Services, Inc.										
32) Attention To:										
FCC Group										
33) P.O. Box:	And		Street A							
	/Or	2	บช S	AK	ard St. 20					
35) City: Dallas					36) State:				p Code: 202	
38) Telephone Number: (855)699-7073				39)	Fax: (214)740	6-6410				
40) E-Mail Address: FCCMW@att.com					-					

R	Regulatory Status										
Γ	41) This filing is for au	ithorization to provide	or use the follow	ving type(s) of ra	dio service	offering (enter al	l that apply):				
	() <u>C</u> ommon Carrier	r (<u>)N</u> on-Cornr	non Carrier () <u>P</u> rivate, inte	rnal comm	unications () <u>B</u> roadcast	Services	(Band M	anager
T	ype of Radio Service	•									
Γ	42) This filing is for au	uthorization to provide	e the following typ	oe(s) of radio ser	vice (choo:	se all that apply):					
	(<u>)F</u> ixed	(<u>)M</u> obile	(<u>)R</u>	adiolocation	() <u>S</u> atellite (sound) () <u>B</u> roadcas	st Servic	es	
Γ	43) Does the Applicar	nt propose to provide	service intercon	nected to the pub	lic telepho	ne network?			() <u>Y</u> es	<u>N</u> o
	lien Ownership Ques	, .	, .		explaining	g the circumstan	ces. In pre	paring the a	attachm	ent, refe	er to
Γ	44) Is the Applicant a	foreign government	or the representa	tive of any foreig	n governm	ent?			() <u>Y</u> es	<u>N</u> o
r	45) Is the Applicant ar	n alien or the represe	ntative of an alie	n?					() <u>Y</u> es	<u>N</u> o
ľ	46) Is the Applicant a	corporation organize	d under the laws	of any foreign go	overnment'	?			{) <u>Y</u> es	<u>N</u> o
l	47) Is the Applicant a their representatives, foreign country?	•					,		() <u>Y</u> es	<u>N</u> o

wned	s the Applicant directly or indirectly controlled by any other corporation of which more than one-fourth of the capital stock () Yes No is of record or voted by aliens or their representatives, or by a foreign government or representative thereof, or by any ration organized under the laws of a foreign country?
48b) I	f the answer to 47 or 48a is 'Y' select one of the choices below.
	The Applicant is exempt from the provisions of Section 310(b).
	It is not necessary to file a petition for declaratory ruling if the Applicant includes in the attachment required by Item 47 or Item 48a a showing that the requested license(s) is exempt from the provisions of Section 310(b).
	The Applicant has received a declaratory ruling(s) approving its foreign ownership, and the application involves only the acquisition of additional spectrum for the provision of a wireless service in a geographic coverage area for which the Applicant has been previously authorized.
	If checked, include in the attachment required by Item 47 or Item 48a the citation(s) of the applicable declaratory ruling(s) by DA/FCC number, the FCC Record citation, if available, release date, and a statement that there has been no change in the foreign ownership of the Applicant since the issuance of its ruling.
	The Applicant: (i) has received a declaratory ruling(s) approving its foreign ownership, but is not able to make the certification specified immediately above; or (ii) is an "affiliate" of a Licensee or Lessee/Sublessee that received a declaratory ruling(s) under 47 CFR § 1.5000(a) and is relying on the affiliate's ruling for purposes of filing this application as permitted under the affiliate's ruling and 47 CFR § 1.5004(b)
	If checked, and if the Applicant received its declaratory ruling(s) on or after August 9, 2013, include in the attachment required by Item 47 or Item 48a the citation(s) of the Applicant's declaratory ruling(s) by DA/FCC number, the FCC Record citation, if available, release date, and a statement that the Applicant is in compliance with the terms and conditions of its ruling and with the Commission's Rules.
	If checked, and if the Applicant received its declaratory ruling(s) prior to August 9, 2013, include in the attachment required by Item 48a a copy of a petition for declaratory ruling filed contemporaneously with the Commission to extend the Applicant's existing ruling(s) to cover the same radio service(s) and geographic coverage area(s) involved in the application. Alternatively, the Applicant may request a new declaratory ruling pursuant to Section 1.5000(a) of the Commission's Rules, 47 CFR § 1.5000 (a). Petitions for declaratory ruling may be filed electronically on the Internet through the International Bureau Filing System (IBFS) (with a copy attached hereto).
	If checked, and if the Applicant is relying on an affiliate's ruling for purposes of filing this application, include in the attachment required by Item 47 or Item 48a the citation(s) of the applicable declaratory ruling(s) by DA/FCC number, the FCC Record citation, if available, release date, and a statement that the Applicant is in compliance with the terms and conditions of the named affiliate's ruling and with the Commission's Rules. The Applicant must also include a certification of compliance signed by the named affiliate or other qualified entity as specified in 47 CFR § 1.5004(b). See Main Form Instructions for Items 47 or 48a, as applicable.
	The Applicant has not received a declaratory ruling approving its foreign ownership and is requesting a declaratory ruling under 47 CFR § 1.5004(b) in a petition filed contemporaneously with the Commission.
	If checked, include in the attachment required by Item 47 or 48a a copy of the petition for declaratory ruling filed contemporaneously with the Commission pursuant to 47 CFR § 1.5004(b). Petitions for declaratory ruling may be filed electronically on the Internet through the International Bureau Filing System (IBFS) (with a copy attached hereto).

Basic Qualification Questions				
49) Has the Applicant or any party to this application had any FCC station authorization, license or construction permit revoked or had any application for an initial, modification or renewal of FCC station authorization, license, or construct permit denied by the Commission?	ion (() <u>Y</u> es	<u>N</u> o
50) Has the Applicant or any party to this application, or any party directly or indirectly controlling the Applicant, ever been convicted of a felony by any state or federal court?		(<u>)Y</u> es	<u>N</u> o
51) Has any court finally adjudged the Applicant or any party directly or indirectly controlling the Applicant guilty of unlawfully monopolizing or attempting unlawfully to monopolize radio communication, directly or indirectly, through control of manufacture or sale of radio apparatus, exclusive traffic arrangement, or any other means or unfair methods of competition?		() <u>Y</u> es	<u>N</u> o
Note: If the answer to any of 49-51 is 'Y', attach an exhibit explaining the circumstances.				
Aeronautical Advisory Station (Unicom) Certification 52) () I certify that the station will be located on property of the airport to be served, and, in cases where the airport does not have, RCO, or FAA flight service station, that I have notified the owner of the airport and all aviation service organizations to within ten days prior to application.				:
Broadband Radio Service and Educational Broadband Service Cable Cross-Ownership			12.5	
53a) Will the requested facilities be used to provide multichannel video programming service?		(<u>)Y</u> es	
53b) If the answer to question 53a is 'Y', does the Applicant operate, control or have an attributable interest (as defined in 47 CFR § 27.1202) in a cable television system whose franchise area is located within the geographic service area of the requested facilities?		(<u>)Y</u> es	<u>N</u> o
Note: If the answer to question 53b is 'Y', attach an exhibit explaining how the Applicant complies with 47 CFR § 27.1202 or justifying a waiver of that rule. If a waiver of the Commission Rule(s) is being requested, Item 11a must be answered 'Y'.				
Broadband Radio Service and Educational Broadband Service (Part 27)				
54) (For EBS only) Does the Applicant comply with the programming requirements contained in 47 CFR § 27.1203?	((<u>)Y</u> es	<u>N</u> o
Note: If the answer to item 54 is 'N', attach an exhibit explaining how the Applicant complies with 47 CFR § 27.1203 of the Commission's Rules or justifying a waiver of that rule. If a waiver of the Commission Rule(s) is being requested, Item 11a must answered 'Y'.	t be			
55) (For BRS and EBS) Does the Applicant comply with 47 CFR §§ 27.50, 27.55, and 27.1221?	- (() <u>Y</u> es	<u>N</u> o
Note: If the answer to item 55 is 'N', attach an exhibit justifying a waiver of that rule(s). If a waiver of the Commission Rule(s) is being requested, Item 11a must be answered 'Y'.	S			
For Applicants Who Participated in an Auction				
56) Is the Applicant a qualifying rural wireless partnership or a member of a qualifying rural wireless partnership?		() <u>Y</u> es	<u>N</u> o
Note: If the answer to item 56 is 'Y' , attach an exhibit listing all mombers of the qualifying rural wireless partnership, including FRN numbers.	their			
For Renewal Applicants				
57) Operation/Performance Requirement Certification				
[For a site-based license]: Applicant certifies that it is continuing to operate consistent with its most recently filed construction notification (or most recent authorization, if no construction notification was required).	() <u>Y</u> e	s <u>N</u> o	
[For a geographic license, commercial service - licensee in its initial license term with an interim performance requirement]. Applicant certifies that it has met its interim performance requirement, that over the portion of the license term	() <u>Y</u> e	s <u>N</u> o	
following the interim performance requirement, it continues to use its facilities to provide at least the level of service required by its interim performance requirement, it has met its final performance requirement, and it continues to use its facilities to provide at least the level of service required by its final performance requirement through the end of the license term.				
For a geographic license, commercial service - licensee in its initial license term with no interim performance requirement]: Applicant certifies that it has met its final performance requirement and it continues to use its facilities to provide at least the level of service required by its final performance requirement through the end of the license term. [Note: licensee must provide a showing demonstrating that the final performance requirement has been met, either separately in a timely application for notification of completion of construction, or as part of its renewal application, depending on the radio service.]	() <u>Y</u> e	s <u>N</u> o	
For a geographic license, commercial service - licensee in any subsequent term]: Applicant certifies that it continues to use its facilities to provide at least the level of service required by its final performance requirement through the end of any subsequent license terms.	() <u>Y</u> e	s <u>N</u> o	
[For a geographic license, private systems - licensee in its initial license term with an interim performance requirement]: Applicant certifies that it has met its interim performance requirement, that over the portion of the license term following the interim performance requirement, it continues to use its facilities to further its private business or public interest/public safety communications needs at or above the level required to meet its interim performance requirement, it has met its final performance requirement, and it continues to use its facilities to provide at least the level of operation required by its final performance requirement through the end of the license term.	() <u>Y</u> e	s <u>N</u> o	
For a geographic license, private systems - licensee in its initial license term with no interim performance requirement]: Applicant certifies that it has met its final performance requirement, it continues to use its facilities to further its private business or public interest/public safefy communications needs, and it continues to use its facilities to provide at least the level of operation required by its final performance requirement through the end of the license term. [Note: licensee must provide a showing demonstrating that the final performance requirement has been met, either separately in a timely application for notification of completion of construction, or as part of its renewal application, depending on the radio service.]	() <u>Y</u> e	s <u>N</u> o	

For a geographic license, private systems - licensee in any subsequent term]: Applicant certifies that it continues to use s facilities to further its private business or public interest/public safety communications needs at or above the level required to neet its final performance requirement through the end of any subsequent license terms.	() <u>Y</u> es <u>N</u> o
For a partitioned or disaggregated license without a performance requirement, for the first renewal application filed fter effective date of the rules]: Applicant certifies that the partitioned and/or disaggregated license that is the subject of this enewal application has no separate performance requirement and that this is the first renewal of this license filed subsequent to be effective date of the rules.	() <u>Y</u> es <u>N</u> o
For a partitioned or disaggregated license without a performance requirement, for any subsequent renewal filings]: pplicant certifies that it continues to use its facilities to provide service or to further the applicant's private business or public nterest/public safety needs.	() <u>Y</u> es <u>N</u> o
discontinuance of Service Certification	
58) Applicant certifies that no permanent discontinuance of service or operation, as applicable, occurred during its current license term.	() <u>Y</u> es <u>N</u> o
Note: If the response to either item 57 or item 58 is 'N', attach an exhibit that demonstrates that over the course of the license term, the Applicant provided and continues to provide service to the public, or operated and continues to operate the license to meet the Applicant's private business or public interest/public safety communications needs. This exhibit must include a detailed description of the Applicant's provision of service or, when allowed under the relevant service rules or pursuant to waiver, use of the spectrum for private business or public interest/public safety communications needs, during the entire license period and address, as applicable: 1) the level and quality of service provided by the applicant (e.g., the population served, the area served, the number of subscribers, the services offered); (2) the date service commenced, whether service was ever interrupted, and the duration of any interruption or outage; (3) the extent to which service is provided to rural areas; (4) the extent to which service is provided to qualifying tribal land as defined in 47 CFR § 1.2110(e)(3)(i); and (5) any other factors associated with the level of service to the public. The licensee may note in its exhibit: 1) any grant(s) of waiver or extension of a performance deadline or license renewal subject to meeting a performance requirement; or 2) if the final performance deadline and/or expiration date for the license accelerated because the licensee did not meet an interim performance requirement.	
egulatory Compliance Certification [same for all]	() <u>Y</u> es <u>N</u> o
tegulatory Compliance Certification [same for all] 59) Applicant certifies that it has substantially complied with all applicable FCC rules, policies, and the Communications Act of 1934, as amended.	

- 1) The Applicant waives any claim to the use of any particular frequency or of the electromagnetic spectrum as against the regulatory power of the United States because of the previous use of the same, whether by license or otherwise, and requests an authorization in accordance with this application.
- 2) The Applicant certifies that grant of this application would not cause the Applicant to be in violation of any pertinent cross-ownership or attribution rules.*

 *If the Applicant has sought a waiver of any such rule in connection with this application, it may make this certification subject to the outcome of the waiver request.
- 3) The Applicant certifies that all statements made in this application and in the exhibits, attachments, or documents incorporated by reference are material, are part of this application, and are true, complete, correct, and made in good faith.
- 4) The Applicant certifies that neither the Applicant nor any other party to the application is subject to a denial of Federal benefits pursuant to § 5301 of the Anti-Drug Abuse Act of 1988, 21 U.S.C. § 862, because of a conviction for possession or distribution of a controlled substance. This certification does not apply to applications filed in services exempted under § 1.2002(c) of the rules, 47 CFR § 1.2002(c). See 47 CFR § 1.2002(b) for the definition of "party to the application" as used in this certification.
- 5) The Applicant certifies that it either (1) has current required ownership data on file with the Commission, (2) is filing updated ownership data simultaneously with this application, or (3) is not required to file ownership data under the Commission's Rules.
- 6) The Applicant certifies that the facilities, operations, and transmitters for which this authorization is hereby requested are either: (1) categorically excluded from routine environmental evaluation for RF exposure as set forth in 47 CFR § 1.1307(b); or, (2) have been found not to cause human exposure to levels of radiofrequency radiation in excess of the limits specified in 47 CFR §§ 1.1310 and 2.1093; or, (3) are the subject of one or more Environmental Assessments filed with the Commission.
- 7) The Applicant certifies that it has reviewed the appropriate Commission Rules defining eligibility to hold the requested license(s) and is eligible to hold the requested license(s).
- 8) The Applicant certifies that it is not in default on any payment for Commission licenses and that it is not delinquent on any non-tax debt owed to any federal agency.
- The Applicant certifies that the Applicant and all of the related individuals and entities required to be disclosed on this application and FCC Form 602 (FCC Ownership Disclosure Information for the Wireless Telecommunications Services) are not person(s) who have been, for reasons of national security, barred by any agency of the Federal Government from bidding on a contract, participating in an auction, or receiving a grant. This certification applies only to applications for licenses for spectrum that is required by Sections 6103, 6401-6403 of the Middle Class Tax Relief and Job Creation Act of 2012, codified at 47 U.S.C. §§ 309, 1413, 1451-1452, to be assigned by a system of competitive bidding under 47 U.S.C. § 309(j).

Signature

60)Typed or Printed Name of Party Authorized to Sign First Name: MI: Last Name: Suffix: Cecil Mathew 61) Title: **Assistant Secretary - Compliance** Signature: 62) Date: Cecil 01/13/2023 Mathew FAILURE TO SIGN THIS APPLICATION MAY RESULT IN DISMISSAL OF THE APPLICATION AND FORFEITURE OF ANY FEES PAID. Upon grant of this license application, the Licensee may be subject to certain construction or coverage requirements. Failure to meet the construction or coverage requirements will result in termination of the license. Consult appropriate FCC regulations to determine the construction or coverage requirements that apply to the type of license requested in this application.

Submitted: 01/23/2024 at 17:43:02

File Number: 0010873529

FCC 601 Main Form

FCC Application for Radio Service Authorization: Wireless Telecommunications Bureau Public Safety and Homeland Security Bureau

Approved by OMB

3060 - 0798

1)	Radio Service Code:	1a) Existing Radio Service Code:		
	cw			
	eral Information			
2)	(Select only one) (AU) NE - New RO - Renewal Only MD - Modification AM - Amendment RM - Renewal/Modification of Lie	AU - Administrative Update ation WD - Withdrawal of Application cense RL - Registered Location/Link	NT - Required Notific EX - Requests for Ex	
3a)	f this application is for a Demonstration License of atlach the required exhibit as described in the in			(N) <u>M S N/A</u>
3b)	If this application is for Special Temporary Author Refer to Rule 1.915 for an explanation of situation		otherwise enter 'N'.	(<u>)Y</u> es <u>N</u> o
4)	If this application is for an Amendment or Withdreurrently on file with the FCC.	rawal, enter the file number of the pending app	olication	File Number
5)	If this application is for a Modification, Renewal or Administrative Update, enter the call sign of the lifthis is a request for Registered Location/Link, to	he existing FCC license.		Call Sign KNLF469
6a)	If this application is for a New, Amendment, Ren authorization expiration date (this item is optional		requested	MM DD
6b)	If this application is for a Renewal Only or Rener is the license used to provide service to custome purposes or to meet the licensee's public interes	ers (C), or is the license used for private busin	nic area license, ess (internal)	(<u>)C P</u>
7) Is	this application "major" as defined in § 1.929 of the radio service rules found in Parts 22 and 90 of certain site-specific applications. See the instruc	f the Commission's Rules? (NOTE: This que:		(<u>)Y</u> es <u>N</u> o
8)	Are attachments (other than associated schedule	s) being filed with this application?		(<u>)Y</u> es <u>N</u> o
Fees	, Waivers, and Exemptions			
9)	s the Applicant exempt from FCC application fees	s?		(N <u>)Y</u> es <u>N</u> o
10)	Is the Applicant exempt from FCC regulatory fee	s?		(N <u>)Y</u> es <u>N</u> o
11)	Does this application include a request for a Wai Rule(s)? If 'Yes', attach an exhibit providing rule circumstances.			(N <u>)Y</u> es <u>N</u> o
12)	Are the frequencies or parameters requested in to previously approved by waiver, or functionally in			(<u>)Y</u> es <u>N</u> o

Applicant Information										
13) FCC Registration Number (FRN):										
0003291192										
14) Applicant/Licensee Legal Entity Type: (Select Ond ()Individual ()Unincorporated Association		st ()Gov	/emr	ment Entity	()Corpora	ation	(X)Limited	Liability	Company
()General Partnership ()Limited Partners	hip ()L	.imited	Liabilit	γ Ρε	artnership	()Consort	tium			
, ,	,			,		,,,,,,,,,,,,,,,,,,,,,,,,,,,,,,,,,,,,,,,				
() Other:									1 (W N-
15) If the Licensee name is being updated, is the updated and for which proper Commission approvements.	late a resu Mai has no	ılt from t been	the sa	ile (d ved	or transfer or proper	of control) of the notification not	e licens t provid	se(s) to ded?	() <u>Y</u> es <u>N</u> o
16) First Name (if individual):		MI:	Last N	Vam	e:				Suffix	·- ·-
17) Legal Entity Name (if other than individual):										
New Cingular Wireless PCS, LLC										
18) Attention To:										
National Regulatory Compliance										
19) P.O. Box:	And/Or	20)	Street	Add	ress:					
			208 S	Ak	ard St, 2	0F				
21) City:						22) State:		23) Zip Coo	de:	
Dallas						TX		75202		
24) Telephone Number:				25) Fax:					
(855)699-7073					(214)74	6-6410				
26) E-Mail Address:										
FCCMW@att.com										
27) Demographics (Optional)										
Race:	Ethnie						Gen			
()American Indian or Alaska Native)Hispar	nic or L	_atın	10		1)Male		
()Asian	())Not Hi	ispanic	: or L	_atino		()Female		
()Black or African-American										
()Native Hawaiian or Other Pacific Islander										
()White										
eal Party in Interest										
28) Name of Real Party in Interest of Applicant (If diff Applicant):	erent from			29) FCC Reg	gistration Numb	er (FRN	l) of Real Par	rty in Int	erest:
ontact Information (If different from the Applicant)) Check here if same as Applicant.										
30) First Name:		MI:	Lá	ast N	Name:					Suffix:
Jessica		J	0	Dun	k					
31) Company Name: AT&T Services, Inc.										
32) Attention To:										
33) P.O. Box:	And	34) S	Street A	Addr	ess:					
· · · · · · · · · · · · · · · · · · ·	/Or				rd S t, 20	F				
35) City:				\neg	36) State			37) Zij	p Code:	
Dallas					TX				202	
38) Telephone Number: (855)699-7073				39)	Fax: (214)740	6-6410				
40) E-Mail Address: FCCMW@att.com					· · · · · · · · · · · · · · · · · · ·					

R	Regulatory Status										
Γ	41) This filing is for au	ithorization to provide	or use the follow	ving type(s) of ra	dio service	offering (enter al	l that apply):				
	() <u>C</u> ommon Carrier	r (<u>)N</u> on-Cornr	non Carrier () <u>P</u> rivate, inte	rnal comm	unications () <u>B</u> roadcast	Services	(Band M	anager
T	ype of Radio Service	•									
Γ	42) This filing is for au	uthorization to provide	e the following typ	oe(s) of radio ser	vice (choo:	se all that apply):					
	(<u>)F</u> ixed	(<u>)M</u> obile	(<u>)R</u>	adiolocation	() <u>S</u> atellite (sound) () <u>B</u> roadcas	st Servic	es	
Γ	43) Does the Applicar	nt propose to provide	service intercon	nected to the pub	lic telepho	ne network?			() <u>Y</u> es	<u>N</u> o
	lien Ownership Ques	, .	, .		explaining	g the circumstan	ces. In pre	paring the a	attachm	ent, refe	er to
Γ	44) Is the Applicant a	foreign government	or the representa	tive of any foreig	n governm	ent?			() <u>Y</u> es	<u>N</u> o
r	45) Is the Applicant ar	n alien or the represe	ntative of an alie	n?					() <u>Y</u> es	<u>N</u> o
ľ	46) Is the Applicant a	corporation organize	d under the laws	of any foreign go	overnment'	?			{) <u>Y</u> es	<u>N</u> o
l	47) Is the Applicant a their representatives, foreign country?	•					,		() <u>Y</u> es	<u>N</u> o

wned	s the Applicant directly or indirectly controlled by any other corporation of which more than one-fourth of the capital stock () Yes No is of record or voted by aliens or their representatives, or by a foreign government or representative thereof, or by any ration organized under the laws of a foreign country?
48b) I	f the answer to 47 or 48a is 'Y' select one of the choices below.
	The Applicant is exempt from the provisions of Section 310(b).
	It is not necessary to file a petition for declaratory ruling if the Applicant includes in the attachment required by Item 47 or Item 48a a showing that the requested license(s) is exempt from the provisions of Section 310(b).
	The Applicant has received a declaratory ruling(s) approving its foreign ownership, and the application involves only the acquisition of additional spectrum for the provision of a wireless service in a geographic coverage area for which the Applicant has been previously authorized.
	If checked, include in the attachment required by Item 47 or Item 48a the citation(s) of the applicable declaratory ruling(s) by DA/FCC number, the FCC Record citation, if available, release date, and a statement that there has been no change in the foreign ownership of the Applicant since the issuance of its ruling.
	The Applicant: (i) has received a declaratory ruling(s) approving its foreign ownership, but is not able to make the certification specified immediately above; or (ii) is an "affiliate" of a Licensee or Lessee/Sublessee that received a declaratory ruling(s) under 47 CFR § 1.5000(a) and is relying on the affiliate's ruling for purposes of filing this application as permitted under the affiliate's ruling and 47 CFR § 1.5004(b)
	If checked, and if the Applicant received its declaratory ruling(s) on or after August 9, 2013, include in the attachment required by Item 47 or Item 48a the citation(s) of the Applicant's declaratory ruling(s) by DA/FCC number, the FCC Record citation, if available, release date, and a statement that the Applicant is in compliance with the terms and conditions of its ruling and with the Commission's Rules.
	If checked, and if the Applicant received its declaratory ruling(s) prior to August 9, 2013, include in the attachment required by Item 48a a copy of a petition for declaratory ruling filed contemporaneously with the Commission to extend the Applicant's existing ruling(s) to cover the same radio service(s) and geographic coverage area(s) involved in the application. Alternatively, the Applicant may request a new declaratory ruling pursuant to Section 1.5000(a) of the Commission's Rules, 47 CFR § 1.5000 (a). Petitions for declaratory ruling may be filed electronically on the Internet through the International Bureau Filing System (IBFS) (with a copy attached hereto).
	If checked, and if the Applicant is relying on an affiliate's ruling for purposes of filing this application, include in the attachment required by Item 47 or Item 48a the citation(s) of the applicable declaratory ruling(s) by DA/FCC number, the FCC Record citation, if available, release date, and a statement that the Applicant is in compliance with the terms and conditions of the named affiliate's ruling and with the Commission's Rules. The Applicant must also include a certification of compliance signed by the named affiliate or other qualified entity as specified in 47 CFR § 1.5004(b). See Main Form Instructions for Items 47 or 48a, as applicable.
	The Applicant has not received a declaratory ruling approving its foreign ownership and is requesting a declaratory ruling under 47 CFR § 1.5004(b) in a petition filed contemporaneously with the Commission.
	If checked, include in the attachment required by Item 47 or 48a a copy of the petition for declaratory ruling filed contemporaneously with the Commission pursuant to 47 CFR § 1.5004(b). Petitions for declaratory ruling may be filed electronically on the Internet through the International Bureau Filing System (IBFS) (with a copy attached hereto).

Basic Qualification Questions			
49) Has the Applicant or any party to this application had any FCC station authorization, license or construction permit revoked or had any application for an initial, modification or renewal of FCC station authorization, license, or construction permit denied by the Commission?	on () <u>Y</u> es	<u>N</u> o
50) Has the Applicant or any party to this application, or any party directly or indirectly controlling the Applicant, ever been convicted of a felony by any state or federal court?	(<u>)Y</u> es	<u>N</u> o
51) Has any court finally adjudged the Applicant or any party directly or indirectly controlling the Applicant guilty of unlawfully monopolizing or attempting unlawfully to monopolize radio communication, directly or indirectly, through control of manufacture or sale of radio apparatus, exclusive traffic arrangement, or any other means or unfair methods of competition?	() <u>Y</u> es	<u>N</u> o
Note: If the answer to any of 49-51 is 'Y', attach an exhibit explaining the circumstances.			
Aeronautical Advisory Station (Unicom) Certification 52) () I certify that the station will be located on property of the airport to be served, and, in cases where the airport does not be tower, RCO, or FAA flight service station, that I have notified the owner of the airport and all aviation service organizations located within ten days prior to application.			
Broadband Radio Service and Educational Broadband Service Cable Cross-Ownership 53a) Will the requested facilities be used to provide multichannel video programming service?) Y es	No
	(7—	
53b) If the answer to question 53a is "Y", does the Applicant operate, control or have an attributable interest (as defined in 47 CFR § 27.1202) in a cable television system whose franchise area is located within the geographic service area of the requested facilities?	(<u>)Y</u> es	<u>N</u> O
Note: If the answer to question 53b is 'Y', attach an exhibit explaining how the Applicant complies with 47 CFR § 27.1202 or justifying a waiver of that rule. If a waiver of the Commission Rule(s) is being requested, Item 11a must be answered 'Y'.			
Broadband Radio Service and Educational Broadband Service (Part 27)			
54) (For EBS only) Does the Applicant comply with the programming requirements contained in 47 CFR § 27.1203?	() <u>Y</u> es	<u>N</u> o
Note: If the answer to item 54 is 'N', attach an exhibit explaining how the Applicant complies with 47 CFR § 27.1203 of the Commission's Rules or justifying a waiver of that rule. If a waiver of the Commission Rule(s) is being requested, Item 11a must answered 'Y'.	be		
55) (For BRS and EBS) Does the Applicant comply with 47 CFR §§ 27.50, 27.55, and 27.1221?	() <u>Y</u> es	<u>N</u> o
Note: If the answer to item 55 is 'N', attach an exhibit justifying a waiver of that rule(s). If a waiver of the Commission Rule(s) is being requested, Item 11a must be answered 'Y'.	>		
For Applicants Who Participated in an Auction			
56) Is the Applicant a qualifying rural wireless partnership or a member of a qualifying rural wireless partnership?	() <u>Y</u> es	<u>N</u> o
Note: If the answer to item 56 is 'Y', attach an exhibit listing all mombers of the qualifying rural wireless partnership, including the FRN numbers.	:heir		
For Renewal Applicants			
_57) Operation/Performance Requirement Certification			
[For a site-based license]: Applicant certifies that it is continuing to operate consistent with its most recently filed construction notification (or most recent authorization, if no construction notification was required).	()	<u>Y</u> es <u>N</u> o	
[For a geographic license, commercial service - licensee in its initial license term with an interim performance requirement]: Applicant certifies that it has met its interim performance requirement, that over the portion of the license term	()	<u>Y</u> es <u>N</u> o	
following the interim performance requirement, it continues to use its facilities to provide at least the level of service required by its interim performance requirement, it has met its final performance requirement, and it continues to use its facilities to provide at least the level of service required by its final performance requirement through the end of the license term.			
For a geographic license, commercial service - licensee in its initial license term with no interim performance requirement]: Applicant certifies that it has met its final performance requirement and it continues to use its facilities to provide at least the level of service required by its final performance requirement through the end of the license term. [Note: licensee must provide a showing demonstrating that the final performance requirement has been met, either separately in a timely application for notification of completion of construction, or as part of its renewal application, depending on the radio service.]	()	<u>Y</u> es <u>N</u> o	
[For a geographic license, commercial service - licensee in any subsequent term]: Applicant certifies that it continues to use its facilities to provide at least the level of service required by its final performance requirement through the end of any subsequent license terms.	()	Yes No	
[For a geographic license, private systems - licensee in its initial license term with an interim performance requirement]: Applicant certifies that it has met its interim performance requirement, that over the portion of the license term following the interim performance requirement, it continues to use its facilities to further its private business or public interest/public safety communications needs at or above the level required to meet its interim performance requirement, it has met its final performance requirement, and it continues to use its facilities to provide at least the level of operation required by its final performance requirement through the end of the license term.	()	<u>Y</u> es <u>N</u> o	
For a geographic license, private systems - licensee in its initial license term with no interim performance requirement]: Applicant certifies that it has met its final performance requirement, it continues to use its facilities to further its private business or public interest/public safefy communications needs, and it continues to use its facilities to provide at least the level of operation required by its final performance requirement through the end of the license term. [Note: licensee must provide a showing demonstrating that the final performance requirement has been met, either separately in a timely application for notification of completion of construction, or as part of its renewal application, depending on the radio service.]	()	<u>Y</u> es <u>N</u> o	

For a geographic license, private systems - licensee in any subsequent term]: Applicant certifies that it continues to use s facilities to further its private business or public interest/public safety communications needs at or above the level required to neet its final performance requirement through the end of any subsequent license terms.	() <u>Y</u> es <u>N</u> o
For a partitioned or disaggregated license without a performance requirement, for the first renewal application filed fter effective date of the rules]: Applicant certifies that the partitioned and/or disaggregated license that is the subject of this enewal application has no separate performance requirement and that this is the first renewal of this license filed subsequent to be effective date of the rules.	() <u>Y</u> es <u>N</u> o
For a partitioned or disaggregated license without a performance requirement, for any subsequent renewal filings]: pplicant certifies that it continues to use its facilities to provide service or to further the applicant's private business or public nterest/public safety needs.	() <u>Y</u> es <u>N</u> o
discontinuance of Service Certification	
58) Applicant certifies that no permanent discontinuance of service or operation, as applicable, occurred during its current license term.	() <u>Y</u> es <u>N</u> o
Note: If the response to either item 57 or item 58 is 'N', attach an exhibit that demonstrates that over the course of the license term, the Applicant provided and continues to provide service to the public, or operated and continues to operate the license to meet the Applicant's private business or public interest/public safety communications needs. This exhibit must include a detailed description of the Applicant's provision of service or, when allowed under the relevant service rules or pursuant to waiver, use of the spectrum for private business or public interest/public safety communications needs, during the entire license period and address, as applicable: 1) the level and quality of service provided by the applicant (e.g., the population served, the area served, the number of subscribers, the services offered); (2) the date service commenced, whether service was ever interrupted, and the duration of any interruption or outage; (3) the extent to which service is provided to rural areas; (4) the extent to which service is provided to qualifying tribal land as defined in 47 CFR § 1.2110(e)(3)(i); and (5) any other factors associated with the level of service to the public. The licensee may note in its exhibit: 1) any grant(s) of waiver or extension of a performance deadline or license renewal subject to meeting a performance requirement; or 2) if the final performance deadline and/or expiration date for the license accelerated because the licensee did not meet an interim performance requirement.	
egulatory Compliance Certification [same for all]	() <u>Y</u> es <u>N</u> o
tegulatory Compliance Certification [same for all] 59) Applicant certifies that it has substantially complied with all applicable FCC rules, policies, and the Communications Act of 1934, as amended.	

- 1) The Applicant waives any claim to the use of any particular frequency or of the electromagnetic spectrum as against the regulatory power of the United States because of the previous use of the same, whether by license or otherwise, and requests an authorization in accordance with this application.
- 2) The Applicant certifies that grant of this application would not cause the Applicant to be in violation of any pertinent cross-ownership or attribution rules.*

 *If the Applicant has sought a waiver of any such rule in connection with this application, it may make this certification subject to the outcome of the waiver request.
- 3) The Applicant certifies that all statements made in this application and in the exhibits, attachments, or documents incorporated by reference are material, are part of this application, and are true, complete, correct, and made in good faith.
- 4) The Applicant certifies that neither the Applicant nor any other party to the application is subject to a denial of Federal benefits pursuant to § 5301 of the Anti-Drug Abuse Act of 1988, 21 U.S.C. § 862, because of a conviction for possession or distribution of a controlled substance. This certification does not apply to applications filed in services exempted under § 1.2002(c) of the rules, 47 CFR § 1.2002(c). See 47 CFR § 1.2002(b) for the definition of "party to the application" as used in this certification.
- 5) The Applicant certifies that it either (1) has current required ownership data on file with the Commission, (2) is filing updated ownership data simultaneously with this application, or (3) is not required to file ownership data under the Commission's Rules.
- 6) The Applicant certifies that the facilities, operations, and transmitters for which this authorization is hereby requested are either: (1) categorically excluded from routine environmental evaluation for RF exposure as set forth in 47 CFR § 1.1307(b); or, (2) have been found not to cause human exposure to levels of radiofrequency radiation in excess of the limits specified in 47 CFR §§ 1.1310 and 2.1093; or, (3) are the subject of one or more Environmental Assessments filed with the Commission.
- 7) The Applicant certifies that it has reviewed the appropriate Commission Rules defining eligibility to hold the requested license(s) and is eligible to hold the requested license(s).
- 8) The Applicant certifies that it is not in default on any payment for Commission licenses and that it is not delinquent on any non-tax debt owed to any federal agency.
- The Applicant certifies that the Applicant and all of the related individuals and entities required to be disclosed on this application and FCC Form 602 (FCC Ownership Disclosure Information for the Wireless Telecommunications Services) are not person(s) who have been, for reasons of national security, barred by any agency of the Federal Government from bidding on a contract, participating in an auction, or receiving a grant. This certification applies only to applications for licenses for spectrum that is required by Sections 6103, 6401-6403 of the Middle Class Tax Relief and Job Creation Act of 2012, codified at 47 U.S.C. §§ 309, 1413, 1451-1452, to be assigned by a system of competitive bidding under 47 U.S.C. § 309(j).

Signature 60)Typed or Printed Name of Party Authorized to Sign First Name: MI: Last Name:

First Name:	MI:	Last Name:	Suffix:
Jessica		Dunk	
61) Title: Assistant Secretary - Compliance			
Signature:			62) Date:
Jessica Dunk			01/23/2024
FAILURE TO SIGN THIS APPLICATION MAY RESULT IN DISMISSAL OF THE APPLICATION AND FORFEITURE OF ANY FEES PAID.			

Upon grant of this license application, the Licensee may be subject to certain construction or coverage requirements. Failure to meet the construction or coverage requirements will result in termination of the license. Consult appropriate FCC regulations to determine the construction or coverage requirements that apply to the type of license requested in this application.

REFERENCE COPY

This is not an official FCC license. It is a record of public information contained in the FCC's licensing database on the date that this reference copy was generated. In cases where FCC rules require the presentation, posting, or display of an FCC license, this document may not be used in place of an official FCC license.



Federal Communications Commission Wireless Telecommunications Bureau

RADIO STATION AUTHORIZATION

LICENSEE: NEW CINGULAR WIRELESS PCS, LLC

ATTN: NATIONAL REGULATORY COMPLIANCE NEW CINGULAR WIRELESS PCS, LLC 208 S AKARD ST, 20F DALLAS, TX 75202

Call Sigu KNLG615	File Number
Radio	Service
CW - PCS	Broadband

FCC Registration Number (FRN): 0003291192

Grant Date 04-13-2017	Effective Date 01-24-2024	Expiration Date 04-28-2027	Priut Date
Market Number BTA120		nel Block E	Sub-Market Designator
		t Name nion City, TN	
st Build-out Date 04-28-2002	2nd Build-out Date	3rd Build-out Date	4th Build-out Date

Waivers/Conditions:

This authorization is subject to the condition that, in the event that systems using the same frequencies as granted herein are authorized in an adjacent foreign territory (Canada/United States), future coordination of any base station transmitters within 72 km (45 miles) of the United States/Canada border shall be required to eliminate any harmful interference to operations in the adjacent foreign territory and to ensure continuance of equal access to the frequencies by both countries.

This authorization is subject to the condition that the remaining balance of the winning bid amount will be paid in accordance with Part 1 of the Commission's rules, 47 C.F.R. Part 1.

Conditions:

Pursuant to §309(h) of the Communications Act of 1934, as amended, 47 U.S.C. §309(h), this license is subject to the following conditions: This license shall not vest in the licensee any right to operate the station nor any right in the use of the frequencies designated in the license beyond the term thereof nor in any other manner than authorized herein. Neither the license nor the right granted thereunder shall be assigned or otherwise transferred in violation of the Communications Act of 1934, as amended. See 47 U.S.C. § 310(d). This license is subject in terms to the right of use or control conferred by §706 of the Communications Act of 1934, as amended. See 47 U.S.C. §606.

This license may not authorize operation throughout the entire geographic area or spectrum identified on the hardcopy version. To view the specific geographic area and spectrum authorized by this license, refer to the Spectrum and Market Area information under the Market Tab of the license record in the Universal Licensing System (ULS). To view the license record, go to the ULS homepage at http://wireless.fcc.gov/uls/index.htm?job=home and select "License Search". Follow the instructions on how to search for license information.

Call Sign: KNLG615 File Number: Print Date:

Commission approval of this application and the licenses contained therein are subject to the conditions set forth in the Memorandum Opinion and Order, adopted on December 29, 2006 and released on March 26, 2007, and revised in the Order on Reconsideration, adopted and released on March 26, 2007. See AT&T Inc. and BellSouth Corporation Application for Transfer of Control, WC Docket No. 06-74, Memorandum Opinion and Order, FCC 06-189 (rel. Mar. 26, 2007); AT&T Inc. and BellSouth Corporation, WC Docket No. 06-74, Order on Reconsideration, FCC 07-44 (rel. Mar. 26, 2007).

Call Sign: KNLG615 File Number: Print Date:

700 MHz Relicensed Area Information:

Market Name Buildout Deadline Buildout Notification Status

Submitted: 01/13/2023 at 18:08:22

File Number: 0010374940

FCC 601 Main Form

FCC Application for Radio Service Authorization: Wireless Telecommunications Bureau Public Safety and Homeland Security Bureau

Approved by OMB

3060 - 0798

See instructions for public burden estimate

1) R	adio Service Code:	1a) Existing Radio S	Service Code:		
	cw				
Genei	ral Information				
			wal of Application	NT - Required Notifica EX - Requests for Ext	ations ension of Time
	this application is for a Demonstrational that the required exhibit as described exhibit as d				(N) <u>M S N/A</u>
	f this application is for Special Temp Refer to Rule 1.915 for an explanatio			herwise enter 'N'.	(<u>)Y</u> es <u>N</u> o
	f this application is for an Amendme currently on file with the FCC.	nt or Withdrawal, enter the file nu	ımber of the pending appli	cation	File Number
' (f this application is for a Modification or Administrative Update, enter the of f this is a request for Registered Loc	all sign of the existing FCC licens	se.		Call Sign KNLG615
	f this application is for a New, Amen authorization expiration date (this ite		al/Modification, enter the re	equested	MM DD
'i	f this application is for a Renewal Or s the license used to provide service ourposes or to meet the licensee's p	e to customers (C), or is the licens	se used for private busines	area license, ss (internal)	() <u>C P</u>
1	his application "major" as defined in § radio service rules found in Parts 2 certain site-specific applications. Sec	2 and 90 of the Commission's R	tules? (NOTE: This questi	with the applicable on only applies to	(<u>)Y</u> es <u>N</u> o
8) Ai	re attachments (other than associate	d schedules) being filed with this	application?		(<u>)Y</u> es <u>N</u> o
Fees,	Waivers, and Exemptions				
9) Is	the Applicant exempt from FCC app	lication fees?			(N) <u>Y</u> es <u>N</u> o
10) Is	s the Applicant exempt from FCC re	julatory fees?			(N <u>)Y</u> es <u>N</u> o
	Does this application include a reque Rule(s)? If 'Yes', attach an exhibit p circumstances.	roviding rule number(s) and expla	aining		(N <u>)Y</u> es <u>N</u> o
	tre the frequencies or parameters re previously approved by waiver, or fu				(<u>)Y</u> es <u>N</u> o

Applicant Information											
13) FCC Registration Number (FRN):											
0003291192											
14) Applicant/Licensee Legal Entity Type: (Select One) ()Individual ()Unincorporated Association		st ()Gov	emi	nent Entity	()Corpore	ation	(X)Limited	Liability	Company	
()General Partnership ()Limited Partnersh	ip ()L	imited	Liability	у Ра	ırtnership	()Consort	ium				
				•	·	, ,					
() Other:					4 6				1 /	Waa Na	
 If the Licensee name is being updated, is the updated party and for which proper Commission approva 	ate a resu al has no	ılt from t been	the sa receiv	le (d red	or transfer or proper	of control) of the notification not	e licens : provid	se(s) to ded?	(<u>)Y</u> es <u>N</u> o	
16) First Name (if individual):	1	MI:	Last N	lam	e:				Suffix	:	
17) Legal Entity Name (if other than individual):											
NEW CINGULAR WIRELESS PCS, LLC											
18) Attention To:											
FCC Group											
19) P.O. Box:	And/Or	20)	Street /	Add	ress:						
			208 S .	. Al	card St. 2	:0F					
21) City:						22) State:		23) Zip Coo	de:		
Dallas						TX		75202			
24) Telephone Number:				25	5) Fax:			<u> </u>			
(855)699-7073					(214)74	6-6410					
26) E-Mail Address:					• •						
FCCMW@att.com											
27) Demographics (Optional)											
Race:	Ethnic						Gen				
()American Indian or Alaska Native)Hispar	nic or L	.atin	0		()Male			
()Asian	())Not Hi	ispanic	panic or Latino ()Female							
()Black or African-American											
()Native Hawaiian or Other Pacific Islander											
()White											
eal Party in Interest											
28) Name of Real Party in Interest of Applicant (If differ Applicant):	rent from			29) FCC Reg	jistration Numb	er (FRN	l) of Real Par	rty in Int	erest:	
ontact Information (If different from the Applicant)) Check here if same as Applicant.											
30) First Name:		MI:	La	st N	Name:					Suffix:	
Cecil		J	N N	/lati	new						
31) Company Name: AT&T Services, Inc.											
32) Attention To:											
FCC Group											
33) P.O. Box:	And		Street A								
	/Or	2	บช S	AK	ard St. 20						
35) City: Dallas				36) State: 37) Zip Code: 75202							
38) Telephone Number: (855)699-7073				39) Fax: (214)746-6410							
40) E-Mail Address: FCCMW@att.com					-						

Re	gulatory Statu	S																
4	1) This filing is f	for authori	ization	to provide or	use the f	ollowi	ng type(s) o	f radio sei	vice	offering (e	nter al	I that a	apply):					
(<u>)C</u> ommon C	arrier	<u>()!</u>	Non-Commor	n Carrier	() <u>P</u> rivate, i	nternal co	mm	unications	() <u>B</u> roa	adcast	Services	()[Band <u>M</u>	anager
Туј	pe of Radio Se	ervice																
42	2) This filing is t	for author	ization	to provide th	e followin	g type	(s) of radio	service (c	hoos	se all that a	apply):							
() <u>F</u> ixed	((<u>)</u> N	<u>l</u> obile	() <u>R</u> ac	diolocation		() <u>S</u> atellite	(sound)	()Broade	ast Se	rvice	es	
43	3) Does the Ap	plicant pro	opose	to provide se	rvice inter	conne	ected to the	public tele	pho	ne network	?					{) <u>Y</u> es	<u>N</u> o
	en Ownership Main Form In		•	-				ent explai	ning	j the circu	mstan	ces.	In prej	paring th	e attac	hme	ent, ref	er to
44	4) Is the Applica	ant a forei	ign gov	emment or the	he repres	entativ	ve of any for	eign gove	mm	ent?						() <u>Y</u> es	<u>N</u> o
43	5) Is the Applica	ant an alie	en or th	ne representa	tive of an	alien'	?									() <u>Y</u> es	<u>N</u> o
46	6) Is the Applica	ant a corp	oratior	n organized u	nder the l	aws o	f any foreigr	n governn	ent?	?						{) <u>Y</u> es	<u>N</u> o
th	7) Is the Application in the Application of the App												-		а	() <u>Y</u> es	<u>N</u> o

wned	s the Applicant directly or indirectly controlled by any other corporation of which more than one-fourth of the capital stock () Yes No is of record or voted by aliens or their representatives, or by a foreign government or representative thereof, or by any ration organized under the laws of a foreign country?
48b) I	f the answer to 47 or 48a is 'Y' select one of the choices below.
	The Applicant is exempt from the provisions of Section 310(b).
	It is not necessary to file a petition for declaratory ruling if the Applicant includes in the attachment required by Item 47 or Item 48a a showing that the requested license(s) is exempt from the provisions of Section 310(b).
	The Applicant has received a declaratory ruling(s) approving its foreign ownership, and the application involves only the acquisition of additional spectrum for the provision of a wireless service in a geographic coverage area for which the Applicant has been previously authorized.
	If checked, include in the attachment required by Item 47 or Item 48a the citation(s) of the applicable declaratory ruling(s) by DA/FCC number, the FCC Record citation, if available, release date, and a statement that there has been no change in the foreign ownership of the Applicant since the issuance of its ruling.
	The Applicant: (i) has received a declaratory ruling(s) approving its foreign ownership, but is not able to make the certification specified immediately above; or (ii) is an "affiliate" of a Licensee or Lessee/Sublessee that received a declaratory ruling(s) under 47 CFR § 1.5000(a) and is relying on the affiliate's ruling for purposes of filing this application as permitted under the affiliate's ruling and 47 CFR § 1.5004(b)
	If checked, and if the Applicant received its declaratory ruling(s) on or after August 9, 2013, include in the attachment required by Item 47 or Item 48a the citation(s) of the Applicant's declaratory ruling(s) by DA/FCC number, the FCC Record citation, if available, release date, and a statement that the Applicant is in compliance with the terms and conditions of its ruling and with the Commission's Rules.
	If checked, and if the Applicant received its declaratory ruling(s) prior to August 9, 2013, include in the attachment required by Item 48a a copy of a petition for declaratory ruling filed contemporaneously with the Commission to extend the Applicant's existing ruling(s) to cover the same radio service(s) and geographic coverage area(s) involved in the application. Alternatively, the Applicant may request a new declaratory ruling pursuant to Section 1.5000(a) of the Commission's Rules, 47 CFR § 1.5000 (a). Petitions for declaratory ruling may be filed electronically on the Internet through the International Bureau Filing System (IBFS) (with a copy attached hereto).
	If checked, and if the Applicant is relying on an affiliate's ruling for purposes of filing this application, include in the attachment required by Item 47 or Item 48a the citation(s) of the applicable declaratory ruling(s) by DA/FCC number, the FCC Record citation, if available, release date, and a statement that the Applicant is in compliance with the terms and conditions of the named affiliate's ruling and with the Commission's Rules. The Applicant must also include a certification of compliance signed by the named affiliate or other qualified entity as specified in 47 CFR § 1.5004(b). See Main Form Instructions for Items 47 or 48a, as applicable.
	The Applicant has not received a declaratory ruling approving its foreign ownership and is requesting a declaratory ruling under 47 CFR § 1.5004(b) in a petition filed contemporaneously with the Commission.
	If checked, include in the attachment required by Item 47 or 48a a copy of the petition for declaratory ruling filed contemporaneously with the Commission pursuant to 47 CFR § 1.5004(b). Petitions for declaratory ruling may be filed electronically on the Internet through the International Bureau Filing System (IBFS) (with a copy attached hereto).

Basic Qualification Questions				
49) Has the Applicant or any party to this application had any FCC station authorization, license or construction permit revoked or had any application for an initial, modification or renewal of FCC station authorization, license, or construct permit denied by the Commission?	ion (() <u>Y</u> es	<u>N</u> o
50) Has the Applicant or any party to this application, or any party directly or indirectly controlling the Applicant, ever been convicted of a felony by any state or federal court?		(<u>)Y</u> es	<u>N</u> o
51) Has any court finally adjudged the Applicant or any party directly or indirectly controlling the Applicant guilty of unlawfully monopolizing or attempting unlawfully to monopolize radio communication, directly or indirectly, through control of manufacture or sale of radio apparatus, exclusive traffic arrangement, or any other means or unfair methods of competition?		() <u>Y</u> es	<u>N</u> o
Note: If the answer to any of 49-51 is 'Y', attach an exhibit explaining the circumstances.				
Aeronautical Advisory Station (Unicom) Certification 52) () I certify that the station will be located on property of the airport to be served, and, in cases where the airport does not have, RCO, or FAA flight service station, that I have notified the owner of the airport and all aviation service organizations to within ten days prior to application.				:
Broadband Radio Service and Educational Broadband Service Cable Cross-Ownership			12.5	
53a) Will the requested facilities be used to provide multichannel video programming service?		(<u>)Y</u> es	
53b) If the answer to question 53a is 'Y', does the Applicant operate, control or have an attributable interest (as defined in 47 CFR § 27.1202) in a cable television system whose franchise area is located within the geographic service area of the requested facilities?		(<u>)Y</u> es	<u>N</u> o
Note: If the answer to question 53b is 'Y', attach an exhibit explaining how the Applicant complies with 47 CFR § 27.1202 or justifying a waiver of that rule. If a waiver of the Commission Rule(s) is being requested, Item 11a must be answered 'Y'.				
Broadband Radio Service and Educational Broadband Service (Part 27)				
54) (For EBS only) Does the Applicant comply with the programming requirements contained in 47 CFR § 27.1203?	((<u>)Y</u> es	<u>N</u> o
Note: If the answer to item 54 is 'N', attach an exhibit explaining how the Applicant complies with 47 CFR § 27.1203 of the Commission's Rules or justifying a waiver of that rule. If a waiver of the Commission Rule(s) is being requested, Item 11a must answered 'Y'.	t be			
55) (For BRS and EBS) Does the Applicant comply with 47 CFR §§ 27.50, 27.55, and 27.1221?	- (() <u>Y</u> es	<u>N</u> o
Note: If the answer to item 55 is 'N', attach an exhibit justifying a waiver of that rule(s). If a waiver of the Commission Rule(s) is being requested, Item 11a must be answered 'Y'.	S			
For Applicants Who Participated in an Auction				
56) Is the Applicant a qualifying rural wireless partnership or a member of a qualifying rural wireless partnership?		() <u>Y</u> es	<u>N</u> o
Note: If the answer to item 56 is 'Y' , attach an exhibit listing all mombers of the qualifying rural wireless partnership, including FRN numbers.	their			
For Renewal Applicants				
57) Operation/Performance Requirement Certification				
[For a site-based license]: Applicant certifies that it is continuing to operate consistent with its most recently filed construction notification (or most recent authorization, if no construction notification was required).	() <u>Y</u> e	s <u>N</u> o	
[For a geographic license, commercial service - licensee in its initial license term with an interim performance requirement]. Applicant certifies that it has met its interim performance requirement, that over the portion of the license term	() <u>Y</u> e	s <u>N</u> o	
following the interim performance requirement, it continues to use its facilities to provide at least the level of service required by its interim performance requirement, it has met its final performance requirement, and it continues to use its facilities to provide at least the level of service required by its final performance requirement through the end of the license term.				
For a geographic license, commercial service - licensee in its initial license term with no interim performance requirement]: Applicant certifies that it has met its final performance requirement and it continues to use its facilities to provide at least the level of service required by its final performance requirement through the end of the license term. [Note: licensee must provide a showing demonstrating that the final performance requirement has been met, either separately in a timely application for notification of completion of construction, or as part of its renewal application, depending on the radio service.]	() <u>Y</u> e	s <u>N</u> o	
[For a geographic license, commercial service - licensee in any subsequent term]: Applicant certifies that it continues to use its facilities to provide at least the level of service required by its final performance requirement through the end of any subsequent license terms.	() <u>Y</u> e	s <u>N</u> o	
[For a geographic license, private systems - licensee in its initial license term with an interim performance requirement]: Applicant certifies that it has met its interim performance requirement, that over the portion of the license term following the interim performance requirement, it continues to use its facilities to further its private business or public interest/public safety communications needs at or above the level required to meet its interim performance requirement, it has met its final performance requirement, and it continues to use its facilities to provide at least the level of operation required by its final performance requirement through the end of the license term.	() <u>Y</u> e	s <u>N</u> o	
For a geographic license, private systems - licensee in its initial license term with no interim performance requirement]: Applicant certifies that it has met its final performance requirement, it continues to use its facilities to further its private business or public interest/public safefy communications needs, and it continues to use its facilities to provide at least the level of operation required by its final performance requirement through the end of the license term. [Note: licensee must provide a showing demonstrating that the final performance requirement has been met, either separately in a timely application for notification of completion of construction, or as part of its renewal application, depending on the radio service.]	() <u>Y</u> e	s <u>N</u> o	

For a geographic license, private systems - licensee in any subsequent term]: Applicant certifies that it continues to use s facilities to further its private business or public interest/public safety communications needs at or above the level required to neet its final performance requirement through the end of any subsequent license terms.	() <u>Y</u> es <u>N</u> o
For a partitioned or disaggregated license without a performance requirement, for the first renewal application filed fter effective date of the rules]: Applicant certifies that the partitioned and/or disaggregated license that is the subject of this enewal application has no separate performance requirement and that this is the first renewal of this license filed subsequent to be effective date of the rules.	() <u>Y</u> es <u>N</u> o
For a partitioned or disaggregated license without a performance requirement, for any subsequent renewal filings]: pplicant certifies that it continues to use its facilities to provide service or to further the applicant's private business or public nterest/public safety needs.	() <u>Y</u> es <u>N</u> o
discontinuance of Service Certification	
58) Applicant certifies that no permanent discontinuance of service or operation, as applicable, occurred during its current license term.	() <u>Y</u> es <u>N</u> o
Note: If the response to either item 57 or item 58 is 'N', attach an exhibit that demonstrates that over the course of the license term, the Applicant provided and continues to provide service to the public, or operated and continues to operate the license to meet the Applicant's private business or public interest/public safety communications needs. This exhibit must include a detailed description of the Applicant's provision of service or, when allowed under the relevant service rules or pursuant to waiver, use of the spectrum for private business or public interest/public safety communications needs, during the entire license period and address, as applicable: 1) the level and quality of service provided by the applicant (e.g., the population served, the area served, the number of subscribers, the services offered); (2) the date service commenced, whether service was ever interrupted, and the duration of any interruption or outage; (3) the extent to which service is provided to rural areas; (4) the extent to which service is provided to qualifying tribal land as defined in 47 CFR § 1.2110(e)(3)(i); and (5) any other factors associated with the level of service to the public. The licensee may note in its exhibit: 1) any grant(s) of waiver or extension of a performance deadline or license renewal subject to meeting a performance requirement; or 2) if the final performance deadline and/or expiration date for the license accelerated because the licensee did not meet an interim performance requirement.	
egulatory Compliance Certification [same for all]	() <u>Y</u> es <u>N</u> o
tegulatory Compliance Certification [same for all] 59) Applicant certifies that it has substantially complied with all applicable FCC rules, policies, and the Communications Act of 1934, as amended.	

- 1) The Applicant waives any claim to the use of any particular frequency or of the electromagnetic spectrum as against the regulatory power of the United States because of the previous use of the same, whether by license or otherwise, and requests an authorization in accordance with this application.
- 2) The Applicant certifies that grant of this application would not cause the Applicant to be in violation of any pertinent cross-ownership or attribution rules.*

 *If the Applicant has sought a waiver of any such rule in connection with this application, it may make this certification subject to the outcome of the waiver request.
- 3) The Applicant certifies that all statements made in this application and in the exhibits, attachments, or documents incorporated by reference are material, are part of this application, and are true, complete, correct, and made in good faith.
- 4) The Applicant certifies that neither the Applicant nor any other party to the application is subject to a denial of Federal benefits pursuant to § 5301 of the Anti-Drug Abuse Act of 1988, 21 U.S.C. § 862, because of a conviction for possession or distribution of a controlled substance. This certification does not apply to applications filed in services exempted under § 1.2002(c) of the rules, 47 CFR § 1.2002(c). See 47 CFR § 1.2002(b) for the definition of "party to the application" as used in this certification.
- 5) The Applicant certifies that it either (1) has current required ownership data on file with the Commission, (2) is filing updated ownership data simultaneously with this application, or (3) is not required to file ownership data under the Commission's Rules.
- 6) The Applicant certifies that the facilities, operations, and transmitters for which this authorization is hereby requested are either: (1) categorically excluded from routine environmental evaluation for RF exposure as set forth in 47 CFR § 1.1307(b); or, (2) have been found not to cause human exposure to levels of radiofrequency radiation in excess of the limits specified in 47 CFR §§ 1.1310 and 2.1093; or, (3) are the subject of one or more Environmental Assessments filed with the Commission.
- 7) The Applicant certifies that it has reviewed the appropriate Commission Rules defining eligibility to hold the requested license(s) and is eligible to hold the requested license(s).
- 8) The Applicant certifies that it is not in default on any payment for Commission licenses and that it is not delinquent on any non-tax debt owed to any federal agency.
- The Applicant certifies that the Applicant and all of the related individuals and entities required to be disclosed on this application and FCC Form 602 (FCC Ownership Disclosure Information for the Wireless Telecommunications Services) are not person(s) who have been, for reasons of national security, barred by any agency of the Federal Government from bidding on a contract, participating in an auction, or receiving a grant. This certification applies only to applications for licenses for spectrum that is required by Sections 6103, 6401-6403 of the Middle Class Tax Relief and Job Creation Act of 2012, codified at 47 U.S.C. §§ 309, 1413, 1451-1452, to be assigned by a system of competitive bidding under 47 U.S.C. § 309(j).

Signature

60)Typed or Printed Name of Party Authorized to Sign First Name: MI: Last Name: Suffix: Cecil Mathew 61) Title: **Assistant Secretary - Compliance** Signature: 62) Date: Cecil 01/13/2023 Mathew FAILURE TO SIGN THIS APPLICATION MAY RESULT IN DISMISSAL OF THE APPLICATION AND FORFEITURE OF ANY FEES PAID. Upon grant of this license application, the Licensee may be subject to certain construction or coverage requirements. Failure to meet the construction or coverage requirements will result in termination of the license. Consult appropriate FCC regulations to determine the construction or coverage requirements that apply to the type of license requested in this application.

Submitted: 01/23/2024 at 17:43:02

File Number: 0010873601

FCC 601 Main Form

FCC Application for Radio Service Authorization: Wireless Telecommunications Bureau Public Safety and Homeland Security Bureau

Approved by OMB

3060 - 0798

See instructions for public burden estimate

1)	Radio Service Code:	1a) Existing Radio Service Code:		
	cw			
	eral Information			
2)	(Select only one) (AU) NE - New RO - Renewal Only MD - Modification AM - Amendment CA - Cancellation of Lie	AU - Administrative Update ation cense WD - Withdrawal of Application RL - Registered Location/Link	NT - Required Notifica EX - Requests for Ext	
3a)	f this application is for a Demonstration License of attach the required exhibit as described in the in			(N) <u>M S N/A</u>
3b)	If this application is for Special Temporary Author Refer to Rule 1.915 for an explanation of situation		otherwise enter 'N'.	(<u>)Y</u> es <u>N</u> o
4)	If this application is for an Amendment or Withdreurrently on file with the FCC.	rawal, enter the file number of the pending ap	plication	File Number
5)	If this application is for a Modification, Renewal or Administrative Update, enter the call sign of the lifthis is a request for Registered Location/Link, to the lifthis is a request for Registered Location (Link).	he existing FCC license.	· · ·	Call Sign KNLG615
6a)	If this application is for a New, Amendment, Ren authorization expiration date (this item is optional)		e requested	MM DD
6b)	If this application is for a Renewal Only or Rener is the license used to provide service to custome purposes or to meet the licensee's public interes	ers (C), or is the license used for private busin	hic area license, ness (internal)	(<u>)C P</u>
7) Is	this application "major" as defined in § 1.929 of the radio service rules found in Parts 22 and 90 of certain site-specific applications. See the instruc	f the Commission's Rules? (NOTE: This que	estion only applies to	(<u>)Y</u> es <u>N</u> o
8)	Are attachments (other than associated schedule	s) being filed with this application?		(<u>)Y</u> es <u>N</u> o
Fees	, Waivers, and Exemptions			
9)	s the Applicant exempt from FCC application fees	s?		(N) <u>Y</u> es <u>N</u> o
10)	Is the Applicant exempt from FCC regulatory fee	s?		(N <u>)Y</u> es <u>N</u> o
11)	Does this application include a request for a Wai Rule(s)? If 'Yes', attach an exhibit providing rule circumstances.			(N <u>)Y</u> es <u>N</u> o
12)	Are the frequencies or parameters requested in to previously approved by waiver, or functionally in		5,	(<u>)Y</u> es <u>N</u> o

Applicant Information											
13) FCC Registration Number (FRN):											
0003291192											
14) Applicant/Licensee Legal Entity Type: (Select One ()Individual ()Unincorporated Association		st ()Gov	/emr	nent Entity	()Corpora	ation	(X)Limited	l Liability	Company	
()General Partnership ()Limited Partnersh	nip ()L	.imited	Liabilit	y Pa	rtnership	()Consort	ium				
() Other:									1 /	W N-	
 If the Licensee name is being updated, is the upd party and for which proper Commission approve 	ate a resu al has no	ılt from t been	the sa receiv	ile (d ved	or transfer or proper	of control) of the notification not	e licens provid	se(s) to led?	(<u>)Y</u> es <u>N</u> o	
16) First Name (if individual):	П	MI:	Last N	Vame	9:				Suffix	-	
17) Legal Entity Name (if other than individual):				—							
NEW CINGULAR WIRELESS PCS, LLC											
18) Attention To:											
National Regulatory Compliance											
19) P.O. Box:	And/Or	20)	Street	Addı	ress:						
			208 S	Ak	ard St, 2	0 F					
21) City:						22) State:		23) Zip Coo	de:		
Dallas						тх		75202			
24) Telephone Number:				T 25) Fax:						
(855)699-7073					(214)74	6-6410					
26) E-Mail Address:					(= ,						
FCCMW@att.com											
27) Demographics (Optional)	F4L=:	-:L					T 0	d			
Race: ()American Indian or Alaska Native	Ethnie	cıty:)Hispar	nic or L	atin	0		Gen	der: -)Male			
•							' '				
()Asian		JNOT HI	spanic	panic or Latino ()Femal							
()Black or African-American											
()Native Hawaiian or Other Pacific Islander											
()White											
eal Party in Interest											
28) Name of Real Party in Interest of Applicant (If diffe Applicant):	erent from			29) FCC Reg	jistration Numbe	er (FRN	l) of Real Pai	rty in Int	erest:	
contact Information (If different from the Applicant)											
) Check here if same as Applicant.		L RAII:	Liz	a at B	lama:					Cuffixe	
30) First Name: Jessica		MI: J		ast iv Duni	lame: k					Suffix:	
										<u> </u>	
31) Company Name: AT&T Services, Inc.											
32) Attention To: NRC											
33) P.O. Box:	And	34) S	treet A	\ddre	ess:						
	/Or				rd S t, 20	F					
35) City:				Т	36) State			37) Zi _l	p Code:		
Dallas					TX				202		
38) Telephone Number: (855)699-7073				39) Fax: (214)746-6410							
40) E-Mail Address: FCCMW@att.com											

R	Regulatory Status										
Γ	41) This filing is for au	ithorization to provide	or use the follow	ving type(s) of ra	dio service	offering (enter al	l that apply):				
	(<u>)C</u> ommon Carrier	r (<u>)N</u> on-Cornr	non Carrier () <u>P</u> rivate, inte	rnal comm	unications () <u>B</u> roadcast	Services	(Band M	anager
T	ype of Radio Service	•									
Γ	42) This filing is for au	uthorization to provide	e the following typ	oe(s) of radio ser	vice (choo:	se all that apply):					
	(<u>)F</u> ixed	(<u>)M</u> obile	(<u>)R</u>	adiolocation	() <u>S</u> atellite (sound) () <u>B</u> roadcas	st Servic	es	
Γ	43) Does the Applicar	nt propose to provide	service intercon	nected to the pub	lic telepho	ne network?			() <u>Y</u> es	<u>N</u> o
	alien Ownership Ques	, .	, .		explaining	g the circumstan	ces. In pre	paring the a	attachm	ent, refe	er to
Γ	44) Is the Applicant a	foreign government	or the representa	tive of any foreig	n governm	ent?			() <u>Y</u> es	<u>N</u> o
r	45) Is the Applicant ar	n alien or the represe	ntative of an alie	n?					() <u>Y</u> es	<u>N</u> o
ľ	46) Is the Applicant a	corporation organize	d under the laws	of any foreign go	overnment'	?			{) <u>Y</u> es	<u>N</u> o
l	47) Is the Applicant a their representatives, foreign country?	•					,		() <u>Y</u> es	<u>N</u> o

wned	s the Applicant directly or indirectly controlled by any other corporation of which more than one-fourth of the capital stock () Yes No is of record or voted by aliens or their representatives, or by a foreign government or representative thereof, or by any ration organized under the laws of a foreign country?
48b) I	f the answer to 47 or 48a is 'Y' select one of the choices below.
	The Applicant is exempt from the provisions of Section 310(b).
	It is not necessary to file a petition for declaratory ruling if the Applicant includes in the attachment required by Item 47 or Item 48a a showing that the requested license(s) is exempt from the provisions of Section 310(b).
	The Applicant has received a declaratory ruling(s) approving its foreign ownership, and the application involves only the acquisition of additional spectrum for the provision of a wireless service in a geographic coverage area for which the Applicant has been previously authorized.
	If checked, include in the attachment required by Item 47 or Item 48a the citation(s) of the applicable declaratory ruling(s) by DA/FCC number, the FCC Record citation, if available, release date, and a statement that there has been no change in the foreign ownership of the Applicant since the issuance of its ruling.
	The Applicant: (i) has received a declaratory ruling(s) approving its foreign ownership, but is not able to make the certification specified immediately above; or (ii) is an "affiliate" of a Licensee or Lessee/Sublessee that received a declaratory ruling(s) under 47 CFR § 1.5000(a) and is relying on the affiliate's ruling for purposes of filing this application as permitted under the affiliate's ruling and 47 CFR § 1.5004(b)
	If checked, and if the Applicant received its declaratory ruling(s) on or after August 9, 2013, include in the attachment required by Item 47 or Item 48a the citation(s) of the Applicant's declaratory ruling(s) by DA/FCC number, the FCC Record citation, if available, release date, and a statement that the Applicant is in compliance with the terms and conditions of its ruling and with the Commission's Rules.
	If checked, and if the Applicant received its declaratory ruling(s) prior to August 9, 2013, include in the attachment required by Item 48a a copy of a petition for declaratory ruling filed contemporaneously with the Commission to extend the Applicant's existing ruling(s) to cover the same radio service(s) and geographic coverage area(s) involved in the application. Alternatively, the Applicant may request a new declaratory ruling pursuant to Section 1.5000(a) of the Commission's Rules, 47 CFR § 1.5000 (a). Petitions for declaratory ruling may be filed electronically on the Internet through the International Bureau Filing System (IBFS) (with a copy attached hereto).
	If checked, and if the Applicant is relying on an affiliate's ruling for purposes of filing this application, include in the attachment required by Item 47 or Item 48a the citation(s) of the applicable declaratory ruling(s) by DA/FCC number, the FCC Record citation, if available, release date, and a statement that the Applicant is in compliance with the terms and conditions of the named affiliate's ruling and with the Commission's Rules. The Applicant must also include a certification of compliance signed by the named affiliate or other qualified entity as specified in 47 CFR § 1.5004(b). See Main Form Instructions for Items 47 or 48a, as applicable.
	The Applicant has not received a declaratory ruling approving its foreign ownership and is requesting a declaratory ruling under 47 CFR § 1.5004(b) in a petition filed contemporaneously with the Commission.
	If checked, include in the attachment required by Item 47 or 48a a copy of the petition for declaratory ruling filed contemporaneously with the Commission pursuant to 47 CFR § 1.5004(b). Petitions for declaratory ruling may be filed electronically on the Internet through the International Bureau Filing System (IBFS) (with a copy attached hereto).

Basic Qualification Questions				
49) Has the Applicant or any party to this application had any FCC station authorization, license or construction permit revoked or had any application for an initial, modification or renewal of FCC station authorization, license, or construct permit denied by the Commission?	ion (() <u>Y</u> es	<u>N</u> o
50) Has the Applicant or any party to this application, or any party directly or indirectly controlling the Applicant, ever been convicted of a felony by any state or federal court?		(<u>)Y</u> es	<u>N</u> o
51) Has any court finally adjudged the Applicant or any party directly or indirectly controlling the Applicant guilty of unlawfully monopolizing or attempting unlawfully to monopolize radio communication, directly or indirectly, through control of manufacture or sale of radio apparatus, exclusive traffic arrangement, or any other means or unfair methods of competition?		() <u>Y</u> es	<u>N</u> o
Note: If the answer to any of 49-51 is 'Y', attach an exhibit explaining the circumstances.				
Aeronautical Advisory Station (Unicom) Certification 52) () I certify that the station will be located on property of the airport to be served, and, in cases where the airport does not have, RCO, or FAA flight service station, that I have notified the owner of the airport and all aviation service organizations to within ten days prior to application.				:
Broadband Radio Service and Educational Broadband Service Cable Cross-Ownership			12.5	
53a) Will the requested facilities be used to provide multichannel video programming service?		(<u>)Y</u> es	
53b) If the answer to question 53a is 'Y', does the Applicant operate, control or have an attributable interest (as defined in 47 CFR § 27.1202) in a cable television system whose franchise area is located within the geographic service area of the requested facilities?		(<u>)Y</u> es	<u>N</u> o
Note: If the answer to question 53b is 'Y', attach an exhibit explaining how the Applicant complies with 47 CFR § 27.1202 or justifying a waiver of that rule. If a waiver of the Commission Rule(s) is being requested, Item 11a must be answered 'Y'.				
Broadband Radio Service and Educational Broadband Service (Part 27)				
54) (For EBS only) Does the Applicant comply with the programming requirements contained in 47 CFR § 27.1203?	((<u>)Y</u> es	<u>N</u> o
Note: If the answer to item 54 is 'N', attach an exhibit explaining how the Applicant complies with 47 CFR § 27.1203 of the Commission's Rules or justifying a waiver of that rule. If a waiver of the Commission Rule(s) is being requested, Item 11a must answered 'Y'.	t be			
55) (For BRS and EBS) Does the Applicant comply with 47 CFR §§ 27.50, 27.55, and 27.1221?	- (() <u>Y</u> es	<u>N</u> o
Note: If the answer to item 55 is 'N', attach an exhibit justifying a waiver of that rule(s). If a waiver of the Commission Rule(s) is being requested, Item 11a must be answered 'Y'.	S			
For Applicants Who Participated in an Auction				
56) Is the Applicant a qualifying rural wireless partnership or a member of a qualifying rural wireless partnership?		() <u>Y</u> es	<u>N</u> o
Note: If the answer to item 56 is 'Y' , attach an exhibit listing all mombers of the qualifying rural wireless partnership, including FRN numbers.	their			
For Renewal Applicants				
57) Operation/Performance Requirement Certification				
[For a site-based license]: Applicant certifies that it is continuing to operate consistent with its most recently filed construction notification (or most recent authorization, if no construction notification was required).	() <u>Y</u> e	s <u>N</u> o	
[For a geographic license, commercial service - licensee in its initial license term with an interim performance requirement]. Applicant certifies that it has met its interim performance requirement, that over the portion of the license term	() <u>Y</u> e	s <u>N</u> o	
following the interim performance requirement, it continues to use its facilities to provide at least the level of service required by its interim performance requirement, it has met its final performance requirement, and it continues to use its facilities to provide at least the level of service required by its final performance requirement through the end of the license term.				
For a geographic license, commercial service - licensee in its initial license term with no interim performance requirement]: Applicant certifies that it has met its final performance requirement and it continues to use its facilities to provide at least the level of service required by its final performance requirement through the end of the license term. [Note: licensee must provide a showing demonstrating that the final performance requirement has been met, either separately in a timely application for notification of completion of construction, or as part of its renewal application, depending on the radio service.]	() <u>Y</u> e	s <u>N</u> o	
[For a geographic license, commercial service - licensee in any subsequent term]: Applicant certifies that it continues to use its facilities to provide at least the level of service required by its final performance requirement through the end of any subsequent license terms.	() <u>Y</u> e	s <u>N</u> o	
[For a geographic license, private systems - licensee in its initial license term with an interim performance requirement]: Applicant certifies that it has met its interim performance requirement, that over the portion of the license term following the interim performance requirement, it continues to use its facilities to further its private business or public interest/public safety communications needs at or above the level required to meet its interim performance requirement, it has met its final performance requirement, and it continues to use its facilities to provide at least the level of operation required by its final performance requirement through the end of the license term.	() <u>Y</u> e	s <u>N</u> o	
For a geographic license, private systems - licensee in its initial license term with no interim performance requirement]: Applicant certifies that it has met its final performance requirement, it continues to use its facilities to further its private business or public interest/public safefy communications needs, and it continues to use its facilities to provide at least the level of operation required by its final performance requirement through the end of the license term. [Note: licensee must provide a showing demonstrating that the final performance requirement has been met, either separately in a timely application for notification of completion of construction, or as part of its renewal application, depending on the radio service.]	() <u>Y</u> e	s <u>N</u> o	

For a geographic license, private systems - licensee in any subsequent term]: Applicant certifies that it continues to use s facilities to further its private business or public interest/public safety communications needs at or above the level required to neet its final performance requirement through the end of any subsequent license terms.	() <u>Y</u> es <u>N</u> o
For a partitioned or disaggregated license without a performance requirement, for the first renewal application filed fter effective date of the rules]: Applicant certifies that the partitioned and/or disaggregated license that is the subject of this enewal application has no separate performance requirement and that this is the first renewal of this license filed subsequent to be effective date of the rules.	() <u>Y</u> es <u>N</u> o
For a partitioned or disaggregated license without a performance requirement, for any subsequent renewal filings]: pplicant certifies that it continues to use its facilities to provide service or to further the applicant's private business or public nterest/public safety needs.	() <u>Y</u> es <u>N</u> o
discontinuance of Service Certification	
58) Applicant certifies that no permanent discontinuance of service or operation, as applicable, occurred during its current license term.	() <u>Y</u> es <u>N</u> o
Note: If the response to either item 57 or item 58 is 'N', attach an exhibit that demonstrates that over the course of the license term, the Applicant provided and continues to provide service to the public, or operated and continues to operate the license to meet the Applicant's private business or public interest/public safety communications needs. This exhibit must include a detailed description of the Applicant's provision of service or, when allowed under the relevant service rules or pursuant to waiver, use of the spectrum for private business or public interest/public safety communications needs, during the entire license period and address, as applicable: 1) the level and quality of service provided by the applicant (e.g., the population served, the area served, the number of subscribers, the services offered); (2) the date service commenced, whether service was ever interrupted, and the duration of any interruption or outage; (3) the extent to which service is provided to rural areas; (4) the extent to which service is provided to qualifying tribal land as defined in 47 CFR § 1.2110(e)(3)(i); and (5) any other factors associated with the level of service to the public. The licensee may note in its exhibit: 1) any grant(s) of waiver or extension of a performance deadline or license renewal subject to meeting a performance requirement; or 2) if the final performance deadline and/or expiration date for the license accelerated because the licensee did not meet an interim performance requirement.	
egulatory Compliance Certification [same for all]	() <u>Y</u> es <u>N</u> o
tegulatory Compliance Certification [same for all] 59) Applicant certifies that it has substantially complied with all applicable FCC rules, policies, and the Communications Act of 1934, as amended.	

- 1) The Applicant waives any claim to the use of any particular frequency or of the electromagnetic spectrum as against the regulatory power of the United States because of the previous use of the same, whether by license or otherwise, and requests an authorization in accordance with this application.
- 2) The Applicant certifies that grant of this application would not cause the Applicant to be in violation of any pertinent cross-ownership or attribution rules.*

 *If the Applicant has sought a waiver of any such rule in connection with this application, it may make this certification subject to the outcome of the waiver request.
- 3) The Applicant certifies that all statements made in this application and in the exhibits, attachments, or documents incorporated by reference are material, are part of this application, and are true, complete, correct, and made in good faith.
- 4) The Applicant certifies that neither the Applicant nor any other party to the application is subject to a denial of Federal benefits pursuant to § 5301 of the Anti-Drug Abuse Act of 1988, 21 U.S.C. § 862, because of a conviction for possession or distribution of a controlled substance. This certification does not apply to applications filed in services exempted under § 1.2002(c) of the rules, 47 CFR § 1.2002(c). See 47 CFR § 1.2002(b) for the definition of "party to the application" as used in this certification.
- 5) The Applicant certifies that it either (1) has current required ownership data on file with the Commission, (2) is filing updated ownership data simultaneously with this application, or (3) is not required to file ownership data under the Commission's Rules.
- 6) The Applicant certifies that the facilities, operations, and transmitters for which this authorization is hereby requested are either: (1) categorically excluded from routine environmental evaluation for RF exposure as set forth in 47 CFR § 1.1307(b); or, (2) have been found not to cause human exposure to levels of radiofrequency radiation in excess of the limits specified in 47 CFR §§ 1.1310 and 2.1093; or, (3) are the subject of one or more Environmental Assessments filed with the Commission.
- 7) The Applicant certifies that it has reviewed the appropriate Commission Rules defining eligibility to hold the requested license(s) and is eligible to hold the requested license(s).
- 8) The Applicant certifies that it is not in default on any payment for Commission licenses and that it is not delinquent on any non-tax debt owed to any federal agency.
- The Applicant certifies that the Applicant and all of the related individuals and entities required to be disclosed on this application and FCC Form 602 (FCC Ownership Disclosure Information for the Wireless Telecommunications Services) are not person(s) who have been, for reasons of national security, barred by any agency of the Federal Government from bidding on a contract, participating in an auction, or receiving a grant. This certification applies only to applications for licenses for spectrum that is required by Sections 6103, 6401-6403 of the Middle Class Tax Relief and Job Creation Act of 2012, codified at 47 U.S.C. §§ 309, 1413, 1451-1452, to be assigned by a system of competitive bidding under 47 U.S.C. § 309(j).

Signature 60)Typed or Printed Name of Party Authorized to Sign First Name: MI: Last Name:

First Name:	MI:	Last Name:	Suffix:				
Jessica		Dunk					
61) Title: Assistant Secretary - Compliance							
Signature:			62) Date:				
Jessica Dunk			01/23/2024				
FAILURE TO SIGN THIS APPLICATION MAY RESULT IN DISMISSAL OF THE APPLICATION AND FORFEITURE OF ANY FEES PAID.							

Upon grant of this license application, the Licensee may be subject to certain construction or coverage requirements. Failure to meet the construction or coverage requirements will result in termination of the license. Consult appropriate FCC regulations to determine the construction or coverage requirements that apply to the type of license requested in this application.

REFERENCE COPY

This is not an official FCC license. It is a record of public information contained in the FCC's licensing database on the date that this reference copy was generated. In cases where FCC rules require the presentation, posting, or display of an FCC license, this document may not be used in place of an official FCC license.



Federal Communications Commission Wireless Telecommunications Bureau

RADIO STATION AUTHORIZATION

LICENSEE: NEW CINGULAR WIRELESS PCS, LLC

ATTN: NATIONAL REGULATORY COMPLIANCE NEW CINGULAR WIRELESS PCS, LLC 208 S AKARD ST, 20F DALLAS, TX 75202

File Number
ervice Broadband

FCC Registration Number (FRN): 0003291192

Grant Date 05-03-2017	Effective Date 01-24-2024	Expiration Date 04-17-2027	Priut Date
Market Number BTA120	Chan	nel Block F	Sub-Market Designator
		t Name nion City, TN	
st Build-out Date 04-28-2002	2nd Build-out Date	3rd Build-out Date	4th Build-out Date

Waivers/Conditions:

This authorization is subject to the condition that, in the event that systems using the same frequencies as granted herein are authorized in an adjacent foreign territory (Canada/United States), future coordination of any base station transmitters within 72 km (45 miles) of the United States/Canada border shall be required to eliminate any harmful interference to operations in the adjacent foreign territory and to ensure continuance of equal access to the frequencies by both countries.

Conditions:

Pursuant to §309(h) of the Communications Act of 1934, as amended, 47 U.S.C. §309(h), this license is subject to the following conditions: This license shall not vest in the licensee any right to operate the station nor any right in the use of the frequencies designated in the license beyond the term thereof nor in any other manner than authorized herein. Neither the license nor the right granted thereunder shall be assigned or otherwise transferred in violation of the Communications Act of 1934, as amended. See 47 U.S.C. § 310(d). This license is subject in terms to the right of use or control conferred by §706 of the Communications Act of 1934, as amended. See 47 U.S.C. §606.

This license may not authorize operation throughout the entire geographic area or spectrum identified on the hardcopy version. To view the specific geographic area and spectrum authorized by this license, refer to the Spectrum and Market Area information under the Market Tab of the license record in the Universal Licensing System (ULS). To view the license record, go to the ULS homepage at http://wireless.fcc.gov/uls/index.htm?job=home and select "License Search". Follow the instructions on how to search for license information.

Call Sign: KNLH356 File Number: Print Date:

700 MHz Relicensed Area Information:

Market Name Buildout Deadline Buildout Notification Status

Submitted: 01/22/2024 at 14:43:18

File Number: 0010867927

FCC 601 Main Form

FCC Application for Radio Service Authorization: Wireless Telecommunications Bureau Public Safety and Homeland Security Bureau

Approved by OMB

3060 - 0798

See instructions for public burden estimate

Radio Service Code:	1a) Existing Radio Service Code:		public burdon counties
cw			
General Information			
MD - Modification RM	- Renewal Only - Renewal/Modification - Cancellation of License AU - Administrative Update WD - Withdrawal of Application RL - Registered Location/Link	NT - Required Notifi EX - Requests for E	
	onstration License or a S pecial Temporary Authorization (S described in the instructions. Otherwise enter ' <u>N/A'</u> (Not A		(N) <u>M S N/A</u>
	al Temporary Authority due to an emergency situation, ent planation of situations considered to be an emergency.	ter 'Y'; otherwise enter 'N'.	(<u>)Y</u> es <u>N</u> o
If this application is for an Am currently on file with the FCC	nendment or Withdrawal, enter the file number of the pendi	ing application	File Number
or Administrative Update, ent	dification, Renewal Only, Renewal/Modification, Cancellation ter the call sign of the existing FCC license. Fred Location/Link, enter the FCC call sign assignod to the		Call Sign KNLH356
6a) If this application is for a New authorization expiration date	 Amendment, Renewal Only, or Renewal/Modification, en (this item is optional). 	nter the requested	MM DD
is the license used to provide	ewal Only or Renewal/Modification and the license is a ge e service to customers (C), or is the license used for private isee's public interest/public safely communications needs	e business (internal)	() <u>C</u> <u>P</u>
radio service rules found in I	ned in § 1.929 of the Commission's Rules when read in con Parts 22 and 90 of the Commission's Rules? (NOTE: Th ons. See the instructions for applicability and full text of § 1	is question only applies to	(<u>)Y</u> es <u>N</u> o
Are attachments (other than as	ssociated schedules) being filed with this application?		(<u>)Y</u> es <u>N</u> o
Fees, Waivers, and Exemptions			
9) Is the Applicant exempt from Fe	CC application fees?		(N) <u>Y</u> es <u>N</u> o
10) Is the Applicant exempt from I	FCC regulatory fees?		(N <u>)Y</u> es <u>N</u> o
Rule(s)? If 'Yes', attach an e circumstances.	a request for a Waiver of the Commission's exhibit providing rule number(s) and explaining		(N) <u>Y</u> es <u>N</u> o
12) Are the frequencies or parameter previously approved by waiv	eters requested in this filing covered by grandfathered priver, or functionally integrated with an existing station?	rileges,	(<u>)Y</u> es <u>N</u> o

Applicant Information										
13) FCC Registration Number (FRN):										
0003291192										
14) Applicant/Licensee Legal Entity Type: (Select On ()Individual ()Unincorporated Association		ıst ()Gov	emm	ent Entity	()Corpora	ation	(X)Limited	Liability	Company
()General Partnership ()Limited Partners	ship ()L	imited	Liability	v Par	tnership	()Consort	ium			
, ,	-			,		,				
() Other:									1 /	W N-
15) If the Licensee name is being updated, is the updated and for which proper Commission approx	date a resu val has no	ult from t been	n the sa n receiv	le (oi red o	r transfer or proper	of control) of the notification not	e licens provid	se(s) to led?	(<u>)Y</u> es <u>N</u> o
16) First Name (if individual):		MI:	Last N	lame	:				Suffix	-
17) Legal Entity Name (if other than individual):										
New Cingular Wireless PCS, LLC										
18) Attention To:										
National Regulatory Compliance										
19) P.O. Box:	And/Or	20)	Street /	Addre	ess:					
			208 S	Aka	rd St, 2)F				
21) City:						22) State:		23) Zip Coo	de:	
Dallas						TX		75202		
24) Telephone Number:		_		25)	Fax:					
(855)699-7073					(214)74	6-6410				
26) E-Mail Address:										
FCCMW@att.com										
27) Demographics (Optional)										
Race:	Ethni						Gene			
()American Indian or Alaska Native	()Hispa	INIC OF L	r Latino ()Male)Male			
()Asian	()Not H	lispanic	or La	atino		()Female		
()Black or African-American										
()Native Hawaiian or Other Pacific Islander										
()White										
eal Party in Interest										
28) Name of Real Party in Interest of Applicant (If diff Applicant):	ferent from			29)	FCC Reg	istration Numb	er (FRN	l) of Real Par	ty in Int	erest:
Approdity.										
contact Information (If different from the Applicant)										
) Check here if same as Applicant. 30) First Name:		MI:	Ha	st Na	ame-					Suffix:
Cecil		j"		/lath						Odilix.
31) Company Name: AT&T Services, Inc.										
32) Attention To:										
Michael P. Goggin										
33) P.O. Box:	And	34) 5	Street A	ddre	ss:					
	/Or	L 2	208 S	Aka	rd S t. 20	F				
35) City:				Т	36) State:				Code:	
Dallas					TX			75	202	
38) Telephone Number: (855)699-7073				39)	Fax:					
40) E-Mail Address: FCCMW@att.com										

Re	gulatory Status	3												
4	1) This filing is fo	or authoriz	ation to provide	or use the f	ollowii	ng type(s) of	radio servic	e offering (e	nter all th	nat apply):				
(<u>)C</u> ommon Ca	arrier () <u>N</u> on-Comm	on Carrier	() <u>P</u> rivate, in	iternal comm	nunications	()	<u>Broadcast</u>	Services	() <u>B</u> and <u>N</u>	anager
Туј	pe of Radio Sei	rvice												
42	2) This filing is fo	or authoriz	ation to provide	the following	g type	(s) of radio s	ervice (choo	se all that a	pply):					
(<u>)F</u> ixed	(<u>)M</u> obile	(<u>)R</u> ad	liolocation	() <u>S</u> atellite (sound)	() <u>B</u> roadca	st Servi	ces	
43	3) Does the App	olicant prop	ose to provide s	ervice inter	conne	cted to the p	ublic telepho	ne network	?			{) <u>Y</u> es	<u>N</u> o
			(If any answer				nt explainin	g the circu	mstance	es. In pre	paring the	attachn	nent, ref	er to
44	4) Is the Applica	int a foreig	n government or	the represe	entativ	e of any fore	eign governn	nent?				() <u>Y</u> es	<u>N</u> o
43	5) Is the Applica	int an alier	or the represen	tative of an	alien?	,						() <u>Y</u> es	<u>N</u> o
46	6) Is the Applica	int a corpo	ration organized	under the l	aws o	f any foreign	government	?				{) <u>Y</u> es	<u>N</u> o
th			ration of which n a foreign govern							-		() <u>Y</u> e:	<u> М</u> о

wned	s the Applicant directly or indirectly controlled by any other corporation of which more than one-fourth of the capital stock () Yes No is of record or voted by aliens or their representatives, or by a foreign government or representative thereof, or by any ration organized under the laws of a foreign country?
48b) I	f the answer to 47 or 48a is 'Y' select one of the choices below.
	The Applicant is exempt from the provisions of Section 310(b).
	It is not necessary to file a petition for declaratory ruling if the Applicant includes in the attachment required by Item 47 or Item 48a a showing that the requested license(s) is exempt from the provisions of Section 310(b).
	The Applicant has received a declaratory ruling(s) approving its foreign ownership, and the application involves only the acquisition of additional spectrum for the provision of a wireless service in a geographic coverage area for which the Applicant has been previously authorized.
	If checked, include in the attachment required by Item 47 or Item 48a the citation(s) of the applicable declaratory ruling(s) by DA/FCC number, the FCC Record citation, if available, release date, and a statement that there has been no change in the foreign ownership of the Applicant since the issuance of its ruling.
	The Applicant: (i) has received a declaratory ruling(s) approving its foreign ownership, but is not able to make the certification specified immediately above; or (ii) is an "affiliate" of a Licensee or Lessee/Sublessee that received a declaratory ruling(s) under 47 CFR § 1.5000(a) and is relying on the affiliate's ruling for purposes of filing this application as permitted under the affiliate's ruling and 47 CFR § 1.5004(b)
	If checked, and if the Applicant received its declaratory ruling(s) on or after August 9, 2013, include in the attachment required by Item 47 or Item 48a the citation(s) of the Applicant's declaratory ruling(s) by DA/FCC number, the FCC Record citation, if available, release date, and a statement that the Applicant is in compliance with the terms and conditions of its ruling and with the Commission's Rules.
	If checked, and if the Applicant received its declaratory ruling(s) prior to August 9, 2013, include in the attachment required by Item 48a a copy of a petition for declaratory ruling filed contemporaneously with the Commission to extend the Applicant's existing ruling(s) to cover the same radio service(s) and geographic coverage area(s) involved in the application. Alternatively, the Applicant may request a new declaratory ruling pursuant to Section 1.5000(a) of the Commission's Rules, 47 CFR § 1.5000 (a). Petitions for declaratory ruling may be filed electronically on the Internet through the International Bureau Filing System (IBFS) (with a copy attached hereto).
	If checked, and if the Applicant is relying on an affiliate's ruling for purposes of filing this application, include in the attachment required by Item 47 or Item 48a the citation(s) of the applicable declaratory ruling(s) by DA/FCC number, the FCC Record citation, if available, release date, and a statement that the Applicant is in compliance with the terms and conditions of the named affiliate's ruling and with the Commission's Rules. The Applicant must also include a certification of compliance signed by the named affiliate or other qualified entity as specified in 47 CFR § 1.5004(b). See Main Form Instructions for Items 47 or 48a, as applicable.
	The Applicant has not received a declaratory ruling approving its foreign ownership and is requesting a declaratory ruling under 47 CFR § 1.5004(b) in a petition filed contemporaneously with the Commission.
	If checked, include in the attachment required by Item 47 or 48a a copy of the petition for declaratory ruling filed contemporaneously with the Commission pursuant to 47 CFR § 1.5004(b). Petitions for declaratory ruling may be filed electronically on the Internet through the International Bureau Filing System (IBFS) (with a copy attached hereto).

Basic Qualification Questions			
49) Has the Applicant or any party to this application had any FCC station authorization, license or construction permit revoked or had any application for an initial, modification or renewal of FCC station authorization, license, or construction permit denied by the Commission?	on () <u>Y</u> es	<u>N</u> o
50) Has the Applicant or any party to this application, or any party directly or indirectly controlling the Applicant, ever been convicted of a felony by any state or federal court?	(<u>)Y</u> es	<u>N</u> o
51) Has any court finally adjudged the Applicant or any party directly or indirectly controlling the Applicant guilty of unlawfully monopolizing or attempting unlawfully to monopolize radio communication, directly or indirectly, through control of manufacture or sale of radio apparatus, exclusive traffic arrangement, or any other means or unfair methods of competition?	() <u>Y</u> es	<u>N</u> o
Note: If the answer to any of 49-51 is 'Y', attach an exhibit explaining the circumstances.			
Aeronautical Advisory Station (Unicom) Certification 52) () I certify that the station will be located on property of the airport to be served, and, in cases where the airport does not be tower, RCO, or FAA flight service station, that I have notified the owner of the airport and all aviation service organizations located within ten days prior to application.			
Broadband Radio Service and Educational Broadband Service Cable Cross-Ownership 53a) Will the requested facilities be used to provide multichannel video programming service?) Y es	No
	(7—	
53b) If the answer to question 53a is "Y", does the Applicant operate, control or have an attributable interest (as defined in 47 CFR § 27.1202) in a cable television system whose franchise area is located within the geographic service area of the requested facilities?	(<u>)Y</u> es	<u>N</u> O
Note: If the answer to question 53b is 'Y', attach an exhibit explaining how the Applicant complies with 47 CFR § 27.1202 or justifying a waiver of that rule. If a waiver of the Commission Rule(s) is being requested, Item 11a must be answered 'Y'.			
Broadband Radio Service and Educational Broadband Service (Part 27)			
54) (For EBS only) Does the Applicant comply with the programming requirements contained in 47 CFR § 27.1203?	() <u>Y</u> es	<u>N</u> o
Note: If the answer to item 54 is 'N', attach an exhibit explaining how the Applicant complies with 47 CFR § 27.1203 of the Commission's Rules or justifying a waiver of that rule. If a waiver of the Commission Rule(s) is being requested, Item 11a must answered 'Y'.	be		
55) (For BRS and EBS) Does the Applicant comply with 47 CFR §§ 27.50, 27.55, and 27.1221?	() <u>Y</u> es	<u>N</u> o
Note: If the answer to item 55 is 'N', attach an exhibit justifying a waiver of that rule(s). If a waiver of the Commission Rule(s) is being requested, Item 11a must be answered 'Y'.	>		
For Applicants Who Participated in an Auction			
56) Is the Applicant a qualifying rural wireless partnership or a member of a qualifying rural wireless partnership?	() <u>Y</u> es	<u>N</u> o
Note: If the answer to item 56 is 'Y', attach an exhibit listing all mombers of the qualifying rural wireless partnership, including the FRN numbers.	:heir		
For Renewal Applicants			
_57) Operation/Performance Requirement Certification			
[For a site-based license]: Applicant certifies that it is continuing to operate consistent with its most recently filed construction notification (or most recent authorization, if no construction notification was required).	()	<u>Y</u> es <u>N</u> o	
[For a geographic license, commercial service - licensee in its initial license term with an interim performance requirement]: Applicant certifies that it has met its interim performance requirement, that over the portion of the license term	()	<u>Y</u> es <u>N</u> o	
following the interim performance requirement, it continues to use its facilities to provide at least the level of service required by its interim performance requirement, it has met its final performance requirement, and it continues to use its facilities to provide at least the level of service required by its final performance requirement through the end of the license term.			
For a geographic license, commercial service - licensee in its initial license term with no interim performance requirement]: Applicant certifies that it has met its final performance requirement and it continues to use its facilities to provide at least the level of service required by its final performance requirement through the end of the license term. [Note: licensee must provide a showing demonstrating that the final performance requirement has been met, either separately in a timely application for notification of completion of construction, or as part of its renewal application, depending on the radio service.]	()	<u>Y</u> es <u>N</u> o	
[For a geographic license, commercial service - licensee in any subsequent term]: Applicant certifies that it continues to use its facilities to provide at least the level of service required by its final performance requirement through the end of any subsequent license terms.	()	Yes No	
[For a geographic license, private systems - licensee in its initial license term with an interim performance requirement]: Applicant certifies that it has met its interim performance requirement, that over the portion of the license term following the interim performance requirement, it continues to use its facilities to further its private business or public interest/public safety communications needs at or above the level required to meet its interim performance requirement, it has met its final performance requirement, and it continues to use its facilities to provide at least the level of operation required by its final performance requirement through the end of the license term.	()	<u>Y</u> es <u>N</u> o	
For a geographic license, private systems - licensee in its initial license term with no interim performance requirement]: Applicant certifies that it has met its final performance requirement, it continues to use its facilities to further its private business or public interest/public safefy communications needs, and it continues to use its facilities to provide at least the level of operation required by its final performance requirement through the end of the license term. [Note: licensee must provide a showing demonstrating that the final performance requirement has been met, either separately in a timely application for notification of completion of construction, or as part of its renewal application, depending on the radio service.]	()	<u>Y</u> es <u>N</u> o	

For a geographic license, private systems - licensee in any subsequent term]: Applicant certifies that it continues to use s facilities to further its private business or public interest/public safety communications needs at or above the level required to neet its final performance requirement through the end of any subsequent license terms.	() <u>Y</u> es <u>N</u> o
For a partitioned or disaggregated license without a performance requirement, for the first renewal application filed fter effective date of the rules]: Applicant certifies that the partitioned and/or disaggregated license that is the subject of this enewal application has no separate performance requirement and that this is the first renewal of this license filed subsequent to be effective date of the rules.	() <u>Y</u> es <u>N</u> o
For a partitioned or disaggregated license without a performance requirement, for any subsequent renewal filings]: pplicant certifies that it continues to use its facilities to provide service or to further the applicant's private business or public nterest/public safety needs.	() <u>Y</u> es <u>N</u> o
discontinuance of Service Certification	
58) Applicant certifies that no permanent discontinuance of service or operation, as applicable, occurred during its current license term.	() <u>Y</u> es <u>N</u> o
Note: If the response to either item 57 or item 58 is 'N', attach an exhibit that demonstrates that over the course of the license term, the Applicant provided and continues to provide service to the public, or operated and continues to operate the license to meet the Applicant's private business or public interest/public safety communications needs. This exhibit must include a detailed description of the Applicant's provision of service or, when allowed under the relevant service rules or pursuant to waiver, use of the spectrum for private business or public interest/public safety communications needs, during the entire license period and address, as applicable: 1) the level and quality of service provided by the applicant (e.g., the population served, the area served, the number of subscribers, the services offered); (2) the date service commenced, whether service was ever interrupted, and the duration of any interruption or outage; (3) the extent to which service is provided to rural areas; (4) the extent to which service is provided to qualifying tribal land as defined in 47 CFR § 1.2110(e)(3)(i); and (5) any other factors associated with the level of service to the public. The licensee may note in its exhibit: 1) any grant(s) of waiver or extension of a performance deadline or license renewal subject to meeting a performance requirement; or 2) if the final performance deadline and/or expiration date for the license accelerated because the licensee did not meet an interim performance requirement.	
egulatory Compliance Certification [same for all]	() <u>Y</u> es <u>N</u> o
tegulatory Compliance Certification [same for all] 59) Applicant certifies that it has substantially complied with all applicable FCC rules, policies, and the Communications Act of 1934, as amended.	

- 1) The Applicant waives any claim to the use of any particular frequency or of the electromagnetic spectrum as against the regulatory power of the United States because of the previous use of the same, whether by license or otherwise, and requests an authorization in accordance with this application.
- 2) The Applicant certifies that grant of this application would not cause the Applicant to be in violation of any pertinent cross-ownership or attribution rules.*

 *If the Applicant has sought a waiver of any such rule in connection with this application, it may make this certification subject to the outcome of the waiver request.
- 3) The Applicant certifies that all statements made in this application and in the exhibits, attachments, or documents incorporated by reference are material, are part of this application, and are true, complete, correct, and made in good faith.
- 4) The Applicant certifies that neither the Applicant nor any other party to the application is subject to a denial of Federal benefits pursuant to § 5301 of the Anti-Drug Abuse Act of 1988, 21 U.S.C. § 862, because of a conviction for possession or distribution of a controlled substance. This certification does not apply to applications filed in services exempted under § 1.2002(c) of the rules, 47 CFR § 1.2002(c). See 47 CFR § 1.2002(b) for the definition of "party to the application" as used in this certification.
- 5) The Applicant certifies that it either (1) has current required ownership data on file with the Commission, (2) is filing updated ownership data simultaneously with this application, or (3) is not required to file ownership data under the Commission's Rules.
- 6) The Applicant certifies that the facilities, operations, and transmitters for which this authorization is hereby requested are either: (1) categorically excluded from routine environmental evaluation for RF exposure as set forth in 47 CFR § 1.1307(b); or, (2) have been found not to cause human exposure to levels of radiofrequency radiation in excess of the limits specified in 47 CFR §§ 1.1310 and 2.1093; or, (3) are the subject of one or more Environmental Assessments filed with the Commission.
- 7) The Applicant certifies that it has reviewed the appropriate Commission Rules defining eligibility to hold the requested license(s) and is eligible to hold the requested license(s).
- 8) The Applicant certifies that it is not in default on any payment for Commission licenses and that it is not delinquent on any non-tax debt owed to any federal agency.
- The Applicant certifies that the Applicant and all of the related individuals and entities required to be disclosed on this application and FCC Form 602 (FCC Ownership Disclosure Information for the Wireless Telecommunications Services) are not person(s) who have been, for reasons of national security, barred by any agency of the Federal Government from bidding on a contract, participating in an auction, or receiving a grant. This certification applies only to applications for licenses for spectrum that is required by Sections 6103, 6401-6403 of the Middle Class Tax Relief and Job Creation Act of 2012, codified at 47 U.S.C. §§ 309, 1413, 1451-1452, to be assigned by a system of competitive bidding under 47 U.S.C. § 309(j).

Signature 60)Typed or Printed Name of Party Authorized to Sign

First Name:	MI:	Last Name:		Suffix:				
Jessica		Dunk						
61) Title: Assistant Secretary - Compliance								
Signature:			62) Date:					
Jessica Dunk			01/22/202	4				

FAILURE TO SIGN THIS APPLICATION MAY RESULT IN DISMISSAL OF THE APPLICATION AND FORFEITURE OF ANY FEES PAID.

Upon grant of this license application, the Licensee may be subject to certain construction or coverage requirements. Failure to meet the construction or coverage requirements will result in termination of the license. Consult appropriate FCC regulations to determine the construction or coverage requirements that apply to the type of license requested in this application.

Submitted: 01/23/2024 at 17:43:02

File Number: 0010873284

Radio Service Code:
 CW

FCC 601 Main Form

FCC Application for Radio Service Authorization: Wireless Telecommunications Bureau Public Safety and Homeland Security Bureau

1a) Existing Radio Service Code:

Approved by OMB

3060 - 0798

See instructions for public burden estimate

	·		·	
eneral Information (Select only one) (AU)				
NE - New RO - Ren MD - Modification RM - Ren	ewal Only ewal/Modification cellation of License AU - Administrativ WD - Withdrawal RL - Registered I	of Application	NT - Required Notifica EX - Requests for Ext	
	tion License or a <u>S</u> pecial Temporary A ribed in the instructions. Otherwise ent			(N) <u>M S N/A</u>
	nporary Authority due to an emergency tion of situations considered to be an e		therwise enter 'N'.	(<u>)Y</u> es <u>N</u> o
If this application is for an Amenda currently on file with the FCC.	nent or Withdrawal, enter the file number	er of the pending app	ication	File Number
or Administrative Update, enter the	on, Renewal Only, Renewal/Modification e call sign of the existing FCC license. ocation/Link, enter the FCC call sign as	•	· · ·	Call Sign KNLH356
 If this application is for a New, Amauthorization expiration date (this in authorization). 	endment, Ren <mark>ewal Only, or Renewal/M</mark> tern is optional).	lodification, enter the	requested	MM DD
is the license used to provide servi	Only or Renewal/Modification and the I ice to customers (C), or is the license u public interest/public safely communic	ised for private busine		() <u>C P</u>
radio service rules found in Parts	n § 1.929 of the Commission's Rules wh 22 and 90 of the Commission's Rules see the instructions for applicability and	s? (NOTE: This ques		(<u>)Y</u> es <u>N</u> o
Are attachments (other than associa	ated schedules) being filed with this app	nlication?		(<u>)Y</u> es <u>N</u> o

Fees, Waivers, and Exemptions

rees, waivers, and exemptions	
9) Is the Applicant exempt from FCC application fees?	(N) <u>Y</u> es <u>N</u> o
10) Is the Applicant exempt from FCC regulatory fees?	(N <u>)Y</u> es <u>N</u> o
11) Does this application include a request for a Waiver of the Commission's Rule(s)? If 'Yes', attach an exhibit providing rule number(s) and explaining circumstances.	(N <u>)Y</u> es <u>N</u> o
12) Are the frequencies or parameters requested in this filing covered by grandfathered privileges, previously approved by waiver, or functionally integrated with an existing station?	(<u>)Y</u> es <u>N</u> o

Applicant Information									
13) FCC Registration Number (FRN):									
0003291192									
14) Applicant/Licensee Legal Entity Type: (Select Or ()Individual ()Unincorporated Association		ıst ()Gov	emment	Entity ()Corp	oration	(X)Limited	Liability	Company
()General Partnership ()Limited Partner	ship ()L	_imited	Liabilit	v Partne	rship ()Cons	sortium			
, ,				,	,				
() Other:							4.5.4	1 /	W N-
15) If the Licensee name is being updated, is the up party and for which proper Commission appro	odate a resu val has no	ult from ot been	n the sa n receiv	le (or tra red or p	insfer of control) of roper notification	f the licens not provid	se(s) to led?	,	<u>)Y</u> es <u>N</u> o
16) First Name (if individual):		MI:	Last N	lame:				Suffix	:
17) Legal Entity Name (if other than individual):									
New Cingular Wireless PCS, LLC									
18) Attention To:									
National Regulatory Compliance									
19) P.O. Box:	And/Or	20)	Street	Address	:				
			208 S	Akard	St, 20F				
21) City:					22) State:		23) Zip Coo	le:	
Dallas					тх		75202		
24) Telephone Number:				25) Fa	x:				
(855)699-7073				(2	14)746-6410				
26) E-Mail Address:									
FCCMW@att.com									
27) Demographics (Optional)									
Race:	Ethni					Gen			
()American Indian or Alaska Native	1,	уніspa	inic or L	.atino		()Male		
()Asian	()Not H	lispanic	or Latin	D	()Female		
()Black or African-American									
()Native Hawaiian or Other Pacific Islander									
()White									
eal Party in Interest									
28) Name of Real Party in Interest of Applicant (If dif Applicant):	ferent from			29) FC	C Registration Nu	mber (FRN	l) of Real Par	ty in Int	erest:
ontact Information (If different from the Applicant)) Check here if same as Applicant.									
30) First Name:		MI:		st Name):				Suffix:
Jessica		J	- □	unk					
31) Company Name: AT&T Services, Inc.									
32) Attention To: NRC									
33) P.O. Box:	And	34) 5	Street A	ddress:					
	/Or			Akard \$	St, 20F				
35) City: Dallas					State: TX			Code: 202	
38) Telephone Number: (855)699-7073				39) Fax					
(855)099-7075 40) E-Mail Address:									
FCCMW@att.com									

R	Regulatory Status										
Γ	41) This filing is for au	uthorization to provide	or use the follow	ing type(s) of ra	dio service	offering (enter al	l that apply):				
	(<u>)C</u> ommon Carrier	r (<u>)N</u> on-Comn	non Carrier () <u>P</u> rivate, inte	rnal comm	unications () <u>B</u> roadcast	Services	()	Band M	anager
T	ype of Radio Service	•									
Γ	42) This filing is for au	uthorization to provide	the following typ	e(s) of radio ser	vice (choos	se all that apply):					
	(<u>)F</u> ixed	(<u>)M</u> obile	(<u>)R</u> a	diolocation	() <u>S</u> atellite (sound) () <u>B</u> roadcas	st Servic	es	
Γ	43) Does the Applicar	nt propose to provide	service interconn	ected to the pub	lic telepho	ne network?			() <u>Y</u> es	<u>N</u> o
	lien Ownership Que	, .			explaining	the circumstan	ces. In pre	paring the a	ittachm	ent, refe	er to
Γ	44) Is the Applicant a	foreign government o	r the representat	ive of any foreig	n governm	ent?			() <u>Y</u> es	<u>N</u> o
r	45) Is the Applicant a	n alien or the represe	ntative of an alier	1?					() <u>Y</u> es	<u>N</u> o
ľ	46) Is the Applicant a	corporation organized	under the laws	of any foreign go	overnment'	?			() <u>Y</u> es	<u>N</u> o
l	47) Is the Applicant a their representatives, foreign country?	•					,		() <u>Y</u> es	<u>N</u> o

owned	s the Applicant directly or indirectly controlled by any other corporation of which more than one-fourth of the capital stock () Yes No is of record or voted by aliens or their representatives, or by a foreign government or representative thereof, or by any ration organized under the laws of a foreign country?
48b) II	f the answer to 47 or 48a is 'Y' select one of the choices below.
	The Applicant is exempt from the provisions of Section 310(b).
	It is not necessary to file a petition for declaratory ruling if the Applicant includes in the attachment required by Item 47 or Item 48a a showing that the requested license(s) is exempt from the provisions of Section 310(b).
	The Applicant has received a declaratory ruling(s) approving its foreign ownership, and the application involves only the acquisition of additional spectrum for the provision of a wireless service in a geographic coverage area for which the Applicant has been previously authorized.
	If checked, include in the attachment required by Item 47 or Item 48a the citation(s) of the applicable declaratory ruling(s) by DA/FCC number, the FCC Record citation, if available, release date, and a statement that there has been no change in the foreign ownership of the Applicant since the issuance of its ruling.
	The Applicant: (i) has received a declaratory ruling(s) approving its foreign ownership, but is not able to make the certification specified immediately above; or (ii) is an "affiliate" of a Licensee or Lessee/Sublessee that received a declaratory ruling(s) under 47 CFR § 1.5000(a) and is relying on the affiliate's ruling for purposes of filing this application as permitted under the affiliate's ruling and 47 CFR § 1.5004(b)
	If checked, and if the Applicant received its declaratory ruling(s) on or after August 9, 2013, include in the attachment required by Item 47 or Item 48a the citation(s) of the Applicant's declaratory ruling(s) by DA/FCC number, the FCC Record citation, if available, release date, and a statement that the Applicant is in compliance with the terms and conditions of its ruling and with the Commission's Rules.
	If checked, and if the Applicant received its declaratory ruling(s) prior to August 9, 2013, include in the attachment required by Item 48a a copy of a petition for declaratory ruling filed contemporaneously with the Commission to extend the Applicant's existing ruling(s) to cover the same radio service(s) and geographic coverage area(s) involved in the application. Alternatively, the Applicant may request a new declaratory ruling pursuant to Section 1.5000(a) of the Commission's Rules, 47 CFR § 1.5000 (a). Petitions for declaratory ruling may be filed electronically on the Internet through the International Bureau Filing System (IBFS) (with a copy attached hereto).
	If checked, and if the Applicant is relying on an affiliate's ruling for purposes of filing this application, include in the attachment required by Item 47 or Item 48a the citation(s) of the applicable declaratory ruling(s) by DA/FCC number, the FCC Record citation, if available, release date, and a statement that the Applicant is in compliance with the terms and conditions of the named affiliate's ruling and with the Commission's Rules. The Applicant must also include a certification of compliance signed by the named affiliate or other qualified entity as specified in 47 CFR § 1.5004(b). See Main Form Instructions for Items 47 or 48a, as applicable.
	The Applicant has not received a declaratory ruling approving its foreign ownership and is requesting a declaratory ruling under 47 CFR § 1.5004(b) in a petition filed contemporaneously with the Commission.
	If checked, include in the attachment required by Item 47 or 48a a copy of the petition for declaratory ruling filed contemporaneously with the Commission pursuant to 47 CFR § 1.5004(b). Petitions for declaratory ruling may be filed electronically on the Internet through the International Bureau Filing System (IBFS) (with a copy attached hereto).

Basic Qualification Questions				
49) Has the Applicant or any party to this application had any FCC station authorization, license or construction permit revoked or had any application for an initial, modification or renewal of FCC station authorization, license, or construct permit denied by the Commission?	ion (() <u>Y</u> es	<u>N</u> o
50) Has the Applicant or any party to this application, or any party directly or indirectly controlling the Applicant, ever been convicted of a felony by any state or federal court?		() <u>Y</u> es	<u>N</u> o
51) Has any court finally adjudged the Applicant or any party directly or indirectly controlling the Applicant guilty of unlawfully monopolizing or attempting unlawfully to monopolize radio communication, directly or indirectly, through control of manufacture or sale of radio apparatus, exclusive traffic arrangement, or any other means or unfair methods of competition?		() <u>Y</u> es	<u>N</u> o
Note: If the answer to any of 49-51 is 'Y', attach an exhibit explaining the circumstances.				
Aeronautical Advisory Station (Unicom) Certification 52) () I certify that the station will be located on property of the airport to be served, and, in cases where the airport does not have, RCO, or FAA flight service station, that I have notified the owner of the airport and all aviation service organizations to within ten days prior to application.				
Broadband Radio Service and Educational Broadband Service Cable Cross-Ownership			12.5	
53a) Will the requested facilities be used to provide multichannel video programming service?		(<u>)Y</u> es	
53b) If the answer to question 53a is 'Y', does the Applicant operate, control or have an attributable interest (as defined in 47 CFR § 27.1202) in a cable television system whose franchise area is located within the geographic service area of the requested facilities?		(<u>)Y</u> es	<u>N</u> o
Note: If the answer to question 53b is 'Y', attach an exhibit explaining how the Applicant complies with 47 CFR § 27.1202 or justifying a waiver of that rule. If a waiver of the Commission Rule(s) is being requested, Item 11a must be answered 'Y'.				
Broadband Radio Service and Educational Broadband Service (Part 27)				
54) (For EBS only) Does the Applicant comply with the programming requirements contained in 47 CFR § 27.1203?	(,	<u>)Y</u> es	<u>N</u> o
Note: If the answer to item 54 is 'N', attach an exhibit explaining how the Applicant complies with 47 CFR § 27.1203 of the Commission's Rules or justifying a waiver of that rule. If a waiver of the Commission Rule(s) is being requested, Item 11a must answered 'Y'.	t be			
55) (For BRS and EBS) Does the Applicant comply with 47 CFR §§ 27.50, 27.55, and 27.1221?	-	() <u>Y</u> es	<u>N</u> o
Note: If the answer to item 55 is 'N', attach an exhibit justifying a waiver of that rule(s). If a waiver of the Commission Rule(s) is being requested, Item 11a must be answered 'Y'.	s			
For Applicants Who Participated in an Auction				
56) Is the Applicant a qualifying rural wireless partnership or a member of a qualifying rural wireless partnership?		() <u>Y</u> es	<u>N</u> o
Note: If the answer to item 56 is 'Y' , attach an exhibit listing all mombers of the qualifying rural wireless partnership, including FRN numbers.	their			
For Renewal Applicants				
57) Operation/Performance Requirement Certification				
[For a site-based license]: Applicant certifies that it is continuing to operate consistent with its most recently filed construction notification (or most recent authorization, if no construction notification was required).	() <u>Y</u> e:	s <u>N</u> o	
[For a geographic license, commercial service - licensee in its initial license term with an interim performance requirement]. Applicant certifies that it has met its interim performance requirement, that over the portion of the license term	() <u>Y</u> e:	s <u>N</u> o	
following the interim performance requirement, it continues to use its facilities to provide at least the level of service required by its interim performance requirement, it has met its final performance requirement, and it continues to use its facilities to provide at least the level of service required by its final performance requirement through the end of the license term.				
For a geographic license, commercial service - licensee in its initial license term with no interim performance requirement]: Applicant certifies that it has met its final performance requirement and it continues to use its facilities to provide at least the level of service required by its final performance requirement through the end of the license term. [Note: licensee must provide a showing demonstrating that the final performance requirement has been met, either separately in a timely application for notification of completion of construction, or as part of its renewal application, depending on the radio service.]	() <u>Y</u> e:	s <u>N</u> o	
[For a geographic license, commercial service - licensee in any subsequent term]: Applicant certifies that it continues to use its facilities to provide at least the level of service required by its final performance requirement through the end of any subsequent license terms.	() <u>Y</u> e:	s <u>N</u> o	
[For a geographic license, private systems - licensee in its initial license term with an interim performance requirement]: Applicant certifies that it has met its interim performance requirement, that over the portion of the license term following the interim performance requirement, it continues to use its facilities to further its private business or public interest/public safety communications needs at or above the level required to meet its interim performance requirement, it has met its final performance requirement, and it continues to use its facilities to provide at least the level of operation required by its final performance requirement through the end of the license term.	() <u>Y</u> e:	s <u>N</u> o	
For a geographic license, private systems - licensee in its initial license term with no interim performance requirement]: Applicant certifies that it has met its final performance requirement, it continues to use its facilities to further its private business or public interest/public safefy communications needs, and it continues to use its facilities to provide at least the level of operation required by its final performance requirement through the end of the license term. [Note: licensee must provide a showing demonstrating that the final performance requirement has been met, either separately in a timely application for notification of completion of construction, or as part of its renewal application, depending on the radio service.]	() <u>Y</u> e	s <u>N</u> o	

For a geographic license, private systems - licensee in any subsequent term]: Applicant certifies that it continues to use is facilities to further its private business or public interest/public safety communications needs at or above the level required to neet its final performance requirement through the end of any subsequent license terms.	() <u>Y</u> es <u>N</u> o
For a partitioned or disaggregated license without a performance requirement, for the first renewal application filed fter effective date of the rules]: Applicant certifies that the partitioned and/or disaggregated license that is the subject of this enewal application has no separate performance requirement and that this is the first renewal of this license filed subsequent to be effective date of the rules.	() <u>Y</u> es <u>N</u> o
For a partitioned or disaggregated license without a performance requirement, for any subsequent renewal filings]: pplicant certifies that it continues to use its facilities to provide service or to further the applicant's private business or public atterest/public safety needs.	() <u>Y</u> es <u>N</u> o
iscontinuance of Service Certification	
58) Applicant certifies that no permanent discontinuance of service or operation, as applicable, occurred during its current license term.	() <u>Y</u> es <u>N</u> o
Note: If the response to either item 57 or item 58 is 'N', attach an exhibit that demonstrates that over the course of the license term, the Applicant provided and continues to provide service to the public, or operated and continues to operate the license to meet the Applicant's private business or public interest/public safety communications needs. This exhibit must include a detailed description of the Applicant's provision of service or, when allowed under the relevant service rules or pursuant to waiver, use of the spectrum for private business or public interest/public safety communications needs, during the entire license period and address, as applicable: 1) the level and quality of service provided by the applicant (e.g., the population served, the area served, the number of subscribers, the services offered); (2) the date service commenced, whether service was ever interrupted, and the duration of any interruption or outage; (3) the extent to which service is provided to rural areas; (4) the extent to which service is provided to qualifying tribal land as defined in 47 CFR § 1.2110(e)(3)(i); and (5) any other factors associated with the level of service to the public. The licensee may note in its exhibit: 1) any grant(s) of waiver or extension of a performance deadline or license renewal subject to meeting a performance requirement; or 2) if the final performance deadline and/or expiration date for the license accelerated because the licensee did not meet an interim performance requirement.	
egulatory Compliance Certification [same for all]	() <u>Y</u> es <u>N</u> o
egulatory Compliance Certification [same for all] 59) Applicant certifies that it has substantially complied with all applicable FCC rules, policies, and the Communications Act of 1934, as amended.	

- 1) The Applicant waives any claim to the use of any particular frequency or of the electromagnetic spectrum as against the regulatory power of the United States because of the previous use of the same, whether by license or otherwise, and requests an authorization in accordance with this application.
- 2) The Applicant certifies that grant of this application would not cause the Applicant to be in violation of any pertinent cross-ownership or attribution rules.*

 *If the Applicant has sought a waiver of any such rule in connection with this application, it may make this certification subject to the outcome of the waiver request.
- 3) The Applicant certifies that all statements made in this application and in the exhibits, attachments, or documents incorporated by reference are material, are part of this application, and are true, complete, correct, and made in good faith.
- 4) The Applicant certifies that neither the Applicant nor any other party to the application is subject to a denial of Federal benefits pursuant to § 5301 of the Anti-Drug Abuse Act of 1988, 21 U.S.C. § 862, because of a conviction for possession or distribution of a controlled substance. This certification does not apply to applications filed in services exempted under § 1.2002(c) of the rules, 47 CFR § 1.2002(c). See 47 CFR § 1.2002(b) for the definition of "party to the application" as used in this certification.
- 5) The Applicant certifies that it either (1) has current required ownership data on file with the Commission, (2) is filing updated ownership data simultaneously with this application, or (3) is not required to file ownership data under the Commission's Rules.
- 6) The Applicant certifies that the facilities, operations, and transmitters for which this authorization is hereby requested are either: (1) categorically excluded from routine environmental evaluation for RF exposure as set forth in 47 CFR § 1.1307(b); or, (2) have been found not to cause human exposure to levels of radiofrequency radiation in excess of the limits specified in 47 CFR §§ 1.1310 and 2.1093; or, (3) are the subject of one or more Environmental Assessments filed with the Commission.
- 7) The Applicant certifies that it has reviewed the appropriate Commission Rules defining eligibility to hold the requested license(s) and is eligible to hold the requested license(s).
- 8) The Applicant certifies that it is not in default on any payment for Commission licenses and that it is not delinquent on any non-tax debt owed to any federal agency.
- The Applicant certifies that the Applicant and all of the related individuals and entities required to be disclosed on this application and FCC Form 602 (FCC Ownership Disclosure Information for the Wireless Telecommunications Services) are not person(s) who have been, for reasons of national security, barred by any agency of the Federal Government from bidding on a contract, participating in an auction, or receiving a grant. This certification applies only to applications for licenses for spectrum that is required by Sections 6103, 6401-6403 of the Middle Class Tax Relief and Job Creation Act of 2012, codified at 47 U.S.C. §§ 309, 1413, 1451-1452, to be assigned by a system of competitive bidding under 47 U.S.C. § 309(j).

Signature 60)Typed or Printed Name of Party Authorized to Sign First Name: MI: Last Name:

First Name:	MI:	Last Name:	Suffix:				
Jessica		Dunk					
61) Title: Assistant Secretary - Compliance							
Signature:			62) Date:				
Jessica Dunk			01/23/2024				
FAILURE TO SIGN THIS APPLICATION MAY RESULT IN DISMISSAL OF THE APPLICATION AND FORFEITURE OF ANY FEES PAID.							

Upon grant of this license application, the Licensee may be subject to certain construction or coverage requirements. Failure to meet the construction or coverage requirements will result in termination of the license. Consult appropriate FCC regulations to determine the construction or coverage requirements that apply to the type of license requested in this application.

REFERENCE COPY

This is not an official FCC license. It is a record of public information contained in the FCC's licensing database on the date that this reference copy was generated. In cases where FCC rules require the presentation, posting, or display of an FCC license, this document may not be used in place of an official FCC license.



Federal Communications Commission Wireless Telecommunications Bureau

RADIO STATION AUTHORIZATION

LICENSEE: NEW CINGULAR WIRELESS PCS, LLC

ATTN: NATIONAL REGULATORY COMPLIANCE NEW CINGULAR WIRELESS PCS, LLC 208 S AKARD ST, 20F DALLAS, TX 75202

Call Sigu KNLH415	File Number
Radio	Service
CW - PCS	Broadband

FCC Registration Number (FRN): 0003291192

Grant Date 04-10-2017	Effective Date 01-24-2024	Expiration Date 04-28-2027	Priut Date
Market Number BTA314	Chan	nel Block E	Sub-Market Designator 0
		t Name ille, TN	
st Build-out Date 04-28-2002	2nd Build-out Date	3rd Build-out Date	4th Build-out Date

Waivers/Conditions:

This authorization is subject to the condition that, in the event that systems using the same frequencies as granted herein are authorized in an adjacent foreign territory (Canada/United States), future coordination of any base station transmitters within 72 km (45 miles) of the United States/Canada border shall be required to eliminate any harmful interference to operations in the adjacent foreign territory and to ensure continuance of equal access to the frequencies by both countries.

This authorization is subject to the condition that the remaining balance of the winning bid amount will be paid in accordance with Part 1 of the Commission's rules, 47 C.F.R. Part 1.

Conditions:

Pursuant to §309(h) of the Communications Act of 1934, as amended, 47 U.S.C. §309(h), this license is subject to the following conditions: This license shall not vest in the licensee any right to operate the station nor any right in the use of the frequencies designated in the license beyond the term thereof nor in any other manner than authorized herein. Neither the license nor the right granted thereunder shall be assigned or otherwise transferred in violation of the Communications Act of 1934, as amended. See 47 U.S.C. § 310(d). This license is subject in terms to the right of use or control conferred by §706 of the Communications Act of 1934, as amended. See 47 U.S.C. §606.

This license may not authorize operation throughout the entire geographic area or spectrum identified on the hardcopy version. To view the specific geographic area and spectrum authorized by this license, refer to the Spectrum and Market Area information under the Market Tab of the license record in the Universal Licensing System (ULS). To view the license record, go to the ULS homepage at http://wireless.fcc.gov/uls/index.htm?job=home and select "License Search". Follow the instructions on how to search for license information.

Call Sign: KNLH415 File Number: Print Date:

700 MHz Relicensed Area Information:

Market Name Buildout Deadline Buildout Notification Status

Submitted: 01/23/2024 at 17:43:02

File Number: 0010873311

FCC 601

FCC Application for Radio Service Authorization: Wireless Telecommunications Bureau Main Form **Public Safety and Homeland Security Bureau**

Approved by OMB

3060 - 0798

See instructions for public burden estimate

1)	Radio Service Code:	1a) Existing Radio Service Code:		
	cw			
Gen	eral Information			
2)	(Select only one) (AU) NE - New RO - Renewal Only MD - Modification RM - Renewal/Modi AM - Amendment CA - Cancellation of			
3a)	If this application is for a Demonstration Licens atlach the required exhibit as described in the			(N) <u>M S N/A</u>
3b)	If this application is for Special Temporary Au Refer to Rule 1.915 for an explanation of situs		ter 'Y'; otherwise enter 'N'.	(<u>)Y</u> es <u>N</u> o
4)	If this application is for an Amendment or Witt currently on file with the FCC.	thdrawal, enter the file number of the pend	ling application	File Number
5)	If this application is for a Modification, Renew or Administrative Update, enter the call sign of If this is a request for Registered Location/Lin	of the existing FCC license.	· · ·	Call Sign KNLH415
6a)	If this application is for a New, Amendment, F authorization expiration date (this item is option		nter the requested	MM DD
6b)	If this application is for a Renewal Only or Re is the license used to provide service to custo purposes or to meet the licensee's public interest.	omers (C), or is the license used for privat	e business (internal)	(<u>)C P</u>
7) Is	this application "major" as defined in § 1.929 of radio service rules found in Parts 22 and 90 certain site-specific applications. See the inst	0 of the Commission's Rules? (NOTE: The	nis question only applies to	(<u>)Y</u> es <u>N</u> o
8)	Are attachments (other than associated sched	dules) being filed with this application?		(<u>)Y</u> es <u>N</u> o
Fees	, Waivers, and Exemptions			
	s the Applicant exempt from FCC application for	fees?		(N <u>)Y</u> es <u>N</u> o
10)	Is the Applicant exempt from FCC regulatory t	fees?		(N <u>)Y</u> es <u>N</u> o
	Does this application include a request for a V Rule(s)? If "Yes', attach an exhibit providing or circumstances.	rule number(s) and explaining		(N) <u>Y</u> es <u>N</u> o
12)	Are the frequencies or parameters requested previously approved by waiver, or functional		vileges,	(<u>)Y</u> es <u>N</u> o

Applicant Information										
13) FCC Registration Number (FRN):										
0003291192										
14) Applicant/Licensee Legal Entity Type: (Select Ond ()Individual ()Unincorporated Association		st ()Gov	/emr	ment Entity	()Corpora	ation	(X)Limited	Liability	Company
()General Partnership ()Limited Partners	hip ()L	imited	Liabilit	γ Ρε	artnership	()Consort	tium			
, ,	,			,		,,,,,,,,,,,,,,,,,,,,,,,,,,,,,,,,,,,,,,,				
() Other:									1 (W N-
15) If the Licensee name is being updated, is the updated and for which proper Commission approvements.	late a resu Mai has no	ılt from t been	the sa	ile (d ved	or transfer or proper	of control) of the notification not	e licens t provid	se(s) to ded?	() <u>Y</u> es <u>N</u> o
16) First Name (if individual):		MI:	Last N	Vam	e:				Suffix	·- ·-
17) Legal Entity Name (if other than individual):										
New Cingular Wireless PCS, LLC										
18) Attention To:										
National Regulatory Compliance										
19) P.O. Box:	And/Or	20)	Street	Add	ress:					
			208 S	Ak	ard St, 2	0F				
21) City:						22) State:		23) Zip Coo	de:	
Dallas						TX		75202		
24) Telephone Number:				25) Fax:					
(855)699-7073					(214)74	6-6410				
26) E-Mail Address:										
FCCMW@att.com										
27) Demographics (Optional)										
Race:	Ethnie						Gen			
()American Indian or Alaska Native)Hispar	nic or L	_atın	10		1)Male		
()Asian	())Not Hi	ispanic	: or L	_atino		()Female		
()Black or African-American										
()Native Hawaiian or Other Pacific Islander										
()White										
eal Party in Interest										
28) Name of Real Party in Interest of Applicant (If diff Applicant):	erent from			29) FCC Reg	gistration Numb	er (FRN	l) of Real Par	rty in Int	erest:
ontact Information (If different from the Applicant)) Check here if same as Applicant.										
30) First Name:		MI:	Lá	ast N	Name:					Suffix:
Jessica		J	0	Dun	k					
31) Company Name: AT&T Services, Inc.										
32) Attention To:										
33) P.O. Box:	And	34) S	Street A	Addr	ess:					
· · · · · · · · · · · · · · · · · · ·	/Or				rd S t, 20	F				
35) City:				\neg	36) State			37) Zij	p Code:	
Dallas					TX				202	
38) Telephone Number: (855)699-7073				39)	Fax: (214)740	6-6410				
40) E-Mail Address: FCCMW@att.com					· · · · · · · · · · · · · · · · · · ·					

Re	gulatory Status	3												
4	1) This filing is fo	or authoriz	ation to provide	or use the f	ollowii	ng type(s) of	radio servic	e offering (e	nter all th	nat apply):				
(<u>)C</u> ommon Ca	arrier () <u>N</u> on-Comm	on Carrier	() <u>P</u> rivate, in	iternal comm	nunications	()	<u>Broadcast</u>	Services	() <u>B</u> and <u>N</u>	anager
Туј	pe of Radio Sei	rvice												
42	2) This filing is fo	or authoriz	ation to provide	the following	g type	(s) of radio s	ervice (choo	se all that a	pply):					
(<u>)F</u> ixed	(<u>)M</u> obile	(<u>)R</u> ad	liolocation	() <u>S</u> atellite (sound)	() <u>B</u> roadca	st Servi	ces	
43	3) Does the App	olicant prop	ose to provide s	ervice inter	conne	cted to the p	ublic telepho	ne network	?			{) <u>Y</u> es	<u>N</u> o
			(If any answer				nt explainin	g the circu	mstance	es. In pre	paring the	attachn	nent, ref	er to
44	4) Is the Applica	int a foreig	n government or	the represe	entativ	e of any fore	eign governn	nent?				() <u>Y</u> es	<u>N</u> o
43	5) Is the Applica	int an alier	or the represen	tative of an	alien?	,						() <u>Y</u> es	<u>N</u> o
46	6) Is the Applica	int a corpo	ration organized	under the l	aws o	f any foreign	government	?				{) <u>Y</u> es	<u>N</u> o
th			ration of which n a foreign govern							-		() <u>Y</u> e:	<u> М</u> о

wned	s the Applicant directly or indirectly controlled by any other corporation of which more than one-fourth of the capital stock () Yes No is of record or voted by aliens or their representatives, or by a foreign government or representative thereof, or by any ration organized under the laws of a foreign country?
48b) I	f the answer to 47 or 48a is 'Y' select one of the choices below.
	The Applicant is exempt from the provisions of Section 310(b).
	It is not necessary to file a petition for declaratory ruling if the Applicant includes in the attachment required by Item 47 or Item 48a a showing that the requested license(s) is exempt from the provisions of Section 310(b).
	The Applicant has received a declaratory ruling(s) approving its foreign ownership, and the application involves only the acquisition of additional spectrum for the provision of a wireless service in a geographic coverage area for which the Applicant has been previously authorized.
	If checked, include in the attachment required by Item 47 or Item 48a the citation(s) of the applicable declaratory ruling(s) by DA/FCC number, the FCC Record citation, if available, release date, and a statement that there has been no change in the foreign ownership of the Applicant since the issuance of its ruling.
	The Applicant: (i) has received a declaratory ruling(s) approving its foreign ownership, but is not able to make the certification specified immediately above; or (ii) is an "affiliate" of a Licensee or Lessee/Sublessee that received a declaratory ruling(s) under 47 CFR § 1.5000(a) and is relying on the affiliate's ruling for purposes of filing this application as permitted under the affiliate's ruling and 47 CFR § 1.5004(b)
	If checked, and if the Applicant received its declaratory ruling(s) on or after August 9, 2013, include in the attachment required by Item 47 or Item 48a the citation(s) of the Applicant's declaratory ruling(s) by DA/FCC number, the FCC Record citation, if available, release date, and a statement that the Applicant is in compliance with the terms and conditions of its ruling and with the Commission's Rules.
	If checked, and if the Applicant received its declaratory ruling(s) prior to August 9, 2013, include in the attachment required by Item 48a a copy of a petition for declaratory ruling filed contemporaneously with the Commission to extend the Applicant's existing ruling(s) to cover the same radio service(s) and geographic coverage area(s) involved in the application. Alternatively, the Applicant may request a new declaratory ruling pursuant to Section 1.5000(a) of the Commission's Rules, 47 CFR § 1.5000 (a). Petitions for declaratory ruling may be filed electronically on the Internet through the International Bureau Filing System (IBFS) (with a copy attached hereto).
	If checked, and if the Applicant is relying on an affiliate's ruling for purposes of filing this application, include in the attachment required by Item 47 or Item 48a the citation(s) of the applicable declaratory ruling(s) by DA/FCC number, the FCC Record citation, if available, release date, and a statement that the Applicant is in compliance with the terms and conditions of the named affiliate's ruling and with the Commission's Rules. The Applicant must also include a certification of compliance signed by the named affiliate or other qualified entity as specified in 47 CFR § 1.5004(b). See Main Form Instructions for Items 47 or 48a, as applicable.
	The Applicant has not received a declaratory ruling approving its foreign ownership and is requesting a declaratory ruling under 47 CFR § 1.5004(b) in a petition filed contemporaneously with the Commission.
	If checked, include in the attachment required by Item 47 or 48a a copy of the petition for declaratory ruling filed contemporaneously with the Commission pursuant to 47 CFR § 1.5004(b). Petitions for declaratory ruling may be filed electronically on the Internet through the International Bureau Filing System (IBFS) (with a copy attached hereto).

Basic Qualification Questions			
49) Has the Applicant or any party to this application had any FCC station authorization, license or construction permit revoked or had any application for an initial, modification or renewal of FCC station authorization, license, or construction permit denied by the Commission?	on () <u>Y</u> es	<u>N</u> o
50) Has the Applicant or any party to this application, or any party directly or indirectly controlling the Applicant, ever been convicted of a felony by any state or federal court?	(<u>)Y</u> es	<u>N</u> o
51) Has any court finally adjudged the Applicant or any party directly or indirectly controlling the Applicant guilty of unlawfully monopolizing or attempting unlawfully to monopolize radio communication, directly or indirectly, through control of manufacture or sale of radio apparatus, exclusive traffic arrangement, or any other means or unfair methods of competition?	() <u>Y</u> es	<u>N</u> o
Note: If the answer to any of 49-51 is 'Y', attach an exhibit explaining the circumstances.			
Aeronautical Advisory Station (Unicom) Certification 52) () I certify that the station will be located on property of the airport to be served, and, in cases where the airport does not be tower, RCO, or FAA flight service station, that I have notified the owner of the airport and all aviation service organizations located within ten days prior to application.			
Broadband Radio Service and Educational Broadband Service Cable Cross-Ownership 53a) Will the requested facilities be used to provide multichannel video programming service?) Y es	No
	(7—	
53b) If the answer to question 53a is "Y", does the Applicant operate, control or have an attributable interest (as defined in 47 CFR § 27.1202) in a cable television system whose franchise area is located within the geographic service area of the requested facilities?	(<u>)Y</u> es	<u>N</u> O
Note: If the answer to question 53b is 'Y', attach an exhibit explaining how the Applicant complies with 47 CFR § 27.1202 or justifying a waiver of that rule. If a waiver of the Commission Rule(s) is being requested, Item 11a must be answered 'Y'.			
Broadband Radio Service and Educational Broadband Service (Part 27)			
54) (For EBS only) Does the Applicant comply with the programming requirements contained in 47 CFR § 27.1203?	() <u>Y</u> es	<u>N</u> o
Note: If the answer to item 54 is 'N', attach an exhibit explaining how the Applicant complies with 47 CFR § 27.1203 of the Commission's Rules or justifying a waiver of that rule. If a waiver of the Commission Rule(s) is being requested, Item 11a must answered 'Y'.	be		
55) (For BRS and EBS) Does the Applicant comply with 47 CFR §§ 27.50, 27.55, and 27.1221?	() <u>Y</u> es	<u>N</u> o
Note: If the answer to item 55 is 'N', attach an exhibit justifying a waiver of that rule(s). If a waiver of the Commission Rule(s) is being requested, Item 11a must be answered 'Y'.	>		
For Applicants Who Participated in an Auction			
56) Is the Applicant a qualifying rural wireless partnership or a member of a qualifying rural wireless partnership?	() <u>Y</u> es	<u>N</u> o
Note: If the answer to item 56 is 'Y', attach an exhibit listing all mombers of the qualifying rural wireless partnership, including the FRN numbers.	:heir		
For Renewal Applicants			
_57) Operation/Performance Requirement Certification			
[For a site-based license]: Applicant certifies that it is continuing to operate consistent with its most recently filed construction notification (or most recent authorization, if no construction notification was required).	()	<u>Y</u> es <u>N</u> o	
[For a geographic license, commercial service - licensee in its initial license term with an interim performance requirement]: Applicant certifies that it has met its interim performance requirement, that over the portion of the license term	()	<u>Y</u> es <u>N</u> o	
following the interim performance requirement, it continues to use its facilities to provide at least the level of service required by its interim performance requirement, it has met its final performance requirement, and it continues to use its facilities to provide at least the level of service required by its final performance requirement through the end of the license term.			
For a geographic license, commercial service - licensee in its initial license term with no interim performance requirement]: Applicant certifies that it has met its final performance requirement and it continues to use its facilities to provide at least the level of service required by its final performance requirement through the end of the license term. [Note: licensee must provide a showing demonstrating that the final performance requirement has been met, either separately in a timely application for notification of completion of construction, or as part of its renewal application, depending on the radio service.]	()	<u>Y</u> es <u>N</u> o	
[For a geographic license, commercial service - licensee in any subsequent term]: Applicant certifies that it continues to use its facilities to provide at least the level of service required by its final performance requirement through the end of any subsequent license terms.	()	Yes No	
[For a geographic license, private systems - licensee in its initial license term with an interim performance requirement]: Applicant certifies that it has met its interim performance requirement, that over the portion of the license term following the interim performance requirement, it continues to use its facilities to further its private business or public interest/public safety communications needs at or above the level required to meet its interim performance requirement, it has met its final performance requirement, and it continues to use its facilities to provide at least the level of operation required by its final performance requirement through the end of the license term.	()	<u>Y</u> es <u>N</u> o	
For a geographic license, private systems - licensee in its initial license term with no interim performance requirement]: Applicant certifies that it has met its final performance requirement, it continues to use its facilities to further its private business or public interest/public safefy communications needs, and it continues to use its facilities to provide at least the level of operation required by its final performance requirement through the end of the license term. [Note: licensee must provide a showing demonstrating that the final performance requirement has been met, either separately in a timely application for notification of completion of construction, or as part of its renewal application, depending on the radio service.]	()	<u>Y</u> es <u>N</u> o	

For a geographic license, private systems - licensee in any subsequent term]: Applicant certifies that it continues to use s facilities to further its private business or public interest/public safety communications needs at or above the level required to neet its final performance requirement through the end of any subsequent license terms.	() <u>Y</u> es <u>N</u> o
For a partitioned or disaggregated license without a performance requirement, for the first renewal application filed fter effective date of the rules]: Applicant certifies that the partitioned and/or disaggregated license that is the subject of this enewal application has no separate performance requirement and that this is the first renewal of this license filed subsequent to be effective date of the rules.	() <u>Y</u> es <u>N</u> o
For a partitioned or disaggregated license without a performance requirement, for any subsequent renewal filings]: pplicant certifies that it continues to use its facilities to provide service or to further the applicant's private business or public nterest/public safety needs.	() <u>Y</u> es <u>N</u> o
discontinuance of Service Certification	
58) Applicant certifies that no permanent discontinuance of service or operation, as applicable, occurred during its current license term.	() <u>Y</u> es <u>N</u> o
Note: If the response to either item 57 or item 58 is 'N', attach an exhibit that demonstrates that over the course of the license term, the Applicant provided and continues to provide service to the public, or operated and continues to operate the license to meet the Applicant's private business or public interest/public safety communications needs. This exhibit must include a detailed description of the Applicant's provision of service or, when allowed under the relevant service rules or pursuant to waiver, use of the spectrum for private business or public interest/public safety communications needs, during the entire license period and address, as applicable: 1) the level and quality of service provided by the applicant (e.g., the population served, the area served, the number of subscribers, the services offered); (2) the date service commenced, whether service was ever interrupted, and the duration of any interruption or outage; (3) the extent to which service is provided to rural areas; (4) the extent to which service is provided to qualifying tribal land as defined in 47 CFR § 1.2110(e)(3)(i); and (5) any other factors associated with the level of service to the public. The licensee may note in its exhibit: 1) any grant(s) of waiver or extension of a performance deadline or license renewal subject to meeting a performance requirement; or 2) if the final performance deadline and/or expiration date for the license accelerated because the licensee did not meet an interim performance requirement.	
egulatory Compliance Certification [same for all]	() <u>Y</u> es <u>N</u> o
tegulatory Compliance Certification [same for all] 59) Applicant certifies that it has substantially complied with all applicable FCC rules, policies, and the Communications Act of 1934, as amended.	

- 1) The Applicant waives any claim to the use of any particular frequency or of the electromagnetic spectrum as against the regulatory power of the United States because of the previous use of the same, whether by license or otherwise, and requests an authorization in accordance with this application.
- 2) The Applicant certifies that grant of this application would not cause the Applicant to be in violation of any pertinent cross-ownership or attribution rules.*

 *If the Applicant has sought a waiver of any such rule in connection with this application, it may make this certification subject to the outcome of the waiver request.
- 3) The Applicant certifies that all statements made in this application and in the exhibits, attachments, or documents incorporated by reference are material, are part of this application, and are true, complete, correct, and made in good faith.
- 4) The Applicant certifies that neither the Applicant nor any other party to the application is subject to a denial of Federal benefits pursuant to § 5301 of the Anti-Drug Abuse Act of 1988, 21 U.S.C. § 862, because of a conviction for possession or distribution of a controlled substance. This certification does not apply to applications filed in services exempted under § 1.2002(c) of the rules, 47 CFR § 1.2002(c). See 47 CFR § 1.2002(b) for the definition of "party to the application" as used in this certification.
- 5) The Applicant certifies that it either (1) has current required ownership data on file with the Commission, (2) is filing updated ownership data simultaneously with this application, or (3) is not required to file ownership data under the Commission's Rules.
- 6) The Applicant certifies that the facilities, operations, and transmitters for which this authorization is hereby requested are either: (1) categorically excluded from routine environmental evaluation for RF exposure as set forth in 47 CFR § 1.1307(b); or, (2) have been found not to cause human exposure to levels of radiofrequency radiation in excess of the limits specified in 47 CFR §§ 1.1310 and 2.1093; or, (3) are the subject of one or more Environmental Assessments filed with the Commission.
- 7) The Applicant certifies that it has reviewed the appropriate Commission Rules defining eligibility to hold the requested license(s) and is eligible to hold the requested license(s).
- 8) The Applicant certifies that it is not in default on any payment for Commission licenses and that it is not delinquent on any non-tax debt owed to any federal agency.
- The Applicant certifies that the Applicant and all of the related individuals and entities required to be disclosed on this application and FCC Form 602 (FCC Ownership Disclosure Information for the Wireless Telecommunications Services) are not person(s) who have been, for reasons of national security, barred by any agency of the Federal Government from bidding on a contract, participating in an auction, or receiving a grant. This certification applies only to applications for licenses for spectrum that is required by Sections 6103, 6401-6403 of the Middle Class Tax Relief and Job Creation Act of 2012, codified at 47 U.S.C. §§ 309, 1413, 1451-1452, to be assigned by a system of competitive bidding under 47 U.S.C. § 309(j).

Signature 60)Typed or Printed Name of Party Authorized to Sign First Name: MI: Last Name:

First Name:	MI:	Last Name:	Suffix:
Jessica		Dunk	
61) Title: Assistant Secretary - Compliance			
Signature:			62) Date:
Jessica Dunk			01/23/2024
FAILURE TO SIGN THIS APPLICATION MAY RESULT IN D	ISMISSAL	OF THE APPLICATION AND FORFEITURE OF	ANY FEES PAID.

Upon grant of this license application, the Licensee may be subject to certain construction or coverage requirements. Failure to meet the construction or coverage requirements will result in termination of the license. Consult appropriate FCC regulations to determine the construction or coverage requirements that apply to the type of license requested in this application.

Submitted: 01/22/2024 at 14:43:18

File Number: 0010867953

FCC 601 Main Form

FCC Application for Radio Service Authorization: Wireless Telecommunications Bureau Public Safety and Homeland Security Bureau

Approved by OMB

3060 - 0798

1)	Radio Service Code:		1a) Existing Radio	Service Code:			
	CW						
	eral Information						
2)	MD - Modification RM	- Renewal Only I - Renewal/Modificati - Cancellation of Lice	ion WD - Withdra	Arative Update swal of Application red Location/Link		ired Notifications ests for Extension	of Time
3a)	If this application is for a Dem attach the required exhibit a					and (N	I) <u>M S N/A</u>
3b)	If this application is for Spec Refer to Rule 1.915 for an ex				'Y'; otherwise ent	er 'N'. () <u>Y</u> es <u>N</u> o
4)	If this application is for an Arcurrently on file with the FCC	mendment or Withdra C.	wal, enter the file n	umber of the pending	g application	F	ile Number
5)	If this application is for a Mo or Administrative Update, er If this is a request for Registr	iter the call sign of the	e existing FCC licer	se.		к	Call Sign NLH415
6a)	If this application is for a New authorization expiration date			al/Modification, ente	r the requested	М	M DD
6b)	If this application is for a Reis the license used to provid purposes or to meet the lice	e service to customer	s (C), or is the licer	se used for private b	usiness (internal)) <u>C</u> <u>P</u>
7) Is	this application "major" as del radio service rules found in certain site-specific applicati	Parts 22 and 90 of t	the Commission's F	Rules? (NOTE: This	question only app	olicable (olies to) <u>Y</u> es <u>N</u> o
8)	Are attachments (other than a	associated schedules	being filed with thi	s application?		() <u>Y</u> es <u>N</u> o
Fees	, Waivers, and Exemptions						_
	s the Applicant exempt from F	FCC application fees?				(N <u>)Y</u> es <u>N</u> o
10)	Is the Applicant exempt from	FCC regulatory fees	?			(N <u>)Y</u> es <u>N</u> o
	Does this application include Rule(s)? If 'Yes', attach an e circumstances.	exhibit providing rule	number(s) and expl	aining		(N <u>)Y</u> es <u>N</u> o
12)	Are the frequencies or param previously approved by wai	neters requested in th ver, or functionally int	is filing covered by egrated with an exi	grandfathered privile sting station?	ges,	(<u>)Y</u> es <u>N</u> o

Applicant Information										
13) FCC Registration Number (FRN):										
0003291192										
14) Applicant/Licensee Legal Entity Type: (Select One ()Individual ()Unincorporated Association		st ()Gov	emr	nent Entity	()Corpora	ation	(X)Limited	Liability	Company
()General Partnership ()Limited Partnersh	nip ()L	.imited	Liability	у Ра	ırtnership	()Consort	ium			
					·					
() Other:									1 4	227
15) If the Licensee name is being updated, is the updated and for which proper Commission approve	ate a resu al has no	ılt from t been	the sa receiv	le (d red	or transfer or proper	of control) of the notification not	e licens : provid	se(s) to ded?	(<u>)Y</u> es <u>N</u> o
16) First Name (if individual):		MI:	Last N	lame	e:				Suffix	:
17) Legal Entity Name (if other than individual):										
New Cingular Wireless PCS, LLC										
18) Attention To:										
National Regulatory Compliance										
19) P.O. Box:	And/Or	20)	Street /	Add	ress:					
,			208 S	Ak	ard St, 2)F				
21) City:						22) State:		23) Zip Coo	de:	
Dallas						TX		75202		
24) Telephone Number:				25	b) Fax:	17.		10202		
				-	(214)74	6-6410				
(855)699-7073 26) E-Mail Address:				<u> </u>	(21-1)/-	0-0-1-10				
FCCMW@att.com										
100/11/02/11/02/11				—						
27) Demographics (Optional)										
Race: ()American Indian or Alaska Native	Ethnie		nic or L	atin	0		Gen	der:)Male		
/ /American malan of Alaska Native	- '	л пэраі	IIIC OI L	,catiii i	O		1'	·		
()Asian	())Not Hi	ispanic	oΓL	_atino		()Female		
()Black or African-American										
()Native Hawaiian or Other Pacific Islander										
()White										
eal Party in Interest										
28) Name of Real Party in Interest of Applicant (If differ Applicant):	erent from			29) FCC Reg	istration Numb	er (FRN	l) of Real Pa	rty in Int	erest:
Content Information /If different from the Applica-IA										
contact Information (If different from the Applicant)) Check here if same as Applicant.										
30) First Name:		MI:			lame:					Suffix:
Cecil		J	l N	lati	new					
31) Company Name: AT&T Services, Inc.										
32) Attention To: FCC Group										
33) P.O. Box:	And	34) 9	Street A	ddr	ess:					
,	/Or				ard St. 20	F				
35) City:				\neg	36) State			37) 7ii	p Code:	
Dallas					TX				202	
38) Telephone Number: (855)699-7073				39)	Fax: (214)740	5-6410				
40) E-Mail Address: FCCMW@att.com					· ·					

Re	gulatory Status	3												
4	1) This filing is fo	or authoriz	ation to provide	or use the f	ollowii	ng type(s) of	radio servic	e offering (e	nter all th	nat apply):				
(<u>)C</u> ommon Ca	arrier () <u>N</u> on-Comm	on Carrier	() <u>P</u> rivate, in	iternal comm	nunications	()	<u>Broadcast</u>	Services	() <u>B</u> and <u>N</u>	anager
Туј	pe of Radio Sei	rvice												
42	2) This filing is fo	or authoriz	ation to provide	the following	g type	(s) of radio s	ervice (choo	se all that a	pply):					
(<u>)F</u> ixed	(<u>)M</u> obile	(<u>)R</u> ad	liolocation	() <u>S</u> atellite (sound)	() <u>B</u> roadca	st Servi	ces	
43	3) Does the App	olicant prop	ose to provide s	ervice inter	conne	cted to the p	ublic telepho	ne network	?			{) <u>Y</u> es	<u>N</u> o
			(If any answer				nt explainin	g the circu	mstance	es. In pre	paring the	attachn	nent, ref	er to
44	4) Is the Applica	int a foreig	n government or	the represe	entativ	e of any fore	eign governn	nent?				() <u>Y</u> es	<u>N</u> o
43	5) Is the Applica	int an alier	or the represen	tative of an	alien?	,						() <u>Y</u> es	<u>N</u> o
46	6) Is the Applica	int a corpo	ration organized	under the l	aws o	f any foreign	government	?				{) <u>Y</u> es	<u>N</u> o
th			ration of which n a foreign govern							-		() <u>Y</u> e:	<u> М</u> о

wned	s the Applicant directly or indirectly controlled by any other corporation of which more than one-fourth of the capital stock () Yes No is of record or voted by aliens or their representatives, or by a foreign government or representative thereof, or by any ration organized under the laws of a foreign country?
48b) I	f the answer to 47 or 48a is 'Y' select one of the choices below.
	The Applicant is exempt from the provisions of Section 310(b).
	It is not necessary to file a petition for declaratory ruling if the Applicant includes in the attachment required by Item 47 or Item 48a a showing that the requested license(s) is exempt from the provisions of Section 310(b).
	The Applicant has received a declaratory ruling(s) approving its foreign ownership, and the application involves only the acquisition of additional spectrum for the provision of a wireless service in a geographic coverage area for which the Applicant has been previously authorized.
	If checked, include in the attachment required by Item 47 or Item 48a the citation(s) of the applicable declaratory ruling(s) by DA/FCC number, the FCC Record citation, if available, release date, and a statement that there has been no change in the foreign ownership of the Applicant since the issuance of its ruling.
	The Applicant: (i) has received a declaratory ruling(s) approving its foreign ownership, but is not able to make the certification specified immediately above; or (ii) is an "affiliate" of a Licensee or Lessee/Sublessee that received a declaratory ruling(s) under 47 CFR § 1.5000(a) and is relying on the affiliate's ruling for purposes of filing this application as permitted under the affiliate's ruling and 47 CFR § 1.5004(b)
	If checked, and if the Applicant received its declaratory ruling(s) on or after August 9, 2013, include in the attachment required by Item 47 or Item 48a the citation(s) of the Applicant's declaratory ruling(s) by DA/FCC number, the FCC Record citation, if available, release date, and a statement that the Applicant is in compliance with the terms and conditions of its ruling and with the Commission's Rules.
	If checked, and if the Applicant received its declaratory ruling(s) prior to August 9, 2013, include in the attachment required by Item 48a a copy of a petition for declaratory ruling filed contemporaneously with the Commission to extend the Applicant's existing ruling(s) to cover the same radio service(s) and geographic coverage area(s) involved in the application. Alternatively, the Applicant may request a new declaratory ruling pursuant to Section 1.5000(a) of the Commission's Rules, 47 CFR § 1.5000 (a). Petitions for declaratory ruling may be filed electronically on the Internet through the International Bureau Filing System (IBFS) (with a copy attached hereto).
	If checked, and if the Applicant is relying on an affiliate's ruling for purposes of filing this application, include in the attachment required by Item 47 or Item 48a the citation(s) of the applicable declaratory ruling(s) by DA/FCC number, the FCC Record citation, if available, release date, and a statement that the Applicant is in compliance with the terms and conditions of the named affiliate's ruling and with the Commission's Rules. The Applicant must also include a certification of compliance signed by the named affiliate or other qualified entity as specified in 47 CFR § 1.5004(b). See Main Form Instructions for Items 47 or 48a, as applicable.
	The Applicant has not received a declaratory ruling approving its foreign ownership and is requesting a declaratory ruling under 47 CFR § 1.5004(b) in a petition filed contemporaneously with the Commission.
	If checked, include in the attachment required by Item 47 or 48a a copy of the petition for declaratory ruling filed contemporaneously with the Commission pursuant to 47 CFR § 1.5004(b). Petitions for declaratory ruling may be filed electronically on the Internet through the International Bureau Filing System (IBFS) (with a copy attached hereto).

Basic Qualification Questions			
49) Has the Applicant or any party to this application had any FCC station authorization, license or construction permit revoked or had any application for an initial, modification or renewal of FCC station authorization, license, or construction permit denied by the Commission?	on () <u>Y</u> es	<u>N</u> o
50) Has the Applicant or any party to this application, or any party directly or indirectly controlling the Applicant, ever been convicted of a felony by any state or federal court?	(<u>)Y</u> es	<u>N</u> o
51) Has any court finally adjudged the Applicant or any party directly or indirectly controlling the Applicant guilty of unlawfully monopolizing or attempting unlawfully to monopolize radio communication, directly or indirectly, through control of manufacture or sale of radio apparatus, exclusive traffic arrangement, or any other means or unfair methods of competition?	() <u>Y</u> es	<u>N</u> o
Note: If the answer to any of 49-51 is 'Y', attach an exhibit explaining the circumstances.			
Aeronautical Advisory Station (Unicom) Certification 52) () I certify that the station will be located on property of the airport to be served, and, in cases where the airport does not be tower, RCO, or FAA flight service station, that I have notified the owner of the airport and all aviation service organizations located within ten days prior to application.			
Broadband Radio Service and Educational Broadband Service Cable Cross-Ownership 53a) Will the requested facilities be used to provide multichannel video programming service?) Y es	No
	(7—	
53b) If the answer to question 53a is "Y", does the Applicant operate, control or have an attributable interest (as defined in 47 CFR § 27.1202) in a cable television system whose franchise area is located within the geographic service area of the requested facilities?	(<u>)Y</u> es	<u>N</u> O
Note: If the answer to question 53b is 'Y', attach an exhibit explaining how the Applicant complies with 47 CFR § 27.1202 or justifying a waiver of that rule. If a waiver of the Commission Rule(s) is being requested, Item 11a must be answered 'Y'.			
Broadband Radio Service and Educational Broadband Service (Part 27)			
54) (For EBS only) Does the Applicant comply with the programming requirements contained in 47 CFR § 27.1203?	() <u>Y</u> es	<u>N</u> o
Note: If the answer to item 54 is 'N', attach an exhibit explaining how the Applicant complies with 47 CFR § 27.1203 of the Commission's Rules or justifying a waiver of that rule. If a waiver of the Commission Rule(s) is being requested, Item 11a must answered 'Y'.	be		
55) (For BRS and EBS) Does the Applicant comply with 47 CFR §§ 27.50, 27.55, and 27.1221?	() <u>Y</u> es	<u>N</u> o
Note: If the answer to item 55 is 'N', attach an exhibit justifying a waiver of that rule(s). If a waiver of the Commission Rule(s) is being requested, Item 11a must be answered 'Y'.	>		
For Applicants Who Participated in an Auction			
56) Is the Applicant a qualifying rural wireless partnership or a member of a qualifying rural wireless partnership?	() <u>Y</u> es	<u>N</u> o
Note: If the answer to item 56 is 'Y', attach an exhibit listing all mombers of the qualifying rural wireless partnership, including the FRN numbers.	:heir		
For Renewal Applicants			
_57) Operation/Performance Requirement Certification			
[For a site-based license]: Applicant certifies that it is continuing to operate consistent with its most recently filed construction notification (or most recent authorization, if no construction notification was required).	()	<u>Y</u> es <u>N</u> o	
[For a geographic license, commercial service - licensee in its initial license term with an interim performance requirement]: Applicant certifies that it has met its interim performance requirement, that over the portion of the license term	()	<u>Y</u> es <u>N</u> o	
following the interim performance requirement, it continues to use its facilities to provide at least the level of service required by its interim performance requirement, it has met its final performance requirement, and it continues to use its facilities to provide at least the level of service required by its final performance requirement through the end of the license term.			
For a geographic license, commercial service - licensee in its initial license term with no interim performance requirement]: Applicant certifies that it has met its final performance requirement and it continues to use its facilities to provide at least the level of service required by its final performance requirement through the end of the license term. [Note: licensee must provide a showing demonstrating that the final performance requirement has been met, either separately in a timely application for notification of completion of construction, or as part of its renewal application, depending on the radio service.]	()	<u>Y</u> es <u>N</u> o	
[For a geographic license, commercial service - licensee in any subsequent term]: Applicant certifies that it continues to use its facilities to provide at least the level of service required by its final performance requirement through the end of any subsequent license terms.	()	Yes No	
[For a geographic license, private systems - licensee in its initial license term with an interim performance requirement]: Applicant certifies that it has met its interim performance requirement, that over the portion of the license term following the interim performance requirement, it continues to use its facilities to further its private business or public interest/public safety communications needs at or above the level required to meet its interim performance requirement, it has met its final performance requirement, and it continues to use its facilities to provide at least the level of operation required by its final performance requirement through the end of the license term.	()	<u>Y</u> es <u>N</u> o	
For a geographic license, private systems - licensee in its initial license term with no interim performance requirement]: Applicant certifies that it has met its final performance requirement, it continues to use its facilities to further its private business or public interest/public safefy communications needs, and it continues to use its facilities to provide at least the level of operation required by its final performance requirement through the end of the license term. [Note: licensee must provide a showing demonstrating that the final performance requirement has been met, either separately in a timely application for notification of completion of construction, or as part of its renewal application, depending on the radio service.]	()	<u>Y</u> es <u>N</u> o	

For a geographic license, private systems - licensee in any subsequent term]: Applicant certifies that it continues to use s facilities to further its private business or public interest/public safety communications needs at or above the level required to neet its final performance requirement through the end of any subsequent license terms.	() <u>Y</u> es <u>N</u> o
For a partitioned or disaggregated license without a performance requirement, for the first renewal application filed fter effective date of the rules]: Applicant certifies that the partitioned and/or disaggregated license that is the subject of this enewal application has no separate performance requirement and that this is the first renewal of this license filed subsequent to be effective date of the rules.	() <u>Y</u> es <u>N</u> o
For a partitioned or disaggregated license without a performance requirement, for any subsequent renewal filings]: pplicant certifies that it continues to use its facilities to provide service or to further the applicant's private business or public nterest/public safety needs.	() <u>Y</u> es <u>N</u> o
discontinuance of Service Certification	
58) Applicant certifies that no permanent discontinuance of service or operation, as applicable, occurred during its current license term.	() <u>Y</u> es <u>N</u> o
Note: If the response to either item 57 or item 58 is 'N', attach an exhibit that demonstrates that over the course of the license term, the Applicant provided and continues to provide service to the public, or operated and continues to operate the license to meet the Applicant's private business or public interest/public safety communications needs. This exhibit must include a detailed description of the Applicant's provision of service or, when allowed under the relevant service rules or pursuant to waiver, use of the spectrum for private business or public interest/public safety communications needs, during the entire license period and address, as applicable: 1) the level and quality of service provided by the applicant (e.g., the population served, the area served, the number of subscribers, the services offered); (2) the date service commenced, whether service was ever interrupted, and the duration of any interruption or outage; (3) the extent to which service is provided to rural areas; (4) the extent to which service is provided to qualifying tribal land as defined in 47 CFR § 1.2110(e)(3)(i); and (5) any other factors associated with the level of service to the public. The licensee may note in its exhibit: 1) any grant(s) of waiver or extension of a performance deadline or license renewal subject to meeting a performance requirement; or 2) if the final performance deadline and/or expiration date for the license accelerated because the licensee did not meet an interim performance requirement.	
egulatory Compliance Certification [same for all]	() <u>Y</u> es <u>N</u> o
tegulatory Compliance Certification [same for all] 59) Applicant certifies that it has substantially complied with all applicable FCC rules, policies, and the Communications Act of 1934, as amended.	

- 1) The Applicant waives any claim to the use of any particular frequency or of the electromagnetic spectrum as against the regulatory power of the United States because of the previous use of the same, whether by license or otherwise, and requests an authorization in accordance with this application.
- 2) The Applicant certifies that grant of this application would not cause the Applicant to be in violation of any pertinent cross-ownership or attribution rules.*

 *If the Applicant has sought a waiver of any such rule in connection with this application, it may make this certification subject to the outcome of the waiver request.
- 3) The Applicant certifies that all statements made in this application and in the exhibits, attachments, or documents incorporated by reference are material, are part of this application, and are true, complete, correct, and made in good faith.
- 4) The Applicant certifies that neither the Applicant nor any other party to the application is subject to a denial of Federal benefits pursuant to § 5301 of the Anti-Drug Abuse Act of 1988, 21 U.S.C. § 862, because of a conviction for possession or distribution of a controlled substance. This certification does not apply to applications filed in services exempted under § 1.2002(c) of the rules, 47 CFR § 1.2002(c). See 47 CFR § 1.2002(b) for the definition of "party to the application" as used in this certification.
- 5) The Applicant certifies that it either (1) has current required ownership data on file with the Commission, (2) is filing updated ownership data simultaneously with this application, or (3) is not required to file ownership data under the Commission's Rules.
- 6) The Applicant certifies that the facilities, operations, and transmitters for which this authorization is hereby requested are either: (1) categorically excluded from routine environmental evaluation for RF exposure as set forth in 47 CFR § 1.1307(b); or, (2) have been found not to cause human exposure to levels of radiofrequency radiation in excess of the limits specified in 47 CFR §§ 1.1310 and 2.1093; or, (3) are the subject of one or more Environmental Assessments filed with the Commission.
- 7) The Applicant certifies that it has reviewed the appropriate Commission Rules defining eligibility to hold the requested license(s) and is eligible to hold the requested license(s).
- 8) The Applicant certifies that it is not in default on any payment for Commission licenses and that it is not delinquent on any non-tax debt owed to any federal agency.
- The Applicant certifies that the Applicant and all of the related individuals and entities required to be disclosed on this application and FCC Form 602 (FCC Ownership Disclosure Information for the Wireless Telecommunications Services) are not person(s) who have been, for reasons of national security, barred by any agency of the Federal Government from bidding on a contract, participating in an auction, or receiving a grant. This certification applies only to applications for licenses for spectrum that is required by Sections 6103, 6401-6403 of the Middle Class Tax Relief and Job Creation Act of 2012, codified at 47 U.S.C. §§ 309, 1413, 1451-1452, to be assigned by a system of competitive bidding under 47 U.S.C. § 309(j).

Signature 60)Typed or Printed Name of Party Authorized to Sign

First Name:	MI:	Last Name:		Suffix:
Jessica		Dunk		
61) Title: Assistant Secretary - Compliance			-	
Signature:			62) Date:	
Jessica Dunk			01/22/202	4

FAILURE TO SIGN THIS APPLICATION MAY RESULT IN DISMISSAL OF THE APPLICATION AND FORFEITURE OF ANY FEES PAID.

Upon grant of this license application, the Licensee may be subject to certain construction or coverage requirements. Failure to meet the construction or coverage requirements will result in termination of the license. Consult appropriate FCC regulations to determine the construction or coverage requirements that apply to the type of license requested in this application.

REFERENCE COPY

This is not an official FCC license. It is a record of public information contained in the FCC's licensing database on the date that this reference copy was generated. In cases where FCC rules require the presentation, posting, or display of an FCC license, this document may not be used in place of an official FCC license.



Federal Communications Commission Wireless Telecommunications Bureau

RADIO STATION AUTHORIZATION

LICENSEE: NEW CINGULAR WIRELESS PCS, LLC

ATTN: NATIONAL REGULATORY COMPLIANCE NEW CINGULAR WIRELESS PCS, LLC 208 S AKARD ST, 20F DALLAS, TX 75202

Call Sigu KNLH653	File Number
Radio	Service
CW - PCS	Broadband

FCC Registration Number (FRN): 0003291192

Grant Date 04-11-2017	Effective Date 01-24-2024	Expiration Date 04-28-2027	Priut Date	
Market Number BTA339	Chan	nel Block F	Sub-Market Designate	
		t Name y-Mayfield, KY		
st Build-out Date 04-28-2002	2nd Build-out Date	3rd Build-out Date	4th Build-out Date	

Waivers/Conditions:

This authorization is subject to the condition that, in the event that systems using the same frequencies as granted herein are authorized in an adjacent foreign territory (Canada/United States), future coordination of any base station transmitters within 72 km (45 miles) of the United States/Canada border shall be required to eliminate any harmful interference to operations in the adjacent foreign territory and to ensure continuance of equal access to the frequencies by both countries.

Grant conditioned upon consummation of the assignment of license to Banana Communications, LLC within 180 days of June 9, 2008, per Memorandum Opinion and Order, DA 08-1380, released June 9, 2008.

Conditions:

Pursuant to §309(h) of the Communications Act of 1934, as amended, 47 U.S.C. §309(h), this license is subject to the following conditions: This license shall not vest in the licensee any right to operate the station nor any right in the use of the frequencies designated in the license beyond the term thereof nor in any other manner than authorized herein. Neither the license nor the right granted thereunder shall be assigned or otherwise transferred in violation of the Communications Act of 1934, as amended. See 47 U.S.C. § 310(d). This license is subject in terms to the right of use or control conferred by §706 of the Communications Act of 1934, as amended. See 47 U.S.C. §606.

This license may not authorize operation throughout the entire geographic area or spectrum identified on the hardcopy version. To view the specific geographic area and spectrum authorized by this license, refer to the Spectrum and Market Area information under the Market Tab of the license record in the Universal Licensing System (ULS). To view the license record, go to the ULS homepage at http://wireless.fcc.gov/uls/index.htm?job=home and select "License Search". Follow the instructions on how to search for license information.

Licensee Name: NEW CINGULAR WIRELESS PCS, LLC

Call Sign: KNLH653 File Number: Print Date:

700 MHz Relicensed Area Information:

Market Name Buildout Deadline Buildout Notification Status

Submitted: 01/23/2024 at 17:43:02

File Number: 0010873334

FCC 601

Main Form

FCC Application for Radio Service Authorization: Wireless Telecommunications Bureau Public Safety and Homeland Security Bureau

Approved by OMB

3060 - 0798

1)	Radio Service Code:	1a) I	Existing Radio Service Code:			,
	CW					
Gen	eral Information					
2)	MD - Modification RM -	Renewal Only Renewal/Modification Cancellation of License	AU - Administrative Updat WD - Withdrawal of Applic RL - Registered Location/	ation EX - Re	quired Notification quests for Extension	
3a)	If this application is for a Demon attach the required exhibit as o				ide and	(N) <u>M S N/A</u>
3b)	If this application is for Special Refer to Rule 1.915 for an expl				enter 'N'.	(<u>)Y</u> es <u>N</u> o
4)	If this application is for an Ame currently on file with the FCC.	ndment or Withdrawal, e	enter the file number of the	pending application		File Number
5)	If this application is for a Modifi or Administrative Update, ente If this is a request for Registere	r the call sign of the exis	ting FCC license.		se.	Call Sign KNLH653
6a)	If this application is for a New, authorization expiration date (t		Only, or Renewal/Modification	n, enter the requested		MM DD
6b)	If this application is for a Rener is the license used to provide s purposes or to meet the license	service to customers (C)	, or is the license used for p	rivate business (intern		() <u>C</u> <u>P</u>
7) Is	this application "major" as define radio service rules found in Pa certain site-specific application	arts 22 and 90 of the C	ommission's Rules? (NOTE	: This question only a	applicable applies to	(<u>)Y</u> es <u>N</u> o
8)	Are attachments (other than ass	ociated schedules) bein	g filed with this application?			(<u>)Y</u> es <u>N</u> o
Fees	, Waivers, and Exemptions					
	s the Applicant exempt from FC	C application fees?				(N) <u>Y</u> es <u>N</u> o
10)	Is the Applicant exempt from Fo	CC regulatory fees?				(N <u>)Y</u> es <u>N</u> o
11)	Does this application include a Rule(s)? If 'Yes', attach an exteriorumstances.					(N) <u>Y</u> es <u>N</u> o
12)	Are the frequencies or paramet previously approved by waive	ers requested in this filir r, or functionally integrat	ng covered by grandfathered ed with an existing station?	l privileges,		(<u>)Y</u> es <u>N</u> o

Applicant Information										
13) FCC Registration Number (FRN):										
0003291192										
14) Applicant/Licensee Legal Entity Type: (Select Ond ()Individual ()Unincorporated Association		st ()Gov	/emr	ment Entity	()Corpora	ation	(X)Limited	Liability	Company
()General Partnership ()Limited Partners	hip ()L	.imited	Liabilit	γ Ρε	artnership	()Consort	tium			
, ,	,			,		,,,,,,,,,,,,,,,,,,,,,,,,,,,,,,,,,,,,,,,				
() Other:									1 (W N-
15) If the Licensee name is being updated, is the updated and for which proper Commission approvements.	late a resu Mai has no	ılt from t been	the sa	ile (d ved	or transfer or proper	of control) of the notification not	e licens t provid	se(s) to ded?	() <u>Y</u> es <u>N</u> o
16) First Name (if individual):		MI:	Last N	Vam	e:				Suffix	·- ·-
17) Legal Entity Name (if other than individual):										
New Cingular Wireless PCS, LLC										
18) Attention To:										
National Regulatory Compliance										
19) P.O. Box:	And/Or	20)	Street	Add	ress:					
			208 S	Ak	ard St, 2	0F				
21) City:						22) State:		23) Zip Coo	de:	
Dallas						TX		75202		
24) Telephone Number:				25) Fax:					
(855)699-7073					(214)74	6-6410				
26) E-Mail Address:										
FCCMW@att.com										
27) Demographics (Optional)										
Race:	Ethnie						Gen			
()American Indian or Alaska Native)Hispar	nic or L	_atın	10		1)Male		
()Asian	())Not Hi	ispanic	: or L	_atino		()Female		
()Black or African-American										
()Native Hawaiian or Other Pacific Islander										
()White										
eal Party in Interest										
28) Name of Real Party in Interest of Applicant (If diff Applicant):	erent from			29) FCC Reg	gistration Numb	er (FRN	l) of Real Par	rty in Int	erest:
ontact Information (If different from the Applicant)) Check here if same as Applicant.										
30) First Name:		MI:	Lá	ast N	Name:					Suffix:
Jessica		J	0	Dun	k					
31) Company Name: AT&T Services, Inc.										
32) Attention To:										
33) P.O. Box:	And	34) S	Street A	Addr	ess:					
· · · · · · · · · · · · · · · · · · ·	/Or				rd S t, 20	F				
35) City:				\neg	36) State			37) Zij	p Code:	
Dallas					TX				202	
38) Telephone Number: (855)699-7073				39)	Fax: (214)740	6-6410				
40) E-Mail Address: FCCMW@att.com					· · · · · · · · · · · · · · · · · · ·					

R	Regulatory Status										
Γ	41) This filing is for au	ithorization to provide	or use the follow	ving type(s) of ra	dio service	offering (enter al	l that apply):				
	(<u>)C</u> ommon Carrier	r (<u>)N</u> on-Cornr	non Carrier () <u>P</u> rivate, inte	rnal comm	unications () <u>B</u> roadcast	Services	(Band M	anager
T	ype of Radio Service	•									
Γ	42) This filing is for au	uthorization to provide	e the following typ	oe(s) of radio ser	vice (choo:	se all that apply):					
	(<u>)F</u> ixed	(<u>)M</u> obile	(<u>)R</u>	adiolocation	() <u>S</u> atellite (sound) () <u>B</u> roadcas	st Servic	es	
Γ	43) Does the Applicar	nt propose to provide	service intercon	nected to the pub	lic telepho	ne network?			() <u>Y</u> es	<u>N</u> o
	lien Ownership Ques	, .	, .		explaining	g the circumstan	ces. In pre	paring the a	attachm	ent, refe	er to
Γ	44) Is the Applicant a	foreign government	or the representa	tive of any foreig	n governm	ent?			() <u>Y</u> es	<u>N</u> o
r	45) Is the Applicant ar	n alien or the represe	ntative of an alie	n?					() <u>Y</u> es	<u>N</u> o
ľ	46) Is the Applicant a	corporation organize	d under the laws	of any foreign go	overnment'	?			{) <u>Y</u> es	<u>N</u> o
l	47) Is the Applicant a their representatives, foreign country?	•					,		() <u>Y</u> es	<u>N</u> o

wned	s the Applicant directly or indirectly controlled by any other corporation of which more than one-fourth of the capital stock () Yes No is of record or voted by aliens or their representatives, or by a foreign government or representative thereof, or by any ration organized under the laws of a foreign country?
48b) I	f the answer to 47 or 48a is 'Y' select one of the choices below.
	The Applicant is exempt from the provisions of Section 310(b).
	It is not necessary to file a petition for declaratory ruling if the Applicant includes in the attachment required by Item 47 or Item 48a a showing that the requested license(s) is exempt from the provisions of Section 310(b).
	The Applicant has received a declaratory ruling(s) approving its foreign ownership, and the application involves only the acquisition of additional spectrum for the provision of a wireless service in a geographic coverage area for which the Applicant has been previously authorized.
	If checked, include in the attachment required by Item 47 or Item 48a the citation(s) of the applicable declaratory ruling(s) by DA/FCC number, the FCC Record citation, if available, release date, and a statement that there has been no change in the foreign ownership of the Applicant since the issuance of its ruling.
	The Applicant: (i) has received a declaratory ruling(s) approving its foreign ownership, but is not able to make the certification specified immediately above; or (ii) is an "affiliate" of a Licensee or Lessee/Sublessee that received a declaratory ruling(s) under 47 CFR § 1.5000(a) and is relying on the affiliate's ruling for purposes of filing this application as permitted under the affiliate's ruling and 47 CFR § 1.5004(b)
	If checked, and if the Applicant received its declaratory ruling(s) on or after August 9, 2013, include in the attachment required by Item 47 or Item 48a the citation(s) of the Applicant's declaratory ruling(s) by DA/FCC number, the FCC Record citation, if available, release date, and a statement that the Applicant is in compliance with the terms and conditions of its ruling and with the Commission's Rules.
	If checked, and if the Applicant received its declaratory ruling(s) prior to August 9, 2013, include in the attachment required by Item 48a a copy of a petition for declaratory ruling filed contemporaneously with the Commission to extend the Applicant's existing ruling(s) to cover the same radio service(s) and geographic coverage area(s) involved in the application. Alternatively, the Applicant may request a new declaratory ruling pursuant to Section 1.5000(a) of the Commission's Rules, 47 CFR § 1.5000 (a). Petitions for declaratory ruling may be filed electronically on the Internet through the International Bureau Filing System (IBFS) (with a copy attached hereto).
	If checked, and if the Applicant is relying on an affiliate's ruling for purposes of filing this application, include in the attachment required by Item 47 or Item 48a the citation(s) of the applicable declaratory ruling(s) by DA/FCC number, the FCC Record citation, if available, release date, and a statement that the Applicant is in compliance with the terms and conditions of the named affiliate's ruling and with the Commission's Rules. The Applicant must also include a certification of compliance signed by the named affiliate or other qualified entity as specified in 47 CFR § 1.5004(b). See Main Form Instructions for Items 47 or 48a, as applicable.
	The Applicant has not received a declaratory ruling approving its foreign ownership and is requesting a declaratory ruling under 47 CFR § 1.5004(b) in a petition filed contemporaneously with the Commission.
	If checked, include in the attachment required by Item 47 or 48a a copy of the petition for declaratory ruling filed contemporaneously with the Commission pursuant to 47 CFR § 1.5004(b). Petitions for declaratory ruling may be filed electronically on the Internet through the International Bureau Filing System (IBFS) (with a copy attached hereto).

Basic Qualification Questions			
49) Has the Applicant or any party to this application had any FCC station authorization, license or construction permit revoked or had any application for an initial, modification or renewal of FCC station authorization, license, or construction permit denied by the Commission?	on () <u>Y</u> es	<u>N</u> o
50) Has the Applicant or any party to this application, or any party directly or indirectly controlling the Applicant, ever been convicted of a felony by any state or federal court?	(<u>)Y</u> es	<u>N</u> o
51) Has any court finally adjudged the Applicant or any party directly or indirectly controlling the Applicant guilty of unlawfully monopolizing or attempting unlawfully to monopolize radio communication, directly or indirectly, through control of manufacture or sale of radio apparatus, exclusive traffic arrangement, or any other means or unfair methods of competition?	() <u>Y</u> es	<u>N</u> o
Note: If the answer to any of 49-51 is 'Y', attach an exhibit explaining the circumstances.			
Aeronautical Advisory Station (Unicom) Certification 52) () I certify that the station will be located on property of the airport to be served, and, in cases where the airport does not be tower, RCO, or FAA flight service station, that I have notified the owner of the airport and all aviation service organizations located within ten days prior to application.			
Broadband Radio Service and Educational Broadband Service Cable Cross-Ownership 53a) Will the requested facilities be used to provide multichannel video programming service?) Y es	No
	(7—	
53b) If the answer to question 53a is "Y", does the Applicant operate, control or have an attributable interest (as defined in 47 CFR § 27.1202) in a cable television system whose franchise area is located within the geographic service area of the requested facilities?	(<u>)Y</u> es	<u>N</u> O
Note: If the answer to question 53b is 'Y', attach an exhibit explaining how the Applicant complies with 47 CFR § 27.1202 or justifying a waiver of that rule. If a waiver of the Commission Rule(s) is being requested, Item 11a must be answered 'Y'.			
Broadband Radio Service and Educational Broadband Service (Part 27)			
54) (For EBS only) Does the Applicant comply with the programming requirements contained in 47 CFR § 27.1203?	() <u>Y</u> es	<u>N</u> o
Note: If the answer to item 54 is 'N', attach an exhibit explaining how the Applicant complies with 47 CFR § 27.1203 of the Commission's Rules or justifying a waiver of that rule. If a waiver of the Commission Rule(s) is being requested, Item 11a must answered 'Y'.	be		
55) (For BRS and EBS) Does the Applicant comply with 47 CFR §§ 27.50, 27.55, and 27.1221?	() <u>Y</u> es	<u>N</u> o
Note: If the answer to item 55 is 'N', attach an exhibit justifying a waiver of that rule(s). If a waiver of the Commission Rule(s) is being requested, Item 11a must be answered 'Y'.	>		
For Applicants Who Participated in an Auction			
56) Is the Applicant a qualifying rural wireless partnership or a member of a qualifying rural wireless partnership?	() <u>Y</u> es	<u>N</u> o
Note: If the answer to item 56 is 'Y', attach an exhibit listing all mombers of the qualifying rural wireless partnership, including the FRN numbers.	:heir		
For Renewal Applicants			
_57) Operation/Performance Requirement Certification			
[For a site-based license]: Applicant certifies that it is continuing to operate consistent with its most recently filed construction notification (or most recent authorization, if no construction notification was required).	()	<u>Y</u> es <u>N</u> o	
[For a geographic license, commercial service - licensee in its initial license term with an interim performance requirement]: Applicant certifies that it has met its interim performance requirement, that over the portion of the license term	()	<u>Y</u> es <u>N</u> o	
following the interim performance requirement, it continues to use its facilities to provide at least the level of service required by its interim performance requirement, it has met its final performance requirement, and it continues to use its facilities to provide at least the level of service required by its final performance requirement through the end of the license term.			
For a geographic license, commercial service - licensee in its initial license term with no interim performance requirement]: Applicant certifies that it has met its final performance requirement and it continues to use its facilities to provide at least the level of service required by its final performance requirement through the end of the license term. [Note: licensee must provide a showing demonstrating that the final performance requirement has been met, either separately in a timely application for notification of completion of construction, or as part of its renewal application, depending on the radio service.]	()	<u>Y</u> es <u>N</u> o	
[For a geographic license, commercial service - licensee in any subsequent term]: Applicant certifies that it continues to use its facilities to provide at least the level of service required by its final performance requirement through the end of any subsequent license terms.	()	Yes No	
[For a geographic license, private systems - licensee in its initial license term with an interim performance requirement]: Applicant certifies that it has met its interim performance requirement, that over the portion of the license term following the interim performance requirement, it continues to use its facilities to further its private business or public interest/public safety communications needs at or above the level required to meet its interim performance requirement, it has met its final performance requirement, and it continues to use its facilities to provide at least the level of operation required by its final performance requirement through the end of the license term.	()	<u>Y</u> es <u>N</u> o	
For a geographic license, private systems - licensee in its initial license term with no interim performance requirement]: Applicant certifies that it has met its final performance requirement, it continues to use its facilities to further its private business or public interest/public safefy communications needs, and it continues to use its facilities to provide at least the level of operation required by its final performance requirement through the end of the license term. [Note: licensee must provide a showing demonstrating that the final performance requirement has been met, either separately in a timely application for notification of completion of construction, or as part of its renewal application, depending on the radio service.]	()	<u>Y</u> es <u>N</u> o	

For a geographic license, private systems - licensee in any subsequent term]: Applicant certifies that it continues to use s facilities to further its private business or public interest/public safety communications needs at or above the level required to neet its final performance requirement through the end of any subsequent license terms.	() <u>Y</u> es <u>N</u> o
For a partitioned or disaggregated license without a performance requirement, for the first renewal application filed fter effective date of the rules]: Applicant certifies that the partitioned and/or disaggregated license that is the subject of this enewal application has no separate performance requirement and that this is the first renewal of this license filed subsequent to be effective date of the rules.	() <u>Y</u> es <u>N</u> o
For a partitioned or disaggregated license without a performance requirement, for any subsequent renewal filings]: pplicant certifies that it continues to use its facilities to provide service or to further the applicant's private business or public nterest/public safety needs.	() <u>Y</u> es <u>N</u> o
discontinuance of Service Certification	
58) Applicant certifies that no permanent discontinuance of service or operation, as applicable, occurred during its current license term.	() <u>Y</u> es <u>N</u> o
Note: If the response to either item 57 or item 58 is 'N', attach an exhibit that demonstrates that over the course of the license term, the Applicant provided and continues to provide service to the public, or operated and continues to operate the license to meet the Applicant's private business or public interest/public safety communications needs. This exhibit must include a detailed description of the Applicant's provision of service or, when allowed under the relevant service rules or pursuant to waiver, use of the spectrum for private business or public interest/public safety communications needs, during the entire license period and address, as applicable: 1) the level and quality of service provided by the applicant (e.g., the population served, the area served, the number of subscribers, the services offered); (2) the date service commenced, whether service was ever interrupted, and the duration of any interruption or outage; (3) the extent to which service is provided to rural areas; (4) the extent to which service is provided to qualifying tribal land as defined in 47 CFR § 1.2110(e)(3)(i); and (5) any other factors associated with the level of service to the public. The licensee may note in its exhibit: 1) any grant(s) of waiver or extension of a performance deadline or license renewal subject to meeting a performance requirement; or 2) if the final performance deadline and/or expiration date for the license accelerated because the licensee did not meet an interim performance requirement.	
egulatory Compliance Certification [same for all]	() <u>Y</u> es <u>N</u> o
tegulatory Compliance Certification [same for all] 59) Applicant certifies that it has substantially complied with all applicable FCC rules, policies, and the Communications Act of 1934, as amended.	

- 1) The Applicant waives any claim to the use of any particular frequency or of the electromagnetic spectrum as against the regulatory power of the United States because of the previous use of the same, whether by license or otherwise, and requests an authorization in accordance with this application.
- 2) The Applicant certifies that grant of this application would not cause the Applicant to be in violation of any pertinent cross-ownership or attribution rules.*

 *If the Applicant has sought a waiver of any such rule in connection with this application, it may make this certification subject to the outcome of the waiver request.
- 3) The Applicant certifies that all statements made in this application and in the exhibits, attachments, or documents incorporated by reference are material, are part of this application, and are true, complete, correct, and made in good faith.
- 4) The Applicant certifies that neither the Applicant nor any other party to the application is subject to a denial of Federal benefits pursuant to § 5301 of the Anti-Drug Abuse Act of 1988, 21 U.S.C. § 862, because of a conviction for possession or distribution of a controlled substance. This certification does not apply to applications filed in services exempted under § 1.2002(c) of the rules, 47 CFR § 1.2002(c). See 47 CFR § 1.2002(b) for the definition of "party to the application" as used in this certification.
- 5) The Applicant certifies that it either (1) has current required ownership data on file with the Commission, (2) is filing updated ownership data simultaneously with this application, or (3) is not required to file ownership data under the Commission's Rules.
- 6) The Applicant certifies that the facilities, operations, and transmitters for which this authorization is hereby requested are either: (1) categorically excluded from routine environmental evaluation for RF exposure as set forth in 47 CFR § 1.1307(b); or, (2) have been found not to cause human exposure to levels of radiofrequency radiation in excess of the limits specified in 47 CFR §§ 1.1310 and 2.1093; or, (3) are the subject of one or more Environmental Assessments filed with the Commission.
- 7) The Applicant certifies that it has reviewed the appropriate Commission Rules defining eligibility to hold the requested license(s) and is eligible to hold the requested license(s).
- 8) The Applicant certifies that it is not in default on any payment for Commission licenses and that it is not delinquent on any non-tax debt owed to any federal agency.
- The Applicant certifies that the Applicant and all of the related individuals and entities required to be disclosed on this application and FCC Form 602 (FCC Ownership Disclosure Information for the Wireless Telecommunications Services) are not person(s) who have been, for reasons of national security, barred by any agency of the Federal Government from bidding on a contract, participating in an auction, or receiving a grant. This certification applies only to applications for licenses for spectrum that is required by Sections 6103, 6401-6403 of the Middle Class Tax Relief and Job Creation Act of 2012, codified at 47 U.S.C. §§ 309, 1413, 1451-1452, to be assigned by a system of competitive bidding under 47 U.S.C. § 309(j).

Signature 60)Typed or Printed Name of Party Authorized to Sign First Name: MI: Last Name:

First Name:	MI:	Last Name:	Suffix:
Jessica		Dunk	
61) Title: Assistant Secretary - Compliance			
Signature:			62) Date:
Jessica Dunk			01/23/2024
FAILURE TO SIGN THIS APPLICATION MAY RESULT IN D	ISMISSAL	OF THE APPLICATION AND FORFEITURE OF	ANY FEES PAID.

Upon grant of this license application, the Licensee may be subject to certain construction or coverage requirements. Failure to meet the construction or coverage requirements will result in termination of the license. Consult appropriate FCC regulations to determine the construction or coverage requirements that apply to the type of license requested in this application.

Submitted: 01/22/2024 at 14:43:18

File Number: 0010867974

FCC 601 Main Form

FCC Application for Radio Service Authorization: Wireless Telecommunications Bureau Public Safety and Homeland Security Bureau

Approved by OMB

3060 - 0798

1) R	tadio Service Code:		1a) Existing Radio S	ervice Code:		pablib ballacil obalilac
	cw					
Gene	ral Information					
	(Select only one) (// NE - New MD - Modification AM - Amendment	AU) RO - Renewal Only RM - Renewal/Modifical CA - Cancellation of Lic		wal of Application	NT - Required No EX - Requests for	otifications r Extension of Time
		Demonstration License o nibit as described in the ins				(N) <u>M S N/A</u>
3b)	If this application is for Refer to Rule 1.915 for	Special Temporary Authoran explanation of situation	rity due to an emerge ns considered to be a	ncy situation, enter 'Y n emergency.	"; otherwise enter 'N'.	(<u>)Y</u> es <u>N</u> o
	If this application is for currently on file with the	an Amendment or Withdra e FCC.	awal, enter the file nu	mber of the pending a	application	File Number
'	or Administrative Upda	a Modification, Renewal C ite, enter the call sign of th Registered Location/Link, e	e existing FCC licens	e.		Call Sign KNLH653
		a New, Amendment, Reno n date (this item is optiona		al/Modification, enter t	the requested	MM DD
	is the license used to p	a Renewal Only or Renew provide service to custome e licensee's public interes	rs (C), or is the licens	e used for private bus	siness (internal)	() <u>C</u> <u>P</u>
	radio service rules fou certain site-specific ap	as defined in § 1.929 of the Ind in Parts 22 and 90 of plications. See the instruct	the Commission's Ru tions for applicability a	ules? (NOTE: This quant full text of § 1.929	uestion only applies to	
8) A	re attachments (other f	than associated schedules	s) being filed with this	application?		(<u>)Y</u> es <u>N</u> o
Fees,	Waivers, and Exempt	tions				
9) Is	the Applicant exempt t	from FCC application fees	?			(N <u>)Y</u> es <u>N</u> o
10) I	s the Applicant exempt	t from FCC regulatory fees	5?			(N) <u>Y</u> es <u>N</u> o
`		clude a request for a Waiv h an exhibit providing rule				(N <u>)Y</u> es <u>N</u> o
12) /		parameters requested in the y waiver, or functionally in			es,	(<u>)Y</u> es <u>N</u> o

Applicant Information										
13) FCC Registration Number (FRN):										
0003291192										
14) Applicant/Licensee Legal Entity Type: (Select On ()Individual ()Unincorporated Association		st ()Gov	emi	ment Entity	()Corpora	ation	(X)Limited	Liability	Company
()General Partnership ()Limited Partners	ship ()L	.imited	Liabilit	v Pa	artnership	()Consort	ium			
, ,				,		, ,				
() Other:									1 (W N-
15) If the Licensee name is being updated, is the up party and for which proper Commission approve	date a resu val has no	ılt from t been	i the sa i receiv	le (d /ed	or transfer or proper	of control) of the notification not	e licens provid	se(s) to led?	() <u>Y</u> es <u>N</u> o
16) First Name (if individual):		MI:	Last N	lam	e:				Suffix	
17) Legal Entity Name (if other than individual):										
New Cingular Wireless PCS, LLC										
18) Attention To:										
National Regulatory Compliance										
19) P.O. Box:	And/Or	20)	Street	Add	ress:					
			208 S	Ak	ard St, 2)F				
21) City:						22) State:		23) Zip Coo	de:	
Dallas						TX		75202		
24) Telephone Number:				25	5) Fax:					
(855)699-7073					(214)74	6-6410				
26) E-Mail Address:										
FCCMW@att.com										
27) Demographics (Optional)										
Race:	Ethni						Gen			
()American Indian or Alaska Native	()Hispai	nic or L	.atın	10		()Male		
)Asian	()Not H	ispanic	огl	_atino		()Female		
)Black or African-American										
()Native Hawaiian or Other Pacific Islander										
()White										
eal Party in Interest										
28) Name of Real Party in Interest of Applicant (If dif Applicant):	ferent from			29) FCC Reg	istration Numbe	er (FRN	l) of Real Pa	rty in Int	erest:
- Ippinodity.										
ontact Information (If different from the Applicant)										
) Check here if same as Applicant. 30) First Name:		MI:	La	ast N	Name:					Suffix:
Cecil		J			hew					
31) Company Name: AT&T Services, Inc.										
32) Attention To:										
FCC Group										
33) P.O. Box:	And		Street A							
	/Or	2	208 S .	Ak	ard St. 20)F				
35) City: Dallas					36) State TX				p Code: 202	
								′°	202	
38) Telephone Number: (855)699-7073				39)) Fax: (214)740	5-6410				
40) E-Mail Address: FCCMW@att.com				_						

Re	gulatory Stat	นร													
4	1) This filing is	s for autho	orizat	ion to provide o	or use the f	ollowi	ng type(s) of	f radio servio	e offering (e	enter all	that apply)				
(<u>)C</u> ommon	Carrier	() <u>N</u> on-Commo	on Carrier	() <u>P</u> rivate, ir	nternal comi	nunications	() <u>B</u> roadcas	t Services	() <u>B</u> and <u>I</u>	<u>/</u> anager
Туј	pe of Radio S	Service													
42	2) This filing is	s for autho	orizat	ion to provide t	he followin	g type	e(s) of radio s	service (cho	ose all that a	apply):					
() <u>F</u> ixed		(<u>)M</u> obile	(<u>)R</u> ac	diolocation	() <u>S</u> atellite	(sound)	()Broadca	ast Servi	ces	
43	3) Does the A	pplicant p	ropo	se to provide s	ervice inter	conne	ected to the p	public teleph	one network	(?			() <u>Y</u> es	<u>N</u> o
		•		If any answer or the "Alien C	, .			ent explaini	ng the circu	mstand	ces. In pro	paring the	attachn	nent, re	fer to
44	4) Is the Appli	cant a for	eign	government or	the repres	entati	ve of any for	eign governi	ment?				() <u>Y</u> e:	5 <u>N</u> o
4	5) Is the Appli	cant an al	lien d	r the represent	ative of an	alien'	?						() <u>Y</u> e	s <u>N</u> o
46	6) Is the Appli	cant a coi	рога	tion organized	under the l	aws o	f any foreign	n governmer	it?				{) <u>Y</u> e	s <u>N</u> o
ti		atives, or	•	tion of which m foreign govern							-) a) <u>Y</u> e	s <u>N</u> o

owned	s the Applicant directly or indirectly controlled by any other corporation of which more than one-fourth of the capital stock () Yes No is of record or voted by aliens or their representatives, or by a foreign government or representative thereof, or by any ration organized under the laws of a foreign country?
48b) II	f the answer to 47 or 48a is 'Y' select one of the choices below.
	The Applicant is exempt from the provisions of Section 310(b).
	It is not necessary to file a petition for declaratory ruling if the Applicant includes in the attachment required by Item 47 or Item 48a a showing that the requested license(s) is exempt from the provisions of Section 310(b).
	The Applicant has received a declaratory ruling(s) approving its foreign ownership, and the application involves only the acquisition of additional spectrum for the provision of a wireless service in a geographic coverage area for which the Applicant has been previously authorized.
	If checked, include in the attachment required by Item 47 or Item 48a the citation(s) of the applicable declaratory ruling(s) by DA/FCC number, the FCC Record citation, if available, release date, and a statement that there has been no change in the foreign ownership of the Applicant since the issuance of its ruling.
	The Applicant: (i) has received a declaratory ruling(s) approving its foreign ownership, but is not able to make the certification specified immediately above; or (ii) is an "affiliate" of a Licensee or Lessee/Sublessee that received a declaratory ruling(s) under 47 CFR § 1.5000(a) and is relying on the affiliate's ruling for purposes of filing this application as permitted under the affiliate's ruling and 47 CFR § 1.5004(b)
	If checked, and if the Applicant received its declaratory ruling(s) on or after August 9, 2013, include in the attachment required by Item 47 or Item 48a the citation(s) of the Applicant's declaratory ruling(s) by DA/FCC number, the FCC Record citation, if available, release date, and a statement that the Applicant is in compliance with the terms and conditions of its ruling and with the Commission's Rules.
	If checked, and if the Applicant received its declaratory ruling(s) prior to August 9, 2013, include in the attachment required by Item 48a a copy of a petition for declaratory ruling filed contemporaneously with the Commission to extend the Applicant's existing ruling(s) to cover the same radio service(s) and geographic coverage area(s) involved in the application. Alternatively, the Applicant may request a new declaratory ruling pursuant to Section 1.5000(a) of the Commission's Rules, 47 CFR § 1.5000 (a). Petitions for declaratory ruling may be filed electronically on the Internet through the International Bureau Filing System (IBFS) (with a copy attached hereto).
	If checked, and if the Applicant is relying on an affiliate's ruling for purposes of filing this application, include in the attachment required by Item 47 or Item 48a the citation(s) of the applicable declaratory ruling(s) by DA/FCC number, the FCC Record citation, if available, release date, and a statement that the Applicant is in compliance with the terms and conditions of the named affiliate's ruling and with the Commission's Rules. The Applicant must also include a certification of compliance signed by the named affiliate or other qualified entity as specified in 47 CFR § 1.5004(b). See Main Form Instructions for Items 47 or 48a, as applicable.
	The Applicant has not received a declaratory ruling approving its foreign ownership and is requesting a declaratory ruling under 47 CFR § 1.5004(b) in a petition filed contemporaneously with the Commission.
	If checked, include in the attachment required by Item 47 or 48a a copy of the petition for declaratory ruling filed contemporaneously with the Commission pursuant to 47 CFR § 1.5004(b). Petitions for declaratory ruling may be filed electronically on the Internet through the International Bureau Filing System (IBFS) (with a copy attached hereto).

Basic Qualification Questions						
49) Has the Applicant or any party to this application had any FCC station authorization, license or construction permit revoked or had any application for an initial, modification or renewal of FCC station authorization, license, or construction permit denied by the Commission?	on () <u>Y</u> es	<u>N</u> o			
50) Has the Applicant or any party to this application, or any party directly or indirectly controlling the Applicant, ever been convicted of a felony by any state or federal court?	(<u>)Y</u> es	<u>N</u> o			
51) Has any court finally adjudged the Applicant or any party directly or indirectly controlling the Applicant guilty of unlawfully monopolizing or attempting unlawfully to monopolize radio communication, directly or indirectly, through control of manufacture or sale of radio apparatus, exclusive traffic arrangement, or any other means or unfair methods of competition?						
Note: If the answer to any of 49-51 is 'Y', attach an exhibit explaining the circumstances.						
Aeronautical Advisory Station (Unicom) Certification 52) () I certify that the station will be located on property of the airport to be served, and, in cases where the airport does not be tower, RCO, or FAA flight service station, that I have notified the owner of the airport and all aviation service organizations located within ten days prior to application.						
Broadband Radio Service and Educational Broadband Service Cable Cross-Ownership 53a) Will the requested facilities be used to provide multichannel video programming service?) Y es	Mo			
	(7—				
53b) If the answer to question 53a is "Y", does the Applicant operate, control or have an attributable interest (as defined in 47 CFR § 27.1202) in a cable television system whose franchise area is located within the geographic service area of the requested facilities?	(<u>)Y</u> es	<u>M</u> O			
Note: If the answer to question 53b is 'Y', attach an exhibit explaining how the Applicant complies with 47 CFR § 27.1202 or justifying a waiver of that rule. If a waiver of the Commission Rule(s) is being requested, Item 11a must be answered 'Y'.						
Broadband Radio Service and Educational Broadband Service (Part 27)						
54) (For EBS only) Does the Applicant comply with the programming requirements contained in 47 CFR § 27.1203?	() <u>Y</u> es	<u>N</u> o			
Note: If the answer to item 54 is 'N', attach an exhibit explaining how the Applicant complies with 47 CFR § 27.1203 of the Commission's Rules or justifying a waiver of that rule. If a waiver of the Commission Rule(s) is being requested, Item 11a must answered 'Y'.	be					
55) (For BRS and EBS) Does the Applicant comply with 47 CFR §§ 27.50, 27.55, and 27.1221?	() <u>Y</u> es	<u>N</u> o			
Note: If the answer to item 55 is 'N', attach an exhibit justifying a waiver of that rule(s). If a waiver of the Commission Rule(s) is being requested, Item 11a must be answered 'Y'.	>					
For Applicants Who Participated in an Auction						
56) Is the Applicant a qualifying rural wireless partnership or a member of a qualifying rural wireless partnership?	() <u>Y</u> es	<u>N</u> o			
Note: If the answer to item 56 is 'Y', attach an exhibit listing all mombers of the qualifying rural wireless partnership, including the FRN numbers.	:heir					
For Renewal Applicants						
_57) Operation/Performance Requirement Certification						
[For a site-based license]: Applicant certifies that it is continuing to operate consistent with its most recently filed construction notification (or most recent authorization, if no construction notification was required).	()	<u>Y</u> es <u>N</u> o				
[For a geographic license, commercial service - licensee in its initial license term with an interim performance requirement]: Applicant certifies that it has met its interim performance requirement, that over the portion of the license term	()	<u>Y</u> es <u>N</u> o				
following the interim performance requirement, it continues to use its facilities to provide at least the level of service required by its interim performance requirement, it has met its final performance requirement, and it continues to use its facilities to provide at least the level of service required by its final performance requirement through the end of the license term.						
For a geographic license, commercial service - licensee in its initial license term with no interim performance requirement]: Applicant certifies that it has met its final performance requirement and it continues to use its facilities to provide at least the level of service required by its final performance requirement through the end of the license term. [Note: licensee must provide a showing demonstrating that the final performance requirement has been met, either separately in a timely application for notification of completion of construction, or as part of its renewal application, depending on the radio service.]	()	<u>Y</u> es <u>N</u> o				
[For a geographic license, commercial service - licensee in any subsequent term]: Applicant certifies that it continues to use its facilities to provide at least the level of service required by its final performance requirement through the end of any subsequent license terms.	()	<u>Y</u> es <u>N</u> o				
[For a geographic license, private systems - licensee in its initial license term with an interim performance requirement]: Applicant certifies that it has met its interim performance requirement, that over the portion of the license term following the interim performance requirement, it continues to use its facilities to further its private business or public interest/public safety communications needs at or above the level required to meet its interim performance requirement, it has met its final performance requirement, and it continues to use its facilities to provide at least the level of operation required by its final performance requirement through the end of the license term.	()	<u>Y</u> es <u>N</u> o				
For a geographic license, private systems - licensee in its initial license term with no interim performance requirement]: Applicant certifies that it has met its final performance requirement, it continues to use its facilities to further its private business or public interest/public safefy communications needs, and it continues to use its facilities to provide at least the level of operation required by its final performance requirement through the end of the license term. [Note: licensee must provide a showing demonstrating that the final performance requirement has been met, either separately in a timely application for notification of completion of construction, or as part of its renewal application, depending on the radio service.]	()	<u>Y</u> es <u>N</u> o				

For a geographic license, private systems - licensee in any subsequent term]: Applicant certifies that it continues to use is facilities to further its private business or public interest/public safety communications needs at or above the level required to neet its final performance requirement through the end of any subsequent license terms.	() <u>Y</u> es <u>N</u> o
For a partitioned or disaggregated license without a performance requirement, for the first renewal application filed fter effective date of the rules]: Applicant certifies that the partitioned and/or disaggregated license that is the subject of this enewal application has no separate performance requirement and that this is the first renewal of this license filed subsequent to be effective date of the rules.	() <u>Y</u> es <u>N</u> o
For a partitioned or disaggregated license without a performance requirement, for any subsequent renewal filings]: pplicant certifies that it continues to use its facilities to provide service or to further the applicant's private business or public atterest/public safety needs.	() <u>Y</u> es <u>N</u> o
iscontinuance of Service Certification	
58) Applicant certifies that no permanent discontinuance of service or operation, as applicable, occurred during its current license term.	() <u>Y</u> es <u>N</u> o
Note: If the response to either item 57 or item 58 is 'N', attach an exhibit that demonstrates that over the course of the license term, the Applicant provided and continues to provide service to the public, or operated and continues to operate the license to meet the Applicant's private business or public interest/public safety communications needs. This exhibit must include a detailed description of the Applicant's provision of service or, when allowed under the relevant service rules or pursuant to waiver, use of the spectrum for private business or public interest/public safety communications needs, during the entire license period and address, as applicable: 1) the level and quality of service provided by the applicant (e.g., the population served, the area served, the number of subscribers, the services offered); (2) the date service commenced, whether service was ever interrupted, and the duration of any interruption or outage; (3) the extent to which service is provided to rural areas; (4) the extent to which service is provided to qualifying tribal land as defined in 47 CFR § 1.2110(e)(3)(i); and (5) any other factors associated with the level of service to the public. The licensee may note in its exhibit: 1) any grant(s) of waiver or extension of a performance deadline or license renewal subject to meeting a performance requirement; or 2) if the final performance deadline and/or expiration date for the license accelerated because the licensee did not meet an interim performance requirement.	
egulatory Compliance Certification [same for all]	() <u>Y</u> es <u>N</u> o
egulatory Compliance Certification [same for all] 59) Applicant certifies that it has substantially complied with all applicable FCC rules, policies, and the Communications Act of 1934, as amended.	

- 1) The Applicant waives any claim to the use of any particular frequency or of the electromagnetic spectrum as against the regulatory power of the United States because of the previous use of the same, whether by license or otherwise, and requests an authorization in accordance with this application.
- 2) The Applicant certifies that grant of this application would not cause the Applicant to be in violation of any pertinent cross-ownership or attribution rules.*

 *If the Applicant has sought a waiver of any such rule in connection with this application, it may make this certification subject to the outcome of the waiver request.
- 3) The Applicant certifies that all statements made in this application and in the exhibits, attachments, or documents incorporated by reference are material, are part of this application, and are true, complete, correct, and made in good faith.
- 4) The Applicant certifies that neither the Applicant nor any other party to the application is subject to a denial of Federal benefits pursuant to § 5301 of the Anti-Drug Abuse Act of 1988, 21 U.S.C. § 862, because of a conviction for possession or distribution of a controlled substance. This certification does not apply to applications filed in services exempted under § 1.2002(c) of the rules, 47 CFR § 1.2002(c). See 47 CFR § 1.2002(b) for the definition of "party to the application" as used in this certification.
- 5) The Applicant certifies that it either (1) has current required ownership data on file with the Commission, (2) is filing updated ownership data simultaneously with this application, or (3) is not required to file ownership data under the Commission's Rules.
- 6) The Applicant certifies that the facilities, operations, and transmitters for which this authorization is hereby requested are either: (1) categorically excluded from routine environmental evaluation for RF exposure as set forth in 47 CFR § 1.1307(b); or, (2) have been found not to cause human exposure to levels of radiofrequency radiation in excess of the limits specified in 47 CFR §§ 1.1310 and 2.1093; or, (3) are the subject of one or more Environmental Assessments filed with the Commission.
- 7) The Applicant certifies that it has reviewed the appropriate Commission Rules defining eligibility to hold the requested license(s) and is eligible to hold the requested license(s).
- 8) The Applicant certifies that it is not in default on any payment for Commission licenses and that it is not delinquent on any non-tax debt owed to any federal agency.
- The Applicant certifies that the Applicant and all of the related individuals and entities required to be disclosed on this application and FCC Form 602 (FCC Ownership Disclosure Information for the Wireless Telecommunications Services) are not person(s) who have been, for reasons of national security, barred by any agency of the Federal Government from bidding on a contract, participating in an auction, or receiving a grant. This certification applies only to applications for licenses for spectrum that is required by Sections 6103, 6401-6403 of the Middle Class Tax Relief and Job Creation Act of 2012, codified at 47 U.S.C. §§ 309, 1413, 1451-1452, to be assigned by a system of competitive bidding under 47 U.S.C. § 309(j).

Signature 60)Typed or Printed Name of Party Authorized to Sign

First Name:	MI:	Last Name:		Suffix:				
Jessica		Dunk						
61) Title: Assistant Secretary - Compliance								
Signature:			62) Date:					
Jessica Dunk			01/22/20	24				

FAILURE TO SIGN THIS APPLICATION MAY RESULT IN DISMISSAL OF THE APPLICATION AND FORFEITURE OF ANY FEES PAID.

Upon grant of this license application, the Licensee may be subject to certain construction or coverage requirements. Failure to meet the construction or coverage requirements will result in termination of the license. Consult appropriate FCC regulations to determine the construction or coverage requirements that apply to the type of license requested in this application.

REFERENCE COPY

This is not an official FCC license. It is a record of public information contained in the FCC's licensing database on the date that this reference copy was generated. In cases where FCC rules require the presentation, posting, or display of an FCC license, this document may not be used in place of an official FCC license.



Federal Communications Commission Wireless Telecommunications Bureau

RADIO STATION AUTHORIZATION

LICENSEE: NEW CINGULAR WIRELESS PCS, LLC

ATTN: NATIONAL REGULATORY COMPLIANCE NEW CINGULAR WIRELESS PCS, LLC 208 S AKARD ST, 20F DALLAS, TX 75202

Call Sigu WPOI212	File Number
Radio	Service
CW - PCS	Broadband
CW - PCS	Broadband

FCC Registration Number (FRN): 0003291192

Grant Date 05-27-2015	Effective Date 01-24-2024	- Financial Control of the Control o					
Market Number MTA028							
		t Name s-Jackson					
st Build-out Date 06-23-2000	2nd Build-out Date 06-23-2005	3rd Build-out Date	4th Build-out Date				

Waivers/Conditions:

This authorization is subject to the condition that, in the event that systems using the same frequencies as granted herein are authorized in an adjacent foreign territory (Canada/United States), future coordination of any base station transmitters within 72 km (45 miles) of the United States/Canada border shall be required to eliminate any harmful interference to operations in the adjacent foreign territory and to ensure continuance of equal access to the frequencies by both countries.

This authorization is subject to the condition that the remaining balance of the winning bid amount will be paid in accordance with Part 1 of the Commission's rules, 47 C.F.R. Part 1.

Conditions:

Pursuant to §309(h) of the Communications Act of 1934, as amended, 47 U.S.C. §309(h), this license is subject to the following conditions: This license shall not vest in the licensee any right to operate the station nor any right in the use of the frequencies designated in the license beyond the term thereof nor in any other manner than authorized herein. Neither the license nor the right granted thereunder shall be assigned or otherwise transferred in violation of the Communications Act of 1934, as amended. See 47 U.S.C. § 310(d). This license is subject in terms to the right of use or control conferred by §706 of the Communications Act of 1934, as amended. See 47 U.S.C. §606.

This license may not authorize operation throughout the entire geographic area or spectrum identified on the hardcopy version. To view the specific geographic area and spectrum authorized by this license, refer to the Spectrum and Market Area information under the Market Tab of the license record in the Universal Licensing System (ULS). To view the license record, go to the ULS homepage at http://wireless.fcc.gov/uls/index.htm?job=home and select "License Search". Follow the instructions on how to search for license information.

Licensee Name: NEW CINGULAR WIRELESS PCS, LLC

Call Sign: WPOI212 File Number: Print Date:

This license is conditioned upon compliance with the provisions of Applications of AT&T Wireless Services, Inc. and Cingular Wireless Corporation For Consent to Transfer Control of Licenses and Authorizations, Memorandum Opinion and Order, FCC 04-255 (rel. Oct. 26, 2004).

Spectrum Lease Associated with this License. See Spectrum Leasing Arrangement Letter dated 12/06/2004 and File # 0001918579.

The Spectrum Leasing Arrangement, which became effective upon approval of application file number 0001918579 was terminated, in part, on 03/03/2005. See file number 0002072114.

The Spectrum Leasing Arrangement, which became effective upon approval of application file number 0001918579 was terminated, in part, on 03/10/2005. See file number 0002092570.

The Spectrum Leasing Arrangement, which became effective upon approval of application file number 0001918512, was terminated on 04/14/2005. See file number 0002135370.

Commission approval of this application and the licenses contained therein are subject to the conditions set forth in the Memorandum Opinion and Order, adopted on December 29, 2006 and released on March 26, 2007, and revised in the Order on Reconsideration, adopted and released on March 26, 2007. See AT&T Inc. and BellSouth Corporation Application for Transfer of Control, WC Docket No. 06-74, Memorandum Opinion and Order, FCC 06-189 (rel. Mar. 26, 2007); AT&T Inc. and BellSouth Corporation, WC Docket No. 06-74, Order on Reconsideration, FCC 07-44 (rel. Mar. 26, 2007).

Licensee Name: NEW CINGULAR WIRELESS PCS, LLC

Call Sign: WPOI212 File Number: Print Date:

700 MHz Relicensed Area Information:

Market Name Buildout Deadline Buildout Notification Status

Submitted: 01/13/2023 at 18:08:22

File Number: 0010368047

FCC 601

Main Form

FCC Application for Radio Service Authorization: Wireless Telecommunications Bureau Public Safety and Homeland Security Bureau

Approved by OMB

3060 - 0798

1)	Radio Service Code:	1a) Existing Radio Service Code:		
	cw			
	eral Information			
2)	(Select only one) (AU) NE - New RO - Renewal Only MD - Modification AM - Amendment RM - Renewal/Modification of Lie	AU - Administrative Update ation WD - Withdrawal of Application cense RL - Registered Location/Link	NT - Required Notific EX - Requests for Ex	
3a)	f this application is for a Demonstration License of attach the required exhibit as described in the in			(N) <u>M S N/A</u>
3b)	If this application is for Special Temporary Author Refer to Rule 1.915 for an explanation of situation		otherwise enter 'N'.	(<u>)Y</u> es <u>N</u> o
4)	If this application is for an Amendment or Withdr currently on file with the FCC.	rawal, enter the file number of the pending ap	plication	File Number
5)	If this application is for a Modification, Renewal or Administrative Update, enter the call sign of the lifthis is a request for Registered Location/Link, to	he existing FCC license.		Call Sign WPO I212
6a)	If this application is for a New, Amendment, Ren authorization expiration date (this item is optional		erequested	MM DD
6b)	If this application is for a Renewal Only or Rener is the license used to provide service to custome purposes or to meet the licensee's public interes	ers (C), or is the license used for private busin	nic area license, ness (internal)	() <u>C P</u>
7) Is	this application "major" as defined in § 1.929 of the radio service rules found in Parts 22 and 90 of certain site-specific applications. See the instruc	f the Commission's Rules? (NOTE: This que		(<u>)Y</u> es <u>N</u> o
8)	Are attachments (other than associated schedule	s) being filed with this application?		(<u>)Y</u> es <u>N</u> o
Fees	, Waivers, and Exemptions			
9)	s the Applicant exempt from FCC application fees	s?		(N) <u>Y</u> es <u>N</u> o
10)	Is the Applicant exempt from FCC regulatory fee	s?		(N <u>)Y</u> es <u>N</u> o
11)	Does this application include a request for a Wai Rule(s)? If 'Yes', attach an exhibit providing rule circumstances.			(N <u>)Y</u> es <u>N</u> o
12)	Are the frequencies or parameters requested in to previously approved by waiver, or functionally in		,	(<u>)Y</u> es <u>N</u> o

Applicant Information										
13) FCC Registration Number (FRN):										
0003291192										
14) Applicant/Licensee Legal Entity Type: (Select One) ()Individual ()Unincorporated Association		st ()Gov	emi	nent Entity	()Corpore	ation	(X)Limited	Liability	Company
()General Partnership ()Limited Partnersh	ip ()L	imited	Liability	γ Ρε	ırtnership	()Consort	ium			
					·	, ,				
() Other:					4 6				1 /	Waa Na
 If the Licensee name is being updated, is the updated party and for which proper Commission approva 	ate a resu al has no	ılt from t been	the sa receiv	le (d /ed	or transfer or proper	of control) of the notification not	e licens : provid	se(s) to ded?	(<u>)Y</u> es <u>N</u> o
16) First Name (if individual):	T	MI:	Last N	lam	e:				Suffix	
17) Legal Entity Name (if other than individual):				—						
NEW CINGULAR WIRELESS PCS, LLC										
18) Attention To:										
FCC Group										
19) P.O. Box:	And/Or	20)	Street /	Add	ress:					
			208 S .	. Al	card St. 2	:0F				
21) City:						22) State:		23) Zip Coo	de:	
Dallas						TX		75202		
24) Telephone Number:				25	5) Fax:			<u> </u>		
(855)699-7073					(214)74	6-6410				
26) E-Mail Address:					• •					
FCCMW@att.com										
27) Demographics (Optional)										
Race:	Ethnic						Gen			
()American Indian or Alaska Native)Hispar	nic or L	.atin	0		()Male		
()Asian	())Not Hi	spanic or Latino ()Female)Female		
()Black or African-American										
()Native Hawaiian or Other Pacific Islander										
()White										
eal Party in Interest										
28) Name of Real Party in Interest of Applicant (If differ Applicant):	rent from			29) FCC Reg	jistration Numb	er (FRN	l) of Real Par	rty in Int	erest:
				—						
ontact Information (If different from the Applicant)) Check here if same as Applicant.										
30) First Name:		MI:	La	ast N	Name:					Suffix:
Cecil		J	Mathew							
31) Company Name: AT&T Services, Inc.				_						
32) Attention To:				—						
FCC Group										
33) P.O. Box:	And		Street A							
	/Or	2	บช S	AK	ard St. 20					
35) City: Dallas					36) State:				Zip Code: '5202	
38) Telephone Number: (855)699-7073				39) Fax: (214)746-6410						
40) E-Mail Address: FCCMW@att.com					-					

Re	gulatory Stat	นร													
4	1) This filing is	s for autho	orizat	ion to provide o	or use the f	ollowi	ng type(s) of	f radio servio	e offering (e	enter all	that apply)				
(<u>)C</u> ommon	Carrier	() <u>N</u> on-Commo	on Carrier	() <u>P</u> rivate, ir	nternal comi	nunications	() <u>B</u> roadcas	t Services	() <u>B</u> and <u>I</u>	<u>/</u> anager
Туј	pe of Radio S	Service													
42	2) This filing is	s for autho	orizat	ion to provide t	he followin	g type	e(s) of radio s	service (cho	ose all that a	apply):					
() <u>F</u> ixed		(<u>)M</u> obile	(<u>)R</u> ac	diolocation	() <u>S</u> atellite	(sound)	()Broadca	ast Servi	ces	
43	3) Does the A	pplicant p	ropo	se to provide s	ervice inter	conne	ected to the p	public teleph	one network	(?			() <u>Y</u> es	<u>N</u> o
		•		If any answer or the "Alien C	, .			ent explaini	ng the circu	mstand	ces. In pro	paring the	attachn	nent, re	fer to
44	4) Is the Appli	cant a for	eign	government or	the repres	entati	ve of any for	eign governi	ment?				() <u>Y</u> e:	5 <u>N</u> o
4	5) Is the Appli	cant an al	lien d	r the represent	ative of an	alien'	?						() <u>Y</u> e	s <u>N</u> o
46	6) Is the Appli	cant a coi	рога	tion organized	under the l	aws o	f any foreign	n governmer	it?				{) <u>Y</u> e	s <u>N</u> o
ti		atives, or	•	tion of which m foreign govern							-) a) <u>Y</u> e	s <u>N</u> o

owned	s the Applicant directly or indirectly controlled by any other corporation of which more than one-fourth of the capital stock () Yes No is of record or voted by aliens or their representatives, or by a foreign government or representative thereof, or by any ration organized under the laws of a foreign country?
48b) II	f the answer to 47 or 48a is 'Y' select one of the choices below.
	The Applicant is exempt from the provisions of Section 310(b).
	It is not necessary to file a petition for declaratory ruling if the Applicant includes in the attachment required by Item 47 or Item 48a a showing that the requested license(s) is exempt from the provisions of Section 310(b).
	The Applicant has received a declaratory ruling(s) approving its foreign ownership, and the application involves only the acquisition of additional spectrum for the provision of a wireless service in a geographic coverage area for which the Applicant has been previously authorized.
	If checked, include in the attachment required by Item 47 or Item 48a the citation(s) of the applicable declaratory ruling(s) by DA/FCC number, the FCC Record citation, if available, release date, and a statement that there has been no change in the foreign ownership of the Applicant since the issuance of its ruling.
	The Applicant: (i) has received a declaratory ruling(s) approving its foreign ownership, but is not able to make the certification specified immediately above; or (ii) is an "affiliate" of a Licensee or Lessee/Sublessee that received a declaratory ruling(s) under 47 CFR § 1.5000(a) and is relying on the affiliate's ruling for purposes of filing this application as permitted under the affiliate's ruling and 47 CFR § 1.5004(b)
	If checked, and if the Applicant received its declaratory ruling(s) on or after August 9, 2013, include in the attachment required by Item 47 or Item 48a the citation(s) of the Applicant's declaratory ruling(s) by DA/FCC number, the FCC Record citation, if available, release date, and a statement that the Applicant is in compliance with the terms and conditions of its ruling and with the Commission's Rules.
	If checked, and if the Applicant received its declaratory ruling(s) prior to August 9, 2013, include in the attachment required by Item 48a a copy of a petition for declaratory ruling filed contemporaneously with the Commission to extend the Applicant's existing ruling(s) to cover the same radio service(s) and geographic coverage area(s) involved in the application. Alternatively, the Applicant may request a new declaratory ruling pursuant to Section 1.5000(a) of the Commission's Rules, 47 CFR § 1.5000 (a). Petitions for declaratory ruling may be filed electronically on the Internet through the International Bureau Filing System (IBFS) (with a copy attached hereto).
	If checked, and if the Applicant is relying on an affiliate's ruling for purposes of filing this application, include in the attachment required by Item 47 or Item 48a the citation(s) of the applicable declaratory ruling(s) by DA/FCC number, the FCC Record citation, if available, release date, and a statement that the Applicant is in compliance with the terms and conditions of the named affiliate's ruling and with the Commission's Rules. The Applicant must also include a certification of compliance signed by the named affiliate or other qualified entity as specified in 47 CFR § 1.5004(b). See Main Form Instructions for Items 47 or 48a, as applicable.
	The Applicant has not received a declaratory ruling approving its foreign ownership and is requesting a declaratory ruling under 47 CFR § 1.5004(b) in a petition filed contemporaneously with the Commission.
	If checked, include in the attachment required by Item 47 or 48a a copy of the petition for declaratory ruling filed contemporaneously with the Commission pursuant to 47 CFR § 1.5004(b). Petitions for declaratory ruling may be filed electronically on the Internet through the International Bureau Filing System (IBFS) (with a copy attached hereto).

Basic Qualification Questions			
49) Has the Applicant or any party to this application had any FCC station authorization, license or construction permit revoked or had any application for an initial, modification or renewal of FCC station authorization, license, or construction permit denied by the Commission?	on () <u>Y</u> es	<u>N</u> o
50) Has the Applicant or any party to this application, or any party directly or indirectly controlling the Applicant, ever been convicted of a felony by any state or federal court?	(<u>)Y</u> es	<u>N</u> o
51) Has any court finally adjudged the Applicant or any party directly or indirectly controlling the Applicant guilty of unlawfully monopolizing or attempting unlawfully to monopolize radio communication, directly or indirectly, through control of manufacture or sale of radio apparatus, exclusive traffic arrangement, or any other means or unfair methods of competition?	() <u>Y</u> es	<u>N</u> o
Note: If the answer to any of 49-51 is 'Y', attach an exhibit explaining the circumstances.			
Aeronautical Advisory Station (Unicom) Certification 52) () I certify that the station will be located on property of the airport to be served, and, in cases where the airport does not be tower, RCO, or FAA flight service station, that I have notified the owner of the airport and all aviation service organizations located within ten days prior to application.			
Broadband Radio Service and Educational Broadband Service Cable Cross-Ownership 53a) Will the requested facilities be used to provide multichannel video programming service?) Y es	No
	(7—	
53b) If the answer to question 53a is "Y", does the Applicant operate, control or have an attributable interest (as defined in 47 CFR § 27.1202) in a cable television system whose franchise area is located within the geographic service area of the requested facilities?	(<u>)Y</u> es	<u>N</u> O
Note: If the answer to question 53b is 'Y', attach an exhibit explaining how the Applicant complies with 47 CFR § 27.1202 or justifying a waiver of that rule. If a waiver of the Commission Rule(s) is being requested, Item 11a must be answered 'Y'.			
Broadband Radio Service and Educational Broadband Service (Part 27)			
54) (For EBS only) Does the Applicant comply with the programming requirements contained in 47 CFR § 27.1203?	() <u>Y</u> es	<u>N</u> o
Note: If the answer to item 54 is 'N', attach an exhibit explaining how the Applicant complies with 47 CFR § 27.1203 of the Commission's Rules or justifying a waiver of that rule. If a waiver of the Commission Rule(s) is being requested, Item 11a must answered 'Y'.	be		
55) (For BRS and EBS) Does the Applicant comply with 47 CFR §§ 27.50, 27.55, and 27.1221?	() <u>Y</u> es	<u>N</u> o
Note: If the answer to item 55 is 'N', attach an exhibit justifying a waiver of that rule(s). If a waiver of the Commission Rule(s) is being requested, Item 11a must be answered 'Y'.	>		
For Applicants Who Participated in an Auction			
56) Is the Applicant a qualifying rural wireless partnership or a member of a qualifying rural wireless partnership?	() <u>Y</u> es	<u>N</u> o
Note: If the answer to item 56 is 'Y', attach an exhibit listing all mombers of the qualifying rural wireless partnership, including the FRN numbers.	:heir		
For Renewal Applicants			
_57) Operation/Performance Requirement Certification			
[For a site-based license]: Applicant certifies that it is continuing to operate consistent with its most recently filed construction notification (or most recent authorization, if no construction notification was required).	()	<u>Y</u> es <u>N</u> o	
[For a geographic license, commercial service - licensee in its initial license term with an interim performance requirement]: Applicant certifies that it has met its interim performance requirement, that over the portion of the license term	()	<u>Y</u> es <u>N</u> o	
following the interim performance requirement, it continues to use its facilities to provide at least the level of service required by its interim performance requirement, it has met its final performance requirement, and it continues to use its facilities to provide at least the level of service required by its final performance requirement through the end of the license term.			
For a geographic license, commercial service - licensee in its initial license term with no interim performance requirement]: Applicant certifies that it has met its final performance requirement and it continues to use its facilities to provide at least the level of service required by its final performance requirement through the end of the license term. [Note: licensee must provide a showing demonstrating that the final performance requirement has been met, either separately in a timely application for notification of completion of construction, or as part of its renewal application, depending on the radio service.]	()	<u>Y</u> es <u>N</u> o	
[For a geographic license, commercial service - licensee in any subsequent term]: Applicant certifies that it continues to use its facilities to provide at least the level of service required by its final performance requirement through the end of any subsequent license terms.	()	Yes No	
[For a geographic license, private systems - licensee in its initial license term with an interim performance requirement]: Applicant certifies that it has met its interim performance requirement, that over the portion of the license term following the interim performance requirement, it continues to use its facilities to further its private business or public interest/public safety communications needs at or above the level required to meet its interim performance requirement, it has met its final performance requirement, and it continues to use its facilities to provide at least the level of operation required by its final performance requirement through the end of the license term.	()	<u>Y</u> es <u>N</u> o	
For a geographic license, private systems - licensee in its initial license term with no interim performance requirement]: Applicant certifies that it has met its final performance requirement, it continues to use its facilities to further its private business or public interest/public safefy communications needs, and it continues to use its facilities to provide at least the level of operation required by its final performance requirement through the end of the license term. [Note: licensee must provide a showing demonstrating that the final performance requirement has been met, either separately in a timely application for notification of completion of construction, or as part of its renewal application, depending on the radio service.]	()	<u>Y</u> es <u>N</u> o	

For a geographic license, private systems - licensee in any subsequent term]: Applicant certifies that it continues to use s facilities to further its private business or public interest/public safety communications needs at or above the level required to neet its final performance requirement through the end of any subsequent license terms.	() <u>Y</u> es <u>N</u> o
For a partitioned or disaggregated license without a performance requirement, for the first renewal application filed fter effective date of the rules]: Applicant certifies that the partitioned and/or disaggregated license that is the subject of this enewal application has no separate performance requirement and that this is the first renewal of this license filed subsequent to be effective date of the rules.	() <u>Y</u> es <u>N</u> o
For a partitioned or disaggregated license without a performance requirement, for any subsequent renewal filings]: pplicant certifies that it continues to use its facilities to provide service or to further the applicant's private business or public nterest/public safety needs.	() <u>Y</u> es <u>N</u> o
discontinuance of Service Certification	
58) Applicant certifies that no permanent discontinuance of service or operation, as applicable, occurred during its current license term.	() <u>Y</u> es <u>N</u> o
Note: If the response to either item 57 or item 58 is 'N', attach an exhibit that demonstrates that over the course of the license term, the Applicant provided and continues to provide service to the public, or operated and continues to operate the license to meet the Applicant's private business or public interest/public safety communications needs. This exhibit must include a detailed description of the Applicant's provision of service or, when allowed under the relevant service rules or pursuant to waiver, use of the spectrum for private business or public interest/public safety communications needs, during the entire license period and address, as applicable: 1) the level and quality of service provided by the applicant (e.g., the population served, the area served, the number of subscribers, the services offered); (2) the date service commenced, whether service was ever interrupted, and the duration of any interruption or outage; (3) the extent to which service is provided to rural areas; (4) the extent to which service is provided to qualifying tribal land as defined in 47 CFR § 1.2110(e)(3)(i); and (5) any other factors associated with the level of service to the public. The licensee may note in its exhibit: 1) any grant(s) of waiver or extension of a performance deadline or license renewal subject to meeting a performance requirement; or 2) if the final performance deadline and/or expiration date for the license accelerated because the licensee did not meet an interim performance requirement.	
egulatory Compliance Certification [same for all]	() <u>Y</u> es <u>N</u> o
tegulatory Compliance Certification [same for all] 59) Applicant certifies that it has substantially complied with all applicable FCC rules, policies, and the Communications Act of 1934, as amended.	

- 1) The Applicant waives any claim to the use of any particular frequency or of the electromagnetic spectrum as against the regulatory power of the United States because of the previous use of the same, whether by license or otherwise, and requests an authorization in accordance with this application.
- 2) The Applicant certifies that grant of this application would not cause the Applicant to be in violation of any pertinent cross-ownership or attribution rules.*

 *If the Applicant has sought a waiver of any such rule in connection with this application, it may make this certification subject to the outcome of the waiver request.
- 3) The Applicant certifies that all statements made in this application and in the exhibits, attachments, or documents incorporated by reference are material, are part of this application, and are true, complete, correct, and made in good faith.
- 4) The Applicant certifies that neither the Applicant nor any other party to the application is subject to a denial of Federal benefits pursuant to § 5301 of the Anti-Drug Abuse Act of 1988, 21 U.S.C. § 862, because of a conviction for possession or distribution of a controlled substance. This certification does not apply to applications filed in services exempted under § 1.2002(c) of the rules, 47 CFR § 1.2002(c). See 47 CFR § 1.2002(b) for the definition of "party to the application" as used in this certification.
- 5) The Applicant certifies that it either (1) has current required ownership data on file with the Commission, (2) is filing updated ownership data simultaneously with this application, or (3) is not required to file ownership data under the Commission's Rules.
- 6) The Applicant certifies that the facilities, operations, and transmitters for which this authorization is hereby requested are either: (1) categorically excluded from routine environmental evaluation for RF exposure as set forth in 47 CFR § 1.1307(b); or, (2) have been found not to cause human exposure to levels of radiofrequency radiation in excess of the limits specified in 47 CFR §§ 1.1310 and 2.1093; or, (3) are the subject of one or more Environmental Assessments filed with the Commission.
- 7) The Applicant certifies that it has reviewed the appropriate Commission Rules defining eligibility to hold the requested license(s) and is eligible to hold the requested license(s).
- 8) The Applicant certifies that it is not in default on any payment for Commission licenses and that it is not delinquent on any non-tax debt owed to any federal agency.
- The Applicant certifies that the Applicant and all of the related individuals and entities required to be disclosed on this application and FCC Form 602 (FCC Ownership Disclosure Information for the Wireless Telecommunications Services) are not person(s) who have been, for reasons of national security, barred by any agency of the Federal Government from bidding on a contract, participating in an auction, or receiving a grant. This certification applies only to applications for licenses for spectrum that is required by Sections 6103, 6401-6403 of the Middle Class Tax Relief and Job Creation Act of 2012, codified at 47 U.S.C. §§ 309, 1413, 1451-1452, to be assigned by a system of competitive bidding under 47 U.S.C. § 309(j).

Signature

60)Typed or Printed Name of Party Authorized to Sign First Name: MI: Last Name: Suffix: Cecil Mathew 61) Title: **Assistant Secretary - Compliance** Signature: 62) Date: Cecil 01/13/2023 Mathew FAILURE TO SIGN THIS APPLICATION MAY RESULT IN DISMISSAL OF THE APPLICATION AND FORFEITURE OF ANY FEES PAID. Upon grant of this license application, the Licensee may be subject to certain construction or coverage requirements. Failure to meet the construction or coverage requirements will result in termination of the license. Consult appropriate FCC regulations to determine the construction or coverage requirements that apply to the type of license requested in this application.

Submitted: 01/23/2024 at 17:43:02

File Number: 0010873683

FCC 601 Main Form

FCC Application for Radio Service Authorization: Wireless Telecommunications Bureau Public Safety and Homeland Security Bureau

Approved by OMB

3060 - 0798

See instructions for public burden estimate

1)	Radio Service Code:	1a) Existing Radio Service Code:		
	cw			
Gen	eral Information			
2)	(Select only one) (AU) NE - New RO - Renewal Only MD - Modification RM - Renewal/Modif AM - Amendment CA - Cancellation of	AU - Administrative Update fication WD - Withdrawal of Application f License RL - Registered Location/Link	NT - Required Notif EX - Requests for E	
3a)	If this application is for a Demonstration License atlach the required exhibit as described in the			(N) <u>M S N/A</u>
3b)	If this application is for Special Temporary Aut Refer to Rule 1.915 for an explanation of situa		er 'Y'; otherwise enter 'N'.	(<u>)Y</u> es <u>N</u> o
4)	If this application is for an Amendment or With currently on file with the FCC.	hdrawal, enter the file number of the pendi	ng application	File Number
5)	If this application is for a Modification, Renewood or Administrative Update, enter the call sign of If this is a request for Registered Location/Lin	of the existing FCC license.		Call Sign WPOI212
6a)	If this application is for a New, Amendment, R authorization expiration date (this item is optic		ter the requested	MM DD
6b)	If this application is for a Renewal Only or Rer is the license used to provide service to custo purposes or to meet the licensee's public interest.	omers (C), or is the license used for private	business (internal)	(<u>)C P</u>
7) Is	this application "major" as defined in § 1.929 of radio service rules found in Parts 22 and 90 certain site-specific applications. See the instr	of the Commission's Rules? (NOTE: Thi	is question only applies to	(<u>)Y</u> es <u>N</u> o
8)	Are attachments (other than associated schedu	ules) being filed with this application?		(<u>)Y</u> es <u>N</u> o
Fees	, Waivers, and Exemptions			
	s the Applicant exempt from FCC application for	ees?		(N) <u>Y</u> es <u>N</u> o
10)	Is the Applicant exempt from FCC regulatory for	fees?		(N <u>)Y</u> es <u>N</u> o
11)	Does this application include a request for a W Rule(s)? If 'Yes', attach an exhibit providing r circumstances.			(N) <u>Y</u> es <u>N</u> o
12)	Are the frequencies or parameters requested in previously approved by waiver, or functionally		ileges,	(<u>)Y</u> es <u>N</u> o

Applicant Information										
13) FCC Registration Number (FRN):										
0003291192										
14) Applicant/Licensee Legal Entity Type: (Select One) ()Individual ()Unincorporated Association		ıst ()Gov	verni	ment Entity	()Corpor	ation	(X)Limited	l Liability	Company
()General Partnership ()Limited Partnersh	ip ()L	imited	Liabilit	ty Pa	ırtnership	()Consor	tium			
				•	·	, ,				
() Other:					4 6				1 /	Waa Na
15) If the Licensee name is being updated, is the updated party and for which proper Commission approva	ate a resu al has no	ult from of been	the se	ale (d ved	or transfer or proper	of control) of the notification no	ne licens t provid	se(s) to ded?	(<u>)Y</u> es <u>N</u> o
16) First Name (if individual):		MI:	Last I	Nam	e:				Suffix	:
17) Legal Entity Name (if other than individual):										
NEW CINGULAR WIRELESS PCS, LLC										
18) Attention To:										
National Regulatory Compliance										
19) P.O. Box:	And/Or	20)	Street	Add	ress:					
			208 S	Ak	ard St, 2)F				
21) City:						22) State:		23) Zip Coo	de:	
Dallas						TX		75202		
24) Telephone Number:				25) Fax:					
(855)699-7073					(214)74	6-6410				
26) E-Mail Address:				<u> </u>	V/-					
FCCMW@att.com										
27) Demographics (Optional)	_ □ [Homi	oit :					LCon	doe		
Race: ()American Indian or Alaska Native	Ethni	city:)Hispai	nic or I	Latin	0		Gen	der:)Male		
•	'						`	·		
()Asian	()Not Hi	ispanio	COFL	_atino		()Female		
()Black or African-American										
()Native Hawaiian or Other Pacific Islander										
()White										
eal Party in Interest										
28) Name of Real Party in Interest of Applicant (If differ Applicant):	rent from			29) FCC Reg	istration Numb	er (FRN	l) of Real Pa	rty in Int	erest:
ontact Information (If different from the Applicant)										
) Check here if same as Applicant. 30) First Name:		MI:	TL	ast N	lame:					Suffix:
Jessica		J		Dun						
31) Company Name: AT&T Services, Inc.										
32) Attention To:										
NRC										
				۸ ما ما د						
33) P.O. Box:	And	34) 5				-				
	And /Or				rd S t, 20					
33) P.O. Box: 35) City: Dallas									p Code:	
35) City:				Aka	36) State					

R	Regulatory Status										
Γ	41) This filing is for au	ithorization to provide	or use the follow	ving type(s) of ra	dio service	offering (enter al	l that apply):				
	(<u>)C</u> ommon Carrier	r (<u>)N</u> on-Cornr	non Carrier () <u>P</u> rivate, inte	rnal comm	unications () <u>B</u> roadcast	Services	(Band M	anager
T	ype of Radio Service	•									
Γ	42) This filing is for au	uthorization to provide	e the following typ	oe(s) of radio ser	vice (choo:	se all that apply):					
	(<u>)F</u> ixed	(<u>)M</u> obile	(<u>)R</u>	adiolocation	() <u>S</u> atellite (sound) () <u>B</u> roadcas	st Servic	es	
Γ	43) Does the Applicar	nt propose to provide	service intercon	nected to the pub	lic telepho	ne network?			() <u>Y</u> es	<u>N</u> o
	alien Ownership Ques	, .	, .		explaining	g the circumstan	ces. In pre	paring the a	attachm	ent, refe	er to
Γ	44) Is the Applicant a	foreign government	or the representa	tive of any foreig	n governm	ent?			() <u>Y</u> es	<u>N</u> o
r	45) Is the Applicant ar	n alien or the represe	ntative of an alie	n?					() <u>Y</u> es	<u>N</u> o
ľ	46) Is the Applicant a	corporation organize	d under the laws	of any foreign go	overnment'	?			{) <u>Y</u> es	<u>N</u> o
l	47) Is the Applicant a their representatives, foreign country?	•					,		() <u>Y</u> es	<u>N</u> o

wned	s the Applicant directly or indirectly controlled by any other corporation of which more than one-fourth of the capital stock () Yes No is of record or voted by aliens or their representatives, or by a foreign government or representative thereof, or by any ration organized under the laws of a foreign country?
48b) I	f the answer to 47 or 48a is 'Y' select one of the choices below.
	The Applicant is exempt from the provisions of Section 310(b).
	It is not necessary to file a petition for declaratory ruling if the Applicant includes in the attachment required by Item 47 or Item 48a a showing that the requested license(s) is exempt from the provisions of Section 310(b).
	The Applicant has received a declaratory ruling(s) approving its foreign ownership, and the application involves only the acquisition of additional spectrum for the provision of a wireless service in a geographic coverage area for which the Applicant has been previously authorized.
	If checked, include in the attachment required by Item 47 or Item 48a the citation(s) of the applicable declaratory ruling(s) by DA/FCC number, the FCC Record citation, if available, release date, and a statement that there has been no change in the foreign ownership of the Applicant since the issuance of its ruling.
	The Applicant: (i) has received a declaratory ruling(s) approving its foreign ownership, but is not able to make the certification specified immediately above; or (ii) is an "affiliate" of a Licensee or Lessee/Sublessee that received a declaratory ruling(s) under 47 CFR § 1.5000(a) and is relying on the affiliate's ruling for purposes of filing this application as permitted under the affiliate's ruling and 47 CFR § 1.5004(b)
	If checked, and if the Applicant received its declaratory ruling(s) on or after August 9, 2013, include in the attachment required by Item 47 or Item 48a the citation(s) of the Applicant's declaratory ruling(s) by DA/FCC number, the FCC Record citation, if available, release date, and a statement that the Applicant is in compliance with the terms and conditions of its ruling and with the Commission's Rules.
	If checked, and if the Applicant received its declaratory ruling(s) prior to August 9, 2013, include in the attachment required by Item 48a a copy of a petition for declaratory ruling filed contemporaneously with the Commission to extend the Applicant's existing ruling(s) to cover the same radio service(s) and geographic coverage area(s) involved in the application. Alternatively, the Applicant may request a new declaratory ruling pursuant to Section 1.5000(a) of the Commission's Rules, 47 CFR § 1.5000 (a). Petitions for declaratory ruling may be filed electronically on the Internet through the International Bureau Filing System (IBFS) (with a copy attached hereto).
	If checked, and if the Applicant is relying on an affiliate's ruling for purposes of filing this application, include in the attachment required by Item 47 or Item 48a the citation(s) of the applicable declaratory ruling(s) by DA/FCC number, the FCC Record citation, if available, release date, and a statement that the Applicant is in compliance with the terms and conditions of the named affiliate's ruling and with the Commission's Rules. The Applicant must also include a certification of compliance signed by the named affiliate or other qualified entity as specified in 47 CFR § 1.5004(b). See Main Form Instructions for Items 47 or 48a, as applicable.
	The Applicant has not received a declaratory ruling approving its foreign ownership and is requesting a declaratory ruling under 47 CFR § 1.5004(b) in a petition filed contemporaneously with the Commission.
	If checked, include in the attachment required by Item 47 or 48a a copy of the petition for declaratory ruling filed contemporaneously with the Commission pursuant to 47 CFR § 1.5004(b). Petitions for declaratory ruling may be filed electronically on the Internet through the International Bureau Filing System (IBFS) (with a copy attached hereto).

Basic Qualification Questions				
49) Has the Applicant or any party to this application had any FCC station authorization, license or construction permit revoked or had any application for an initial, modification or renewal of FCC station authorization, license, or construct permit denied by the Commission?	ion (() <u>Y</u> es	<u>N</u> o
50) Has the Applicant or any party to this application, or any party directly or indirectly controlling the Applicant, ever been convicted of a felony by any state or federal court?		(<u>)Y</u> es	<u>N</u> o
51) Has any court finally adjudged the Applicant or any party directly or indirectly controlling the Applicant guilty of unlawfully monopolizing or attempting unlawfully to monopolize radio communication, directly or indirectly, through control of manufacture or sale of radio apparatus, exclusive traffic arrangement, or any other means or unfair methods of competition?		() <u>Y</u> es	<u>N</u> o
Note: If the answer to any of 49-51 is 'Y', attach an exhibit explaining the circumstances.				
Aeronautical Advisory Station (Unicom) Certification 52) () I certify that the station will be located on property of the airport to be served, and, in cases where the airport does not have, RCO, or FAA flight service station, that I have notified the owner of the airport and all aviation service organizations to within ten days prior to application.				:
Broadband Radio Service and Educational Broadband Service Cable Cross-Ownership			12.5	
53a) Will the requested facilities be used to provide multichannel video programming service?		(<u>)Y</u> es	
53b) If the answer to question 53a is 'Y', does the Applicant operate, control or have an attributable interest (as defined in 47 CFR § 27.1202) in a cable television system whose franchise area is located within the geographic service area of the requested facilities?		(<u>)Y</u> es	<u>N</u> o
Note: If the answer to question 53b is 'Y', attach an exhibit explaining how the Applicant complies with 47 CFR § 27.1202 or justifying a waiver of that rule. If a waiver of the Commission Rule(s) is being requested, Item 11a must be answered 'Y'.				
Broadband Radio Service and Educational Broadband Service (Part 27)				
54) (For EBS only) Does the Applicant comply with the programming requirements contained in 47 CFR § 27.1203?	((<u>)Y</u> es	<u>N</u> o
Note: If the answer to item 54 is 'N', attach an exhibit explaining how the Applicant complies with 47 CFR § 27.1203 of the Commission's Rules or justifying a waiver of that rule. If a waiver of the Commission Rule(s) is being requested, Item 11a must answered 'Y'.	t be			
55) (For BRS and EBS) Does the Applicant comply with 47 CFR §§ 27.50, 27.55, and 27.1221?	- (() <u>Y</u> es	<u>N</u> o
Note: If the answer to item 55 is 'N', attach an exhibit justifying a waiver of that rule(s). If a waiver of the Commission Rule(s) is being requested, Item 11a must be answered 'Y'.	S			
For Applicants Who Participated in an Auction				
56) Is the Applicant a qualifying rural wireless partnership or a member of a qualifying rural wireless partnership?		() <u>Y</u> es	<u>N</u> o
Note: If the answer to item 56 is 'Y' , attach an exhibit listing all mombers of the qualifying rural wireless partnership, including FRN numbers.	their			
For Renewal Applicants				
57) Operation/Performance Requirement Certification				
[For a site-based license]: Applicant certifies that it is continuing to operate consistent with its most recently filed construction notification (or most recent authorization, if no construction notification was required).	() <u>Y</u> e	s <u>N</u> o	
[For a geographic license, commercial service - licensee in its initial license term with an interim performance requirement]. Applicant certifies that it has met its interim performance requirement, that over the portion of the license term	() <u>Y</u> e	s <u>N</u> o	
following the interim performance requirement, it continues to use its facilities to provide at least the level of service required by its interim performance requirement, it has met its final performance requirement, and it continues to use its facilities to provide at least the level of service required by its final performance requirement through the end of the license term.				
For a geographic license, commercial service - licensee in its initial license term with no interim performance requirement]: Applicant certifies that it has met its final performance requirement and it continues to use its facilities to provide at least the level of service required by its final performance requirement through the end of the license term. [Note: licensee must provide a showing demonstrating that the final performance requirement has been met, either separately in a timely application for notification of completion of construction, or as part of its renewal application, depending on the radio service.]	() <u>Y</u> e	s <u>N</u> o	
For a geographic license, commercial service - licensee in any subsequent term]: Applicant certifies that it continues to use its facilities to provide at least the level of service required by its final performance requirement through the end of any subsequent license terms.	() <u>Y</u> e	s <u>N</u> o	
[For a geographic license, private systems - licensee in its initial license term with an interim performance requirement]: Applicant certifies that it has met its interim performance requirement, that over the portion of the license term following the interim performance requirement, it continues to use its facilities to further its private business or public interest/public safety communications needs at or above the level required to meet its interim performance requirement, it has met its final performance requirement, and it continues to use its facilities to provide at least the level of operation required by its final performance requirement through the end of the license term.	() <u>Y</u> e	s <u>N</u> o	
For a geographic license, private systems - licensee in its initial license term with no interim performance requirement]: Applicant certifies that it has met its final performance requirement, it continues to use its facilities to further its private business or public interest/public safefy communications needs, and it continues to use its facilities to provide at least the level of operation required by its final performance requirement through the end of the license term. [Note: licensee must provide a showing demonstrating that the final performance requirement has been met, either separately in a timely application for notification of completion of construction, or as part of its renewal application, depending on the radio service.]	() <u>Y</u> e	s <u>N</u> o	

For a geographic license, private systems - licensee in any subsequent term]: Applicant certifies that it continues to use s facilities to further its private business or public interest/public safety communications needs at or above the level required to neet its final performance requirement through the end of any subsequent license terms.	() <u>Y</u> es <u>N</u> o
For a partitioned or disaggregated license without a performance requirement, for the first renewal application filed fter effective date of the rules]: Applicant certifies that the partitioned and/or disaggregated license that is the subject of this enewal application has no separate performance requirement and that this is the first renewal of this license filed subsequent to be effective date of the rules.	() <u>Y</u> es <u>N</u> o
For a partitioned or disaggregated license without a performance requirement, for any subsequent renewal filings]: pplicant certifies that it continues to use its facilities to provide service or to further the applicant's private business or public nterest/public safety needs.	() <u>Y</u> es <u>N</u> o
discontinuance of Service Certification	
58) Applicant certifies that no permanent discontinuance of service or operation, as applicable, occurred during its current license term.	() <u>Y</u> es <u>N</u> o
Note: If the response to either item 57 or item 58 is 'N', attach an exhibit that demonstrates that over the course of the license term, the Applicant provided and continues to provide service to the public, or operated and continues to operate the license to meet the Applicant's private business or public interest/public safety communications needs. This exhibit must include a detailed description of the Applicant's provision of service or, when allowed under the relevant service rules or pursuant to waiver, use of the spectrum for private business or public interest/public safety communications needs, during the entire license period and address, as applicable: 1) the level and quality of service provided by the applicant (e.g., the population served, the area served, the number of subscribers, the services offered); (2) the date service commenced, whether service was ever interrupted, and the duration of any interruption or outage; (3) the extent to which service is provided to rural areas; (4) the extent to which service is provided to qualifying tribal land as defined in 47 CFR § 1.2110(e)(3)(i); and (5) any other factors associated with the level of service to the public. The licensee may note in its exhibit: 1) any grant(s) of waiver or extension of a performance deadline or license renewal subject to meeting a performance requirement; or 2) if the final performance deadline and/or expiration date for the license accelerated because the licensee did not meet an interim performance requirement.	
egulatory Compliance Certification [same for all]	() <u>Y</u> es <u>N</u> o
tegulatory Compliance Certification [same for all] 59) Applicant certifies that it has substantially complied with all applicable FCC rules, policies, and the Communications Act of 1934, as amended.	

- 1) The Applicant waives any claim to the use of any particular frequency or of the electromagnetic spectrum as against the regulatory power of the United States because of the previous use of the same, whether by license or otherwise, and requests an authorization in accordance with this application.
- 2) The Applicant certifies that grant of this application would not cause the Applicant to be in violation of any pertinent cross-ownership or attribution rules.*

 *If the Applicant has sought a waiver of any such rule in connection with this application, it may make this certification subject to the outcome of the waiver request.
- 3) The Applicant certifies that all statements made in this application and in the exhibits, attachments, or documents incorporated by reference are material, are part of this application, and are true, complete, correct, and made in good faith.
- 4) The Applicant certifies that neither the Applicant nor any other party to the application is subject to a denial of Federal benefits pursuant to § 5301 of the Anti-Drug Abuse Act of 1988, 21 U.S.C. § 862, because of a conviction for possession or distribution of a controlled substance. This certification does not apply to applications filed in services exempted under § 1.2002(c) of the rules, 47 CFR § 1.2002(c). See 47 CFR § 1.2002(b) for the definition of "party to the application" as used in this certification.
- 5) The Applicant certifies that it either (1) has current required ownership data on file with the Commission, (2) is filing updated ownership data simultaneously with this application, or (3) is not required to file ownership data under the Commission's Rules.
- 6) The Applicant certifies that the facilities, operations, and transmitters for which this authorization is hereby requested are either: (1) categorically excluded from routine environmental evaluation for RF exposure as set forth in 47 CFR § 1.1307(b); or, (2) have been found not to cause human exposure to levels of radiofrequency radiation in excess of the limits specified in 47 CFR §§ 1.1310 and 2.1093; or, (3) are the subject of one or more Environmental Assessments filed with the Commission.
- 7) The Applicant certifies that it has reviewed the appropriate Commission Rules defining eligibility to hold the requested license(s) and is eligible to hold the requested license(s).
- 8) The Applicant certifies that it is not in default on any payment for Commission licenses and that it is not delinquent on any non-tax debt owed to any federal agency.
- The Applicant certifies that the Applicant and all of the related individuals and entities required to be disclosed on this application and FCC Form 602 (FCC Ownership Disclosure Information for the Wireless Telecommunications Services) are not person(s) who have been, for reasons of national security, barred by any agency of the Federal Government from bidding on a contract, participating in an auction, or receiving a grant. This certification applies only to applications for licenses for spectrum that is required by Sections 6103, 6401-6403 of the Middle Class Tax Relief and Job Creation Act of 2012, codified at 47 U.S.C. §§ 309, 1413, 1451-1452, to be assigned by a system of competitive bidding under 47 U.S.C. § 309(j).

Signature 60)Typed or Printed Name of Party Authorized to Sign First Name: MI: Last Name:

First Name:	MI:	Last Name:	Suffix:					
Jessica		Dunk						
61) Title: Assistant Secretary - Compliance								
Signature:			62) Date:					
Jessica Dunk			01/23/2024					
FAILURE TO SIGN THIS APPLICATION MAY RESULT IN DISMISSAL OF THE APPLICATION AND FORFEITURE OF ANY FEES PAID.								

Upon grant of this license application, the Licensee may be subject to certain construction or coverage requirements. Failure to meet the construction or coverage requirements will result in termination of the license. Consult appropriate FCC regulations to determine the construction or coverage requirements that apply to the type of license requested in this application.

REFERENCE COPY

This is not an official FCC license. It is a record of public information contained in the FCC's licensing database on the date that this reference copy was generated. In cases where FCC rules require the presentation, posting, or display of an FCC license, this document may not be used in place of an official FCC license.



Federal Communications Commission Wireless Telecommunications Bureau

RADIO STATION AUTHORIZATION

LICENSEE: NEW CINGULAR WIRELESS PCS, LLC

ATTN: NATIONAL REGULATORY COMPLIANCE NEW CINGULAR WIRELESS PCS, LLC 208 S AKARD ST, 20F DALLAS, TX 75202

Call Sigu WPOI256	File Number
Radio	Service
CW - PCS	Broadband

FCC Registration Number (FRN): 0003291192

Grant Date	Effective Date	Expiration Date	Priut Date
06-02-2015	01-24-2024	06-23-2025	
Market Number		nel Block	Sub-Market Designator
MTA043		B	2
		t Name wille	
st Build-out Date 06-23-2000	2nd Build-out Date 06-23-2005	3rd Build-out Date	4th Build-out Date

Waivers/Conditions:

This authorization is subject to the condition that, in the event that systems using the same frequencies as granted herein are authorized in an adjacent foreign territory (Canada/United States), future coordination of any base station transmitters within 72 km (45 miles) of the United States/Canada border shall be required to eliminate any harmful interference to operations in the adjacent foreign territory and to ensure continuance of equal access to the frequencies by both countries.

This authorization is subject to the condition that the remaining balance of the winning bid amount will be paid in accordance with Part 1 of the Commission's rules, 47 C.F.R. Part 1.

Conditions:

Pursuant to §309(h) of the Communications Act of 1934, as amended, 47 U.S.C. §309(h), this license is subject to the following conditions: This license shall not vest in the licensee any right to operate the station nor any right in the use of the frequencies designated in the license beyond the term thereof nor in any other manner than authorized herein. Neither the license nor the right granted thereunder shall be assigned or otherwise transferred in violation of the Communications Act of 1934, as amended. See 47 U.S.C. § 310(d). This license is subject in terms to the right of use or control conferred by §706 of the Communications Act of 1934, as amended. See 47 U.S.C. §606.

This license may not authorize operation throughout the entire geographic area or spectrum identified on the hardcopy version. To view the specific geographic area and spectrum authorized by this license, refer to the Spectrum and Market Area information under the Market Tab of the license record in the Universal Licensing System (ULS). To view the license record, go to the ULS homepage at http://wireless.fcc.gov/uls/index.htm?job=home and select "License Search". Follow the instructions on how to search for license information.

Licensee Name: NEW CINGULAR WIRELESS PCS, LLC

Call Sign: WPOI256 File Number: Print Date:

This license is conditioned upon compliance with the provisions of Applications of AT&T Wireless Services, Inc. and Cingular Wireless Corporation For Consent to Transfer Control of Licenses and Authorizations, Memorandum Opinion and Order, FCC 04-255 (rel. Oct. 26, 2004).

Commission approval of this application and the licenses contained therein are subject to the conditions set forth in the Memorandum Opinion and Order, adopted on December 29, 2006 and released on March 26, 2007, and revised in the Order on Reconsideration, adopted and released on March 26, 2007. See AT&T Inc. and BellSouth Corporation Application for Transfer of Control, WC Docket No. 06-74, Memorandum Opinion and Order, FCC 06-189 (rel. Mar. 26, 2007); AT&T Inc. and BellSouth Corporation, WC Docket No. 06-74, Order on Reconsideration, FCC 07-44 (rel. Mar. 26, 2007).

Licensee Name: NEW CINGULAR WIRELESS PCS, LLC

Call Sign: WPOI256 File Number: Print Date:

700 MHz Relicensed Area Information:

Market Name Buildout Deadline Buildout Notification Status

Submitted: 01/23/2024 at 17:43:02

File Number: 0010873348

FCC 601

FCC Application for Radio Service Authorization: Wireless Telecommunications Bureau Main Form **Public Safety and Homeland Security Bureau**

Approved by OMB

3060 - 0798

See instructions for public burden estimate

1)	Radio Service Code:		1a) Existing Radio	Service Code:			·
	CW						
Gen	eral Information						
2)	(Select only one) (AI NE - New MD - Modification AM - Amendment	U) RO - Renewal Only RM - Renewal/Modificat CA - Cancellation of Lic	ion WD - Withdra	strative Update awal of Application ared Location/Link		uired Notification uests for Exter	
3a)	If this application is for a E attach the required exhit	Demonstration License of bit as described in the ins	r a S pecial Tempora tructions. Otherwise	ny Authorization (ST. e enter ' <u>N/A</u> ' (Not App	A), enter the cod olicable).	e and	(N) <u>MSN/A</u>
3b)	If this application is for S Refer to Rule 1.915 for a	Special Temporary Author on explanation of situation			'Y'; otherwise er	nter 'N'.	(<u>)Y</u> es <u>N</u> o
4)	If this application is for a currently on file with the	in Amendment or Withdra FCC.	wal, enter the file n	umber of the pending	application		File Number
5)	or Administrative Update	Modification, Renewal C e, enter the call sign of the gistered Location/Link, e	e existing FCC licen	ise.).	Call Sign WPOI256
6a)		New, Amendment, Rene date (this item is optional		/al/Modification, ente	r the requested		MM DD
6b)		Renewal Only or Renew ovide service to customel licensee's public interest	rs (C), or is the licen	ise used for private b	usiness (internal		() <u>C P</u>
7) Is	sthis application "major" as radio service rules foun- certain site-specific appl	s defined in § 1.929 of the d in Parls 22 and 90 of ications. See the instructi	the Commission's F	Rules? (NOTE: This	question only ap		(<u>)Y</u> es <u>N</u> o
8)	Are attachments (other th	an associated schedules) being filed with this	s application?			(<u>)Y</u> es <u>N</u> o
Fees	s, Waivers, and Exemptic	ons					
	s the Applicant exempt fro		?				(N) <u>Y</u> es <u>N</u> o
10]) Is the Applicant exempt f	from FCC regulatory fees	?				(N) <u>Y</u> es <u>N</u> o
	circumstances.	an exhibit providing rule	number(s) and expl	aining			(N <u>)Y</u> es <u>N</u> o
12]	Are the frequencies or pa previously approved by	arameters requested in the waiver, or functionally into			ges,		(<u>)Y</u> es <u>N</u> o

pplicant Information 13) FCC Registration Number (FRN): 0003291192									
14) Applicant/Licensee Legal Entity Type: (Select One ()Individual ()Unincorporated Association		st ()Gove	mment Entity	/ ()Corpora	tion	(X)Limited	l Liability	Company
)General Partnership ()Limited Partnersh	hip ()Li	imited L	_iability	Partnership	()Consort	um			
) Other: 15) If the Licensee name is being updated, is the upd party and for which proper Commission approve.	ate a resu al has not	It from been	the sale receive	e (or transfer ed or proper	of control) of the notification not	e licens provid	e(s) to ed?	(<u>)Y</u> es <u>N</u> o
6) First Name (if individual):	1	AII:	Last Na	ame:				Suffix	-
17) Legal Entity Name (if other than individual):									
NEW CINGULAR WIRELESS PCS, LLC									
8) Attention To:									
National Regulatory Compliance									
19) P.O. Box:	And/Or	20) S	Street A	ddress:					
		2	208 S /	Akard St, 2	0 F				
21) City:					22) State:		23) Zip Coo	de:	
Dallas					тх		75202		
4) Telephone Number:				25) Fax:					
(855)699-7073				(214)74	6-6410				
6) E-Mail Address:									
FCCMW@att.com									
7) Demographics (Optional)									
Race:)American Indian or Alaska Native	Ethnic		ic or La	tino		Gend	ier:)Male		
jamencan indian of alaska halive	' '	ii iispaii	IIC OI LE	IIIIIO		(Jiviale		
)Asian	()	Not His	spanic (or Latino		()Female		
)Black or African-American									
)Native Hawaiian or Other Pacific Islander									
)White									
eal Party in Interest									
28) Name of Real Party in Interest of Applicant (If diffe Applicant):	erent from			29) FCC Re	gistration Numbe	er (FRN) of Real Pa	rty in Into	erest:
ontact Information (If different from the Applicant)) Check here if same as Applicant.									
30) First Name:		MI:		t Name:					Suffix:
Jessica		7		unk					
31) Company Name: AT&T Services, Inc.									
2) Attention To: NRC									
33) P.O. Box:	And /Or		treet Ad 08 S A	ldress: kard St, 2 0	F				
95) City: Dallas				36) State				p Code: 202	
88) Telephone Number: (855)699-7073			- ;	1 39) Fax: (214)74	6-6410				
40) E-Mail Address: FCCMW@att.com									

Re	gulatory Status	3												
4	1) This filing is fo	or authoriz	ation to provide	or use the f	ollowii	ng type(s) of	radio servic	e offering (e	nter all th	nat apply):				
(<u>)C</u> ommon Ca	arrier () <u>N</u> on-Comm	on Carrier	() <u>P</u> rivate, in	iternal comm	nunications	()	<u>Broadcast</u>	Services	() <u>B</u> and <u>N</u>	anager
Туј	pe of Radio Sei	rvice												
42	2) This filing is fo	or authoriz	ation to provide	the following	g type	(s) of radio s	ervice (choo	se all that a	pply):					
(<u>)F</u> ixed	(<u>)M</u> obile	(<u>)R</u> ad	liolocation	() <u>S</u> atellite (sound)	() <u>B</u> roadca	st Servi	ces	
43	3) Does the App	olicant prop	ose to provide s	ervice inter	conne	cted to the p	ublic telepho	ne network	?			{) <u>Y</u> es	<u>N</u> o
			(If any answer				nt explainin	g the circu	mstance	es. In pre	paring the	attachn	nent, ref	er to
44	4) Is the Applica	int a foreig	n government or	the represe	entativ	e of any fore	eign governn	nent?				() <u>Y</u> es	<u>N</u> o
43	5) Is the Applica	int an alier	or the represen	tative of an	alien?	,						() <u>Y</u> es	<u>N</u> o
46	6) Is the Applica	int a corpo	ration organized	under the l	aws o	f any foreign	government	?				{) <u>Y</u> es	<u>N</u> o
th			ration of which n a foreign govern							-		() <u>Y</u> e:	<u> М</u> о

wned	s the Applicant directly or indirectly controlled by any other corporation of which more than one-fourth of the capital stock () Yes No is of record or voted by aliens or their representatives, or by a foreign government or representative thereof, or by any ration organized under the laws of a foreign country?
48b) I	f the answer to 47 or 48a is 'Y' select one of the choices below.
	The Applicant is exempt from the provisions of Section 310(b).
	It is not necessary to file a petition for declaratory ruling if the Applicant includes in the attachment required by Item 47 or Item 48a a showing that the requested license(s) is exempt from the provisions of Section 310(b).
	The Applicant has received a declaratory ruling(s) approving its foreign ownership, and the application involves only the acquisition of additional spectrum for the provision of a wireless service in a geographic coverage area for which the Applicant has been previously authorized.
	If checked, include in the attachment required by Item 47 or Item 48a the citation(s) of the applicable declaratory ruling(s) by DA/FCC number, the FCC Record citation, if available, release date, and a statement that there has been no change in the foreign ownership of the Applicant since the issuance of its ruling.
	The Applicant: (i) has received a declaratory ruling(s) approving its foreign ownership, but is not able to make the certification specified immediately above; or (ii) is an "affiliate" of a Licensee or Lessee/Sublessee that received a declaratory ruling(s) under 47 CFR § 1.5000(a) and is relying on the affiliate's ruling for purposes of filing this application as permitted under the affiliate's ruling and 47 CFR § 1.5004(b)
	If checked, and if the Applicant received its declaratory ruling(s) on or after August 9, 2013, include in the attachment required by Item 47 or Item 48a the citation(s) of the Applicant's declaratory ruling(s) by DA/FCC number, the FCC Record citation, if available, release date, and a statement that the Applicant is in compliance with the terms and conditions of its ruling and with the Commission's Rules.
	If checked, and if the Applicant received its declaratory ruling(s) prior to August 9, 2013, include in the attachment required by Item 48a a copy of a petition for declaratory ruling filed contemporaneously with the Commission to extend the Applicant's existing ruling(s) to cover the same radio service(s) and geographic coverage area(s) involved in the application. Alternatively, the Applicant may request a new declaratory ruling pursuant to Section 1.5000(a) of the Commission's Rules, 47 CFR § 1.5000 (a). Petitions for declaratory ruling may be filed electronically on the Internet through the International Bureau Filing System (IBFS) (with a copy attached hereto).
	If checked, and if the Applicant is relying on an affiliate's ruling for purposes of filing this application, include in the attachment required by Item 47 or Item 48a the citation(s) of the applicable declaratory ruling(s) by DA/FCC number, the FCC Record citation, if available, release date, and a statement that the Applicant is in compliance with the terms and conditions of the named affiliate's ruling and with the Commission's Rules. The Applicant must also include a certification of compliance signed by the named affiliate or other qualified entity as specified in 47 CFR § 1.5004(b). See Main Form Instructions for Items 47 or 48a, as applicable.
	The Applicant has not received a declaratory ruling approving its foreign ownership and is requesting a declaratory ruling under 47 CFR § 1.5004(b) in a petition filed contemporaneously with the Commission.
	If checked, include in the attachment required by Item 47 or 48a a copy of the petition for declaratory ruling filed contemporaneously with the Commission pursuant to 47 CFR § 1.5004(b). Petitions for declaratory ruling may be filed electronically on the Internet through the International Bureau Filing System (IBFS) (with a copy attached hereto).

Basic Qualification Questions			
49) Has the Applicant or any party to this application had any FCC station authorization, license or construction permit revoked or had any application for an initial, modification or renewal of FCC station authorization, license, or construction permit denied by the Commission?	on () <u>Y</u> es	<u>N</u> o
50) Has the Applicant or any party to this application, or any party directly or indirectly controlling the Applicant, ever been convicted of a felony by any state or federal court?	(<u>)Y</u> es	<u>N</u> o
51) Has any court finally adjudged the Applicant or any party directly or indirectly controlling the Applicant guilty of unlawfully monopolizing or attempting unlawfully to monopolize radio communication, directly or indirectly, through control of manufacture or sale of radio apparatus, exclusive traffic arrangement, or any other means or unfair methods of competition?	() <u>Y</u> es	<u>N</u> o
Note: If the answer to any of 49-51 is 'Y', attach an exhibit explaining the circumstances.			
Aeronautical Advisory Station (Unicom) Certification 52) () I certify that the station will be located on property of the airport to be served, and, in cases where the airport does not be tower, RCO, or FAA flight service station, that I have notified the owner of the airport and all aviation service organizations located within ten days prior to application.			
Broadband Radio Service and Educational Broadband Service Cable Cross-Ownership 53a) Will the requested facilities be used to provide multichannel video programming service?) Y es	No
	(7—	
53b) If the answer to question 53a is "Y", does the Applicant operate, control or have an attributable interest (as defined in 47 CFR § 27.1202) in a cable television system whose franchise area is located within the geographic service area of the requested facilities?	(<u>)Y</u> es	<u>N</u> O
Note: If the answer to question 53b is 'Y', attach an exhibit explaining how the Applicant complies with 47 CFR § 27.1202 or justifying a waiver of that rule. If a waiver of the Commission Rule(s) is being requested, Item 11a must be answered 'Y'.			
Broadband Radio Service and Educational Broadband Service (Part 27)			
54) (For EBS only) Does the Applicant comply with the programming requirements contained in 47 CFR § 27.1203?	() <u>Y</u> es	<u>N</u> o
Note: If the answer to item 54 is 'N', attach an exhibit explaining how the Applicant complies with 47 CFR § 27.1203 of the Commission's Rules or justifying a waiver of that rule. If a waiver of the Commission Rule(s) is being requested, Item 11a must answered 'Y'.	be		
55) (For BRS and EBS) Does the Applicant comply with 47 CFR §§ 27.50, 27.55, and 27.1221?	() <u>Y</u> es	<u>N</u> o
Note: If the answer to item 55 is 'N', attach an exhibit justifying a waiver of that rule(s). If a waiver of the Commission Rule(s) is being requested, Item 11a must be answered 'Y'.	>		
For Applicants Who Participated in an Auction			
56) Is the Applicant a qualifying rural wireless partnership or a member of a qualifying rural wireless partnership?	() <u>Y</u> es	<u>N</u> o
Note: If the answer to item 56 is 'Y', attach an exhibit listing all mombers of the qualifying rural wireless partnership, including the FRN numbers.	:heir		
For Renewal Applicants			
_57) Operation/Performance Requirement Certification			
[For a site-based license]: Applicant certifies that it is continuing to operate consistent with its most recently filed construction notification (or most recent authorization, if no construction notification was required).	()	<u>Y</u> es <u>N</u> o	
[For a geographic license, commercial service - licensee in its initial license term with an interim performance requirement]: Applicant certifies that it has met its interim performance requirement, that over the portion of the license term	()	<u>Y</u> es <u>N</u> o	
following the interim performance requirement, it continues to use its facilities to provide at least the level of service required by its interim performance requirement, it has met its final performance requirement, and it continues to use its facilities to provide at least the level of service required by its final performance requirement through the end of the license term.			
For a geographic license, commercial service - licensee in its initial license term with no interim performance requirement]: Applicant certifies that it has met its final performance requirement and it continues to use its facilities to provide at least the level of service required by its final performance requirement through the end of the license term. [Note: licensee must provide a showing demonstrating that the final performance requirement has been met, either separately in a timely application for notification of completion of construction, or as part of its renewal application, depending on the radio service.]	()	<u>Y</u> es <u>N</u> o	
[For a geographic license, commercial service - licensee in any subsequent term]: Applicant certifies that it continues to use its facilities to provide at least the level of service required by its final performance requirement through the end of any subsequent license terms.	()	Yes No	
[For a geographic license, private systems - licensee in its initial license term with an interim performance requirement]: Applicant certifies that it has met its interim performance requirement, that over the portion of the license term following the interim performance requirement, it continues to use its facilities to further its private business or public interest/public safety communications needs at or above the level required to meet its interim performance requirement, it has met its final performance requirement, and it continues to use its facilities to provide at least the level of operation required by its final performance requirement through the end of the license term.	()	<u>Y</u> es <u>N</u> o	
For a geographic license, private systems - licensee in its initial license term with no interim performance requirement]: Applicant certifies that it has met its final performance requirement, it continues to use its facilities to further its private business or public interest/public safefy communications needs, and it continues to use its facilities to provide at least the level of operation required by its final performance requirement through the end of the license term. [Note: licensee must provide a showing demonstrating that the final performance requirement has been met, either separately in a timely application for notification of completion of construction, or as part of its renewal application, depending on the radio service.]	()	<u>Y</u> es <u>N</u> o	

For a geographic license, private systems - licensee in any subsequent term]: Applicant certifies that it continues to use s facilities to further its private business or public interest/public safety communications needs at or above the level required to neet its final performance requirement through the end of any subsequent license terms.	() <u>Y</u> es <u>N</u> o
For a partitioned or disaggregated license without a performance requirement, for the first renewal application filed fter effective date of the rules]: Applicant certifies that the partitioned and/or disaggregated license that is the subject of this enewal application has no separate performance requirement and that this is the first renewal of this license filed subsequent to be effective date of the rules.	() <u>Y</u> es <u>N</u> o
For a partitioned or disaggregated license without a performance requirement, for any subsequent renewal filings]: pplicant certifies that it continues to use its facilities to provide service or to further the applicant's private business or public nterest/public safety needs.	() <u>Y</u> es <u>N</u> o
discontinuance of Service Certification	
58) Applicant certifies that no permanent discontinuance of service or operation, as applicable, occurred during its current license term.	() <u>Y</u> es <u>N</u> o
Note: If the response to either item 57 or item 58 is 'N', attach an exhibit that demonstrates that over the course of the license term, the Applicant provided and continues to provide service to the public, or operated and continues to operate the license to meet the Applicant's private business or public interest/public safety communications needs. This exhibit must include a detailed description of the Applicant's provision of service or, when allowed under the relevant service rules or pursuant to waiver, use of the spectrum for private business or public interest/public safety communications needs, during the entire license period and address, as applicable: 1) the level and quality of service provided by the applicant (e.g., the population served, the area served, the number of subscribers, the services offered); (2) the date service commenced, whether service was ever interrupted, and the duration of any interruption or outage; (3) the extent to which service is provided to rural areas; (4) the extent to which service is provided to qualifying tribal land as defined in 47 CFR § 1.2110(e)(3)(i); and (5) any other factors associated with the level of service to the public. The licensee may note in its exhibit: 1) any grant(s) of waiver or extension of a performance deadline or license renewal subject to meeting a performance requirement; or 2) if the final performance deadline and/or expiration date for the license accelerated because the licensee did not meet an interim performance requirement.	
egulatory Compliance Certification [same for all]	() <u>Y</u> es <u>N</u> o
tegulatory Compliance Certification [same for all] 59) Applicant certifies that it has substantially complied with all applicable FCC rules, policies, and the Communications Act of 1934, as amended.	

- 1) The Applicant waives any claim to the use of any particular frequency or of the electromagnetic spectrum as against the regulatory power of the United States because of the previous use of the same, whether by license or otherwise, and requests an authorization in accordance with this application.
- 2) The Applicant certifies that grant of this application would not cause the Applicant to be in violation of any pertinent cross-ownership or attribution rules.*

 *If the Applicant has sought a waiver of any such rule in connection with this application, it may make this certification subject to the outcome of the waiver request.
- 3) The Applicant certifies that all statements made in this application and in the exhibits, attachments, or documents incorporated by reference are material, are part of this application, and are true, complete, correct, and made in good faith.
- 4) The Applicant certifies that neither the Applicant nor any other party to the application is subject to a denial of Federal benefits pursuant to § 5301 of the Anti-Drug Abuse Act of 1988, 21 U.S.C. § 862, because of a conviction for possession or distribution of a controlled substance. This certification does not apply to applications filed in services exempted under § 1.2002(c) of the rules, 47 CFR § 1.2002(c). See 47 CFR § 1.2002(b) for the definition of "party to the application" as used in this certification.
- 5) The Applicant certifies that it either (1) has current required ownership data on file with the Commission, (2) is filing updated ownership data simultaneously with this application, or (3) is not required to file ownership data under the Commission's Rules.
- 6) The Applicant certifies that the facilities, operations, and transmitters for which this authorization is hereby requested are either: (1) categorically excluded from routine environmental evaluation for RF exposure as set forth in 47 CFR § 1.1307(b); or, (2) have been found not to cause human exposure to levels of radiofrequency radiation in excess of the limits specified in 47 CFR §§ 1.1310 and 2.1093; or, (3) are the subject of one or more Environmental Assessments filed with the Commission.
- 7) The Applicant certifies that it has reviewed the appropriate Commission Rules defining eligibility to hold the requested license(s) and is eligible to hold the requested license(s).
- 8) The Applicant certifies that it is not in default on any payment for Commission licenses and that it is not delinquent on any non-tax debt owed to any federal agency.
- The Applicant certifies that the Applicant and all of the related individuals and entities required to be disclosed on this application and FCC Form 602 (FCC Ownership Disclosure Information for the Wireless Telecommunications Services) are not person(s) who have been, for reasons of national security, barred by any agency of the Federal Government from bidding on a contract, participating in an auction, or receiving a grant. This certification applies only to applications for licenses for spectrum that is required by Sections 6103, 6401-6403 of the Middle Class Tax Relief and Job Creation Act of 2012, codified at 47 U.S.C. §§ 309, 1413, 1451-1452, to be assigned by a system of competitive bidding under 47 U.S.C. § 309(j).

Signature 60)Typed or Printed Name of Party Authorized to Sign First Name: MI: Last Name:

First Name:	MI:	Last Name:	Suffix:
Jessica		Dunk	
61) Title: Assistant Secretary - Compliance			
Signature:			62) Date:
Jessica Dunk			01/23/2024
FAILURE TO SIGN THIS APPLICATION MAY RESULT IN D	ISMISSAL	OF THE APPLICATION AND FORFEITURE OF	ANY FEES PAID.

Upon grant of this license application, the Licensee may be subject to certain construction or coverage requirements. Failure to meet the construction or coverage requirements will result in termination of the license. Consult appropriate FCC regulations to determine the construction or coverage requirements that apply to the type of license requested in this application.

Submitted: 01/22/2024 at 14:43:18 File Number: 0010867985

FCC 601

Main Form

FCC Application for Radio Service Authorization: Wireless Telecommunications Bureau Public Safety and Homeland Security Bureau

Approved by OMB

3060 - 0798

See instructions for public burden estimate

1)	Radio Service Code:	1a) Existing Radio Service Code:		
	cw			
Gen	eral Information			
2)	(Select only one) (AU) NE - New RO - Renewal Only MD - Modification RM - Renewal/Modif AM - Amendment CA - Cancellation of		NT - Required Notif EX - Requests for E	
3a)	If this application is for a Demonstration Licens atlach the required exhibit as described in the			(N) <u>M S N/A</u>
3b)	If this application is for Special Temporary Au Refer to Rule 1.915 for an explanation of situa		er 'Y'; otherwise enter 'N'.	(<u>)Y</u> es <u>N</u> o
4)	If this application is for an Amendment or Witt currently on file with the FCC.	hdrawal, enter the file number of the pendi	ng application	File Number
5)	If this application is for a Modification, Renew or Administrative Update, enter the call sign of If this is a request for Registered Location/Lin	of the existing FCC license.		Call Sign WPO I256
6a)	If this application is for a New, Amendment, R authorization expiration date (this item is optic		ter the requested	MM DD
6b)	If this application is for a Renewal Only or Rei is the license used to provide service to custo purposes or to meet the licensee's public inte	omers (C), or is the license used for private	business (internal)	(<u>)C P</u>
7) Is	this application "major" as defined in § 1.929 of radio service rules found in Parts 22 and 90 certain site-specific applications. See the insti	of the Commission's Rules? (NOTE: Thi	s question only applies to	(<u>)Y</u> es <u>N</u> o
8)	Are attachments (other than associated schedu	ules) being filed with this application?		(<u>)Y</u> es <u>N</u> o
Fees	, Waivers, and Exemptions			
	s the Applicant exempt from FCC application for	ees?		(N) <u>Y</u> es <u>N</u> o
10)	Is the Applicant exempt from FCC regulatory f	fees?		(N <u>)Y</u> es <u>N</u> o
11)	Does this application include a request for a W Rule(s)? If 'Yes', attach an exhibit providing r circumstances.			(N) <u>Y</u> es <u>N</u> o
12)	Are the frequencies or parameters requested in previously approved by waiver, or functionally		leges,	(<u>)Y</u> es <u>N</u> o

Applicant Information										
13) FCC Registration Number (FRN):										
0003291192										
14) Applicant/Licensee Legal Entity Type: (Select One ()Individual ()Unincorporated Association		ıst ()Gov	emi	ment Entity	()Corpora	ation	(X)Limited	Liability	Company
()General Partnership ()Limited Partnersh	hip ()L	imited	Liabilit	γ Ρε	artnership	()Consort	ium			
				•	·	, ,				
() Other:		11.6				6 1 1 64			1 (Waa Na
 If the Licensee name is being updated, is the upd party and for which proper Commission approve 	ate a resu al has no	it trom t been	the sa receiv	ile (d ved	or transfer or proper	of control) of the notification not	e licens provid	se(s) to led?	,	<u>)Y</u> es <u>N</u> o
16) First Name (if individual):	- 1	MI:	Last N	lam	e:				Suffix	-
17) Legal Entity Name (if other than individual):				_						
NEW CINGULAR WIRELESS PCS, LLC										
18) Attention To:										
National Regulatory Compliance										
19) P.O. Box:	And/Or	20)	Street	Add	ress:					
			208 S	Ak	ard St, 2)F				
21) City:						22) State:		23) Zip Coo	le:	
Dallas						тх		75202		
24) Telephone Number:				25	5) Fax:					
(855)699-7073					(214)74	6-6410				
26) E-Mail Address:										
FCCMW@att.com										
27) Demographics (Optional)										
Race:	Ethnic						Gen			
()American Indian or Alaska Native)Hispai	nic or L	.atin	10		()Male		
()Asian	())Not Hi	ispanic	огl	_atino		()Female		
()Black or African-American										
()Native Hawaiian or Other Pacific Islander										
()White										
eal Party in Interest										
28) Name of Real Party in Interest of Applicant (If diffe Applicant):	erent from			29) FCC Reg	jistration Numbe	er (FRN	l) of Real Pai	ty in Int	erest:
присанту.										
contact Information (If different from the Applicant)										
) Check here if same as Applicant. 30) First Name:		MI:	112	ast N	Name:					Suffix:
Cecil		J			hew					Odina.
31) Company Name: AT&T Services, Inc.		<u> </u>		_						
32) Attention To:										
FCC Group										
33) P.O. Box:	And		Street A							
	/Or	2	08 S .	Aka	ard St. 20	F				
35) City: Dallas		_		\neg	36) State				Code:	
					TX			/5	202	
38) Telephone Number: (855)699-7073				39)) Fax: (214)740	5-6410				
40) E-Mail Address: FCCMW@att.com										

R	Regulatory Status										
Γ	41) This filing is for au	ithorization to provide	or use the follow	ving type(s) of ra	dio service	offering (enter al	l that apply):				
	(<u>)C</u> ommon Carrier	r (<u>)N</u> on-Cornr	non Carrier () <u>P</u> rivate, inte	rnal comm	unications () <u>B</u> roadcast	Services	(Band M	anager
T	ype of Radio Service	•									
Γ	42) This filing is for au	uthorization to provide	e the following typ	oe(s) of radio ser	vice (choo:	se all that apply):					
	(<u>)F</u> ixed	(<u>)M</u> obile	(<u>)R</u>	adiolocation	() <u>S</u> atellite (sound) () <u>B</u> roadcas	st Servic	es	
Γ	43) Does the Applicar	nt propose to provide	service intercon	nected to the pub	lic telepho	ne network?			() <u>Y</u> es	<u>N</u> o
	alien Ownership Ques	, .	, .		explaining	g the circumstan	ces. In pre	paring the a	attachm	ent, refe	er to
Γ	44) Is the Applicant a	foreign government	or the representa	tive of any foreig	n governm	ent?			() <u>Y</u> es	<u>N</u> o
r	45) Is the Applicant ar	n alien or the represe	ntative of an alie	n?					() <u>Y</u> es	<u>N</u> o
ľ	46) Is the Applicant a	corporation organize	d under the laws	of any foreign go	overnment'	?			{) <u>Y</u> es	<u>N</u> o
l	47) Is the Applicant a their representatives, foreign country?	•					,		() <u>Y</u> es	<u>N</u> o

wned	s the Applicant directly or indirectly controlled by any other corporation of which more than one-fourth of the capital stock () Yes No is of record or voted by aliens or their representatives, or by a foreign government or representative thereof, or by any ration organized under the laws of a foreign country?
48b) I	f the answer to 47 or 48a is 'Y' select one of the choices below.
	The Applicant is exempt from the provisions of Section 310(b).
	It is not necessary to file a petition for declaratory ruling if the Applicant includes in the attachment required by Item 47 or Item 48a a showing that the requested license(s) is exempt from the provisions of Section 310(b).
	The Applicant has received a declaratory ruling(s) approving its foreign ownership, and the application involves only the acquisition of additional spectrum for the provision of a wireless service in a geographic coverage area for which the Applicant has been previously authorized.
	If checked, include in the attachment required by Item 47 or Item 48a the citation(s) of the applicable declaratory ruling(s) by DA/FCC number, the FCC Record citation, if available, release date, and a statement that there has been no change in the foreign ownership of the Applicant since the issuance of its ruling.
	The Applicant: (i) has received a declaratory ruling(s) approving its foreign ownership, but is not able to make the certification specified immediately above; or (ii) is an "affiliate" of a Licensee or Lessee/Sublessee that received a declaratory ruling(s) under 47 CFR § 1.5000(a) and is relying on the affiliate's ruling for purposes of filing this application as permitted under the affiliate's ruling and 47 CFR § 1.5004(b)
	If checked, and if the Applicant received its declaratory ruling(s) on or after August 9, 2013, include in the attachment required by Item 47 or Item 48a the citation(s) of the Applicant's declaratory ruling(s) by DA/FCC number, the FCC Record citation, if available, release date, and a statement that the Applicant is in compliance with the terms and conditions of its ruling and with the Commission's Rules.
	If checked, and if the Applicant received its declaratory ruling(s) prior to August 9, 2013, include in the attachment required by Item 48a a copy of a petition for declaratory ruling filed contemporaneously with the Commission to extend the Applicant's existing ruling(s) to cover the same radio service(s) and geographic coverage area(s) involved in the application. Alternatively, the Applicant may request a new declaratory ruling pursuant to Section 1.5000(a) of the Commission's Rules, 47 CFR § 1.5000 (a). Petitions for declaratory ruling may be filed electronically on the Internet through the International Bureau Filing System (IBFS) (with a copy attached hereto).
	If checked, and if the Applicant is relying on an affiliate's ruling for purposes of filing this application, include in the attachment required by Item 47 or Item 48a the citation(s) of the applicable declaratory ruling(s) by DA/FCC number, the FCC Record citation, if available, release date, and a statement that the Applicant is in compliance with the terms and conditions of the named affiliate's ruling and with the Commission's Rules. The Applicant must also include a certification of compliance signed by the named affiliate or other qualified entity as specified in 47 CFR § 1.5004(b). See Main Form Instructions for Items 47 or 48a, as applicable.
	The Applicant has not received a declaratory ruling approving its foreign ownership and is requesting a declaratory ruling under 47 CFR § 1.5004(b) in a petition filed contemporaneously with the Commission.
	If checked, include in the attachment required by Item 47 or 48a a copy of the petition for declaratory ruling filed contemporaneously with the Commission pursuant to 47 CFR § 1.5004(b). Petitions for declaratory ruling may be filed electronically on the Internet through the International Bureau Filing System (IBFS) (with a copy attached hereto).

Basic Qualification Questions				
49) Has the Applicant or any party to this application had any FCC station authorization, license or construction permit revoked or had any application for an initial, modification or renewal of FCC station authorization, license, or construct permit denied by the Commission?	ion (() <u>Y</u> es	<u>N</u> o
50) Has the Applicant or any party to this application, or any party directly or indirectly controlling the Applicant, ever been convicted of a felony by any state or federal court?		(<u>)Y</u> es	<u>N</u> o
51) Has any court finally adjudged the Applicant or any party directly or indirectly controlling the Applicant guilty of unlawfully monopolizing or attempting unlawfully to monopolize radio communication, directly or indirectly, through control of manufacture or sale of radio apparatus, exclusive traffic arrangement, or any other means or unfair methods of competition?		() <u>Y</u> es	<u>N</u> o
Note: If the answer to any of 49-51 is 'Y', attach an exhibit explaining the circumstances.				
Aeronautical Advisory Station (Unicom) Certification 52) () I certify that the station will be located on property of the airport to be served, and, in cases where the airport does not have, RCO, or FAA flight service station, that I have notified the owner of the airport and all aviation service organizations to within ten days prior to application.				:
Broadband Radio Service and Educational Broadband Service Cable Cross-Ownership			12.5	
53a) Will the requested facilities be used to provide multichannel video programming service?		(<u>)Y</u> es	
53b) If the answer to question 53a is 'Y', does the Applicant operate, control or have an attributable interest (as defined in 47 CFR § 27.1202) in a cable television system whose franchise area is located within the geographic service area of the requested facilities?		(<u>)Y</u> es	<u>N</u> o
Note: If the answer to question 53b is 'Y', attach an exhibit explaining how the Applicant complies with 47 CFR § 27.1202 or justifying a waiver of that rule. If a waiver of the Commission Rule(s) is being requested, Item 11a must be answered 'Y'.				
Broadband Radio Service and Educational Broadband Service (Part 27)				
54) (For EBS only) Does the Applicant comply with the programming requirements contained in 47 CFR § 27.1203?	((<u>)Y</u> es	<u>N</u> o
Note: If the answer to item 54 is 'N', attach an exhibit explaining how the Applicant complies with 47 CFR § 27.1203 of the Commission's Rules or justifying a waiver of that rule. If a waiver of the Commission Rule(s) is being requested, Item 11a must answered 'Y'.	t be			
55) (For BRS and EBS) Does the Applicant comply with 47 CFR §§ 27.50, 27.55, and 27.1221?	- (() <u>Y</u> es	<u>N</u> o
Note: If the answer to item 55 is 'N', attach an exhibit justifying a waiver of that rule(s). If a waiver of the Commission Rule(s) is being requested, Item 11a must be answered 'Y'.	S			
For Applicants Who Participated in an Auction				
56) Is the Applicant a qualifying rural wireless partnership or a member of a qualifying rural wireless partnership?		() <u>Y</u> es	<u>N</u> o
Note: If the answer to item 56 is 'Y' , attach an exhibit listing all mombers of the qualifying rural wireless partnership, including FRN numbers.	their			
For Renewal Applicants				
57) Operation/Performance Requirement Certification				
[For a site-based license]: Applicant certifies that it is continuing to operate consistent with its most recently filed construction notification (or most recent authorization, if no construction notification was required).	() <u>Y</u> e	s <u>N</u> o	
[For a geographic license, commercial service - licensee in its initial license term with an interim performance requirement]. Applicant certifies that it has met its interim performance requirement, that over the portion of the license term	() <u>Y</u> e	s <u>N</u> o	
following the interim performance requirement, it continues to use its facilities to provide at least the level of service required by its interim performance requirement, it has met its final performance requirement, and it continues to use its facilities to provide at least the level of service required by its final performance requirement through the end of the license term.				
For a geographic license, commercial service - licensee in its initial license term with no interim performance requirement]: Applicant certifies that it has met its final performance requirement and it continues to use its facilities to provide at least the level of service required by its final performance requirement through the end of the license term. [Note: licensee must provide a showing demonstrating that the final performance requirement has been met, either separately in a timely application for notification of completion of construction, or as part of its renewal application, depending on the radio service.]	() <u>Y</u> e	s <u>N</u> o	
For a geographic license, commercial service - licensee in any subsequent term]: Applicant certifies that it continues to use its facilities to provide at least the level of service required by its final performance requirement through the end of any subsequent license terms.	() <u>Y</u> e	s <u>N</u> o	
[For a geographic license, private systems - licensee in its initial license term with an interim performance requirement]: Applicant certifies that it has met its interim performance requirement, that over the portion of the license term following the interim performance requirement, it continues to use its facilities to further its private business or public interest/public safety communications needs at or above the level required to meet its interim performance requirement, it has met its final performance requirement, and it continues to use its facilities to provide at least the level of operation required by its final performance requirement through the end of the license term.	() <u>Y</u> e	s <u>N</u> o	
For a geographic license, private systems - licensee in its initial license term with no interim performance requirement]: Applicant certifies that it has met its final performance requirement, it continues to use its facilities to further its private business or public interest/public safefy communications needs, and it continues to use its facilities to provide at least the level of operation required by its final performance requirement through the end of the license term. [Note: licensee must provide a showing demonstrating that the final performance requirement has been met, either separately in a timely application for notification of completion of construction, or as part of its renewal application, depending on the radio service.]	() <u>Y</u> e	s <u>N</u> o	

For a geographic license, private systems - licensee in any subsequent term]: Applicant certifies that it continues to use s facilities to further its private business or public interest/public safety communications needs at or above the level required to neet its final performance requirement through the end of any subsequent license terms.	() <u>Y</u> es <u>N</u> o
For a partitioned or disaggregated license without a performance requirement, for the first renewal application filed fter effective date of the rules]: Applicant certifies that the partitioned and/or disaggregated license that is the subject of this enewal application has no separate performance requirement and that this is the first renewal of this license filed subsequent to be effective date of the rules.	() <u>Y</u> es <u>N</u> o
For a partitioned or disaggregated license without a performance requirement, for any subsequent renewal filings]: pplicant certifies that it continues to use its facilities to provide service or to further the applicant's private business or public nterest/public safety needs.	() <u>Y</u> es <u>N</u> o
discontinuance of Service Certification	
58) Applicant certifies that no permanent discontinuance of service or operation, as applicable, occurred during its current license term.	() <u>Y</u> es <u>N</u> o
Note: If the response to either item 57 or item 58 is 'N', attach an exhibit that demonstrates that over the course of the license term, the Applicant provided and continues to provide service to the public, or operated and continues to operate the license to meet the Applicant's private business or public interest/public safety communications needs. This exhibit must include a detailed description of the Applicant's provision of service or, when allowed under the relevant service rules or pursuant to waiver, use of the spectrum for private business or public interest/public safety communications needs, during the entire license period and address, as applicable: 1) the level and quality of service provided by the applicant (e.g., the population served, the area served, the number of subscribers, the services offered); (2) the date service commenced, whether service was ever interrupted, and the duration of any interruption or outage; (3) the extent to which service is provided to rural areas; (4) the extent to which service is provided to qualifying tribal land as defined in 47 CFR § 1.2110(e)(3)(i); and (5) any other factors associated with the level of service to the public. The licensee may note in its exhibit: 1) any grant(s) of waiver or extension of a performance deadline or license renewal subject to meeting a performance requirement; or 2) if the final performance deadline and/or expiration date for the license accelerated because the licensee did not meet an interim performance requirement.	
egulatory Compliance Certification [same for all]	() <u>Y</u> es <u>N</u> o
tegulatory Compliance Certification [same for all] 59) Applicant certifies that it has substantially complied with all applicable FCC rules, policies, and the Communications Act of 1934, as amended.	

- 1) The Applicant waives any claim to the use of any particular frequency or of the electromagnetic spectrum as against the regulatory power of the United States because of the previous use of the same, whether by license or otherwise, and requests an authorization in accordance with this application.
- 2) The Applicant certifies that grant of this application would not cause the Applicant to be in violation of any pertinent cross-ownership or attribution rules.*

 *If the Applicant has sought a waiver of any such rule in connection with this application, it may make this certification subject to the outcome of the waiver request.
- 3) The Applicant certifies that all statements made in this application and in the exhibits, attachments, or documents incorporated by reference are material, are part of this application, and are true, complete, correct, and made in good faith.
- 4) The Applicant certifies that neither the Applicant nor any other party to the application is subject to a denial of Federal benefits pursuant to § 5301 of the Anti-Drug Abuse Act of 1988, 21 U.S.C. § 862, because of a conviction for possession or distribution of a controlled substance. This certification does not apply to applications filed in services exempted under § 1.2002(c) of the rules, 47 CFR § 1.2002(c). See 47 CFR § 1.2002(b) for the definition of "party to the application" as used in this certification.
- 5) The Applicant certifies that it either (1) has current required ownership data on file with the Commission, (2) is filing updated ownership data simultaneously with this application, or (3) is not required to file ownership data under the Commission's Rules.
- 6) The Applicant certifies that the facilities, operations, and transmitters for which this authorization is hereby requested are either: (1) categorically excluded from routine environmental evaluation for RF exposure as set forth in 47 CFR § 1.1307(b); or, (2) have been found not to cause human exposure to levels of radiofrequency radiation in excess of the limits specified in 47 CFR §§ 1.1310 and 2.1093; or, (3) are the subject of one or more Environmental Assessments filed with the Commission.
- 7) The Applicant certifies that it has reviewed the appropriate Commission Rules defining eligibility to hold the requested license(s) and is eligible to hold the requested license(s).
- 8) The Applicant certifies that it is not in default on any payment for Commission licenses and that it is not delinquent on any non-tax debt owed to any federal agency.
- The Applicant certifies that the Applicant and all of the related individuals and entities required to be disclosed on this application and FCC Form 602 (FCC Ownership Disclosure Information for the Wireless Telecommunications Services) are not person(s) who have been, for reasons of national security, barred by any agency of the Federal Government from bidding on a contract, participating in an auction, or receiving a grant. This certification applies only to applications for licenses for spectrum that is required by Sections 6103, 6401-6403 of the Middle Class Tax Relief and Job Creation Act of 2012, codified at 47 U.S.C. §§ 309, 1413, 1451-1452, to be assigned by a system of competitive bidding under 47 U.S.C. § 309(j).

Signature 60)Typed or Printed Name of Party Authorized to Sign

First Name:	MI:	Last Name:		Suffix:
Jessica		Dunk		
61) Title: Assistant Secretary - Compliance				
Signature:			62) Date:	
Jessica Dunk			01/22/20	24

FAILURE TO SIGN THIS APPLICATION MAY RESULT IN DISMISSAL OF THE APPLICATION AND FORFEITURE OF ANY FEES PAID.

Upon grant of this license application, the Licensee may be subject to certain construction or coverage requirements. Failure to meet the construction or coverage requirements will result in termination of the license. Consult appropriate FCC regulations to determine the construction or coverage requirements that apply to the type of license requested in this application.

REFERENCE COPY

This is not an official FCC license. It is a record of public information contained in the FCC's licensing database on the date that this reference copy was generated. In cases where FCC rules require the presentation, posting, or display of an FCC license, this document may not be used in place of an official FCC license.



Federal Communications Commission Wireless Telecommunications Bureau

RADIO STATION AUTHORIZATION

LICENSEE: NEW CINGULAR WIRELESS PCS, LLC

ATTN: NATIONAL REGULATORY COMPLIANCE NEW CINGULAR WIRELESS PCS, LLC 208 S AKARD ST, 20F DALLAS, TX 75202

Call Sigu WPOJ770	File Number
Radio	Service
CW - PCS	Broadband

FCC Registration Number (FRN): 0003291192

Grant Date 07-15-2019	Effective Date 01-24-2024	Expiration Date 06-30-2029	Priut Date
Market Number BTA120		nel Block C	Sub-Market Designator 2
	Mark e Dyersburg-Ui		
st Build-out Date 06-30-2004	2nd Build-out Date	3rd Build-out Date	4th Build-out Date

Waivers/Conditions:

This authorization is subject to the condition that, in the event that systems using the same frequencies as granted herein are authorized in an adjacent foreign territory (Canada/United States), future coordination of any base station transmitters within 72 km (45 miles) of the United States/Canada border shall be required to eliminate any harmful interference to operations in the adjacent foreign territory and to ensure continuance of equal access to the frequencies by both countries.

Conditions:

Pursuant to §309(h) of the Communications Act of 1934, as amended, 47 U.S.C. §309(h), this license is subject to the following conditions: This license shall not vest in the licensee any right to operate the station nor any right in the use of the frequencies designated in the license beyond the term thereof nor in any other manner than authorized herein. Neither the license nor the right granted thereunder shall be assigned or otherwise transferred in violation of the Communications Act of 1934, as amended. See 47 U.S.C. § 310(d). This license is subject in terms to the right of use or control conferred by §706 of the Communications Act of 1934, as amended. See 47 U.S.C. §606.

This license may not authorize operation throughout the entire geographic area or spectrum identified on the hardcopy version. To view the specific geographic area and spectrum authorized by this license, refer to the Spectrum and Market Area information under the Market Tab of the license record in the Universal Licensing System (ULS). To view the license record, go to the ULS homepage at http://wireless.fcc.gov/uls/index.htm?job=home and select "License Search". Follow the instructions on how to search for license information.

Licensee Name: NEW CINGULAR WIRELESS PCS, LLC

Call Sign: WPOJ770 File Number: Print Date:

700 MHz Relicensed Area Information:

Market Name Buildout Deadline Buildout Notification Status

Submitted: 01/13/2023 at 18:08:22

File Number: 0010368092

FCC 601 Main Form

FCC Application for Radio Service Authorization: Wireless Telecommunications Bureau Public Safety and Homeland Security Bureau

Approved by OMB

3060 - 0798

See instructions for public burden estimate

1)	Radio Service Code:	1a) Existing Radio Service Code:		
	cw			
	eral Information			
2)	(Select only one) (AU) NE - New RO - Renewal Only MD - Modification AM - Amendment RM - Renewal/Modification of Lie	AU - Administrative Update ation WD - Withdrawal of Application cense RL - Registered Location/Link	NT - Required Notifica EX - Requests for Exte	
3a)	If this application is for a Demonstration License of atlach the required exhibit as described in the in			(N) <u>M S N/A</u>
3b)	If this application is for Special Temporary Author Refer to Rule 1.915 for an explanation of situation		otherwise enter 'N'.	(<u>)Y</u> es <u>N</u> o
4)	If this application is for an Amendment or Withdr currently on file with the FCC.	rawal, enter the file number of the pending app	olication	File Number
5)	If this application is for a Modification, Renewal or Administrative Update, enter the call sign of the lifthis is a request for Registered Location/Link, to	he existing FCC license.	· · · · · · · · · · · · · · · · · · ·	Call Sign WPOJ 770
6a)	If this application is for a New, Amendment, Ren authorization expiration date (this item is optional)		requested	MM DD
6b)	If this application is for a Renewal Only or Renew is the license used to provide service to custome purposes or to meet the licensee's public interes	ers (C), or is the license used for private busin	ic area license, ess (internal)	(<u>)C P</u>
7) Is	this application "major" as defined in § 1.929 of the radio service rules found in Parts 22 and 90 of certain site-specific applications. See the instruc	f the Commission's Rules? (NOTE: This que:		(<u>)Y</u> es <u>N</u> o
8)	Are attachments (other than associated schedules	s) being filed with this application?		(<u>)Y</u> es <u>N</u> o
Fees	, Waivers, and Exemptions			
9)	s the Applicant exempt from FCC application fees	s?		(N) <u>Y</u> es <u>N</u> o
10)	Is the Applicant exempt from FCC regulatory fee:	s?		(N) <u>Y</u> es <u>N</u> o
11)	Does this application include a request for a Wair Rule(s)? If 'Yes', attach an exhibit providing rule circumstances.			(N) <u>Y</u> es <u>N</u> o
12)	Are the frequencies or parameters requested in t previously approved by waiver, or functionally in			(<u>)Y</u> es <u>N</u> o

Applicant Information										
13) FCC Registration Number (FRN):										
0003291192										
14) Applicant/Licensee Legal Entity Type: (Select One) ()Individual ()Unincorporated Association		st ()Gov	emi	nent Entity	()Corpore	ation	(X)Limited	Liability	Company
()General Partnership ()Limited Partnersh	ip ()L	imited	Liability	γ Ρε	ırtnership	()Consort	ium			
					·	, ,				
() Other:					4 6				1 /	Waa Na
 If the Licensee name is being updated, is the updated party and for which proper Commission approva 	ate a resu al has no	ılt from t been	the sa receiv	le (d /ed	or transfer or proper	of control) of the notification not	e licens : provid	se(s) to ded?	(<u>)Y</u> es <u>N</u> o
16) First Name (if individual):	T	MI:	Last N	lam	e:				Suffix	
17) Legal Entity Name (if other than individual):				—						
NEW CINGULAR WIRELESS PCS, LLC										
18) Attention To:										
FCC Group										
19) P.O. Box:	And/Or	20)	Street /	Add	ress:					
			208 S .	. Al	card St. 2	:0F				
21) City:						22) State:		23) Zip Coo	de:	
Dallas						тх		75202		
24) Telephone Number:				25	5) Fax:			<u> </u>		
(855)699-7073					(214)74	6-6410				
26) E-Mail Address:					• •					
FCCMW@att.com										
27) Demographics (Optional)										
Race:	Ethnic						Gen			
()American Indian or Alaska Native)Hispar	nic or L	.atin	0		()Male		
()Asian	())Not Hi	ispanic	огl	_atino		()Female		
()Black or African-American										
()Native Hawaiian or Other Pacific Islander										
()White										
eal Party in Interest										
28) Name of Real Party in Interest of Applicant (If differ Applicant):	rent from			29) FCC Reg	jistration Numb	er (FRN	l) of Real Par	rty in Int	erest:
				—						
ontact Information (If different from the Applicant)) Check here if same as Applicant.										
30) First Name:		MI:	La	ast N	Name:					Suffix:
Cecil		J	N N	/lati	new					
31) Company Name: AT&T Services, Inc.				_						
32) Attention To:				—						
FCC Group										
33) P.O. Box:	And		Street A							
	/Or	2	บช S	AK	ard St. 20					
35) City: Dallas					36) State:				p Code: 202	
38) Telephone Number: (855)699-7073				39)	Fax: (214)740	6-6410				
40) E-Mail Address: FCCMW@att.com					-					

R	Regulatory Status										
Γ	41) This filing is for au	uthorization to provide	or use the follow	ing type(s) of ra	dio service	offering (enter al	l that apply):				
	(<u>)C</u> ommon Carrier	r (<u>)N</u> on-Comn	non Carrier () <u>P</u> rivate, inte	rnal comm	unications () <u>B</u> roadcast	Services	()	Band M	anager
T	ype of Radio Service	•									
Γ	42) This filing is for au	uthorization to provide	the following typ	e(s) of radio ser	vice (choos	se all that apply):					
	(<u>)F</u> ixed	(<u>)M</u> obile	(<u>)R</u> a	diolocation	() <u>S</u> atellite (sound) () <u>B</u> roadcas	st Servic	es	
Γ	43) Does the Applicar	nt propose to provide	service interconn	ected to the pub	lic telepho	ne network?			() <u>Y</u> es	<u>N</u> o
	lien Ownership Que	, .			explaining	the circumstan	ces. In pre	paring the a	ittachm	ent, refe	er to
Γ	44) Is the Applicant a	foreign government o	r the representat	ive of any foreig	n governm	ent?			() <u>Y</u> es	<u>N</u> o
r	45) Is the Applicant a	n alien or the represe	ntative of an alier	1?					() <u>Y</u> es	<u>N</u> o
ľ	46) Is the Applicant a	corporation organized	under the laws	of any foreign go	overnment'	?			() <u>Y</u> es	<u>N</u> o
l	47) Is the Applicant a their representatives, foreign country?	•					,		() <u>Y</u> es	<u>N</u> o

owned	s the Applicant directly or indirectly controlled by any other corporation of which more than one-fourth of the capital stock () Yes No is of record or voted by aliens or their representatives, or by a foreign government or representative thereof, or by any ration organized under the laws of a foreign country?
48b) II	f the answer to 47 or 48a is 'Y' select one of the choices below.
	The Applicant is exempt from the provisions of Section 310(b).
	It is not necessary to file a petition for declaratory ruling if the Applicant includes in the attachment required by Item 47 or Item 48a a showing that the requested license(s) is exempt from the provisions of Section 310(b).
	The Applicant has received a declaratory ruling(s) approving its foreign ownership, and the application involves only the acquisition of additional spectrum for the provision of a wireless service in a geographic coverage area for which the Applicant has been previously authorized.
	If checked, include in the attachment required by Item 47 or Item 48a the citation(s) of the applicable declaratory ruling(s) by DA/FCC number, the FCC Record citation, if available, release date, and a statement that there has been no change in the foreign ownership of the Applicant since the issuance of its ruling.
	The Applicant: (i) has received a declaratory ruling(s) approving its foreign ownership, but is not able to make the certification specified immediately above; or (ii) is an "affiliate" of a Licensee or Lessee/Sublessee that received a declaratory ruling(s) under 47 CFR § 1.5000(a) and is relying on the affiliate's ruling for purposes of filing this application as permitted under the affiliate's ruling and 47 CFR § 1.5004(b)
	If checked, and if the Applicant received its declaratory ruling(s) on or after August 9, 2013, include in the attachment required by Item 47 or Item 48a the citation(s) of the Applicant's declaratory ruling(s) by DA/FCC number, the FCC Record citation, if available, release date, and a statement that the Applicant is in compliance with the terms and conditions of its ruling and with the Commission's Rules.
	If checked, and if the Applicant received its declaratory ruling(s) prior to August 9, 2013, include in the attachment required by Item 48a a copy of a petition for declaratory ruling filed contemporaneously with the Commission to extend the Applicant's existing ruling(s) to cover the same radio service(s) and geographic coverage area(s) involved in the application. Alternatively, the Applicant may request a new declaratory ruling pursuant to Section 1.5000(a) of the Commission's Rules, 47 CFR § 1.5000 (a). Petitions for declaratory ruling may be filed electronically on the Internet through the International Bureau Filing System (IBFS) (with a copy attached hereto).
	If checked, and if the Applicant is relying on an affiliate's ruling for purposes of filing this application, include in the attachment required by Item 47 or Item 48a the citation(s) of the applicable declaratory ruling(s) by DA/FCC number, the FCC Record citation, if available, release date, and a statement that the Applicant is in compliance with the terms and conditions of the named affiliate's ruling and with the Commission's Rules. The Applicant must also include a certification of compliance signed by the named affiliate or other qualified entity as specified in 47 CFR § 1.5004(b). See Main Form Instructions for Items 47 or 48a, as applicable.
	The Applicant has not received a declaratory ruling approving its foreign ownership and is requesting a declaratory ruling under 47 CFR § 1.5004(b) in a petition filed contemporaneously with the Commission.
	If checked, include in the attachment required by Item 47 or 48a a copy of the petition for declaratory ruling filed contemporaneously with the Commission pursuant to 47 CFR § 1.5004(b). Petitions for declaratory ruling may be filed electronically on the Internet through the International Bureau Filing System (IBFS) (with a copy attached hereto).

Basic Qualification Questions			
49) Has the Applicant or any party to this application had any FCC station authorization, license or construction permit revoked or had any application for an initial, modification or renewal of FCC station authorization, license, or construction permit denied by the Commission?	on () <u>Y</u> es	<u>N</u> o
50) Has the Applicant or any party to this application, or any party directly or indirectly controlling the Applicant, ever been convicted of a felony by any state or federal court?	(<u>)Y</u> es	<u>N</u> o
51) Has any court finally adjudged the Applicant or any party directly or indirectly controlling the Applicant guilty of unlawfully monopolizing or attempting unlawfully to monopolize radio communication, directly or indirectly, through control of manufacture or sale of radio apparatus, exclusive traffic arrangement, or any other means or unfair methods of competition?	() <u>Y</u> es	<u>N</u> o
Note: If the answer to any of 49-51 is 'Y', attach an exhibit explaining the circumstances.			
Aeronautical Advisory Station (Unicom) Certification 52) () I certify that the station will be located on property of the airport to be served, and, in cases where the airport does not be tower, RCO, or FAA flight service station, that I have notified the owner of the airport and all aviation service organizations located within ten days prior to application.			
Broadband Radio Service and Educational Broadband Service Cable Cross-Ownership 53a) Will the requested facilities be used to provide multichannel video programming service?) Y es	Mo
	(7—	
53b) If the answer to question 53a is "Y", does the Applicant operate, control or have an attributable interest (as defined in 47 CFR § 27.1202) in a cable television system whose franchise area is located within the geographic service area of the requested facilities?	(<u>)Y</u> es	<u>M</u> O
Note: If the answer to question 53b is 'Y', attach an exhibit explaining how the Applicant complies with 47 CFR § 27.1202 or justifying a waiver of that rule. If a waiver of the Commission Rule(s) is being requested, Item 11a must be answered 'Y'.			
Broadband Radio Service and Educational Broadband Service (Part 27)			
54) (For EBS only) Does the Applicant comply with the programming requirements contained in 47 CFR § 27.1203?	() <u>Y</u> es	<u>N</u> o
Note: If the answer to item 54 is 'N', attach an exhibit explaining how the Applicant complies with 47 CFR § 27.1203 of the Commission's Rules or justifying a waiver of that rule. If a waiver of the Commission Rule(s) is being requested, Item 11a must answered 'Y'.	be		
55) (For BRS and EBS) Does the Applicant comply with 47 CFR §§ 27.50, 27.55, and 27.1221?	() <u>Y</u> es	<u>N</u> o
Note: If the answer to item 55 is 'N', attach an exhibit justifying a waiver of that rule(s). If a waiver of the Commission Rule(s) is being requested, Item 11a must be answered 'Y'.	>		
For Applicants Who Participated in an Auction			
56) Is the Applicant a qualifying rural wireless partnership or a member of a qualifying rural wireless partnership?	() <u>Y</u> es	<u>N</u> o
Note: If the answer to item 56 is 'Y', attach an exhibit listing all mombers of the qualifying rural wireless partnership, including the FRN numbers.	:heir		
For Renewal Applicants			
_57) Operation/Performance Requirement Certification			
[For a site-based license]: Applicant certifies that it is continuing to operate consistent with its most recently filed construction notification (or most recent authorization, if no construction notification was required).	()	<u>Y</u> es <u>N</u> o	
[For a geographic license, commercial service - licensee in its initial license term with an interim performance requirement]: Applicant certifies that it has met its interim performance requirement, that over the portion of the license term	()	<u>Y</u> es <u>N</u> o	
following the interim performance requirement, it continues to use its facilities to provide at least the level of service required by its interim performance requirement, it has met its final performance requirement, and it continues to use its facilities to provide at least the level of service required by its final performance requirement through the end of the license term.			
For a geographic license, commercial service - licensee in its initial license term with no interim performance requirement]: Applicant certifies that it has met its final performance requirement and it continues to use its facilities to provide at least the level of service required by its final performance requirement through the end of the license term. [Note: licensee must provide a showing demonstrating that the final performance requirement has been met, either separately in a timely application for notification of completion of construction, or as part of its renewal application, depending on the radio service.]	()	<u>Y</u> es <u>N</u> o	
[For a geographic license, commercial service - licensee in any subsequent term]: Applicant certifies that it continues to use its facilities to provide at least the level of service required by its final performance requirement through the end of any subsequent license terms.	()	<u>Y</u> es <u>N</u> o	
[For a geographic license, private systems - licensee in its initial license term with an interim performance requirement]: Applicant certifies that it has met its interim performance requirement, that over the portion of the license term following the interim performance requirement, it continues to use its facilities to further its private business or public interest/public safety communications needs at or above the level required to meet its interim performance requirement, it has met its final performance requirement, and it continues to use its facilities to provide at least the level of operation required by its final performance requirement through the end of the license term.	()	<u>Y</u> es <u>N</u> o	
For a geographic license, private systems - licensee in its initial license term with no interim performance requirement]: Applicant certifies that it has met its final performance requirement, it continues to use its facilities to further its private business or public interest/public safefy communications needs, and it continues to use its facilities to provide at least the level of operation required by its final performance requirement through the end of the license term. [Note: licensee must provide a showing demonstrating that the final performance requirement has been met, either separately in a timely application for notification of completion of construction, or as part of its renewal application, depending on the radio service.]	()	<u>Y</u> es <u>N</u> o	

For a geographic license, private systems - licensee in any subsequent term]: Applicant certifies that it continues to use is facilities to further its private business or public interest/public safety communications needs at or above the level required to neet its final performance requirement through the end of any subsequent license terms.	() <u>Y</u> es <u>N</u> o
For a partitioned or disaggregated license without a performance requirement, for the first renewal application filed fter effective date of the rules]: Applicant certifies that the partitioned and/or disaggregated license that is the subject of this enewal application has no separate performance requirement and that this is the first renewal of this license filed subsequent to be effective date of the rules.	() <u>Y</u> es <u>N</u> o
For a partitioned or disaggregated license without a performance requirement, for any subsequent renewal filings]: pplicant certifies that it continues to use its facilities to provide service or to further the applicant's private business or public atterest/public safety needs.	() <u>Y</u> es <u>N</u> o
iscontinuance of Service Certification	
58) Applicant certifies that no permanent discontinuance of service or operation, as applicable, occurred during its current license term.	() <u>Y</u> es <u>N</u> o
Note: If the response to either item 57 or item 58 is 'N', attach an exhibit that demonstrates that over the course of the license term, the Applicant provided and continues to provide service to the public, or operated and continues to operate the license to meet the Applicant's private business or public interest/public safety communications needs. This exhibit must include a detailed description of the Applicant's provision of service or, when allowed under the relevant service rules or pursuant to waiver, use of the spectrum for private business or public interest/public safety communications needs, during the entire license period and address, as applicable: 1) the level and quality of service provided by the applicant (e.g., the population served, the area served, the number of subscribers, the services offered); (2) the date service commenced, whether service was ever interrupted, and the duration of any interruption or outage; (3) the extent to which service is provided to rural areas; (4) the extent to which service is provided to qualifying tribal land as defined in 47 CFR § 1.2110(e)(3)(i); and (5) any other factors associated with the level of service to the public. The licensee may note in its exhibit: 1) any grant(s) of waiver or extension of a performance deadline or license renewal subject to meeting a performance requirement; or 2) if the final performance deadline and/or expiration date for the license accelerated because the licensee did not meet an interim performance requirement.	
egulatory Compliance Certification [same for all]	() <u>Y</u> es <u>N</u> o
egulatory Compliance Certification [same for all] 59) Applicant certifies that it has substantially complied with all applicable FCC rules, policies, and the Communications Act of 1934, as amended.	

- 1) The Applicant waives any claim to the use of any particular frequency or of the electromagnetic spectrum as against the regulatory power of the United States because of the previous use of the same, whether by license or otherwise, and requests an authorization in accordance with this application.
- 2) The Applicant certifies that grant of this application would not cause the Applicant to be in violation of any pertinent cross-ownership or attribution rules.*

 *If the Applicant has sought a waiver of any such rule in connection with this application, it may make this certification subject to the outcome of the waiver request.
- 3) The Applicant certifies that all statements made in this application and in the exhibits, attachments, or documents incorporated by reference are material, are part of this application, and are true, complete, correct, and made in good faith.
- 4) The Applicant certifies that neither the Applicant nor any other party to the application is subject to a denial of Federal benefits pursuant to § 5301 of the Anti-Drug Abuse Act of 1988, 21 U.S.C. § 862, because of a conviction for possession or distribution of a controlled substance. This certification does not apply to applications filed in services exempted under § 1.2002(c) of the rules, 47 CFR § 1.2002(c). See 47 CFR § 1.2002(b) for the definition of "party to the application" as used in this certification.
- 5) The Applicant certifies that it either (1) has current required ownership data on file with the Commission, (2) is filing updated ownership data simultaneously with this application, or (3) is not required to file ownership data under the Commission's Rules.
- 6) The Applicant certifies that the facilities, operations, and transmitters for which this authorization is hereby requested are either: (1) categorically excluded from routine environmental evaluation for RF exposure as set forth in 47 CFR § 1.1307(b); or, (2) have been found not to cause human exposure to levels of radiofrequency radiation in excess of the limits specified in 47 CFR §§ 1.1310 and 2.1093; or, (3) are the subject of one or more Environmental Assessments filed with the Commission.
- 7) The Applicant certifies that it has reviewed the appropriate Commission Rules defining eligibility to hold the requested license(s) and is eligible to hold the requested license(s).
- 8) The Applicant certifies that it is not in default on any payment for Commission licenses and that it is not delinquent on any non-tax debt owed to any federal agency.
- The Applicant certifies that the Applicant and all of the related individuals and entities required to be disclosed on this application and FCC Form 602 (FCC Ownership Disclosure Information for the Wireless Telecommunications Services) are not person(s) who have been, for reasons of national security, barred by any agency of the Federal Government from bidding on a contract, participating in an auction, or receiving a grant. This certification applies only to applications for licenses for spectrum that is required by Sections 6103, 6401-6403 of the Middle Class Tax Relief and Job Creation Act of 2012, codified at 47 U.S.C. §§ 309, 1413, 1451-1452, to be assigned by a system of competitive bidding under 47 U.S.C. § 309(j).

Signature

60)Typed or Printed Name of Party Authorized to Sign First Name: MI: Last Name: Suffix: Cecil Mathew 61) Title: **Assistant Secretary - Compliance** Signature: 62) Date: Cecil 01/13/2023 Mathew FAILURE TO SIGN THIS APPLICATION MAY RESULT IN DISMISSAL OF THE APPLICATION AND FORFEITURE OF ANY FEES PAID. Upon grant of this license application, the Licensee may be subject to certain construction or coverage requirements. Failure to meet the construction or coverage requirements will result in termination of the license. Consult appropriate FCC regulations to determine the construction or coverage requirements that apply to the type of license requested in this application.

Submitted: 01/23/2024 at 17:43:02

File Number: 0010873884

FCC 601

Main Form

FCC Application for Radio Service Authorization: Wireless Telecommunications Bureau Public Safety and Homeland Security Bureau

Approved by OMB

3060 - 0798

See instructions for public burden estimate

1)	Radio Service Code:	1a) Existing Radio Service Code:	F
	CW		
Gen	eral Information		
2)	(Select only one) (A NE - New MD - Modification AM - Amendment	RO - Renewal Only RM - Renewal/Modification CA - Cancellation of License AU - Administrative Update WD - Withdrawal of Application RL - Registered Location/Link NT - Required EX - Requests	Notifications for Extension of Time
3a)	If this application is for a attach the required exhi	Demonstration License or a S pecial Temporary Authorization (STA), enter the code and ibit as described in the instructions. Otherwise enter ' N/A ' (Not Applicable).	(N) <u>M S N/A</u>
3b)		Special Temporary Authority due to an emergency situation, enter 'Y'; otherwise enter 'N an explanation of situations considered to be an emergency.	'. () <u>Y</u> es <u>N</u> o
4)	If this application is for a currently on file with the	an Amendment or Withdrawal, enter the file number of the pending application e FCC.	File Number
5)	or Administrative Updat If this is a request for Re	a Modification, Renewal Only, Renewal/Modification, Cancellation of License, , te, enter the call sign of the existing FCC license. egistered Location/Link, enter the FCC call sign assigned to the geographic license.	Call Sign WPOJ 770
6a)		a New, Amendment, Renewal Only, or Renewal/Modification, enter the requested date (this item is optional).	MM DD
6b)	is the license used to pr	a Renewal Only or Renewal/Modification and the license is a geographic area license, rovide service to customers (C), or is the license used for private business (internal) elicensee's public interest/public safely communications needs (P)?	() <u>C</u> <u>P</u>
7) Is	radio service rules four	as defined in § 1.929 of the Commission's Rules when read in conjunction with the applical and in Parts 22 and 90 of the Commission's Rules? (NOTE: This question only applies blications. See the instructions for applicability and full text of § 1.929).	
8)	Are attachments (other th	han associated schedules) being filed with this application?	(<u>)Y</u> es <u>N</u> o
	, Waivers, and Exempti		
9)	s the Applicant exempt fr	rom FCC application fees?	(N) <u>Y</u> es <u>N</u> o
10)	Is the Applicant exempt	from FCC regulatory fees?	(N) <u>Y</u> es <u>N</u> o
11)		clude a request for a Waiver of the Commission's h an exhibit providing rule number(s) and explaining	(N) <u>Y</u> es <u>N</u> o
12)		parameters requested in this filing covered by grandfathered privileges, y waiver, or functionally integrated with an existing station?	(<u>)Y</u> es <u>N</u> o

Applicant Information										
13) FCC Registration Number (FRN):										
0003291192										
14) Applicant/Licensee Legal Entity Type: (Select Ond ()Individual ()Unincorporated Association		st ()Gov	/emr	ment Entity	()Corpor	ation	(X)Limited	Liability	Company
()General Partnership ()Limited Partners	hip ()L	imited	Liabilit	γ Ρε	artnership	()Consort	tium			
, ,	,			,		,,,,,,,,,,,,,,,,,,,,,,,,,,,,,,,,,,,,,,,				
() Other:									1 (W N-
15) If the Licensee name is being updated, is the updated and for which proper Commission approvements.	late a resu Mai has no	ılt from t been	the sa	ile (d ved	or transfer or proper	of control) of the notification not	e licens t provid	se(s) to ded?	() <u>Y</u> es <u>N</u> o
16) First Name (if individual):		MI:	Last N	Vam	e:				Suffix	·- ·-
17) Legal Entity Name (if other than individual):										
New Cingular Wireless PCS, LLC										
18) Attention To:										
National Regulatory Compliance										
19) P.O. Box:	And/Or	20)	Street	Add	ress:					
			208 S	Ak	ard St, 2	0F				
21) City:						22) State:		23) Zip Coo	de:	
Dallas						TX		75202		
24) Telephone Number:				25) Fax:					
(855)699-7073		(214)74	6-6410							
26) E-Mail Address:										
FCCMW@att.com										
27) Demographics (Optional)										
Race:	Ethnie						Gen			
()American Indian or Alaska Native)Hispar	nic or L	_atın	10		1)Male		
()Asian	())Not Hi	ispanic	: or L	_atino		()Female		
()Black or African-American										
()Native Hawaiian or Other Pacific Islander										
()White										
eal Party in Interest										
28) Name of Real Party in Interest of Applicant (If diff Applicant):	erent from			29) FCC Reg	gistration Numb	er (FRN	l) of Real Par	rty in Int	erest:
ontact Information (If different from the Applicant)) Check here if same as Applicant.										
30) First Name:		MI:	Lá	ast N	Name:					Suffix:
Jessica		J	0	Dun	k					
31) Company Name: AT&T Services, Inc.										
32) Attention To:										
33) P.O. Box:	And	34) S	Street A	Addr	ess:					
· · · · · · · · · · · · · · · · · · ·	/Or				rd S t, 20	F				
35) City:				\neg	36) State			37) Zij	p Code:	
Dallas					TX				202	
38) Telephone Number: (855)699-7073				39)	Fax: (214)740	6-6410				
40) E-Mail Address: FCCMW@att.com					· · · · · · · · · · · · · · · · · · ·					

Re	gulatory Status	3												
4	1) This filing is fo	or authoriz	ation to provide	or use the f	ollowii	ng type(s) of	radio servic	e offering (e	nter all th	nat apply):				
(<u>)C</u> ommon Ca	arrier () <u>N</u> on-Comm	on Carrier	() <u>P</u> rivate, in	iternal comm	nunications	()	<u>Broadcast</u>	Services	() <u>B</u> and <u>N</u>	anager
Туј	pe of Radio Sei	rvice												
42	2) This filing is fo	or authoriz	ation to provide	the following	g type	(s) of radio s	ervice (choo	se all that a	pply):					
(<u>)F</u> ixed	(<u>)M</u> obile	(<u>)R</u> ad	liolocation	() <u>S</u> atellite (sound)	() <u>B</u> roadca	st Servi	ces	
43	3) Does the App	olicant prop	ose to provide s	ervice inter	conne	cted to the p	ublic telepho	ne network	?			{) <u>Y</u> es	<u>N</u> o
			(If any answer				nt explainin	g the circu	mstance	es. In pre	paring the	attachn	nent, ref	er to
44	4) Is the Applica	int a foreig	n government or	the represe	entativ	e of any fore	eign governn	nent?				() <u>Y</u> es	<u>N</u> o
43	5) Is the Applica	int an alier	or the represen	tative of an	alien?	,						() <u>Y</u> es	<u>N</u> o
46	6) Is the Applica	int a corpo	ration organized	under the l	aws o	f any foreign	government	?				{) <u>Y</u> es	<u>N</u> o
th			ration of which n a foreign govern							-		() <u>Y</u> e:	<u> М</u> о

wned	s the Applicant directly or indirectly controlled by any other corporation of which more than one-fourth of the capital stock () Yes No is of record or voted by aliens or their representatives, or by a foreign government or representative thereof, or by any ration organized under the laws of a foreign country?
48b) I	f the answer to 47 or 48a is 'Y' select one of the choices below.
	The Applicant is exempt from the provisions of Section 310(b).
	It is not necessary to file a petition for declaratory ruling if the Applicant includes in the attachment required by Item 47 or Item 48a a showing that the requested license(s) is exempt from the provisions of Section 310(b).
	The Applicant has received a declaratory ruling(s) approving its foreign ownership, and the application involves only the acquisition of additional spectrum for the provision of a wireless service in a geographic coverage area for which the Applicant has been previously authorized.
	If checked, include in the attachment required by Item 47 or Item 48a the citation(s) of the applicable declaratory ruling(s) by DA/FCC number, the FCC Record citation, if available, release date, and a statement that there has been no change in the foreign ownership of the Applicant since the issuance of its ruling.
	The Applicant: (i) has received a declaratory ruling(s) approving its foreign ownership, but is not able to make the certification specified immediately above; or (ii) is an "affiliate" of a Licensee or Lessee/Sublessee that received a declaratory ruling(s) under 47 CFR § 1.5000(a) and is relying on the affiliate's ruling for purposes of filing this application as permitted under the affiliate's ruling and 47 CFR § 1.5004(b)
	If checked, and if the Applicant received its declaratory ruling(s) on or after August 9, 2013, include in the attachment required by Item 47 or Item 48a the citation(s) of the Applicant's declaratory ruling(s) by DA/FCC number, the FCC Record citation, if available, release date, and a statement that the Applicant is in compliance with the terms and conditions of its ruling and with the Commission's Rules.
	If checked, and if the Applicant received its declaratory ruling(s) prior to August 9, 2013, include in the attachment required by Item 48a a copy of a petition for declaratory ruling filed contemporaneously with the Commission to extend the Applicant's existing ruling(s) to cover the same radio service(s) and geographic coverage area(s) involved in the application. Alternatively, the Applicant may request a new declaratory ruling pursuant to Section 1.5000(a) of the Commission's Rules, 47 CFR § 1.5000 (a). Petitions for declaratory ruling may be filed electronically on the Internet through the International Bureau Filing System (IBFS) (with a copy attached hereto).
	If checked, and if the Applicant is relying on an affiliate's ruling for purposes of filing this application, include in the attachment required by Item 47 or Item 48a the citation(s) of the applicable declaratory ruling(s) by DA/FCC number, the FCC Record citation, if available, release date, and a statement that the Applicant is in compliance with the terms and conditions of the named affiliate's ruling and with the Commission's Rules. The Applicant must also include a certification of compliance signed by the named affiliate or other qualified entity as specified in 47 CFR § 1.5004(b). See Main Form Instructions for Items 47 or 48a, as applicable.
	The Applicant has not received a declaratory ruling approving its foreign ownership and is requesting a declaratory ruling under 47 CFR § 1.5004(b) in a petition filed contemporaneously with the Commission.
	If checked, include in the attachment required by Item 47 or 48a a copy of the petition for declaratory ruling filed contemporaneously with the Commission pursuant to 47 CFR § 1.5004(b). Petitions for declaratory ruling may be filed electronically on the Internet through the International Bureau Filing System (IBFS) (with a copy attached hereto).

Basic Qualification Questions			
49) Has the Applicant or any party to this application had any FCC station authorization, license or construction permit revoked or had any application for an initial, modification or renewal of FCC station authorization, license, or construction permit denied by the Commission?	on () <u>Y</u> es	<u>N</u> o
50) Has the Applicant or any party to this application, or any party directly or indirectly controlling the Applicant, ever been convicted of a felony by any state or federal court?	(<u>)Y</u> es	<u>N</u> o
51) Has any court finally adjudged the Applicant or any party directly or indirectly controlling the Applicant guilty of unlawfully monopolizing or attempting unlawfully to monopolize radio communication, directly or indirectly, through control of manufacture or sale of radio apparatus, exclusive traffic arrangement, or any other means or unfair methods of competition?	() <u>Y</u> es	<u>N</u> o
Note: If the answer to any of 49-51 is 'Y', attach an exhibit explaining the circumstances.			
Aeronautical Advisory Station (Unicom) Certification 52) () I certify that the station will be located on property of the airport to be served, and, in cases where the airport does not be tower, RCO, or FAA flight service station, that I have notified the owner of the airport and all aviation service organizations located within ten days prior to application.			
Broadband Radio Service and Educational Broadband Service Cable Cross-Ownership 53a) Will the requested facilities be used to provide multichannel video programming service?) Y es	No
	(7—	
53b) If the answer to question 53a is "Y", does the Applicant operate, control or have an attributable interest (as defined in 47 CFR § 27.1202) in a cable television system whose franchise area is located within the geographic service area of the requested facilities?	(<u>)Y</u> es	<u>N</u> O
Note: If the answer to question 53b is 'Y', attach an exhibit explaining how the Applicant complies with 47 CFR § 27.1202 or justifying a waiver of that rule. If a waiver of the Commission Rule(s) is being requested, Item 11a must be answered 'Y'.			
Broadband Radio Service and Educational Broadband Service (Part 27)			
54) (For EBS only) Does the Applicant comply with the programming requirements contained in 47 CFR § 27.1203?	() <u>Y</u> es	<u>N</u> o
Note: If the answer to item 54 is 'N', attach an exhibit explaining how the Applicant complies with 47 CFR § 27.1203 of the Commission's Rules or justifying a waiver of that rule. If a waiver of the Commission Rule(s) is being requested, Item 11a must answered 'Y'.	be		
55) (For BRS and EBS) Does the Applicant comply with 47 CFR §§ 27.50, 27.55, and 27.1221?	() <u>Y</u> es	<u>N</u> o
Note: If the answer to item 55 is 'N', attach an exhibit justifying a waiver of that rule(s). If a waiver of the Commission Rule(s) is being requested, Item 11a must be answered 'Y'.	>		
For Applicants Who Participated in an Auction			
56) Is the Applicant a qualifying rural wireless partnership or a member of a qualifying rural wireless partnership?	() <u>Y</u> es	<u>N</u> o
Note: If the answer to item 56 is 'Y', attach an exhibit listing all mombers of the qualifying rural wireless partnership, including the FRN numbers.	:heir		
For Renewal Applicants			
_57) Operation/Performance Requirement Certification			
[For a site-based license]: Applicant certifies that it is continuing to operate consistent with its most recently filed construction notification (or most recent authorization, if no construction notification was required).	()	<u>Y</u> es <u>N</u> o	
[For a geographic license, commercial service - licensee in its initial license term with an interim performance requirement]: Applicant certifies that it has met its interim performance requirement, that over the portion of the license term	()	<u>Y</u> es <u>N</u> o	
following the interim performance requirement, it continues to use its facilities to provide at least the level of service required by its interim performance requirement, it has met its final performance requirement, and it continues to use its facilities to provide at least the level of service required by its final performance requirement through the end of the license term.			
For a geographic license, commercial service - licensee in its initial license term with no interim performance requirement]: Applicant certifies that it has met its final performance requirement and it continues to use its facilities to provide at least the level of service required by its final performance requirement through the end of the license term. [Note: licensee must provide a showing demonstrating that the final performance requirement has been met, either separately in a timely application for notification of completion of construction, or as part of its renewal application, depending on the radio service.]	()	<u>Y</u> es <u>N</u> o	
[For a geographic license, commercial service - licensee in any subsequent term]: Applicant certifies that it continues to use its facilities to provide at least the level of service required by its final performance requirement through the end of any subsequent license terms.	()	Yes No	
[For a geographic license, private systems - licensee in its initial license term with an interim performance requirement]: Applicant certifies that it has met its interim performance requirement, that over the portion of the license term following the interim performance requirement, it continues to use its facilities to further its private business or public interest/public safety communications needs at or above the level required to meet its interim performance requirement, it has met its final performance requirement, and it continues to use its facilities to provide at least the level of operation required by its final performance requirement through the end of the license term.	()	<u>Y</u> es <u>N</u> o	
For a geographic license, private systems - licensee in its initial license term with no interim performance requirement]: Applicant certifies that it has met its final performance requirement, it continues to use its facilities to further its private business or public interest/public safefy communications needs, and it continues to use its facilities to provide at least the level of operation required by its final performance requirement through the end of the license term. [Note: licensee must provide a showing demonstrating that the final performance requirement has been met, either separately in a timely application for notification of completion of construction, or as part of its renewal application, depending on the radio service.]	()	<u>Y</u> es <u>N</u> o	

For a geographic license, private systems - licensee in any subsequent term]: Applicant certifies that it continues to use s facilities to further its private business or public interest/public safety communications needs at or above the level required to neet its final performance requirement through the end of any subsequent license terms.	() <u>Y</u> es <u>N</u> o
For a partitioned or disaggregated license without a performance requirement, for the first renewal application filed fter effective date of the rules]: Applicant certifies that the partitioned and/or disaggregated license that is the subject of this enewal application has no separate performance requirement and that this is the first renewal of this license filed subsequent to be effective date of the rules.	() <u>Y</u> es <u>N</u> o
For a partitioned or disaggregated license without a performance requirement, for any subsequent renewal filings]: pplicant certifies that it continues to use its facilities to provide service or to further the applicant's private business or public nterest/public safety needs.	() <u>Y</u> es <u>N</u> o
discontinuance of Service Certification	
58) Applicant certifies that no permanent discontinuance of service or operation, as applicable, occurred during its current license term.	() <u>Y</u> es <u>N</u> o
Note: If the response to either item 57 or item 58 is 'N', attach an exhibit that demonstrates that over the course of the license term, the Applicant provided and continues to provide service to the public, or operated and continues to operate the license to meet the Applicant's private business or public interest/public safety communications needs. This exhibit must include a detailed description of the Applicant's provision of service or, when allowed under the relevant service rules or pursuant to waiver, use of the spectrum for private business or public interest/public safety communications needs, during the entire license period and address, as applicable: 1) the level and quality of service provided by the applicant (e.g., the population served, the area served, the number of subscribers, the services offered); (2) the date service commenced, whether service was ever interrupted, and the duration of any interruption or outage; (3) the extent to which service is provided to rural areas; (4) the extent to which service is provided to qualifying tribal land as defined in 47 CFR § 1.2110(e)(3)(i); and (5) any other factors associated with the level of service to the public. The licensee may note in its exhibit: 1) any grant(s) of waiver or extension of a performance deadline or license renewal subject to meeting a performance requirement; or 2) if the final performance deadline and/or expiration date for the license accelerated because the licensee did not meet an interim performance requirement.	
egulatory Compliance Certification [same for all]	() <u>Y</u> es <u>N</u> o
tegulatory Compliance Certification [same for all] 59) Applicant certifies that it has substantially complied with all applicable FCC rules, policies, and the Communications Act of 1934, as amended.	

General Certification Statements

- 1) The Applicant waives any claim to the use of any particular frequency or of the electromagnetic spectrum as against the regulatory power of the United States because of the previous use of the same, whether by license or otherwise, and requests an authorization in accordance with this application.
- 2) The Applicant certifies that grant of this application would not cause the Applicant to be in violation of any pertinent cross-ownership or attribution rules.*

 *If the Applicant has sought a waiver of any such rule in connection with this application, it may make this certification subject to the outcome of the waiver request.
- 3) The Applicant certifies that all statements made in this application and in the exhibits, attachments, or documents incorporated by reference are material, are part of this application, and are true, complete, correct, and made in good faith.
- 4) The Applicant certifies that neither the Applicant nor any other party to the application is subject to a denial of Federal benefits pursuant to § 5301 of the Anti-Drug Abuse Act of 1988, 21 U.S.C. § 862, because of a conviction for possession or distribution of a controlled substance. This certification does not apply to applications filed in services exempted under § 1.2002(c) of the rules, 47 CFR § 1.2002(c). See 47 CFR § 1.2002(b) for the definition of "party to the application" as used in this certification.
- 5) The Applicant certifies that it either (1) has current required ownership data on file with the Commission, (2) is filing updated ownership data simultaneously with this application, or (3) is not required to file ownership data under the Commission's Rules.
- 6) The Applicant certifies that the facilities, operations, and transmitters for which this authorization is hereby requested are either: (1) categorically excluded from routine environmental evaluation for RF exposure as set forth in 47 CFR § 1.1307(b); or, (2) have been found not to cause human exposure to levels of radiofrequency radiation in excess of the limits specified in 47 CFR §§ 1.1310 and 2.1093; or, (3) are the subject of one or more Environmental Assessments filed with the Commission.
- 7) The Applicant certifies that it has reviewed the appropriate Commission Rules defining eligibility to hold the requested license(s) and is eligible to hold the requested license(s).
- 8) The Applicant certifies that it is not in default on any payment for Commission licenses and that it is not delinquent on any non-tax debt owed to any federal agency.
- The Applicant certifies that the Applicant and all of the related individuals and entities required to be disclosed on this application and FCC Form 602 (FCC Ownership Disclosure Information for the Wireless Telecommunications Services) are not person(s) who have been, for reasons of national security, barred by any agency of the Federal Government from bidding on a contract, participating in an auction, or receiving a grant. This certification applies only to applications for licenses for spectrum that is required by Sections 6103, 6401-6403 of the Middle Class Tax Relief and Job Creation Act of 2012, codified at 47 U.S.C. §§ 309, 1413, 1451-1452, to be assigned by a system of competitive bidding under 47 U.S.C. § 309(j).

Signature 60)Typed or Printed Name of Party Authorized to Sign First Name: MI: Last Name:

First Name:	MI:	Last Name:	Suffix:								
Jessica		Dunk									
61) Title: Assistant Secretary - Compliance											
Signature:			62) Date:								
Jessica Dunk			01/23/2024								
FAILURE TO SIGN THIS APPLICATION MAY RESULT IN D	FAILURE TO SIGN THIS APPLICATION MAY RESULT IN DISMISSAL OF THE APPLICATION AND FORFEITURE OF ANY FEES PAID.										

Upon grant of this license application, the Licensee may be subject to certain construction or coverage requirements. Failure to meet the construction or coverage requirements will result in termination of the license. Consult appropriate FCC regulations to determine the construction or coverage requirements that apply to the type of license requested in this application.

WILLFUL FALSE STATEMENTS MADE ON THIS FORM OR ANY ATTACHMENTS ARE PUNISHABLE BY FINE AND/OR IMPRISONMENT (U.S. Code, Title 18, § 1001) AND/OR REVOCATION OF ANY STATION LICENSE OR CONSTRUCTION PERMIT (U.S. Code, Title 47, § 312(a)(1)), AND/OR FORFEITURE (U.S. Code, Title 47, § 503).

REFERENCE COPY

This is not an official FCC license. It is a record of public information contained in the FCC's licensing database on the date that this reference copy was generated. In cases where FCC rules require the presentation, posting, or display of an FCC license, this document may not be used in place of an official FCC license.



Federal Communications Commission Wireless Telecommunications Bureau

RADIO STATION AUTHORIZATION

LICENSEE: NEW CINGULAR WIRELESS PCS, LLC

ATTN: NATIONAL REGULATORY COMPLIANCE NEW CINGULAR WIRELESS PCS, LLC 208 S AKARD ST, 20F DALLAS, TX 75202

Call Sigu WPSJ971	File Number
Radio	Service
CW - PCS	S Broadband

FCC Registration Number (FRN): 0003291192

Grant Date 04-29-2021	Effective Date 01-24-2024	Expiration Date 05-29-2031	Priut Date
Market Number BTA339		nel Block C	Priut Date Sub-Market Designator 1 4th Build-out Date
		t Nяme y-Mayfield, KY	
st Build-out Date 05-29-2006	2nd Build-out Date	3rd Build-out Date	4th Build-out Date

Waivers/Conditions:

This authorization is subject to the condition that, in the event that systems using the same frequencies as granted herein are authorized in an adjacent foreign territory (Canada/United States), future coordination of any base station transmitters within 72 km (45 miles) of the United States/Canada border shall be required to eliminate any harmful interference to operations in the adjacent foreign territory and to ensure continuance of equal access to the frequencies by both countries.

Conditions:

Pursuant to §309(h) of the Communications Act of 1934, as amended, 47 U.S.C. §309(h), this license is subject to the following conditions: This license shall not vest in the licensee any right to operate the station nor any right in the use of the frequencies designated in the license beyond the term thereof nor in any other manner than authorized herein. Neither the license nor the right granted thereunder shall be assigned or otherwise transferred in violation of the Communications Act of 1934, as amended. See 47 U.S.C. § 310(d). This license is subject in terms to the right of use or control conferred by §706 of the Communications Act of 1934, as amended. See 47 U.S.C. §606.

This license may not authorize operation throughout the entire geographic area or spectrum identified on the hardcopy version. To view the specific geographic area and spectrum authorized by this license, refer to the Spectrum and Market Area information under the Market Tab of the license record in the Universal Licensing System (ULS). To view the license record, go to the ULS homepage at http://wireless.fcc.gov/uls/index.htm?job=home and select "License Search". Follow the instructions on how to search for license information.

Licensee Name: NEW CINGULAR WIRELESS PCS, LLC

Call Sign: WPSJ971 File Number: Print Date:

700 MHz Relicensed Area Information:

Market Name Buildout Deadline Buildout Notification Status

Submitted: 01/13/2023 at 18:08:22

File Number: 0010368098

FCC 601

Main Form

1) Radio Service Code:

FCC Application for Radio Service Authorization: Wireless Telecommunications Bureau Public Safety and Homeland Security Bureau

1a) Existing Radio Service Code:

Approved by OMB

3060 - 0798

See instructions for public burden estimate

cw	
General Information	
2) (Select only one) (AU) NE - New RO - Renewal Only AU - Administrative Update NT - Required Notifi MD - Modification RM - Renewal/Modification AM - Amendment CA - Cancellation of License RL - Registered Location/Link NT - Required Notifi EX - Requests for E	
3a) If this application is for a Demonstration License or a S pecial Temporary Authorization (STA), enter the code and attach the required exhibit as described in the instructions. Otherwise enter 'N/A' (Not Applicable).	(N) <u>M S N/A</u>
3b) If this application is for Special Temporary Authority due to an emergency situation, enter 'Y'; otherwise enter 'N'. Refer to Rule 1.915 for an explanation of situations considered to be an emergency.	(<u>)Y</u> es <u>N</u> o
 If this application is for an Amendment or Withdrawal, enter the file number of the pending application currently on file with the FCC. 	File Number
5) If this application is for a Modification, Renewal Only, Renewal/Modification, Cancellation of License, , or Administrative Update, enter the call sign of the existing FCC license. If this is a request for Registered Location/Link, enter the FCC call sign assigned to the geographic license.	Call Sign WPSJ97 1
6a) If this application is for a New, Amendment, Renewal Only, or Renewal/Modification, enter the requested authorization expiration date (this item is optional).	MM DD
6b) If this application is for a Renewal Only or Renewal/Modification and the license is a geographic area license, is the license used to provide service to customers (C), or is the license used for private business (internal) purposes or to meet the licensee's public interest/public safely communications needs (P)?	() <u>C P</u>
7) Is this application "major" as defined in § 1.929 of the Commission's Rules when read in conjunction with the applicable radio service rules found in Parts 22 and 90 of the Commission's Rules? (NOTE: This question only applies to certain site-specific applications. See the instructions for applicability and full text of § 1.929).	(<u>)Y</u> es <u>N</u> o
8) Are attachments (other than associated schedules) being filed with this application?	(<u>)Y</u> es <u>N</u> o
Fees, Waivers, and Exemptions	_
9) Is the Applicant exempt from FCC application fees?	(N) <u>Y</u> es <u>N</u> o
10) Is the Applicant exempt from FCC regulatory fees?	(N <u>)Y</u> es <u>N</u> o
11) Does this application include a request for a Waiver of the Commission's Rule(s)? If 'Yes', attach an exhibit providing rule number(s) and explaining circumstances.	(N) <u>Y</u> es <u>N</u> o
12) Are the frequencies or parameters requested in this filing covered by grandfathered privileges, previously approved by waiver, or functionally integrated with an existing station?	(<u>)Y</u> es <u>N</u> o

Applicant Information										
13) FCC Registration Number (FRN): 0003291192										
14) Applicant/Licensee Legal Entity Type: (Select One	١									
()Individual ()Unincorporated Association		st ()Gove	emment Entil	ly ()Corporation	(X)Limited	Liability	Company		
()General Partnership ()Limited Partnersh	nip ()L	imited.	Liability	/ Partnership	()Consortium					
() Other:										
15) If the Licensee name is being updated, is the updated and for which proper Commission approve	ate a resu al has no	ılt from t been	the sal	e (or transfe ed or prope	r of control) of the licer r notification not prov	ise(s) to ided?	(<u>)Y</u> es <u>N</u> o		
16) First Name (if individual):		MI:	Last N	ame:			Suffix:			
17) Legal Entity Name (if other than individual):							<u> </u>			
NEW CINGULAR WIRELESS PCS, LLC										
18) Attention To:										
FCC Group	1	lan	01 (4							
19) P.O. Box:	And/Or	1 1		\ddress:	005					
04) City			208 5.	Akard St.		1 22) Zin Coo	10:			
21) City: Dallas					22) State:	23) Zip Coo 75202	1 e.			
24) Telephone Number:				25) Fax:	тх	13202				
				20)1 ax.						
(855)699-7073 (6) E-Mail Address:										
FCCMW@att.com										
27) Demographics (Optional)										
Race: ()American Indian or Alaska Native	Ethnie		nic or La	etino	Ge (nder:)Male				
•					\	·				
)Asian		JNOT HI	Ispanic	or Latino	()Female				
)Black or African-American										
)Native Hawaiian or Other Pacific Islander										
)White										
eal Party in Interest										
28) Name of Real Party in Interest of Applicant (If diffe Applicant):	rent from			29) FCC Re	egistration Number (FR	N) of Real Par	ty in Inte	erest:		
ontact Information (If different from the Applicant)) Check here if same as Applicant.										
30) First Name:		MI:		st Name:				Suffix:		
Cecil		J	M	lathew						
31) Company Name: AT&T Services, Inc.										
32) Attention To:										
33) P.O. Box:	And	34) S	Street A	ddress:						
	/Or			Akard St. 2	:0 F					
35) City:				36) State	e :		Code:			
Dallas				TX		75	202			
38) Telephone Number: (855)699-7073				39) Fax:						
40) E-Mail Address: FCCMW@att.com										

Re	gulatory Statu	S																
4	1) This filing is f	for authori	ization	to provide or	use the f	ollowi	ng type(s) o	f radio sei	vice	offering (e	nter al	I that a	apply):					
(<u>)C</u> ommon C	arrier	<u>()!</u>	Non-Commor	n Carrier	() <u>P</u> rivate, i	nternal co	mm	unications	() <u>B</u> roa	adcast	Services	()	Band <u>M</u>	anager
Туј	pe of Radio Se	ervice																
42	2) This filing is t	for author	ization	to provide th	e followin	g type	(s) of radio	service (c	hoos	se all that a	apply):							
() <u>F</u> ixed	((<u>)</u> N	<u>l</u> obile	() R ac	diolocation		() <u>S</u> atellite	(sound)	()Broade	ast Se	rvice	es	
43	3) Does the Ap	plicant pro	opose	to provide se	rvice inter	conne	ected to the	public tele	pho	ne network	?					{) <u>Y</u> es	<u>N</u> o
	en Ownership Main Form In		•	-				ent explai	ning	j the circu	mstan	ces.	In prej	paring th	e attac	hme	ent, ref	er to
44	4) Is the Applica	ant a forei	ign gov	emment or the	he repres	entativ	ve of any for	eign gove	mm	ent?						() <u>Y</u> es	<u>N</u> o
43	5) Is the Applica	ant an alie	en or th	ne representa	tive of an	alien'	?									() <u>Y</u> es	<u>N</u> o
46	6) Is the Applica	ant a corp	oratior	n organized u	nder the l	aws o	f any foreigr	n governn	ent?	?						{) <u>Y</u> es	<u>N</u> o
th	7) Is the Application in the Application of the App												-		а	() <u>Y</u> es	<u>N</u> o

wned	s the Applicant directly or indirectly controlled by any other corporation of which more than one-fourth of the capital stock () Yes No is of record or voted by aliens or their representatives, or by a foreign government or representative thereof, or by any ration organized under the laws of a foreign country?
48b) I	f the answer to 47 or 48a is 'Y' select one of the choices below.
	The Applicant is exempt from the provisions of Section 310(b).
	It is not necessary to file a petition for declaratory ruling if the Applicant includes in the attachment required by Item 47 or Item 48a a showing that the requested license(s) is exempt from the provisions of Section 310(b).
	The Applicant has received a declaratory ruling(s) approving its foreign ownership, and the application involves only the acquisition of additional spectrum for the provision of a wireless service in a geographic coverage area for which the Applicant has been previously authorized.
	If checked, include in the attachment required by Item 47 or Item 48a the citation(s) of the applicable declaratory ruling(s) by DA/FCC number, the FCC Record citation, if available, release date, and a statement that there has been no change in the foreign ownership of the Applicant since the issuance of its ruling.
	The Applicant: (i) has received a declaratory ruling(s) approving its foreign ownership, but is not able to make the certification specified immediately above; or (ii) is an "affiliate" of a Licensee or Lessee/Sublessee that received a declaratory ruling(s) under 47 CFR § 1.5000(a) and is relying on the affiliate's ruling for purposes of filing this application as permitted under the affiliate's ruling and 47 CFR § 1.5004(b)
	If checked, and if the Applicant received its declaratory ruling(s) on or after August 9, 2013, include in the attachment required by Item 47 or Item 48a the citation(s) of the Applicant's declaratory ruling(s) by DA/FCC number, the FCC Record citation, if available, release date, and a statement that the Applicant is in compliance with the terms and conditions of its ruling and with the Commission's Rules.
	If checked, and if the Applicant received its declaratory ruling(s) prior to August 9, 2013, include in the attachment required by Item 48a a copy of a petition for declaratory ruling filed contemporaneously with the Commission to extend the Applicant's existing ruling(s) to cover the same radio service(s) and geographic coverage area(s) involved in the application. Alternatively, the Applicant may request a new declaratory ruling pursuant to Section 1.5000(a) of the Commission's Rules, 47 CFR § 1.5000 (a). Petitions for declaratory ruling may be filed electronically on the Internet through the International Bureau Filing System (IBFS) (with a copy attached hereto).
	If checked, and if the Applicant is relying on an affiliate's ruling for purposes of filing this application, include in the attachment required by Item 47 or Item 48a the citation(s) of the applicable declaratory ruling(s) by DA/FCC number, the FCC Record citation, if available, release date, and a statement that the Applicant is in compliance with the terms and conditions of the named affiliate's ruling and with the Commission's Rules. The Applicant must also include a certification of compliance signed by the named affiliate or other qualified entity as specified in 47 CFR § 1.5004(b). See Main Form Instructions for Items 47 or 48a, as applicable.
	The Applicant has not received a declaratory ruling approving its foreign ownership and is requesting a declaratory ruling under 47 CFR § 1.5004(b) in a petition filed contemporaneously with the Commission.
	If checked, include in the attachment required by Item 47 or 48a a copy of the petition for declaratory ruling filed contemporaneously with the Commission pursuant to 47 CFR § 1.5004(b). Petitions for declaratory ruling may be filed electronically on the Internet through the International Bureau Filing System (IBFS) (with a copy attached hereto).

Basic Qualification Questions			
49) Has the Applicant or any party to this application had any FCC station authorization, license or construction permit revoked or had any application for an initial, modification or renewal of FCC station authorization, license, or construction permit denied by the Commission?	on () <u>Y</u> es	<u>N</u> o
50) Has the Applicant or any party to this application, or any party directly or indirectly controlling the Applicant, ever been convicted of a felony by any state or federal court?	() <u>Y</u> es	<u>N</u> o
51) Has any court finally adjudged the Applicant or any party directly or indirectly controlling the Applicant guilty of unlawfully monopolizing or attempting unlawfully to monopolize radio communication, directly or indirectly, through control of manufacture or sale of radio apparatus, exclusive traffic arrangement, or any other means or unfair methods of competition?	() <u>Y</u> es	<u>N</u> o
Note: If the answer to any of 49-51 is 'Y', attach an exhibit explaining the circumstances.			
Aeronautical Advisory Station (Unicom) Certification 52) () I certify that the station will be located on property of the airport to be served, and, in cases where the airport does not be tower, RCO, or FAA flight service station, that I have notified the owner of the airport and all aviation service organizations location within ten days prior to application.			
Broadband Radio Service and Educational Broadband Service Cable Cross-Ownership 53a) Will the requested facilities be used to provide multichannel video programming service?	() Y es	No
53b) If the answer to question 53a is 'Y', does the Applicant operate, control or have an attributable interest (as defined in 47 CFR § 27.1202) in a cable television system whose franchise area is located within the geographic service area of the requested facilities?	(<u>)Y</u> es	
Note: If the answer to question 53b is 'Y', attach an exhibit explaining how the Applicant complies with 47 CFR § 27.1202 or justifying a waiver of that rule. If a waiver of the Commission Rule(s) is being requested, Item 11a must be answered 'Y'.			
Broadband Radio Service and Educational Broadband Service (Part 27) 54) (For EBS only) Does the Applicant comply with the programming requirements contained in 47 CFR § 27.1203?	() <u>Y</u> es	<u>N</u> o
Note: If the answer to item 54 is 'N', attach an exhibit explaining how the Applicant complies with 47 CFR § 27.1203 of the Commission's Rules or justifying a waiver of that rule. If a waiver of the Commission Rule(s) is being requested, Item 11a must answered 'Y'.	be		
55) (For BRS and EBS) Does the Applicant comply with 47 CFR §§ 27.50, 27.55, and 27.1221?	() <u>Y</u> es	<u>N</u> o
Note: If the answer to item 55 is 'N', attach an exhibit justifying a waiver of that rule(s). If a waiver of the Commission Rule(s) is being requested, Item 11a must be answered 'Y'.			
For Applicants Who Participated in an Auction			
56) Is the Applicant a qualifying rural wireless partnership or a member of a qualifying rural wireless partnership? Note: If the answer to item 56 is 'Y', attach an exhibit listing all mombers of the qualifying rural wireless partnership, including the FRN numbers.	:heir) <u>Y</u> es	<u>N</u> o
For Renewal Applicants			
57) Operation/Performance Requirement Certification [For a site-based license]: Applicant certifies that it is continuing to operate consistent with its most recently filed construction notification (or most recent authorization, if no construction notification was required).	();	<u>Y</u> es <u>N</u> o	
For a geographic license, commercial service - licensee in its initial license term with an interim performance requirement]: Applicant certifies that it has met its interim performance requirement, that over the portion of the license term following the interim performance requirement, it continues to use its facilities to provide at least the level of service required by its interim performance requirement, it has met its final performance requirement, and it continues to use its facilities to provide at least the level of service required by its final performance requirement through the end of the license term.	():	<u>Y</u> es <u>N</u> o	
[For a geographic license, commercial service - licensee in its initial license term with no interim performance requirement]: Applicant certifies that it has met its final performance requirement and it continues to use its facilities to provide at least the level of service required by its final performance requirement through the end of the license term. [Note: licensee must provide a showing demonstrating that the final performance requirement has been met, either separately in a timely application for notification of completion of construction, or as part of its renewal application, depending on the radio service.]	();	<u>Y</u> es <u>N</u> o	
[For a geographic license, commercial service - licensee in any subsequent term]: Applicant certifies that it continues to use its facilities to provide at least the level of service required by its final performance requirement through the end of any subsequent license terms.	()	<u>Y</u> es <u>N</u> o	
For a geographic license, private systems - licensee in its initial license term with an interim performance requirement]: Applicant certifies that it has met its interim performance requirement, that over the portion of the license term following the interim performance requirement, it continues to use its facilities to further its private business or public interest/public safety communications needs at or above the level required to meet its interim performance requirement, it has met its final performance requirement, and it continues to use its facilities to provide at least the level of operation required by its final performance requirement through the end of the license term.	():	<u>Y</u> es <u>N</u> o	
[For a geographic license, private systems - licensee in its initial license term with no interim performance requirement]: Applicant certifies that it has met its final performance requirement, it continues to use its facilities to further its private business or public interest/public safefy communications needs, and it continues to use its facilities to provide at least the level of operation required by its final performance requirement through the end of the license term. [Note: licensee must provide a showing demonstrating that the final performance requirement has been met, either separately in a timely application for notification of completion of construction, or as part of its renewal application, depending on the radio service.]	();	<u>Y</u> es <u>N</u> o	

For a geographic license, private systems - licensee in any subsequent term]: Applicant certifies that it continues to use s facilities to further its private business or public interest/public safety communications needs at or above the level required to neet its final performance requirement through the end of any subsequent license terms.	() <u>Y</u> es <u>N</u> o
For a partitioned or disaggregated license without a performance requirement, for the first renewal application filed fter effective date of the rules]: Applicant certifies that the partitioned and/or disaggregated license that is the subject of this enewal application has no separate performance requirement and that this is the first renewal of this license filed subsequent to be effective date of the rules.	() <u>Y</u> es <u>N</u> o
For a partitioned or disaggregated license without a performance requirement, for any subsequent renewal filings]: pplicant certifies that it continues to use its facilities to provide service or to further the applicant's private business or public nterest/public safety needs.	() <u>Y</u> es <u>N</u> o
discontinuance of Service Certification	
58) Applicant certifies that no permanent discontinuance of service or operation, as applicable, occurred during its current license term.	() <u>Y</u> es <u>N</u> o
Note: If the response to either item 57 or item 58 is 'N', attach an exhibit that demonstrates that over the course of the license term, the Applicant provided and continues to provide service to the public, or operated and continues to operate the license to meet the Applicant's private business or public interest/public safety communications needs. This exhibit must include a detailed description of the Applicant's provision of service or, when allowed under the relevant service rules or pursuant to waiver, use of the spectrum for private business or public interest/public safety communications needs, during the entire license period and address, as applicable: 1) the level and quality of service provided by the applicant (e.g., the population served, the area served, the number of subscribers, the services offered); (2) the date service commenced, whether service was ever interrupted, and the duration of any interruption or outage; (3) the extent to which service is provided to rural areas; (4) the extent to which service is provided to qualifying tribal land as defined in 47 CFR § 1.2110(e)(3)(i); and (5) any other factors associated with the level of service to the public. The licensee may note in its exhibit: 1) any grant(s) of waiver or extension of a performance deadline or license renewal subject to meeting a performance requirement; or 2) if the final performance deadline and/or expiration date for the license accelerated because the licensee did not meet an interim performance requirement.	
egulatory Compliance Certification [same for all]	() <u>Y</u> es <u>N</u> o
tegulatory Compliance Certification [same for all] 59) Applicant certifies that it has substantially complied with all applicable FCC rules, policies, and the Communications Act of 1934, as amended.	

General Certification Statements

- 1) The Applicant waives any claim to the use of any particular frequency or of the electromagnetic spectrum as against the regulatory power of the United States because of the previous use of the same, whether by license or otherwise, and requests an authorization in accordance with this application.
- 2) The Applicant certifies that grant of this application would not cause the Applicant to be in violation of any pertinent cross-ownership or attribution rules.*

 *If the Applicant has sought a waiver of any such rule in connection with this application, it may make this certification subject to the outcome of the waiver request.
- 3) The Applicant certifies that all statements made in this application and in the exhibits, attachments, or documents incorporated by reference are material, are part of this application, and are true, complete, correct, and made in good faith.
- 4) The Applicant certifies that neither the Applicant nor any other party to the application is subject to a denial of Federal benefits pursuant to § 5301 of the Anti-Drug Abuse Act of 1988, 21 U.S.C. § 862, because of a conviction for possession or distribution of a controlled substance. This certification does not apply to applications filed in services exempted under § 1.2002(c) of the rules, 47 CFR § 1.2002(c). See 47 CFR § 1.2002(b) for the definition of "party to the application" as used in this certification.
- 5) The Applicant certifies that it either (1) has current required ownership data on file with the Commission, (2) is filing updated ownership data simultaneously with this application, or (3) is not required to file ownership data under the Commission's Rules.
- 6) The Applicant certifies that the facilities, operations, and transmitters for which this authorization is hereby requested are either: (1) categorically excluded from routine environmental evaluation for RF exposure as set forth in 47 CFR § 1.1307(b); or, (2) have been found not to cause human exposure to levels of radiofrequency radiation in excess of the limits specified in 47 CFR §§ 1.1310 and 2.1093; or, (3) are the subject of one or more Environmental Assessments filed with the Commission.
- 7) The Applicant certifies that it has reviewed the appropriate Commission Rules defining eligibility to hold the requested license(s) and is eligible to hold the requested license(s).
- 8) The Applicant certifies that it is not in default on any payment for Commission licenses and that it is not delinquent on any non-tax debt owed to any federal agency.
- The Applicant certifies that the Applicant and all of the related individuals and entities required to be disclosed on this application and FCC Form 602 (FCC Ownership Disclosure Information for the Wireless Telecommunications Services) are not person(s) who have been, for reasons of national security, barred by any agency of the Federal Government from bidding on a contract, participating in an auction, or receiving a grant. This certification applies only to applications for licenses for spectrum that is required by Sections 6103, 6401-6403 of the Middle Class Tax Relief and Job Creation Act of 2012, codified at 47 U.S.C. §§ 309, 1413, 1451-1452, to be assigned by a system of competitive bidding under 47 U.S.C. § 309(j).

Signature

60)Typed or Printed Name of Party Authorized to Sign First Name: MI: Last Name: Suffix: Cecil Mathew 61) Title: **Assistant Secretary - Compliance** Signature: 62) Date: Cecil 01/13/2023 Mathew FAILURE TO SIGN THIS APPLICATION MAY RESULT IN DISMISSAL OF THE APPLICATION AND FORFEITURE OF ANY FEES PAID. Upon grant of this license application, the Licensee may be subject to certain construction or coverage requirements. Failure to meet the construction or coverage requirements will result in termination of the license. Consult appropriate FCC regulations to determine the construction or coverage requirements that apply to the type of license requested in this application.

WILLFUL FALSE STATEMENTS MADE ON THIS FORM OR ANY ATTACHMENTS ARE PUNISHABLE BY FINE AND/OR IMPRISONMENT (U.S. Code, Title 18, § 1001) AND/OR REVOCATION OF ANY STATION LICENSE OR CONSTRUCTION PERMIT (U.S. Code, Title 47, § 312(a)(1)), AND/OR FORFEITURE (U.S. Code, Title 47, § 503).

Submitted: 01/23/2024 at 17:43:02

File Number: 0010873666

FCC 601

FCC Application for Radio Service Authorization: Wireless Telecommunications Bureau Main Form **Public Safety and Homeland Security Bureau**

Approved by OMB

3060 - 0798

See instructions for public burden estimate

1)	Radio Service Code:	1a) Existing Radio Service Code:		
	cw			
	eral Information			
2)	(Select only one) (AU) NE - New RO - Renewal Only MD - Modification AM - Amendment CA - Cancellation of Lice	AU - Administrative Update ation Cense WD - Withdrawal of Application RL - Registered Location/Link	NT - Required Notifica EX - Requests for Ext	
3a)	If this application is for a Demonstration License of atlach the required exhibit as described in the in			(N) <u>M S N/A</u>
3b)	If this application is for Special Temporary Author Refer to Rule 1.915 for an explanation of situation		otherwise enter 'N'.	(<u>)Y</u> es <u>N</u> o
4)	If this application is for an Amendment or Withdr currently on file with the FCC.	rawal, enter the file number of the pending app	olication	File Number
5)	If this application is for a Modification, Renewal or Administrative Update, enter the call sign of the lifthis is a request for Registered Location/Link, to	he existing FCC license.	· · · · · · · · · · · · · · · · · · ·	Call Sign WPSJ 971
6a)	If this application is for a New, Amendment, Ren authorization expiration date (this item is optional)		requested	MM DD
6b)	If this application is for a Renewal Only or Renew is the license used to provide service to custome purposes or to meet the licensee's public interes	ers (C), or is the license used for private busin	nic area license, ess (internal)	(<u>)C P</u>
7) Is	this application "major" as defined in § 1.929 of the radio service rules found in Parts 22 and 90 of certain site-specific applications. See the instruc	f the Commission's Rules? (NOTE: This que:		(<u>)Y</u> es <u>N</u> o
8)	Are attachments (other than associated schedules	s) being filed with this application?		(<u>)Y</u> es <u>N</u> o
Fees	, Waivers, and Exemptions			
9)	s the Applicant exempt from FCC application fees	s? 		(N) <u>Y</u> es <u>N</u> o
10)	Is the Applicant exempt from FCC regulatory feet	s?		(N <u>)Y</u> es <u>N</u> o
11)	Does this application include a request for a Wair Rule(s)? If 'Yes', attach an exhibit providing rule circumstances.			(N) <u>Y</u> es <u>N</u> o
12)	Are the frequencies or parameters requested in t previously approved by waiver, or functionally in			(<u>)Y</u> es <u>N</u> o

Applicant Information										
13) FCC Registration Number (FRN):										
0003291192										
14) Applicant/Licensee Legal Entity Type: (Select Or ()Individual ()Unincorporated Association		ıst ()Gov	emi	nent Entity	/ ()Corpora	tion	(X)Limited	Liability	Company
()General Partnership ()Limited Partner	ship ()L	_imited	Liabilit	у Ра	ırtnership	()Consorti	um			
	. , ,			•		, ,				
() Other:									1 /	W N-
 If the Licensee name is being updated, is the up party and for which proper Commission appro 	val has no	ult from of been	the sa	ile (d ved	or transfer or proper	of control) of the notification not	provid	se(s) to ded?	() <u>Y</u> es <u>N</u> o
16) First Name (if individual):		MI:	Last N	lam	e:				Suffix	
17) Legal Entity Name (if other than individual):										
New Cingular Wireless PCS, LLC										
18) Attention To:										
National Regulatory Compliance										
19) P.O. Box:	And/Or	20)	Street	Add	ress:					
			208 S	Ak	ard St, 2	0 F				
21) City:						22) State:		23) Zip Coo	de:	
Dallas						тх		75202		
24) Telephone Number:				25	5) Fax:	l		l		
(855)699-7073										
(26) E-Mail Address:										
FCCMW@att.com										
27) Demographics (Optional)										
Race: ()American Indian or Alaska Native	Ethni		nie or I	otin	^		Gen	der:)Male		
()American indian of Alaska Native	- '	упіsраі	nic or L	.aum	U		١,	jiviale		
()Asian	()Not Hi	ispanic	OF L	_atino		()Female		
)Black or African-American										
()Native Hawaiian or Other Pacific Islander										
()White										
eal Party in Interest										
28) Name of Real Party in Interest of Applicant (If dif Applicant):	ferent from			29) FCC Re	gistration Numbe	er (FRN	l) of Real Par	rty in Int	erest:
ontact Information (If different from the Applicant)) Check here if same as Applicant.										
30) First Name:		MI:			lame:					Suffix:
Jessica		J	-)un	k					
31) Company Name: AT&T Services, Inc.										
32) Attention To: NRC										
33) P.O. Box:	And	34) 5	Street A	\ddr	ess:					
	/Or	2	208 S /	Aka	rd S t, 20	F				
35) City: Dallas	-				36) State	:			p Code: 202	
38) Telephone Number: (855)699-7073				39)	Fax:					
40) E-Mail Address:										
FCCMW@att.com										

Re	gulatory Status	3												
4	1) This filing is fo	or authoriz	ation to provide	or use the f	ollowii	ng type(s) of	radio servic	e offering (e	nter all th	nat apply):				
(<u>)C</u> ommon Ca	arrier () <u>N</u> on-Comm	on Carrier	() <u>P</u> rivate, in	iternal comm	nunications	()	<u>Broadcast</u>	Services	() <u>B</u> and <u>N</u>	anager
Туј	pe of Radio Sei	rvice												
42	2) This filing is fo	or authoriz	ation to provide	the following	g type	(s) of radio s	ervice (choo	se all that a	pply):					
(<u>)F</u> ixed	(<u>)M</u> obile	(<u>)R</u> ad	liolocation	() <u>S</u> atellite (sound)	() <u>B</u> roadca	st Servi	ces	
43	3) Does the App	olicant prop	ose to provide s	ervice inter	conne	cted to the p	ublic telepho	ne network	?			{) <u>Y</u> es	<u>N</u> o
			(If any answer				nt explainin	g the circu	mstance	es. In pre	paring the	attachn	nent, ref	er to
44	4) Is the Applica	int a foreig	n government or	the represe	entativ	e of any fore	eign governn	nent?				() <u>Y</u> es	<u>N</u> o
43	5) Is the Applica	int an alier	or the represen	tative of an	alien?	,						() <u>Y</u> es	<u>N</u> o
46	6) Is the Applica	int a corpo	ration organized	under the l	aws o	f any foreign	government	?				{) <u>Y</u> es	<u>N</u> o
th			ration of which n a foreign govern							-		() <u>Y</u> e:	<u> М</u> о

wned	s the Applicant directly or indirectly controlled by any other corporation of which more than one-fourth of the capital stock () Yes No is of record or voted by aliens or their representatives, or by a foreign government or representative thereof, or by any ration organized under the laws of a foreign country?
48b) I	f the answer to 47 or 48a is 'Y' select one of the choices below.
	The Applicant is exempt from the provisions of Section 310(b).
	It is not necessary to file a petition for declaratory ruling if the Applicant includes in the attachment required by Item 47 or Item 48a a showing that the requested license(s) is exempt from the provisions of Section 310(b).
	The Applicant has received a declaratory ruling(s) approving its foreign ownership, and the application involves only the acquisition of additional spectrum for the provision of a wireless service in a geographic coverage area for which the Applicant has been previously authorized.
	If checked, include in the attachment required by Item 47 or Item 48a the citation(s) of the applicable declaratory ruling(s) by DA/FCC number, the FCC Record citation, if available, release date, and a statement that there has been no change in the foreign ownership of the Applicant since the issuance of its ruling.
	The Applicant: (i) has received a declaratory ruling(s) approving its foreign ownership, but is not able to make the certification specified immediately above; or (ii) is an "affiliate" of a Licensee or Lessee/Sublessee that received a declaratory ruling(s) under 47 CFR § 1.5000(a) and is relying on the affiliate's ruling for purposes of filing this application as permitted under the affiliate's ruling and 47 CFR § 1.5004(b)
	If checked, and if the Applicant received its declaratory ruling(s) on or after August 9, 2013, include in the attachment required by Item 47 or Item 48a the citation(s) of the Applicant's declaratory ruling(s) by DA/FCC number, the FCC Record citation, if available, release date, and a statement that the Applicant is in compliance with the terms and conditions of its ruling and with the Commission's Rules.
	If checked, and if the Applicant received its declaratory ruling(s) prior to August 9, 2013, include in the attachment required by Item 48a a copy of a petition for declaratory ruling filed contemporaneously with the Commission to extend the Applicant's existing ruling(s) to cover the same radio service(s) and geographic coverage area(s) involved in the application. Alternatively, the Applicant may request a new declaratory ruling pursuant to Section 1.5000(a) of the Commission's Rules, 47 CFR § 1.5000 (a). Petitions for declaratory ruling may be filed electronically on the Internet through the International Bureau Filing System (IBFS) (with a copy attached hereto).
	If checked, and if the Applicant is relying on an affiliate's ruling for purposes of filing this application, include in the attachment required by Item 47 or Item 48a the citation(s) of the applicable declaratory ruling(s) by DA/FCC number, the FCC Record citation, if available, release date, and a statement that the Applicant is in compliance with the terms and conditions of the named affiliate's ruling and with the Commission's Rules. The Applicant must also include a certification of compliance signed by the named affiliate or other qualified entity as specified in 47 CFR § 1.5004(b). See Main Form Instructions for Items 47 or 48a, as applicable.
	The Applicant has not received a declaratory ruling approving its foreign ownership and is requesting a declaratory ruling under 47 CFR § 1.5004(b) in a petition filed contemporaneously with the Commission.
	If checked, include in the attachment required by Item 47 or 48a a copy of the petition for declaratory ruling filed contemporaneously with the Commission pursuant to 47 CFR § 1.5004(b). Petitions for declaratory ruling may be filed electronically on the Internet through the International Bureau Filing System (IBFS) (with a copy attached hereto).

Basic Qualification Questions			
49) Has the Applicant or any party to this application had any FCC station authorization, license or construction permit revoked or had any application for an initial, modification or renewal of FCC station authorization, license, or construction permit denied by the Commission?	on () <u>Y</u> es	<u>N</u> o
50) Has the Applicant or any party to this application, or any party directly or indirectly controlling the Applicant, ever been convicted of a felony by any state or federal court?	(<u>)Y</u> es	<u>N</u> o
51) Has any court finally adjudged the Applicant or any party directly or indirectly controlling the Applicant guilty of unlawfully monopolizing or attempting unlawfully to monopolize radio communication, directly or indirectly, through control of manufacture or sale of radio apparatus, exclusive traffic arrangement, or any other means or unfair methods of competition?	() <u>Y</u> es	<u>N</u> o
Note: If the answer to any of 49-51 is 'Y', attach an exhibit explaining the circumstances.			
Aeronautical Advisory Station (Unicom) Certification 52) () I certify that the station will be located on property of the airport to be served, and, in cases where the airport does not be tower, RCO, or FAA flight service station, that I have notified the owner of the airport and all aviation service organizations located within ten days prior to application.			
Broadband Radio Service and Educational Broadband Service Cable Cross-Ownership 53a) Will the requested facilities be used to provide multichannel video programming service?) Y es	No
	(7—	
53b) If the answer to question 53a is "Y", does the Applicant operate, control or have an attributable interest (as defined in 47 CFR § 27.1202) in a cable television system whose franchise area is located within the geographic service area of the requested facilities?	(<u>)Y</u> es	<u>N</u> O
Note: If the answer to question 53b is 'Y', attach an exhibit explaining how the Applicant complies with 47 CFR § 27.1202 or justifying a waiver of that rule. If a waiver of the Commission Rule(s) is being requested, Item 11a must be answered 'Y'.			
Broadband Radio Service and Educational Broadband Service (Part 27)			
54) (For EBS only) Does the Applicant comply with the programming requirements contained in 47 CFR § 27.1203?	() <u>Y</u> es	<u>N</u> o
Note: If the answer to item 54 is 'N', attach an exhibit explaining how the Applicant complies with 47 CFR § 27.1203 of the Commission's Rules or justifying a waiver of that rule. If a waiver of the Commission Rule(s) is being requested, Item 11a must answered 'Y'.	be		
55) (For BRS and EBS) Does the Applicant comply with 47 CFR §§ 27.50, 27.55, and 27.1221?	() <u>Y</u> es	<u>N</u> o
Note: If the answer to item 55 is 'N', attach an exhibit justifying a waiver of that rule(s). If a waiver of the Commission Rule(s) is being requested, Item 11a must be answered 'Y'.	>		
For Applicants Who Participated in an Auction			
56) Is the Applicant a qualifying rural wireless partnership or a member of a qualifying rural wireless partnership?	() <u>Y</u> es	<u>N</u> o
Note: If the answer to item 56 is 'Y', attach an exhibit listing all mombers of the qualifying rural wireless partnership, including the FRN numbers.	:heir		
For Renewal Applicants			
_57) Operation/Performance Requirement Certification			
[For a site-based license]: Applicant certifies that it is continuing to operate consistent with its most recently filed construction notification (or most recent authorization, if no construction notification was required).	()	<u>Y</u> es <u>N</u> o	
[For a geographic license, commercial service - licensee in its initial license term with an interim performance requirement]: Applicant certifies that it has met its interim performance requirement, that over the portion of the license term	()	<u>Y</u> es <u>N</u> o	
following the interim performance requirement, it continues to use its facilities to provide at least the level of service required by its interim performance requirement, it has met its final performance requirement, and it continues to use its facilities to provide at least the level of service required by its final performance requirement through the end of the license term.			
For a geographic license, commercial service - licensee in its initial license term with no interim performance requirement]: Applicant certifies that it has met its final performance requirement and it continues to use its facilities to provide at least the level of service required by its final performance requirement through the end of the license term. [Note: licensee must provide a showing demonstrating that the final performance requirement has been met, either separately in a timely application for notification of completion of construction, or as part of its renewal application, depending on the radio service.]	()	<u>Y</u> es <u>N</u> o	
[For a geographic license, commercial service - licensee in any subsequent term]: Applicant certifies that it continues to use its facilities to provide at least the level of service required by its final performance requirement through the end of any subsequent license terms.	()	Yes No	
[For a geographic license, private systems - licensee in its initial license term with an interim performance requirement]: Applicant certifies that it has met its interim performance requirement, that over the portion of the license term following the interim performance requirement, it continues to use its facilities to further its private business or public interest/public safety communications needs at or above the level required to meet its interim performance requirement, it has met its final performance requirement, and it continues to use its facilities to provide at least the level of operation required by its final performance requirement through the end of the license term.	()	<u>Y</u> es <u>N</u> o	
For a geographic license, private systems - licensee in its initial license term with no interim performance requirement]: Applicant certifies that it has met its final performance requirement, it continues to use its facilities to further its private business or public interest/public safefy communications needs, and it continues to use its facilities to provide at least the level of operation required by its final performance requirement through the end of the license term. [Note: licensee must provide a showing demonstrating that the final performance requirement has been met, either separately in a timely application for notification of completion of construction, or as part of its renewal application, depending on the radio service.]	()	<u>Y</u> es <u>N</u> o	

For a geographic license, private systems - licensee in any subsequent term]: Applicant certifies that it continues to use s facilities to further its private business or public interest/public safety communications needs at or above the level required to neet its final performance requirement through the end of any subsequent license terms.	() <u>Y</u> es <u>N</u> o
For a partitioned or disaggregated license without a performance requirement, for the first renewal application filed fter effective date of the rules]: Applicant certifies that the partitioned and/or disaggregated license that is the subject of this enewal application has no separate performance requirement and that this is the first renewal of this license filed subsequent to be effective date of the rules.	() <u>Y</u> es <u>N</u> o
For a partitioned or disaggregated license without a performance requirement, for any subsequent renewal filings]: pplicant certifies that it continues to use its facilities to provide service or to further the applicant's private business or public nterest/public safety needs.	() <u>Y</u> es <u>N</u> o
discontinuance of Service Certification	
58) Applicant certifies that no permanent discontinuance of service or operation, as applicable, occurred during its current license term.	() <u>Y</u> es <u>N</u> o
Note: If the response to either item 57 or item 58 is 'N', attach an exhibit that demonstrates that over the course of the license term, the Applicant provided and continues to provide service to the public, or operated and continues to operate the license to meet the Applicant's private business or public interest/public safety communications needs. This exhibit must include a detailed description of the Applicant's provision of service or, when allowed under the relevant service rules or pursuant to waiver, use of the spectrum for private business or public interest/public safety communications needs, during the entire license period and address, as applicable: 1) the level and quality of service provided by the applicant (e.g., the population served, the area served, the number of subscribers, the services offered); (2) the date service commenced, whether service was ever interrupted, and the duration of any interruption or outage; (3) the extent to which service is provided to rural areas; (4) the extent to which service is provided to qualifying tribal land as defined in 47 CFR § 1.2110(e)(3)(i); and (5) any other factors associated with the level of service to the public. The licensee may note in its exhibit: 1) any grant(s) of waiver or extension of a performance deadline or license renewal subject to meeting a performance requirement; or 2) if the final performance deadline and/or expiration date for the license accelerated because the licensee did not meet an interim performance requirement.	
egulatory Compliance Certification [same for all]	() <u>Y</u> es <u>N</u> o
tegulatory Compliance Certification [same for all] 59) Applicant certifies that it has substantially complied with all applicable FCC rules, policies, and the Communications Act of 1934, as amended.	

General Certification Statements

- 1) The Applicant waives any claim to the use of any particular frequency or of the electromagnetic spectrum as against the regulatory power of the United States because of the previous use of the same, whether by license or otherwise, and requests an authorization in accordance with this application.
- 2) The Applicant certifies that grant of this application would not cause the Applicant to be in violation of any pertinent cross-ownership or attribution rules.*

 *If the Applicant has sought a waiver of any such rule in connection with this application, it may make this certification subject to the outcome of the waiver request.
- 3) The Applicant certifies that all statements made in this application and in the exhibits, attachments, or documents incorporated by reference are material, are part of this application, and are true, complete, correct, and made in good faith.
- 4) The Applicant certifies that neither the Applicant nor any other party to the application is subject to a denial of Federal benefits pursuant to § 5301 of the Anti-Drug Abuse Act of 1988, 21 U.S.C. § 862, because of a conviction for possession or distribution of a controlled substance. This certification does not apply to applications filed in services exempted under § 1.2002(c) of the rules, 47 CFR § 1.2002(c). See 47 CFR § 1.2002(b) for the definition of "party to the application" as used in this certification.
- 5) The Applicant certifies that it either (1) has current required ownership data on file with the Commission, (2) is filing updated ownership data simultaneously with this application, or (3) is not required to file ownership data under the Commission's Rules.
- 6) The Applicant certifies that the facilities, operations, and transmitters for which this authorization is hereby requested are either: (1) categorically excluded from routine environmental evaluation for RF exposure as set forth in 47 CFR § 1.1307(b); or, (2) have been found not to cause human exposure to levels of radiofrequency radiation in excess of the limits specified in 47 CFR §§ 1.1310 and 2.1093; or, (3) are the subject of one or more Environmental Assessments filed with the Commission.
- 7) The Applicant certifies that it has reviewed the appropriate Commission Rules defining eligibility to hold the requested license(s) and is eligible to hold the requested license(s).
- 8) The Applicant certifies that it is not in default on any payment for Commission licenses and that it is not delinquent on any non-tax debt owed to any federal agency.
- The Applicant certifies that the Applicant and all of the related individuals and entities required to be disclosed on this application and FCC Form 602 (FCC Ownership Disclosure Information for the Wireless Telecommunications Services) are not person(s) who have been, for reasons of national security, barred by any agency of the Federal Government from bidding on a contract, participating in an auction, or receiving a grant. This certification applies only to applications for licenses for spectrum that is required by Sections 6103, 6401-6403 of the Middle Class Tax Relief and Job Creation Act of 2012, codified at 47 U.S.C. §§ 309, 1413, 1451-1452, to be assigned by a system of competitive bidding under 47 U.S.C. § 309(j).

Signature 60)Typed or Printed Name of Party Authorized to Sign First Name: MI: Last Name:

First Name:	MI:	Last Name:	Suffix:
Jessica		Dunk	
61) Title: Assistant Secretary - Compliance			
Signature:			62) Date:
Jessica Dunk			01/23/2024
FAILURE TO SIGN THIS APPLICATION MAY RESULT IN D	ISMISSAL	OF THE APPLICATION AND FORFEITURE OF	ANY FEES PAID.

Upon grant of this license application, the Licensee may be subject to certain construction or coverage requirements. Failure to meet the construction or coverage requirements will result in termination of the license. Consult appropriate FCC regulations to determine the construction or coverage requirements that apply to the type of license requested in this application.

WILLFUL FALSE STATEMENTS MADE ON THIS FORM OR ANY ATTACHMENTS ARE PUNISHABLE BY FINE AND/OR IMPRISONMENT (U.S. Code, Title 18, § 1001) AND/OR REVOCATION OF ANY STATION LICENSE OR CONSTRUCTION PERMIT (U.S. Code, Title 47, § 312(a)(1)), AND/OR FORFEITURE (U.S. Code, Title 47, § 503).

REFERENCE COPY

This is not an official FCC license. It is a record of public information contained in the FCC's licensing database on the date that this reference copy was generated. In cases where FCC rules require the presentation, posting, or display of an FCC license, this document may not be used in place of an official FCC license.



Federal Communications Commission Wireless Telecommunications Bureau

RADIO STATION AUTHORIZATION

LICENSEE: NEW CINGULAR WIRELESS PCS, LLC

ATTN: CECIL J MATHEW NEW CINGULAR WIRELESS PCS, LLC 208 S. AKARD STREET, RM 1016 DALLAS, TX 75202

File Number 0010345939
Service
Broadband

FCC Registration Number (FRN): 0003291192

Grant Date 09-10-2021	Effective Date 02-15-2024	Expiration Date 08-22-2031	Priut Date 04-04-2024
Market Number BTA339		nel Block C	Sub-Market Designator
		t Name y-Mayfield, KY	
st Build-out Date 08-22-2006	2nd Build-out Date	3rd Build-out Date	4th Build-out Date

Waivers/Conditions:

This authorization is subject to the condition that, in the event that systems using the same frequencies as granted herein are authorized in an adjacent foreign territory (Canada/United States), future coordination of any base station transmitters within 72 km (45 miles) of the United States/Canada border shall be required to eliminate any harmful interference to operations in the adjacent foreign territory and to ensure continuance of equal access to the frequencies by both countries.

Grant of the request to update licensee name is conditioned on it not reflecting an assignment or transfer of control (see Rule 1.948); if an assignment or transfer occurred without proper notification or FCC approval, the grant is void and the station islicensed under the prior name.

Conditions:

Pursuant to §309(h) of the Communications Act of 1934, as amended, 47 U.S.C. §309(h), this license is subject to the following conditions: This license shall not vest in the licensee any right to operate the station nor any right in the use of the frequencies designated in the license beyond the term thereof nor in any other manner than authorized herein. Neither the license nor the right granted thereunder shall be assigned or otherwise transferred in violation of the Communications Act of 1934, as amended. See 47 U.S.C. § 310(d). This license is subject in terms to the right of use or control conferred by §706 of the Communications Act of 1934, as amended. See 47 U.S.C. §606.

This license may not authorize operation throughout the entire geographic area or spectrum identified on the hardcopy version. To view the specific geographic area and spectrum authorized by this license, refer to the Spectrum and Market Area information under the Market Tab of the license record in the Universal Licensing System (ULS). To view the license record, go to the ULS homepage at http://wireless.fcc.gov/uls/index.htm?job=home and select "License Search". Follow the instructions on how to search for license information.

Licensee Name: NEW CINGULAR WIRELESS PCS, LLC

700 MHz Relicensed Area Information:

Market Name Buildout Deadline Buildout Notification Status

Submitted: 03/15/2024 at 14:59:38 **File Number:** 0010976490

FCC Form 603 Main Form

FCC Application for Assignments of Authorization or Transfers of Control: Wireless Telecommunications Bureau Public Safety and Homeland Security Bureau

Approved by
OMB 3060 - 0800
See instructions for
public burden estimate

General Information

1) Application Purpose (Select only one) (NT)			
AA - Assignment of Authorization TC - Transfer of Control WD - Withdrawal	NT - Required Notification (For Consumm EX - Request for Extension of Time To Co		
If this application is for an Amendment (AM) or Withdrawa consented to application currently on file with the FCC.	al (WD), enter the File Number of the pending or	File Number:	
3a) Is this application for Assignment of Authorization or Trainvolving other wireless license(s) held by the Licensee, a or commonly-controlled entities), or third parties that are Commission approval or notification is required?	ffiliates of the Licensee (e.g., parents, subsidiaries,		() <u>Y</u> es <u>N</u> o
3b) If the answer to 3a is 'Y', is this filing the lead application	?		() <u>Y</u> es <u>N</u> o
3c) If the answer to 3b is 'N', provide the File Number of the la	ead application.	File Number:	
3d) Does this transaction for Assignment of Authorization o transfer of non-wireless licenses/authorizations for which			() <u>Y</u> es <u>N</u> o
4) Are attachments (other than associated schedules) being	filed with this application?		() Y es N o
Fees and Waivers			
5a) Is the Applicant exempt from FCC application fees?			(N) <u>Y</u> es <u>N</u> o
If 'Y', attach an exhibit demonstrating how the Applicant is	exempt from FCC application fees.		
5b) Is a waiver/deferral of the FCC application fees being r submitted in conjunction with this application?	equested and the application fees are not being		() <u>Y</u> es <u>N</u> o
If 'Y', attach a date-stamped copy of the request for waive	er/deferral of the FCC application fees.		
6) Does this application include a request for waiver of the application fee waivers)?	Commission's Rules (other than a request for		(N) <u>Y</u> es <u>N</u> o
If 'Y', attach an exhibit specifying the rule section(s) for w justification for the waiver request.	hich a waiver is being requested and including a		
Additional Transaction Information			
7a) Has this application for Assignment of Authorization or T	ransfer of Control already occurred?		() Y es N o
7b) If the response to Item 7a is 'Y', provide the date the even	nt occurred:	(MM/D <u>D/YYYY)</u>	
8) The Assignment of Authorization or Transfer of Control is:		() Voluntary	() Involuntary
9a) Is this application a pro forma Assignment of Authorization	on or Transfer of Control?		() Y es N o
9b) If Item 9a is 'Y', is this a post-consummation notifical forbearance procedures pursuant to Section 1.948(c)(1)			() Y es N o
10a) Does this application involve the partitioning and/or disage If 'Y', complete Schedule B and, if applicable, Schedule			() <u>Y</u> es <u>N</u> o
10b) If 10a is 'N', does this application involve the partial assignment	gnment of site-based licenses?		() <u>Y</u> es <u>N</u> o

11) How will/has the Assignment of Authorization or Transfer of Contro	Tbe/been accomplished? Select One: ()	
Sale or other assignment of assets Court order	R eorganization or liquidation	
Transfer of stock or other ownership interests		
Other (voting trust agreement, management contract, etc.):		
12) Is this Assignment of Authorization being filed under the Enhance	ced Competition Incentive Program (ECIP)? (N)Yes No
13) Is this Assignment of Authorization application being filed under Transaction' Prong? (_) Small Carrier or Tribal Nation Transaction	the 'Small Carrier or Tribal Nation Transaction' P	rong or the 'Rural-Focused
(_) Rural-Focused Transaction		
Designated Entity Information (If 14a or 14b is 'Y', Schedule A is r	required to be completed.)	
14a) Enter 'Y' if this application for Assignment of Authorization or Trans were awarded with bidding credits within the last five years. Other The initial grant date is the date that the license was originally grant even if the license was acquired in the secondary market. The initial Commission granted an assignment or transfer of control of the license was acquired in the secondary market.	erwise, enter 'N'. ed by the Commission after an auction, al grant date is not the date on which the	()Yes No
If the response to this item is 'Y', the licenses may be subject to the the Applicant should answer relevant bidding credit questions. See Rules.	e FCC's unjust enrichment rules, and	
14b) Does this application for Assignment of Authorization or Transfer of O originally granted pursuant to closed bidding within the last five y	years? signment or transfer restrictions, and	()Yes No
the Applicant should answer relevant closed bidding questions. So Commission's Rules.	ee Sections 24.709 and 24.839 of the	
Competition Related Information		
15) Does this application for Assignment of Authorization or Transfer of used for interconnected mobile voice and/or data services that wo geographic overlap with another license(s) in which the Assigned interests, as defined in Section 20.22(b) of the Commission's Rulessee/sublessee, and that also could be used to provide interconne	uld, if assigned or transferred, create a e/Transferee already holds attributable ules, either as a licensee or spectrum	()Yes No
If 'Y', specify in an exhibit all geographic areas/markets (e.g., BT/spectrum overlaps and the total amount of spectrum that the Assign in each geographic area/market.		
16) If the answer to Item 13 is 'Yes,' would/does this application for Assignme Control reduce the number of entities providing service in the aff		()Yes No
Broadband Radio Service and Educational Broadband Servic	e Information	
17a) Will the requested facilities be used to provide multichannel vide	I	()Yes No

17b) If 15a is 'Y', does the Assignee/Transferee operate, control, or have an attributable interest (as defined in Section 27.1202 of the Commission's Rules) in a cable television system whose franchise area is located within the geographic area of the requested facilities?	() <u>Y</u> es <u>N</u> o
If 'Y', provide an exhibit explaining how the Assignee/Transferee complies with Section 27.1202 of the Commission's Rules or request a waiver of that rule pursuant to Commission Rules. If a waiver of the Commission's Rule(s) is being requested, 6a must be answered 'Y'.	
18) Does the Assignee/Transferee comply with the programming requirements contained in Section 27.1203 of the Commission's Rules?	() <u>Y</u> es <u>N</u> o
If 'N', provide an exhibit explaining how the Assignee/Transferee complies with Section 27.1203 of the Commission's Rules or request a waiver of that rule pursuant to Commission Rules. If a waiver of the Commission's Rule(s) is being requested, 6a must be answered 'Y'.	
600 MHz Band Information	
19) Does the Assignment or Transfer involve any licenses in the 600 MHz Band initially granted in the last six yes that would, if assigned/transferred, create a geographic overlap with another licenses(s) in which the Assignee/Transferee already holds attributable interests, either as a licensee or Assignee/Transferee, and the would result in the Assignee/Transferee holding an attributable interest in one-third or more of the total suital and available below-1-GHz spectrum as calculated on a county-by-county population-weighted basis in the relevant license area, utilizing 2010 U.S. Census data?	the hat ble
The initial grant date is the date that the license was originally granted by the Commission after an auction, even if the license was acquired in the secondary market. The initial grant date is not the date on which the Commission granted an assignment or transfer of control of the license.	
If the response to this item is 'Y', this application for Assignment or Transfer application must be part of an exchange of 600 MHz band spectrum in the same market(s) or must be a pro forma Assignment or Transfel If 'Y', provide an exhibit detailing the proposed exchange of 600 MHz band spectrum in the same market(s) including a list of all file numbers for applications associated with the proposed exchange.	
20) Does the Assignment or Transfer involve any licenses that were initially granted as reserved spectrum licens in the 600 MHz Band in the last six years? Otherwise, enter 'N'.	ses () Yes No
The initial grant date is the date that the license was originally granted by the Commission after an auction even if the license was acquired in the secondary market. The initial grant date is not the date on which the Commission granted an assignment or transfer of control of the license.	
If 'Y', provide an exhibit demonstrating how the Assignee/Transferee would have qualified to bid on that reserv	

the forward auction of the Broadcast Incentive Auction.

Assignor/Licensee Information 21) Assignor/Licensee is a(n): (Select One)) Individual () Unincorporated Association () Government Entity) Trust) Corporation () Limited Liability Company) General Partnership) Limited Partnership) Limited Liability Partnership) Other: 22) FCC Registration Number (FRN): 23) First Name (if individual): Suffix: MI: Last Name: 24) Legal Entity Name (if not an individual): 25) Attention To: And /Or 26) P.O. Box: 27) Street Address: 29) State: 30) Zip Code: 28) City: 31) Telephone Number: 32) Fax Number: 33) E-Mail Address: 34) Demographics of Assignor/Licensee (Optional): Ethnicity: Gender: Race:)American Indian or Alaska Native)Hispanic or Latino)Male)Asian)Not Hispanic or Latino)Female)Black or African-American)Native Hawaiian or Other Pacific Islander)White Assignor/Licensee Contact Representative 35) First Name: MI: Last Name: Suffix: 36) Company Name: 37) Attention To: 38) P.O. Box: And 39) Street Address:

40) City:

43) Telephone Number:

45) E-Mail Address:

42) Zip Code:

41) State:

44) Fax Number:

Transferor Information (for Transfers of Control only)

4C) Transferencia (n), (Calant Ora)								
46) Transferor is a(n): (Select One)	, ,-	,		_	.= /	١٥.		. •
()Individual ()Unincorporated Association		Γrust (·		ent Entity ()Corporat	ion ()Limited Liabili	ty Company
() General Partnership () Limited Partnershi	р () Lim	ited L	iability Pa	artnership			
() Other:								
47) FCC Registration Number (FRN):								
48) First Name (if individual):		N	ΛI:	Last Na	ame:			Suffix:
49) Legal Entity Name (if not an individual):								
50) Attention To:								
51) P.O. Box:	And /Or	52) Stre	eet Ac	ldress:				
53) City:					54) State:		55) Zip Code:	
56) Telephone Number:				57) Fax I	Number:			
58) E-Mail Address:	,							
59) Demographics of Transferor (Optional):								
Race: ()American Indian or Alaska Native	Ethn (icity:)Hispani	ic or L	atino		Gei (nder:)Male	
()Asian	()Not His	panic	or Latino		()Female	
()Black or African-American								
()Native Hawaiian or Other Pacific Islander								
()White								
Transferor Contact Representative								
60) First Name:			MI:	Last Na	ame:			Suffix:
61) Company Name:								
62) Attention To:								
63) P.O. Box:	And /Or	64) Stre	eet Ad	dress:				
65) City:					66) State:		67) Zip Code:	
68) Telephone Number:				69) Fax I	Number:			
70) E-Mail Address:								

Assignee/Transferee Information								
71) Assignee/Transferee is a(n): (Select One) () Individual ()Unincorporated Association	()	Trust ()(Governm	entEntity ()Cor	poration	n (X)Limited Liability C	Company
() General Partnership () Limited Partnersh	nip	() Lim	nited L	_iability P	artnership			
() Other:								
72) FCC Registration Number (FRN): 0003291192								1
73) First Name (if individual):		M	ΛI:	Last Na	me:			Suffix:
74) Legal Entity Name (if not an individual):								
75) Attention To: Cecil J Mathew								
76) Real Party in Interest FCC Registration Number (FR	N):							
77) Name of Real Party in Interest:								
78) P.O. Box:	And /Or	1 79) Stre	eet Ad	ldress:	208 S. Akard Street	t, RM 10	016	
80) City: Dallas					81) State: TX		80) Zip Code: 75202	
83) Telephone Number: (855)699-7073				84) Fax N	Number: (214)746	6-6410		
85) E-Mail Address: FCCMW@att.com								
CO. Danie was king of Annian a Transfer of Co.	·! I\		7					
86) Demographics of Assignee/Transferee (Op Race:		: nicity:	_		. ,————	Gen	der:	
()American Indian or Alaska Native	()Hispani	ic or L	atino		1)Male	
()Asian	()Not Hisp	panic	or Latino		()Female	
()Black or African-American								
()Native Hawaiian or Other Pacific Islander								
()White								
Assignee/Transferee Contact Representative (i) Check here if same as Assignee/Transferee.	f other	than Ass	signe	ee/Trans	eferee)			
87) First Name:			MI:	Last Na	me:			Suffix:
88) Company Name: AT&T Mobility LLC								
89) Attention To: Michael P. Goggin								
90) P.O. Box:	And /Or	91) Stre	eet Ad	ldress: ´	1120 20th Street NW	/, Suite	1000	
92) City: Washington					93) State: DC		94) Zip Code: 20036	
95) Telephone Number: (202)457-2055				96) Fax N	Number:			
97) E-Mail Address: michael.p.goggin@att.com								

Ownership Disclosure Information	
98a) Is the Assignee/Transferee required to file FCC Form 602, Ownership Disclosure Information for the Wireless Telecommunications Services?	() <u>Y</u> es <u>N</u> o
98b) If 94a is 'Y', provide the File Number of the FCC Form 602 that is required to be submitted in conjunction with this application or is already on file with the FCC.	File Number:
Alien Ownership (If any answer is 'Y", provide an attachment explaining the circumstances. refer to the Main Form Instructions for the "Alien Ownership Questions".)	In preparing the attachment,
99) Is the Assignee/Post-transfer Licensee a foreign government or the representative of any foreign government?	()Yes <u>N</u> o
100) Is the Assignee/Post-Transfer Licensee an alien or the representative of an alien?	() Yes <u>N</u> o
101) Is the Assignee/Post-Transfer Licensee a corporation organized under the laws of any foreign government?	()Yes <u>N</u> o
102) Is the Assignee/Post-Transfer Licensee a corporation of which more than one-fifth of the capital stock is owned of record or voted by aliens or their representatives, or by a foreign government or representative thereof, or by any corporation organized under the laws of a foreign country?	() <u>Y</u> es <u>N</u> o
103a) Is the Assignee/Post-Transfer Licensee directly or indirectly controlled by any other corporation of which more than one-fourth of the capital stock is owned of record or voted by aliens or their representatives, or by a foreign government or representative thereof, or by any corporation organized under the laws of a foreign country?	() <u>Y</u> es <u>N</u> o
103b) If the answer to 102 or 103a is 'Y' select one of the choices below.	
The Assignee or Post-Transfer Licensee is exempt from the provisions of Section 310(b). It is not necessary to file a petition for declaratory ruling if the Assignee or Post-Transfer Licensee included ltem 101a a showing that the subject License(s) is exempt from the provisions of Section 310(b). The Assignee or Post-Transfer Licensee has received a declaratory ruling(s) approving its foreign owner acquisition of additional spectrum for the provision of a wireless service in a geographic coverage area Licensee has been previously authorized. If checked, include in the attachment required by Item 100 or Item 101a the citation(s) of the applicable deep FCC Record citation, if available, release date, and a statement that there has been no change in the formal transfer Licensee since the issuance of its ruling. The Assignee or Post-Transfer Licensee: (i) has received a declaratory ruling(s) approving its foreign certification specified immediately above; or (ii) is an "affiliate" of a Licensee or Lessee/SubLessee the Section 1.990(a) of the Commission's Rules, 47 C.F.R. § 1.990(a), and is relying on the affiliate's ruling permitted under the affiliate's ruling and Section 1.994(b) of the Rules, 47 C.F.R. § 1.994(b).	rship, and the <u>application</u> involves only the a for which the <u>Assignee</u> or <u>Post-Transfer</u> claratory ruling(s) by DA/FCC number, the preign ownership of the <u>Assignee</u> or <u>Post-transfer</u> ownership, but is not able to make the at received a declaratory ruling(s) under
If checked, and if the <u>Assignee</u> or <u>Post-Transfer Licensee</u> received its declaratory ruling(s) on or after required by Item <u>102</u> or Item <u>103a</u> the citation(s) of the <u>Assignee</u> or <u>Post-Transfer Licensee</u> 's declarator Record citation, if available, release date, and a statement that the <u>Assignee</u> or <u>Post-Transfer Licensee</u> conditions of its ruling and with the Commission's Rules.	ry ruling(s) by DA/FCC number, the FCC
If checked, and if the <u>Assignee</u> or <u>Post-Transfer Licensee</u> received its declaratory ruling(s) prior to A required by Item <u>103a</u> a copy of a petition for declaratory ruling filed contemporaneously with the Con <u>Transfer Licensee's</u> existing ruling(s) to cover the same radio service(s) and geographic coverage area(s the <u>Assignee</u> or <u>Post-Transfer Licensee</u> may request a new declaratory ruling pursuant to Section 1.990 1.990(a). Petitions for declaratory ruling may be filed electronically on the Internet through the Internat copy attached hereto).	mission to extend the <u>Assignee</u> or <u>Post-</u> s) involved in the <u>application</u> . Alternatively, (a) of the Commission's Rules, 47 C.F.R. §
If checked, and if the <u>Assignee</u> or <u>Post-Transfer Licensee</u> is relying on an affiliate's ruling for purposes of the attachment required by Item <u>100</u> or Item <u>101a</u> the citation(s) of the applicable declaratory ruling(s) by if available, release date, and a statement that the <u>Assignee</u> or <u>Post-Transfer Licensee</u> is in compliance of affiliate(s)'s ruling and with the Commission's Rules. The <u>Assignee</u> or <u>Post-Transfer Licensee</u> must also in by the named affiliate or other qualified entity as specified in Section 1.994(b) of the Rules, 47 C.F.R. § Items <u>102</u> or <u>103a</u> , as applicable.	DA/FCC number, the FCC Record citation, with the terms and conditions of the named nclude a certification of compliance signed
The <u>Assignee or Post-Transfer Licensee</u> has not received a declaratory ruling approving its foreign owner under Section 1.990(a) of the Commission's Rules, 47 C.F.R. § 1.990(a), in a petition filed contemporar	
If checked, include in the attachment required by Item 102 or 103 a copy of the petition for declarator Commission pursuant to Section 1.990(a) of the Commission's Rules, 47 C.F.R. § 1.990(a). Petitive electronically on the Internet through the International Bureau Filing System (IBFS) (with a copy attached	tions for declaratory ruling may be filed

Basic	c Qualification Information	
104)	Has the Assignee/Transferee or any party to this application had any FCC station authorization, license or construction permit revoked or had any application for an initial, modification, or renewal of FCC station authorization, license, or construction permit denied by the Commission?	() <u>Y</u> es <u>N</u> o
	If 'Y', attach an exhibit explaining the circumstances.	
105)	Has the Assignee/Transferee or any party to this application, or any party directly or indirectly controlling the Assignee/Transferee ever been convicted of a felony by any state or federal court?	() <u>Y</u> es <u>N</u> o
	If 'Y', attach an exhibit explaining the circumstances.	
106)	Has any court finally adjudged the Assignee/Transferee, or any party directly or indirectly controlling the Assignee/Transferee guilty of unlawfully monopolizing or attempting unlawfully to monopolize radio communication, directly or indirectly, through control of manufacture or sale of radio apparatus, exclusive traffic arrangement, or any other means or unfair methods of competition?	() <u>Y</u> es <u>N</u> o
	If 'Y', attach an exhibit explaining the circumstances.	
Assi (The Assignor/Transferor Certification Statements The Assignor/Transferor certifies either that (1) the authorization will not be assigned or that control of the consent of the Federal Communications Commission has been given, or (2) prior Commission consent is subject to streamlined notification procedures for <i>pro forma</i> assignments and transfers by telecommunication the Commission's Rules.	s not required because the transaction is
2)	The Assignor/Transferor certifies that all statements made in this application and in the exhibits, attachments, are material, are part of this application, and are true, complete, correct, and made in good faith.	or documents incorporated by reference
3)	The Assignor/Transferor certifies that it is not in default on any payment for Commission licenses non-tax debt owed to any federal agency.	and that it is not delinquent on any
Тур	ed or Printed Name of Party Authorized to Sign	
107)	First Name: MI: Last Name:	Suffix:
108)	Title:	
Signa	ature:	109) Date:
FAIL	URE TO SIGN THIS APPLICATION MAY RESULT IN DISMISSAL OF THE APPLICATION AND FORFEIT	TURE OF ANY FEES PAID

WILLFUL FALSE STATEMENTS MADE ON THIS FORM OR ANY ATTACHMENTS ARE PUNISHABLE BY FINE AND/OR IMPRISONMENT (U.S. Code, Title 18, Section 1001) AND/OR REVOCATION OF ANY STATION LICENSE OR CONSTRUCTION PERMIT (U.S. Code, Title 47, Section 312(a)(1)), AND/OR FORFEITURE (U.S. Code, Title 47, Section 503).

Spe	ctrum Aggregation Limit Certifications	
110	O) The Assignee/Transferee certifies that grant of this application would not cause the Assignee/Transferee to be in violation of the 40 megahertz in-band spectrum aggregation limit set forth under Section 96.31 of the Commission's Rules for 3.5 GHz licenses, taking into consideration the spectrum attribution rules under Section 20.22(b) of the Commission's Rules.	() <u>Y</u> es <u>N</u> o
	*If the Assignee/Transferee has sought a waiver of Section 96.31 in connection with this application, it may make this certification subject to the outcome of the waiver request.	
11	1) The Assignee/Transferee certifies that grant of this application would not cause the Assignee/Transferee to be in violation of the 40 megahertz in-band spectrum aggregation limit set forth under Section 27.1606 of the Commission's Rules for 3.45 GHz licenses, taking into consideration the spectrum attribution rules under Section 20.22(b) of the Commission's Rules.	()Yes No
	*If the Assignee/Transferee has sought a waiver of Section 27.1606 in connection with this application, it may make this certification subject to the outcome of the waiver request	
Assi	gnee/Transferee Certification Statements	
1)	The Assignee/Transferee certifies either that (1) the authorization(s) will not be assigned or that control of the consent of the Federal Communications Commission has been given, or (2) prior Commission consensubject to streamlined notification procedures for <i>pro forma</i> assignments and transfers by telecommunication Commission's Rules.	t is not required because the transaction is
2)	The Assignee/Transferee waives any claim to the use of any particular frequency or of the electromagnetic of the United States because of the previous use of the same, whether by license or otherwise, and request application.	
3)	The Assignee/Transferee certifies that grant of this application would not cause the Assignee or Transferee ownership or attribution rules.* *If the Assignee/Transferee has sought a waiver of any such rule in connection with this application, it may	
	outcome of the waiver request.	
4)	The Assignee/Transferee agrees to assume all obligations and abide by all conditions imposed on the authorization(s), unless the Federal Communications Commission pursuant to a request made herein oth done by, or any right accrued by, or any suit or proceeding had or commenced against the Assignor/Trans	erwise allows, except for liability for any act
5)	The Assignee/Transferee certifies that all statements made in this application and in the exhibits, attac reference are material, are part of this application, and are true, complete, correct, and made in good faith.	
6)	The Assignee/Transferee certifies that neither it nor any other party to the application is subject to a deni 5301 of the Anti-Drug Abuse Act of 1988, 21 U.S.C. § 862, because of a conviction for possession or di certification does not apply to applications filed in services exempted under Section 1.2002(c) of the Com of the Commission's Rules for the definition of "party to the application" as used in this certification.	stribution of a controlled substance. This

- 7) The Assignee/Transferee certifies that it is not in default on any payment for Commission licenses and that it is not delinquent on any non-tax debt owed to any federal agency.
- 8) The Assignee/Transferee certifies that it and all of the related individuals and entities required to be disclosed on this application and FCC Form 602 (FCC Ownership Disclosure Information for the Wireless Telecommunications Services) are not person(s) who have been, for reasons of national security, barred by any agency of the Federal Government from bidding on a contract, participating in an auction, or receiving a grant. This certification applies only to applications for licenses for spectrum that is required by Sections 6103, 6401-6403 of the Middle Class Tax Relief and Job Creation Act of 2012, codified at 47 U.S.C. §§ 309, 1413, 1451-1452, to be assigned by a system of competitive bidding under 47 U.S.C. § 309(j).

Typed or Printed Name of Party Authorized to Sign

Typed of I filited Name of I arty Authorized to orgin				
112) First Name: Jessica	MI: B	Last Name: Lyons		Suffix:
113) Title: Asst. Secretary of Manager	ı	<u>I</u>		
Signature:			1140) D	ate:
Jessica B Lyons			03/15/2	2024
FAILURE TO SIGN THIS APPLICATION MAY RESULT IN DISMI	SSAL OF	THE APPLICATION AND FORFEITURE OF ANY	FEES P	AID.
WILLFUL FALSE STATEMENTS MADE ON THIS FORM OR ANY Title 18, Section 1001) AND/OR REVOCATION OF ANY STATIO AND/OR FORFEITURE (U.S. Code, Title 47, Section 503).				,

Authorizations To Be Assigned or Transferred

115) Call Sign	116) Radio Service Code	117) Location Number	118) Path Number (Microwave only)	119) Frequency Number	120) Lower or Center Frequency (MHz)	121) Upper Frequency (MHz)	122) Constructed Yes / No

Schedule for Notification of Consummation of an Assignment of Authorization or a Transfer of Control

Approved by OMB 3060 - 0800 See Main Form instructions for public burden estimate

1) Provide the File Number of the Assignment of Authorization or Transfer of Control application.	File Number: 0010345939
2) Provide the actual date of consummation for the Assignment of Authorization or Transfer of Control.	(MM/DD/YYYY) 03/15/2024

Reference Copy Only. Do Not Mail to the FCC as an Application.

FCC Form 608 FCC Application or Notification for Spectrum Leasing Arrangement/ Main Form

Notification of a Private Commons Arrangement Wireless Telecommunications Bureau

See 608 Main Form Instructions

3060-1058

Submitted: 02/21/2024 at 08:39:27

File Number: 0010931462

Public Safety and Homeland Security Bureau

For public burden estimate

General	Linfo	rmati	on
			~

Application/Notification Purpose				
1a) Purpose of Filing (Select only one):				
(X) LN – New () LM – N	Modification	() LU – Administrative Update	e	
() LT – Transfer of Control () LE – I	Extend the Term	() LC - Cancel		
() LI – Light Touch Leasing Certification () AM –	Amendment	() WD -Withdraw		
() NT - Required Notifications				
1b) If this filing is for an Amendment (AM) or Withdrawal (WD), enk Application/Notification currently on file with the FCC.	er the File Number of the	e pending File Number.		
Classification of Filing				
For Leases/Subleases Only				
2a) Classification of Filing (Selectonly one):	2b) Type	e of Filing		
(X) ML – Spectrum Manager Lease	(X)L-	(X)L-Lease		
() TL – <i>De Facto</i> Transfer Lease	()S-	() S - Sublease (Must be filed manually)		
For Private Commons Arrangements Only (Must be filed Manua	illy)			
2c) This filing will be a Private Commons Arrangement pursuant to only one):	· Zu) ii a r	Private Commons Arrangement pursuant to a lie, choose the legal type (Select only one):	_ease or	
() N— License	() M	-Spectrum Manager		
()L— Lease	()T-	–De Facto Transfer		
() S — Sublease				
Term of Lease/Sublease				
3) Indicate whether the existing Lease/Sublease is:	(X) Long-Ter	rm or () Short-Term		
ECIP	-t (FOID)0	(NAV N-		
4) Is this lease being filed under the Enhanced Competition Incer	nive Program (ECIP)?	(M) Te2 MO		
5) Is this ECIP lease being filed under the 'Small Carrier or Tribal (_) Small Carrier or Tribal Nation Transaction Prong (_) Rural-Focused Transaction Prong	Nation Transaction' P	rong or the 'Rural-Focused Transaction' Pron	g?	

Other Wireless Licenses	
6a) Is this filing part of a series of filings involving other wireless license(s) or lease(s) held by the Applicant, affiliates of the Licensee (e.g., parents, subsidiaries, or commonly-controlled entities), or third parties that are not included on this filing and for which Commission approval or notification is required?	(Y) <u>Y</u> es <u>N</u> o
6b) If the answer to 4a is 'Y', is this filing the lead Application/Notification?	(N)Yes No
6c) If the answer to 4a is "Y" and the answer to 4b is "N", provide the File Number of the lead Application/Notification.	File Number: 0010345161
Attachments	
7) Are attachments (other than associated schedules) being filed with this Application/Notification?	(Y) <u>Y</u> es <u>N</u> o
Fees and Waivers Exemption from Application Fees	
8) Is the Applicant exempt from FCC application fees?	(N) <u>Y</u> es <u>N</u> o
If the answer to 6 is 'Y', attach an exhibit demonstrating how the applicant is exempt from FCC application fees.	(M)Zee Ze
Waiver/Deferral of Fees	
9) Is a waiver/deferral of the FCC application fees being requested?	(N) <u>Y</u> es <u>N</u> o
If the answer to 7 is 'Y', attach a date-stamped copy of the request for waiver/deferral of the FCC application fees.	
Waiver of Commission Rules	
10) Does this filing include a request for waiver of the Commission's Rules (other than a request for application fee waivers)?	(N) <u>Y</u> es <u>N</u> o
If the answer to 8a is 'Y', attach an exhibit specifying the rule section(s) for which a waiver is being requested and including a justification for the waiver request.	
Regulatory Status and Offerings	
Radio Service Offerings	
11) The Applicant will provide the following fype(s) of radio service offerings (select all that apply):	
() Common Carrier () Non-common Carrier () Private, internal communication	ns () Broadcast Service
All entities that are planning to use the leased spectrum for telecommunications services should select common of telecommunications services means the offering of telecommunications (i.e., the transmission, between or among information of the user's choosing, without change in the form or content of the information as sent and received) classes of users as to be effectively available directly to the public, regardless of the facilities used. Non-common indiscriminately for hire as carriers of communications provided by the customer. A person engaged in radio broad person is so engaged, be deemed a common carrier. Thus, those entities meeting this definition would select no internal users are those entities that utilize telecommunications services purely for internal business purposes or a for-hire or for-profit basis. Such entities should select 'Private' for this item. The term 'Broadcast Services' sha "broadcasting" in § 3(6) of the Communications Act of 1934, i.e., the dissemination of radio communications interior by the intermediary of relay stations." 47 U.S.C. § 153(6).	g points specified by the user, of for a fee directly to the public, or to such carriers do not hold themselves out adcasting shall not, insofar as such in-common carrier for this item. Private public safefy communications and not old have the same meaning as that for
If the Applicant is modifying the type of radio service offerings it provides, please provide an exhibit explaining the	modification.

Radio Service			
12) The Applicant will provide the following type(s) of ra	adio service (select all that apply)	:	
() Fixed () Mobile	() Radiolocation	() Satellite (sound)	() Broadcast Services
13) Does the Applicant propose to provide service inter	connected to the public telephon	e network?	()Yes No
Designated Entity Information (If the	answer to 12a, 12b or 12c is	'Y', Schedule A must be comple	eted.)
Bidding Credits			
14a) Does this filing involve any spectrum associated within the last five years?	with any licenses that were aw	arded with bidding credits	(N) Yes No
If the response to this item is 'Y', the licenses ma Applicant should answer relevant bidding credit of		enrichment rules, and the	
Closed Bidding			
14b) Does this filing involve any spectrum associated closed bidding within the last five years?	with any licenses that were origi	inally granted pursuant to	(N)Yes No
If the response to this item is 'Y', the Applicant s	hould answer relevant closed bid	dding questions.	
Competition-Related Information			
15) Does this filing involve a license authorization o interconnected mobile voice and/or data services authorization(s) or spectrum leasing arrangement voice and/or data services, in which the Applicar 20.22(b) of the Commission's Rules, either as a li	that would create a geographic of (s), that also could be used to prost already holds attributable intelligence.	overlap with another license by de interconnected mobile rests, as defined in Section	(γ) <u>Y</u> es <u>N</u> o
If 'Y', specify in an exhibit all geographic areas spectrum overlaps and the total amount of specteach geographic area/market.			
16) If the answer to Item 13 is 'Y', would/does this appreduce the number of entities providing service in		or subleasing arrangement	(N)Yes No
Broadband Radio Service and Educ	cational Broadband	Service Information	
17a) Will the requested facilities be used to provide mu	lltichannel video programming se	ervice?	() <u>Y</u> es <u>N</u> o
17b) If the answer to 15a is 'Y', does the Applicant op Section 27.1202 of the Commission's Rules) in within the geographic service area of the request	a cable television system whos		() <u>Y</u> es <u>N</u> o
If 'Y', provide an exhibit explaining how the Ap of the Commission's Rules or justifying a waive being requested, 8a must be answered 'Y'.			
18) Does the Applicant comply with the programming Commission's Rules?	requirements contained in Sec	ction 27.1203 of the	() Yes No
If 'N', provide an exhibit explaining how the App Rules or justifying a waiver of that rule. If a waiv be answered 'Y'.			

Part 90 Public Safety Services

Eligibility

600 MHz Band Information

20) Is the spectrum leasing/subleasing arrangement for a term of one year or more (either initially or cumulatively) and involves any licenses in the 600 MHz Band initially granted in the last six years that would, if leased, create a geographic overlap with another licenses(s) in which the Lessee/Sublessee already holds attributable interests, as defined in Section 20.22(b) of the Commission's Rules, either as a licensee or spectrum Lessee/Sublessee, and that would result in the Lessee/Sublessee holding an attributable interest, as defined in Section 20.22(b) of the Commission's Rules, in one-third or more of the total suitable and available below-1-GHz spectrum as calculated on a county-by-county population-weighted basis in the relevant license area, utilizing 2010 U.S. Census data?	(N) <u>Y</u> es	<u>N</u> o
The initial grant date is the date that the license was originally granted by the Commission after an auction, even if the license was acquired in the secondary market. The initial grant date is not the date on which the Commission granted an assignment or transfer of control of the license.			
If 'Y', provide an exhibit detailing the proposed spectrum leasing/subleasing exchange of 600 MHz band spectrum in the same market(s), including a list of all file numbers for applications associated with the proposed spectrum leasing arrangement exchange, or describing the <i>pro forma</i> nature of the spectrum leasing arrangement, as appropriate.			
21) Is the spectrum leasing/subleasing arrangement for a term of one year or more (either initially or cumulatively) and involves any licenses that were initially granted as reserved spectrum licenses in the 600 MHz Band in the last six years? Otherwise, enter 'N'.	() <u>Y</u> es	<u>N</u> o
The initial grant date is the date that the license was originally granted by the Commission after an auction, even if the license was acquired in the secondary market. The initial grant date is not the date on which the Commission granted an assignment or transfer of control of the license.			
If 'Y', provide an exhibit demonstrating how the Lessee/Sublessee would have qualified to bid on that reserved spectrum license(s) in Auction 1002 as of the FCC Form 175 filing deadline (February 10, 2016) for Auction 1002, the forward auction of the Broadcast Incentive Auction.			

Licensee Information FRN 22) FCC Registration Number: 0001608363 **Entity** 23) Licensee is a(n) (Select One):)Individual ()Unincorporated Association ()Limited Liability Company)Truşt ()Government Entity (**x**)Corporation ()General Partnership ()Limited Partnership ()Limited Liability Partnership Licensee Name 24) Licensee Name (if entity): Nextel West Corp. 25) Licensee Name (if individual): First: MI: Last: Suffix: 26) Attention To: FCC Regulatory Compliance Address 27) P.O. Box: And 28) Street Address: 12920 SE 38th Street 29) City: Bellevue 30) State: WA 31) Zip Code: 98006 33) FAX Number: 32) Telephone Number: (425)383-8401 (425)383-4840 34) E-Mail Address: FCCRegulatoryComplianceContact@t-mobile.com 35) Demographics (Optional): Race: Ethnicity: Gender:)American Indian or Alaska Native)Hispanic or Latino)Male)Not Hispanic or Latino)Asian)Female)Black or African-American)Native Hawaiian or Other Pacific Islander)White **Licensee Contact Information** Contact Name (if other than Licensee)) Check here if same as Licensee Information Last: Suffix: 37) Company Name: Kiechel Law 38) Attention To: Doane F. Kiechel

Address					
39) P.O. Box:	And /Or	40) Street	Address:	4005 Garrison Street, NW	
41) City: Washington				42) State: DC	43) Zip Code: 20016
44) Telephone Number: (202)487-6770		·	45) FAX	(Number:	
46) E-Mail Address: doane@kiechellaw.com					

Lessee Information FRN 47) FCC Registration Number: 0003291192 48) Lessee is a(n) (Select One):)Unincorporated Association)Individual ()Trust ()Government Entity)Corporation (X)Limited Liability Company)General Partnership ()Limited Partnership)Limited Liability Partnership ()Other: (Lessee Name 49) If the Lessee name is being updated, is the update a result of a change in ownership, corporate structure, or entity for) Yes No which proper Commission approval has not been received or proper notification not provided? 50) Lessee Name (if entity): New Cingular Wireless PCS, LLC 51) Lessee Name (if individual): MI: First: Last: Suffix: 52) Attention To: Cecil J. Mathew Name of Real Party in Interest 53) Name of Real Party in Interest: AT&T Inc. 54) FCC Registration Number (FRN): 0005193701 Address And 56) Street Address: 208 S. Akard Street, RM 1016 55) P.O. Box: /Or 59) Zip Code: **75202** 58) State: TX 57) City: Dallas 60) Telephone Number: (855)699-7073 61) FAX Number: (214)746-6410 62) E-Mail Address: FCCMW@att.com 63) Demographics (Optional): Ethnicity: Gender: Race:)American Indian or Alaska Native)Hispanic or Latino)Male)Not Hispanic or Latino)Female)Black or African-American)Native Hawaiian or Other Pacific Islander)White Lessee Contact Information Contact Name (if other than Lessee)) Check here if same as Lessee Information MI: 64) Name: Suffix: First: Last: 65) Company Name: AT&T Mobility LLC 66) Attention To: Jessica B. Lyons Address 67) P.O. Box: And /Or 68) Street Address: 601 New Jersey Ave. NW, Suite 650 69) City: Washington 71) Zip Code: **20001** 70) State: **pc** 72) Telephone Number: (202)457-2100 73) FAX Number:

74) E-Mail Address: jessica.lyons@att.com

Subjecce Information

102) E-Mail Address:

FRN									
75) FCC Registration Number:									
Entity									
76) Sublessee is a(n) (Select One):									
()Individual ()Unincorporated Associ	iation ())Trust	()(Governn	nent Entity ()	Corporation	on ()L	imited Liabilit	y Company
()General Partnership ()Limited Par	rtnership (()Li	imited Lia	ibility Pa	artnership				
()Other:									
Sublessee Name	It a undoto o re	- sult of	- chonge	::: 21182			4ih		Voc. No.
77) If the Sublessee name is being updated, is for which proper Commission approval has						iciure, or e	enuty	,) <u>Y</u> es <u>N</u> o
78) Sublessee Name (if entity):		-			•				
79) Sublessee Name (if individual): First:			MI:	\neg	Last:				Suffix:
80) Attention To:									<u> </u>
Name of Book Sarty in Interest									
Name of Real Party in Interest 81) Name of Real Party in Interest:									
82) FCC Registration Number (FRN):									
Address									
83) P.O. Box:	And /Or	84) 5	Street Add	Iress:					
85) City:	1 / 5.			$\neg \tau$	86) State:	8	7) Zip Cod	e:	
88) Telephone Number:			89	9) FAX	Number:				
90) E-Mail Address:									
91) Demographics (Optional):									
Race:		Ethn	icity:	o or Lati	ina		Gender:		
()American Indian or Alaska Native		()Hispani				()Male		
()Asian		()Not His	panic or	Latino		()Fem	ale	
()Black or African-American									
()Native Hawaiian or Other Pacific Islander									
()White									
Sublessee Contact Information	n								
Contact Name (if other than Sublessee)									
() Check here if same as Suble 92) Name: First:	ssee Inforn	natio	<u>n</u>	MI:	Last:				Suffix:
,				IVII.	Last.				Julia.
93) Company Name:									
94) Attention To:									
Address 95) P.O. Box:	And	06) \$	Street Add	droce:					
, , , , , , , , , , , , , , , , , , , ,	And /Or	90) 3	Mieer Auc	леss. -					
97) City:					98) State:	9:	9) Zip Cod	e:	
100) Telephone Number:			10	01) FAX	K Number:				

Transferee Information 103) FCC Registration Number: Entity 104) Transferee is a(n) (Select One):)Individual ()Unincorporated Association ()Trust ()Government Entity ()Corporation ()Limited Liability Company)General Partnership ()Limited Partnership)Limited Liability Partnership)Other: _ Transferee Name 105) Transferee Name (if entity): 106) Transferee Name (if individual): First: Suffix: Last: 107) Attention To: Name of Real Party in Interest 108) Name of Real Party in Interest: 109) FCC Registration Number (FRN): Address And /Or 110) P.O. Box: 111) Street Address: 112) City: 113) State: 114) Zip Code: 115) Telephone Number: 116) FAX Number: 117) E-Mail Address: 118) Demographics (Optional): Ethnicity: Gender:)American Indian or Alaska Native)Hispanic or Latino)Male)Not Hispanic or Latino)Female ()Asian)Black or African-American)Native Hawaiian or Other Pacific Islander)White Transferee Contact Information Contact Name (if other than Transferee)) Check here if same as Transferee Information 119) Name: MI: Last: Suffix: 120) Company Name: 121) Attention To: Address 122) P.O. Box: 123) Street Address: And 124) City: 125) State: 126) Zip Code: 127) Telephone Number: 128) FAX Number:

128) E-Mail Address:

Transferor Information 130) FCC Registration Number: **Entity** 131) Transferor is a(n) (Select One):)Individual ()Unincorporated Association ()Government Entity ()Corporation ()Limited Liability Company)Trust ()General Partnership ()Limited Partnership ()Limited Liability Partnership Transferor Name 132) Transferor Name (if entity): 133) Transferor Name (if individual): First: MI: Last: Suffix: 134) Attention To: Address 135) P.O. Box: And 134) Street Address: 137) City: 138) State: 139) Zip Code: 140) Telephone Number: 140) FAX Number: 142) E-Mail Address: 141) Demographics (Optional): Race: Ethnicity: Gender:)American Indian or Alaska Native)Hispanic or Latino)Male)Not Hispanic or Latino)Female)Asian)Black or African-American)Native Hawaiian or Other Pacific Islander)White **Transferor Contact Information** Contact Name (if other than Transferor)) Check here if same as Transferor Information MI: Last: Suffix: 142) Name: 143) Company Name: 144) Attention To: Address 146) Street Address: 145) P.O. Box: And 147) City: 148) State: 149) Zip Code:

151) FAX Number:

150) Telephone Number:

152) E-Mail Address:

Ownership Disclosure Information

FCC Form 602

155a) Is the Applicant required to file FCC Form 602, Ownership Disclosure Information for the Wireless Telecommunications Services?	(Y) <u>Y</u> es <u>N</u> o
155b) If the answer to 153a is 'Y', provide the File Number of FCC Form 602 that has been filed in conjunction with application or is already on file with the FCC.	e Number: 0010394287

Alien Ownership Questions

Alien Ownership (If any answer is 'Y", provide an attachment explaining the circumstances. In preparing the attachment, refer to the Main Form Instructions for the "Alien Ownership Questions".)

- IVICAIII	Alien Ownership Questions .)	
156)	Is the Lessee/Sublessee or Post-Transfer Lessee/Sublessee a foreign government or the representative of any foreign government?	(N) <u>Y</u> es <u>N</u> o
157)	Is the Lessee/Sublessee or Post-Transfer Lessee/Sublessee an alien or the representative of an alien?	(N) <u>Y</u> es <u>N</u> o
158)	Is the Lessee/Sublessee or Post-Transfer Lessee/Sublessee a corporation organized under the laws of a foreign government?	(N) <u>Y</u> es <u>N</u> o
159)	Is the Lessee/Sublessee or Post-Transfer Lessee/Sublessee a corporation of which more than one-fifth of the capital stock is owned of record or voted by aliens or their representatives, or by a foreign government or representative thereof, or by any corporation organized under the laws of a foreign country?	
160a)	Is the Lessee/Sublessee or Post-Transfer Lessee/Sublessee directly or indirectly controlled by any other corporation of which more than one-fourth of the capital stock is owned of record or voted by aliens or their representatives, or by a foreign government or representative thereof, or by any corporation organized under the laws of a foreign country?	

160b) If the answer to 157 or 158a is 'Y' select one of the choices below.
	The Lessee/Sublessee or Post-Transfer Lessee/Sublessee is exempt from the provisions of Section 310(b).
	It is not necessary to file a petition for declaratory ruling if the Lessee/Sublessee or Post-Transfer Lessee/Sublessee includes in the attachment required by Item 157 or Item 158a a showing that the subject Lease(s) is exempt from the provisions of Section 310(b).
	The Lessee/Sublessee or Post-Transfer Lessee/Sublessee has received a declaratory ruling(s) approving its foreign ownership, and the application/notification involves only the acquisition/use of additional spectrum for the provision of a wireless service in a geographic coverage area for which the Lessee/Sublessee or Post-Transfer Lessee/Sublessee has been previously authorized.
	If checked, include in the attachment required by Item 157 or Item 158a the citation(s) of the applicable declaratory ruling(s) by DA/FCC number, the FCC Record citation, if available, release date, and a statement that there has been no change in the foreign ownership of the Lessee/Sublessee or Post-Transfer Lessee/Sublessee since the issuance of its ruling.
	The Lessee/Sublessee or Post-Transfer Lessee/Sublessee: (i) has received a declaratory ruling(s) approving its foreign ownership, but is not able to make the certification specified immediately above; or (ii) is an "affiliate" of a Licensee or Lessee/SubLessee that received a declaratory ruling(s) under Section 1.990(a) of the Commission's Rules, 47 CFR § 1.990(a), and is relying on the affiliate's ruling for purposes of filing this application/notification as permitted under the affiliate's ruling and Section 1.994(b) of the Rules, 47 CFR § 1.994(b).
	If checked, and if the Lessee/Sublessee or Post-Transfer Lessee/Sublessee received its declaratory ruling(s) on or after August 9, 2013, include in the attachment required by Item 157 or Item 158a the citation(s) of the Lessee/Sublessee or Post-Transfer Lessee/Sublessee's declaratory ruling(s) by DA/FCC number, the FCC Record citation, if available, release date, and a statement that the Lessee/Sublessee or Post-Transfer Lessee/Sublessee is in compliance with the terms and conditions of its ruling and with the Commission's Rules.
	If checked, and if the Lessee/Sublessee or Post-Ttransfer Lessee/Sublessee received its declaratory ruling(s) prior to August 9, 2013, include in the attachment required by Item 156a a copy of a petition for declaratory ruling filed contemporaneously with the Commission to extend the Lessee/Sublessee or Post-Transfer Lessee/Sublessee's existing ruling(s) to cover the same radio service(s) and geographic coverage area(s) involved in the application/notificationm. Alternatively, the Lessee/Sublessee or Post-Transfer Lessee/Sublessee may request a new declaratory ruling pursuant to Section 1.990(a) of the Commission's Rules, 47 CFR § 1.990(a). Petitions for declaratory ruling may be filed electronically on the Internet through the International Bureau Filing System (IBFS) (with a copy attached hereto).
	If checked, and if the Lessee/Sublessee or Post-Transfer Lessee/Sublessee is relying on an affiliate's ruling for purposes of filing this application/notification, include in the attachment required by Item 157 or Item 158a the citation(s) of the applicable declaratory ruling(s) by DA/FCC number, the FCC Record citation, if available, release date, and a statement that the Lessee/Sublessee or Post-Transfer Lessee/Sublessee is in compliance with the terms and conditions of the named affiliate's ruling and with the Commission's Rules. The Lessee/Sublessee or Post-Transfer Lessee/Sublessee must also include a certification of compliance signed by the named affiliate or other qualified entity as specified in Section 1.994(b) of the Rules, 47 CFR § 1.994(b). See Main Form Instructions for Items 155 or 156a, as applicable.
	The Lessee/Sublessee or Post-Transfer Lessee/Sublessee has not received a declaratory ruling approving its foreign ownership and is requesting a declaratory ruling under Section 1.990(a) of the Commission's Rules, 47 CFR § 1.990(a), in a petition filed contemporaneously with the Commission.
	If checked, include in the attachment required by Item 157 or 158a a copy of the petition for declaratory ruling filed contemporaneously with the Commission pursuant to Section 1.990(a) of the Commission's Rules, 47 CFR § 1.990(a). Petitions for declaratory ruling may be filed electronically on the Internet through the International Bureau Filing System (IBFS) (with a copy attached hereto).
	ic Qualification Information • Qualification Questions (If any answer is 'Y', provide an attachment explaining the circumstances)
	Has the Applicant or any party to this application had any FCC station authorization, license, or construction permit revoked or had any application for an initial, modification, or renewal of FCC station authorization, license, or construction permit denied by the Commission?
162)	Has the Applicant or any party to this filing, or any party directly or indirectly controlling the Applicant or any party to this filing ever been convicted of a felony by any state or federal court?
163)	Has any court finally adjudged the Applicant or any party directly or indirectly controlling the Applicant guilty of unlawfully monopolizing or attempting unlawfully to monopolize radio communication, directly or indirectly, through control of manufacture or sale of radio apparatus, exclusive traffic arrangement, or any other means or unfair methods of competition?

Lic	ensee Certification Statements		
1)	The Licensee agrees that the Lease is not a sale or transfe	er of the license itself.	
2)	The Licensee certifies that it will not consent to assignmen Rules and Regulations.	t of the Lease except to the extent such assignment complies with	the Commission's
3)	The Licensee certifies that it holds exclusive use rights to u	se the licensed spectrum.	
4)	The Licensee certifies that it is not in default on any payme any federal agency.	ent for Commission licenses and that it is not delinquent on any no	on-tax debt owed to
doc		this Application/Notification and in the schedules, exhibit t of this Application/Notification, and are true, complete, co	
Tvi	oe or Printed Name of Party Authorized to Sign	n	
164	First Name: Jenny MI:	Last Name: Knopf	Suffix:
165) Title: Sr. Director		
166	Cignoture: Janny Knant	167) Doto: 02/24/2024	
100	Signature: Jenny Knopf	167) Date: 02/21/2024	
FAII	URE TO SIGN THIS APPLICATION MAY RESULT IN DISM	MISSAL OF THE APPLICATION AND FORFEITURE OF ANY FE	ES PAID.
Cod	le, Title 18, Section 1001) AND/OR REVOCATION OF ANY	NY ATTACHMENTS ARE PUNISHABLE BY FINE AND/OR IMPF STATION LICENSE OR CONSTRUCTION PERMIT (U.S. Code	
312	(a)(1)), AND/OR FORFEITURE (U.S. Code, Title 47, Section	1503).	
Spe	ectrum Aggregation Limit Certification(s)		
wc me 3.5	7) The Licensee/Lessor/Lessee/Sublessor/Sublessee/Trans ould not cause the Licensee/Lessor/Lessee/Sublessor/Sublesegahertz in-band spectrum aggregation limit set forth under so GHz licenses, taking into consideration the spectrum attribummission's rules.	ssee/Transferee to be in violation of the 40 section 96.31 of the Commission's rules for	()Yes No
	If the Licensee/Lessor/Lessee/Sublessor/Sublessee/Tran or any related rule in connection with this application, it moutcome of the waiver request.		
wo me for	8)The Licensee/Lessor/Lessee/Sublessor/Sublessee/Transfe ould not cause the Licensee/Lessor/Lessee/Sublessor/Subles egahertz in-band spectrum aggregation limit set forth under s 3.45 GHz licenses, taking into consideration the spectrum a emmission's rules.	ssee/Transferee to be in violation of the 40 section 27.1606 of the Commission's rules	()Yes No
	If the Licensee/Lessor/Lessee/Sublessor/Sublessee/Tran 27.1606 or any related rule in connection with this applicate the outcome of the waiver request.		

1)	The Lessee agrees that the Lease is n	ot a sale or transfe	r of the license itself.	
2)				tions and other applicable law at all times, and y either the Licensee or the Commission.
3)	Section 5301 of the Anti-Drug Abuse A substance. This certification does not	act of 1988, 21 U.S. apply to application	.C. § 862, because of a conviction for p	a denial of Federal benefits pursuant to ossession or distribution of a controlled action 1.2002(c) of the Commission's Rules. s used in this certification.
4)	acknowledges that it must cooperate for Commission or the Licensee to conduct	ully with any investi ct on-site inspection	ns of transmission facilities, and suspen	e Commission or the Licensee, allow the
5)	that is the subject of this filing is revoke authority to use the leased spectrum a	ed, cancelled, termi nd will be required	inated, or otherwise ceases to be in effe	the date on which the Licensee ceases to
6)	The Lessee agrees the Lease shall no under the Commission's Rules and Re		y entity that is not eligible or qualified to	o enter into a spectrum leasing arrangement
7)			frequency or of the electromagnetic spr thether by spectrum lease or otherwise	ectrum as against the regulatory power of the .
8)	The Lessee certifies that it is not in defany federal agency.	ault on any payme	nt for Commission licenses and that it is	s not delinquent on any non-tax debt owed to
9)	Ownership Disclosure Information for t security, barred by any agency of the F certification applies only to applications	he Wireless Teleco Federal Governmer s for licenses for sp	ommunications Services) are not person nt from bidding on a contract, participati sectrum that is required by Sections 610	on this application and FCC Form 602 (FCC n(s) who have been, for reasons of national ng in an auction, or receiving a grant. This 03, 6401-6403 of the Middle Class Tax Relief a system of competitive bidding under 47
				hedules, exhibits, attachments, or e true, complete, correct, and made in
Type	or Printed Name of Party Autho	orized to Sign		
	First Name: Jessica	MI: B	Last Name: Lyons	Suffix:
171)	Title: Asst. Secretary of Manager			<u> </u>

Lessee Certification Statements

173) Date: 02/21/2024 172) Signature: Jessica B Lyons FAILURE TO SIGN THIS APPLICATION MAY RESULT IN DISMISSAL OF THE APPLICATION AND FORFEITURE OF ANY FEES PAID. WILLFUL FALSE STATEMENTS MADE ON THIS FORM OR ANY ATTACHMENTS ARE PUNISHABLE BY FINE AND/OR IMPRISONMENT (U.S.

Code, Title 18, Section 1001) AND/OR REVOCATION OF ANY STATION LICENSE OR CONSTRUCTION PERMIT (U.S. Code, Title 47, Section 312(a)(1)), AND/OR FORFEITURE (U.S. Code, Title 47, Section 503).

Sublessee Certification Statements The Sublessee agrees that the Lease is not a, sale or transfer of the license itself. 2) The Sublessee acknowledges that it is required to comply with the Commission's Rules and regulations and other applicable law at all times, and if the Sublessee fails to so comply, the Lease may be revoked, cancelled, or terminated by either the licensee or the Commission. The Sublessee certifies that neither it nor any other party to the Application/Notification is subject to a denial of Federal benefits pursuant to 3) Section 5301 of the Anti-Drug Abuse Act of 1988, 21 U.S.C. § 862, because of a conviction for possession or distribution of a controlled substance. This certification does not apply to applications filed in services exempted under Section 1.2002(c) of the Commission's Rules. See Section 1.2002(b) of the Commission's Rules for the definition of "party to the application" as used in this certification. The Sublessee hereby accepts Commission oversight and enforcement consistent with the license authorization. The Sublessee 4) acknowledges that it must cooperate fully with any investigation or inquiry conducted either by the Commission or the Licensee, allow the Commission or the licensee to conduct on-site inspections of transmission facilities, and suspend operations at the direction of the Commission or the Licensee and to the extent that such suspension of operation would be consistent with the applicable Commission policies. 5) The Sublessee acknowledges that in the event an authorization held by a Licensee that has entered into a spectrum leasing arrangement is revoked, cancelled, terminated, or otherwise ceases to be in effect, the Sublessee will have no continuing authority to use the leased spectrum and will be required to terminate its operations no later than the date on which the Licensee ceases to have any authority to operate under the license, unless otherwise authorized by the Commission. 6) The Sublessee agrees the Lease/Sublease shall not be assigned to any entity that is not eligible or qualified to enter into a spectrum leasing arrangement under the Commission's Rules and regulations. 7) The Sublessee waives any claim to the use of any particular frequency or of the electromagnetic spectrum as against the regulatory power of the United States because of the previous use of the same, whether by spectrum lease or otherwise. The Sublessee certifies that it is not in default on any payment for Commission licenses and that it is not delinquent on any non-tax debt owed 8) to any federal agency. 9) The Sublessee certifies that it and all of the related individuals and entities required to be disclosed on this application and FCC Form 602 (FCC Ownership Disclosure Information for the Wireless Telecommunications Services) are not person(s) who have been, for reasons of national security, barred by any agency of the Federal Government from bidding on a contract, participating in an auction, or receiving a grant. This certification applies only to applications for licenses for spectrum that is required by Sections 6103, 6401-6403 of the Middle Class Tax Relief and Job Creation Act of 2012, codified at 47 U.S.C. §§ 309, 1413, 1451-1452, to be assigned by a system of competitive bidding under 47 U.S.C. § 309(j). The Sublessee certifies that all of its statements made in this Application/Notification and in the schedules, exhibits, attachments, or documents incorporated by reference are material, are part of this Application/Notification, and are true, complete, correct, and made in good Type or Printed Name of Party Authorized to Sign 174) First Name: Last Name: Suffix: 175) Title: 176) Signature: 177) Date: FAILURE TO SIGN THIS APPLICATION MAY RESULT IN DISMISSAL OF THE APPLICATION AND FORFEITURE OF ANY FEES PAID.

WILLFUL FALSE STATEMENTS MADE ON THIS FORM OR ANY ATTACHMENTS ARE PUNISHABLE BY FINE AND/OR IMPRISONMENT (U.S. Code, Title 18, Section 1001) AND/OR REVOCATION OF ANY STATION LICENSE OR CONSTRUCTION PERMIT (U.S. Code, Title 47, Section

312(a)(1)), AND/OR FORFEITURE (U.S. Code, Title 47, Section 503).

Transferee Certification Statements The Transferee agrees that the Lease/Sublease is not a sale or transfer of the license itself. 2) The Transferee acknowledges that it is required to comply with the Commission's Rules and Regulations and other applicable law at all times, and if the Transferee fails to so comply, the Lease/Sublease may be revoked, cancelled, or terminated by either the licensee or the Commission. 3) The Transferee certifies that neither it nor any other party to the Application/Notification is subject to a denial of Federal benefits pursuant to Section 5301 of the Anti-Drug Abuse Act of 1988, 21 U.S.C. § 862, because of a conviction for possession or distribution of a controlled substance. This certification does not apply to applications filed in services exempted under Section 1.2002(c) of the Commission's Rules. See Section 1.2002(b) of the Commission's Rules for the definition of "party to the application" as used in this certification.) The Transferee hereby accepts Commission oversight and enforcement consistent with the license authorization. 4) acknowledges that it must cooperate fully with any investigation or inquiry conducted either by the Commission or the Licensee, allow the Commission or the licensee to conduct on-site inspections of transmission facilities, and suspend operations at the direction of the Commission or the Licensee and to the extent that such suspension of operation would be consistent with the applicable Commission policies. 5) The Transferee acknowledges that in the event an authorization held by a Licensee that has entered into a spectrum leasing arrangement is revoked, cancelled, terminated, or otherwise ceases to be in effect, the Transferee will have no continuing authority to use the leased spectrum and will be required to terminate its operations no later than the date on which the Licensee ceases to have any authority to operate under the license, unless otherwise authorized by the Commission. The Transferee agrees the Lease shall not be assigned to any entity that is not eligible or qualified to enter into a spectrum leasing 6) arrangement under the Commission's Rules and Regulations. The Transferee waives any claim to the use of any particular frequency or of the electromagnetic spectrum as against the regulatory power of 7) the United States because of the previous use of the same, whether by spectrum lease or otherwise. The Transferee certifies that it is not in default on any payment for Commission licenses and that it is not delinquent on any non-tax debt owed 8) to any federal agency. 9) The Transferee certifies that it and all of the related individuals and entities required to be disclosed on this application and FCC Form 602 (FCC Ownership Disclosure Information for the Wireless Telecommunications Services) are not person(s) who have been, for reasons of national security, barred by any agency of the Federal Government from bidding on a contract, participating in an auction, or receiving a grant. This certification applies only to applications for licenses for spectrum that is required by Sections 6103, 6401-6403 of the Middle Class Tax Relief and Job Creation Act of 2012, codified at 47 U.S.C. §§ 309, 1413, 1451-1452, to be assigned by a system of competitive bidding under 47 U.S.C. § 309(i). The Transferee certifies that all of its statements made in this Application/Notification and in the schedules, exhibits, attachments, or documents incorporated by reference are material, are part of this Application/Notification, and are true, complete, correct, and made in good faith.

Type or Printed Name of Party Authorized to Sign

178) First Name:

MI: Last Name:

Suffix:

179) Title:

FAILURE TO SIGN THIS APPLICATION MAY RESULT IN DISMISSAL OF THE APPLICATION AND FORFEITURE OF ANY FEES PAID.

WILLFUL FALSE STATEMENTS MADE ON THIS FORM OR ANY ATTACHMENTS ARE PUNISHABLE BY FINE AND/OR IMPRISONMENT (U.S. Code, Title 18, Section 1001) AND/OR REVOCATION OF ANY STATION LICENSE OR CONSTRUCTION PERMIT (U.S. Code, Title 47, Section 312(a)(1)), AND/OR FORFEITURE (U.S. Code, Title 47, Section 503).

Transferor Certification Statements

The Transferor certifies either (1) that control of the Lessee/Sublessee will not be transferred until consent of the Federal Communications Commission has been given, or (2) that prior Commission consent is not required because the Lease/Sublease is subject to streamlined notification procedures for pro forma transfers of control. See Federal Communications Bar Association's Petition for Forbearance from Section 310(d) of the Communications Act Regarding Non-Substantial Assignments of Wireless Licenses and Transfers of Control Involving Telecommunications Carriers and Personal Communications Industry Association's Broadband Personal Communications Services Alliance's Petition for Forbearance For Broadband Personal Communications Services, Memorandum Opinion and Order, 13 FCC Rcd 6293 (1998)

The Transferor certifies that it is not in default on any payment for Commission licenses and that it is not delinquent on any non-tax debt owed to any federal agency.

The Transferor certifies that all of its statements made in this Application/Notification and in the schedules, exhibits, attachments, or documents incorporated by reference are material, are part of this Application/Notification, and are true, complete, correct, and made in good faith.

Type or Printed Name of Party Authorized to Sign

182) First Name:

MI: Last Name:

Suffix:

183) Title:

184) Signature:

FAILURE TO SIGN THIS APPLICATION MAY RESULT IN DISMISSAL OF THE APPLICATION AND FORFEITURE OF ANY FEES PAID.

WILLFUL FALSE STATEMENTS MADE ON THIS FORM OR ANY ATTACHMENTS ARE PUNISHABLE BY FINE AND/OR IMPRISONMENT (U.S. Code, Title 18, Section 1001) AND/OR REVOCATION OF ANY STATION LICENSE OR CONSTRUCTION PERMIT (U.S. Code, Title 47, Section 312(a)(1)), AND/OR FORFEITURE (U.S. Code, Title 47, Section 503).

Private Commons Manager Certification Statements

- The Licensee/Lessee/Sublessee manager of the Private Commons certifies that it will retain de facto control of the use of the spectrum under the Private Commons arrangement, including that it will maintain reasonable oversight over the users' use of the spectrum under the arrangement so as to ensure that the use of the spectrum, and communications equipment employed, comply with all technical and service rules applicable under the license authorization.
- The Licensee/Lessee/Sublessee manager of the Private Commons arrangement certifies that it will maintain the ability to ensure that users 2) under the arrangement comply with all the technical and service rules applicable under the license authorization.
- The Licensee/Lessee/Sublessee manager of the Private Commons certifies that it and all of the related individuals and entities required to be 3) disclosed on this application and FCC Form 602 (FCC Ownership Disclosure Information for the Wireless Telecommunications Services) are not person(s) who have been, for reasons of national security, barred by any agency of the Federal Government from bidding on a contract, participating in an auction, or receiving a grant. This certification applies only to applications for licenses for spectrum that is required by Sections 6103, 6401-6403 of the Middle Class Tax Relief and Job Creation Act of 2012, codified at 47 U.S.C. §§ 309, 1413, 1451-1452, to be assigned by a system of competitive bidding under 47 U.S.C. § 309(j).

The Licensee/Lessee/Sublessee manager of the Private Commons arrangement certifies that all of its statements made in this Notification and in the schedules, exhibits, attachments, or documents incorporated by reference are material, are part of this Notification, and are true, complete, correct, and made in good faith.

Type or Printed Name of Party Au	thorized to Sian		
186) First Name:	MI:	Last Name:	Suffix:
187) Title:	4		
107) Tide.			
188) Signature:		189) Date	:
FAILURE TO SIGN THIS APPLICATION N	MAY RESULT IN DISM	IISSAL OF THE APPLICATION AI	ND FORFEITURE OF ANY FEES PAID.
WILLFUL FALSE STATEMENTS MADE	ON THIS FORM OR A	ANY ATTACHMENTS ARE PUNIS	HABLE BY FINE AND/OR IMPRISONMENT (U.S.
Code, Title 18, Section 1001) AND/OR R	REVOCATION OF AN	Y STATION LICENSE OR CONS	TRUCTION PERMIT (U.S. Code, Title 47, Section
AND TOPETION (I C. C.	Title 47 Coetien	E00)	,

312(a)(1)), AND/OR FORFEITURE (U.S. Code, Title 47, Section 503).

License Authorization(s) or Identifiers (pertaining to Lease(s)/Sublease(s)/Private Commons) Associated with the Spectrum To Be Included in the Filing

190) Call Sign(s) or Lease/Sublease/ Private Commons Identifier(s)	191) Radio Service Code	192) Location Number	193 Path Number (Microwave only)	194) Frequency Number	195) Lower Frequency (MHz)	196) Upper Frequency (MHz)
KNLH495	CW - PCS Broadband					
KNLH605	CW - PCS Broadband					
WPTB358	CW - PCS Broadband					

^{*} Note: Items 192 – 196 are for New Leases involving spectrum associated with site-based authorizations when only a portion of the licensed locations, paths and/or frequencies will be leased.

FCC Form 608 Schedule A

Federal Communications Commission

Approved by OMB 3060 - 1058 See 608 Main Form Instructions for public burden estimate

Schedule for Licensees that Received Bidding Credits or Involving Licenses Won in Closed Bidding

Designated Entity Information Bidding Credits	
Has the full amount of the bidding credits awarded with regard to each of the subject license(s) been paid as part of unjust enrichment payment(s) in previous transaction(s)?	() <u>Y</u> es <u>N</u> o
If the response to Item 1 is 'Y', Items 2 and 3 are not required to be completed.	
Bidding Credits - (Spectrum Manager Leases Only)	
2a) Does the Applicant have a general partnership interest or have a direct or indirect ownership interests of ten percent or greater in the Licensee?	()Yes No
2b) Is the Applicant a "controlling interest holder" or "affiliate" of the current Licensee?	()Yes No
For purposes of determining whether the Licensee has retained the requisite degree of ownership and control over the leased spectrum in order to remain eligible for the license or for bidding credits, the <i>de jure</i> control standard in 47 CFR § 1.2110 and the <i>de facto</i> control standard in 47 CFR § 1.9010 will be applied (pursuant to the conditions set forth in 47 CFR § 1.9020).	
2c) Does the Applicant share office space, equipment, or other facilities with any party controlling the entity from which spectrum is being leased/subleased?	()Yes No
2d) Is the Applicant a disclosable interest holder that holds a ten percent or greater interest of any kind in the Licensee and is the Lease/Sublease for more than 25% of the spectrum capacity of the subject license(s)?	() Yes No
2e) Does the Licensee certify that the Lease/Sublease does not affect its continuing eligibility to retain bidding credit(s)?	() Yes No
Bidding Credits – (Long-Term <i>De Facto</i> Transfer Leases Only) Eligibility	
3a) With respect to each of the subject licenses, the Applicant:	
() qualifies for the same designated entity benefit as the current Licensee	
() qualifies for a different designated entity benefit than the current Licensee	
() does not qualify for any designated entity status	
3b) If the Applicant states in Item 3a that it qualifies for the same designated entity benefit as the current Licensee or designated entity status than the current Licensee, the Applicant qualifies for a (select one):	qualifies for a different
() small business bidding credit (%)	
() rural service provider bidding credit	
3c) Is the Applicant a disclosable interest holder that holds a ten percent or greater interest of any kind in the Licensee and is the Lease/Sublease for more than 25% of the spectrum capacity of the subject license(s)?	() Yes No

Closed Bidding Licenses	
Have construction notifications been submitted as required by the Commission's Rules for each of the subject licenses?	() Yes No
If the response to Item 4 is 'Y', Items 5 and 6 are not required to be completed.	
Closed Bidding Licenses – (Spectrum Manager Leases Only)	
5a) Does the Applicant have a general partnership interest or have a direct or indirect ownership interest of ten percent or greater in the Licensee?	() Yes No
5b) Is the Applicant a "controlling interest holder" or "affiliate" of the current Licensee?	() Y es N o
5c) Does the Applicant share office space, equipment or other facilities with any party controlling the entity from which spectrum is being leased?	() Yes N o
5d) Does the Licensee certify that the Lease/Sublease does not affect its continuing eligibility to retain closed bidding licenses?	() Yes N o
Closed Bidding Licenses – (Long-Term <i>De Facto</i> Transfer Leases Only) Eligibility	
6) With respect to each of the subject licenses, the Applicant:	4
() a) qualifies for closed bidding	
() b) does not qualify for closed bidding	

Purpose (Check Modify if filing an Amen provided on the original filing)	ndment application and changing the Revenue and Asset Inform	ation from what was
☐ Modify		
Gross Revenue Disclosure Most Re	ecent Reportable Year	
8a) Were the Applicant and any predecessors If 'N', explain why in an attachment.	s-in-interest in existence for a full year of the relevant period?	() <u>Y</u> es <u>N</u> o
If 'Y', provide the following information.		
8b) Gross Revenues	\$(Format: 99,999.99)	
8c) Year-end Date:	(Date Format: MM/DD/YYYY)	
One Year Prior to Most Recent Reporta	able Year	
9a) Were the Applicant and any predecessors If 'N', explain why in an attachment.	s-in-interest in existence for a full year of the relevant period?	() <u>Y</u> es <u>N</u> o
If 'Y', provide the following information.		
9b) Gross Revenues	\$(Format: 99,999.99)	
9c) Year-end Date:	(Date Format: MM/DD/YYYY)	
Two Years Prior to Most Recent Repor	table Year	
10a) Were the Applicant and any predecessor If 'N', explain why in an attachment.	ors-in-interest in existence for a full year of the relevant period?	() <u>Y</u> es <u>N</u> o
If 'Y', provide the following information.		
10b) Gross Revenues	\$(Format: 99,999.99)	
10c) Year-end Date:	(Date Format: MM/DD/YYYY)	
Three Years Prior to Most Recent Repo	ortable Year	
	rs-in-interest in existence for a full year of the relevant period? If	() <u>Y</u> es <u>N</u> o
If 'Y', provide the following information.		
11b) Gross Revenues \$	(Format: 99,999.99)	
11c) Year-end Date:	(Date Format: MM/DD/YYYY)	
Four Years Prior to Most Recent Repo	rtable Year	
	rs-in-interest in existence for a full year of the relevant period? If	() <u>Y</u> es <u>N</u> o
If 'Y', provide the following information.		
12b) Gross Revenues \$	(Format: 99,999.99)	
12c) Year-end Date:	(Date Format: MM/DD/YYYY)	

Average Gross Revenue	
13) Average Gross Revenue of Reported Years: \$	(Format: 99,999.99)
Asset Disclosure	
14) Total Assets as of Application Filing Date: \$	
Financial Statements	
15) Audited or Unaudited (Check One)	
The Applicant used audited financial statements.	
The Applicant used unaudited financial statements prepared in accordance wit certified by the Applicant's chief financial officer or the equivalent.	th Generally Accepted Accounting Principles (GAAP) and

Closed Bidding/Designated Entity Eligibility

Total Gross Revenues for M	lost Recent Reportab	le Year
36a) Gross Revenues	\$	(Format: 99,999.99)
36b) Year-end Date:		(Date Format: MM/DD/YYYY)
Total Gross Revenues for O	one Year Prior to Mos	t Recent Reportable Year
37a) Gross Revenues:	\$	(Format: 99,999.99)
37b) Year-end Date:		(Date Format: MM/DD/YYYY)
Total Gross Revenues for T	wo Years Prior to Mo	st Recent Reportable Year
38a) Gross Revenues:	\$	(Format: 99,999.99)
38b) Year-end Date:		(Date Format: MM/DD/YYYY)
Total Gross Revenues fo	or Three Years Prio	r to the Most Recent Reportable Year
39a) Gross Revenues:	\$	(Format:
39b) Year-end Date:		(Date Format:
otal Gross Revenues for F	Four Years Prior to t	the Most Recent Reportable Year
40a) Gross Revenues:	\$	(Format: 99,999.99)
40b) Year-end Date:		(Date Format: MM/DD/YYYY)
Total Aggregate Average Gr Revenue Data)	ross Revenues for De	esignated Entity (License(s) Requiring Disclosure of Three Years of Gross
41) Aggregate Average Gross R	tevenue: \$	(Format: 99,999.99)
Total Aggregate Average Gr Revenue Data)	ross Revenues for De	signated Entity (License(s) Requiring Disclosure of Five Years of Gross
41) Aggregate Average Gross F	Revenue: \$	(Format: 99,999.99)
Total Aggregate Average Gr	ross Revenues for Ck	osed Bidding
42) Aggregate Average Gross R	tevenue: \$	(Format: 99, 999.99)
Total Assets Disclosure for	Closed Bidding	
43) Total Assets:		_(Format: 99,999.99)

36) Is the Applicant seeking a Rural Service Provider (RSP) bidding credit?	(N)Yes No
If the Applicant (the Lessee/Sublessee/Transferee) is seeking a rural service provider (RSP) bidding credit, provider equested in a-e.	de in an exhibit the following information
a) for the Applicant, submit the combined number of commercial communications service subscribers to wireless, that the Applicant serves and provide a list of the name(s) and the Federal Information Processing Standard (FIPst the Applicant has at least one commercial wireless, wireline, broadband, or cable subscriber; b) for each of the Applicant's Affiliates, Controlling Interests, and the Affiliates of its Controlling Interests, submit the Registration Number (FRN), its relationship to the Applicant, and its combined number of commercial communical wireline, broadband, and cable services. For each of the Applicant's Affiliates, Controlling Interests, and the Affiliate provide a list of the name(s) and the FIPS number(s) for each county in which it has at least one commercial wire subscriber; c) if neither the Applicant, nor any of its Affiliates, its Controlling Interests, or the Affiliates of its Controlling Interests broadband, or cable subscriber in a market for which the Applicant is applying for a license, list the market(s) in we Controlling Interests, and the Affiliates of its Controlling Interests have no such subscribers; d) a detailed explanation demonstrating that: (i) the Applicant is in the business of providing commercial communicatives predominantly rural areas; and (iii) the primary focus of the Applicant's business activity is the provision of counties with a population density of 100 or fewer persons per square mile); and e) If the Applicant is an existing rural partnership that was providing service as of July 16, 2015, provide a detailed member of the partnership is independently eligible for the RSP bidding credit by providing, with respect to each rinformation as is required in a-d above.	S) number(s) for each county in which the individual or entity's name, its FCC attions service subscribers to wireless, attes of its Controlling Interests, also alless, wireline, broadband, or cable atts have at least one wireless, wireline, which the Applicant, its Affiliates, its incations services; (ii) the Applicant services to rural areas (defined as a dexplanation demonstrating that each

FCC 608 Schedule B

Federal Communications Commission

Approved by OMB 3060 - 1058 See 608 Main Form Instructions for public burden estimate

Schedule for New Lease or New Sublease

Term of Lease [For New Leases Only]	
1) Indicate whether the Lease is:	
(x) Long-Term or () Short-Term*	
* The cumulative lease period for a Short-Term Lease cannot exceed 365 days from the original commencement da	ite.
2) If this filing is for a Long-Term <i>De Facto</i> Transfer Lease, have the Licensee and Lessee entered into any Short-Term <i>De Facto</i> Transfer Lease(s) with regard to any spectrum covered by the license(s) that are part of this filing or within the same geographic area(s) of the license(s) that are part of this filing?	() <u>Y</u> es <u>N</u> o
Leased Spectrum (For Geographically-Licensed Services) [For New Leases Only]	
3a) Does this filing involve geographic-area licenses where only a portion of the licensed spectrum and/or the licensed geographic area will be leased?	(N) Yes No
3b) If the answer to 3a is 'Yes', does this filing involve one or more individual point-to-point microwave links that will be leased?	() <u>Y</u> es <u>N</u> o
If the response to 3b is 'Yes', complete Schedule H. If the response to 3b is 'No', complete Schedule F and, if applicable, Schedule G.	
Leased Spectrum (For Site-Based Services) [For New Leases Only]	
3c) Does this filing involve site-based licenses where only a portion of the licensed locations, paths and/or frequencies will be leased?	(N) <u>Y</u> es <u>N</u> o
If the response to 3c is 'No', complete Items 184 (Call Sign) and 185 (Radio Service Code) on the Main Form. If the response to 3c is 'Yes', in addition to Items 184 (Call Sign) and 185 (Radio Service Code), complete Items 186-190 (Location Number, Path Number, Frequency Number, Lower Frequency and Upper Frequency), as appropriate, on the Main Form.	
Type and Term of Sublease [For New Subleases Only]	
4a) If the existing Lease is a Long-Term <i>De Facto</i> Transfer Lease, are the Lessee and Sublessee entering into a Spectru or a Long-Term <i>De Facto</i> Transfer Sublease?	ım Manager Sublease
() Spectrum Manager Sublease or () Long-Term <i>De Facto</i> Transfer Sublease	
4b) If the answer to 4a is 'Spectrum Manager Sublease', indicate whether the Sublease is:	
() Long-Term or () Short-Term	
5) If the existing Lease is a Long-Term Spectrum Manager Lease, indicate whether the Spectrum Manager Sublease is:	
() Long-Term or () Short-Term	

FCC 608 Schedule E

Federal Communications Commission

Approved by OMB 3060 - 1058 See 608 Main Form Instructions for public burden estimate

Schedule for Supplemental Information Pertaining to a New Lease, New Sublease, Revision to Extend the Term of an Existing Lease or Sublease, or Revision to Cancel an Existing Lease or Sublease

License Authorizations/Lease Identifiers/Sublease Identifiers (Complete as many Schedule E's as necessary)

1)	2)	3)	4)	5)	6)
Call Sign(s) or Lease/Sublease Identifier(s)	Radio Service Code	Commencement Date (MM/DD/YYYY) OR Check box for FCC	Expiration Date (MM/DD/YYYY)	Revised Expiration Date (MM/DD/YYYY)	Cancellation Date (MM/DD/YYYY) OR Check box if Lease/Sublease
14111105	0144	Grant Date	00/04/0005		Never Commenced
KNLH495	CW	04/01/2024	03/31/2025		
KNLH605	CW	03/20/2024	03/19/2025		
WPTB358	CW	04/01/2024	03/31/2025		

Attachment(s):

Туре	Description	Date Entered
0	Exhibit 1Public Interest Statement	02/21/2024

REFERENCE COPY

This is not an official FCC license. It is a record of public information contained in the FCC's licensing database on the date that this reference copy was generated. In cases where FCC rules require the presentation, posting, or display of an FCC license, this document may not be used in place of an official FCC license.



Federal Communications Commission Wireless Telecommunications Bureau

RADIO STATION AUTHORIZATION

LICENSEE: NEW CINGULAR WIRELESS PCS, LLC

ATTN: NATIONAL REGULATORY COMPLIANCE NEW CINGULAR WIRELESS PCS, LLC 208 S AKARD ST, 20F DALLAS, TX 75202

Call Sigu WQGD472	File Number
	Service 10-1755 MHz and
	55 MHz)

FCC Registration Number (FRN): 0003291192

Graut Date	Effective Date	Expiration Date				
12-21-2021	01-23-2024	12-18-2036				
Market Number		el Block	Sub-Market Designator			
CMA443		A	0			
	Market Kentucky					
st Build-out Date	2nd Build-out Date	3rd Build-out Date	4th Build-out Date			

Waivers/Conditions:

This authorization is conditioned upon the licensee, prior to initiating operations from any base or fixed station, making reasonable efforts to coordinate frequency usage with known co-channel and adjacent channel incumbent federal users operating in the 1710-1755 MHz band whose facilities could be affected by the proposed operations. See, e.g., FCC and NTIA Coordination Procedures in the 1710-1755 MHz Band, Public Notice, FCC 06-50, WTB Docket No. 02-353, rel. April 20, 2006.

Grant of the request to update licensee name is conditioned on it not reflecting an assignment or transfer of control (see Rule 1.948); if an assignment or transfer occurred without proper notification or FCC approval, the grant is void and the station islicensed under the prior name.

Conditions:

Pursuant to §309(h) of the Communications Act of 1934, as amended, 47 U.S.C. §309(h), this license is subject to the following conditions: This license shall not vest in the licensee any right to operate the station nor any right in the use of the frequencies designated in the license beyond the term thereof nor in any other manner than authorized herein. Neither the license nor the right granted thereunder shall be assigned or otherwise transferred in violation of the Communications Act of 1934, as amended. See 47 U.S.C. § 310(d). This license is subject in terms to the right of use or control conferred by §706 of the Communications Act of 1934, as amended. See 47 U.S.C. §606.

This license may not authorize operation throughout the entire geographic area or spectrum identified on the hardcopy version. To view the specific geographic area and spectrum authorized by this license, refer to the Spectrum and Market Area information under the Market Tab of the license record in the Universal Licensing System (ULS). To view the license record, go to the ULS homepage at http://wireless.fcc.gov/uls/index.htm?job=home and select "License Search". Follow the instructions on how to search for license information.

Licensee Name: NEW CINGULAR WIRELESS PCS, LLC

Call Sign: WQGD472 File Number: Print Date:

700 MHz Relicensed Area Information:

Market Name Buildout Deadline Buildout Notification Status

Reference Copy Only. Do Not Mail to the FCC as an Application.

Submitted: 01/13/2023 at 18:08:22

File Number: 0010368546

FCC 601 Main Form

FCC Application for Radio Service Authorization: Wireless Telecommunications Bureau Public Safety and Homeland Security Bureau

Approved by OMB

3060 - 0798

See instructions for public burden estimate

1)	Radio Service Code:	1a) Existing Radio Service Code:		
	AW			
	eral Information			
2)		AU - Administrative Update ation WD - Withdrawal of Application cense RL - Registered Location/Link	NT - Required Notific EX - Requests for Ex	
3a)	f this application is for a Demonstration License o atlach the required exhibit as described in the ins			(N) <u>MSN/A</u>
3b)	If this application is for Special Temporary Autho Refer to Rule 1.915 for an explanation of situation		otherwise enter 'N'.	(<u>)Y</u> es <u>N</u> o
4)	If this application is for an Amendment or Withdracurrently on file with the FCC.	awal, enter the file number of the pending ap	plication	File Number
5)	If this application is for a Modification, Renewal C or Administrative Update, enter the call sign of th If this is a request for Registered Location/Link, a	he existing FCC license.		Call Sign WQGD472
6a)	If this application is for a New, Amendment, Renauthorization expiration date (this item is optional		e requested	MM DD
6b)	If this application is for a Renewal Only or Renew is the license used to provide service to custome purposes or to meet the licensee's public interes	ers (C), or is the license used for private busing	hic area license, ness (internal)	() <u>C</u> P
7) Is	this application "major" as defined in § 1.929 of the radio service rules found in Parts 22 and 90 of certain site-specific applications. See the instruct	f the Commission's Rules? (NOTE: This que		(<u>)Y</u> es <u>N</u> o
8)	Are attachments (other than associated schedules	s) being filed with this application?		(<u>)Y</u> es <u>N</u> o
Fees	, Waivers, and Exemptions			
9)	s the Applicant exempt from FCC application fees	s?		(N) <u>Y</u> es <u>N</u> o
10)	Is the Applicant exempt from FCC regulatory fees	s?		(N) <u>Y</u> es <u>N</u> o
11)	Does this application include a request for a Wain Rule(s)? If 'Yes', attach an exhibit providing rule circumstances.			(N) <u>Y</u> es <u>N</u> o
12)	Are the frequencies or parameters requested in the previously approved by waiver, or functionally in		,	(<u>)Y</u> es <u>N</u> o

Applicant Information										
13) FCC Registration Number (FRN): 0003291192										
14) Applicant/Licensee Legal Entity Type: (Select One	.)									
()Individual ()Unincorporated Association		st ()Gove	emment Entit	y ()Corporation	(X)Limited	Liability	Company		
()General Partnership ()Limited Partnersh	nip ()L	imited l	Liability	Partnership	()Consortium					
() Other:										
15) If the Licensee name is being updated, is the updated and for which proper Commission approve	ate a resu al has no	ılt from t been	the sal	e (or transfei ed or propei	r of control) of the licer r notification not prov	nse(s) to ided?	(<u>)Y</u> es <u>N</u> o		
16) First Name (if individual):) First Name (if individual): MI: Last Name:							Suffix:		
17) Legal Entity Name (if other than individual):										
NEW CINGULAR WIRELESS PCS, LLC										
18) Attention To:										
FCC Group	T	lan (
19) P.O. Box:	And/Or	1 1		ddress:						
04\ Cik.:			208 5.	Akard St.		1 22) Zin Cov	do:			
21) City: Dallas					22) State:	23) Zip Coo 75202	.			
(4) Telephone Number:				25) Fax:	тх	13202				
				20)1 00.						
(855)699-7073 (6) E-Mail Address:										
FCCMW@att.com										
27) Demographics (Optional)										
Race: ()American Indian or Alaska Native	Ethni	city:)Hisp a n	nic or La	atino	Ge (nder:)Male				
)Asian						panic or Latino ()Female				
)Black or African-American										
)Native Hawaiian or Other Pacific Islander										
)White										
eal Party in Interest										
28) Name of Real Party in Interest of Applicant (If diffe Applicant):	erent from			29) FCC Re	gistration Number (FR	N) of Real Pa	rty in Inte	erest:		
ontact Information (If different from the Applicant)										
) Check here if same as Applicant.		L nati	11-	-4 N				Coffice		
30) First Name: Cecil		MI: J		st Name: l athew				Suffix:		
31) Company Name: AT&T Services, Inc.										
32) Attention To:										
33) P.O. Box:	And			ddress:						
	/Or	2	08 S . /	Akard St. 2						
35) City: Dallas				36) State	36) State: 37) Zip Code: 75202					
38) Telephone Number: (855)699-7073			П	39) Fax:						
40) E-Mail Address: FCCMW@att.com										

Re	gulatory Stat	นร													
4	1) This filing is	s for autho	orizat	ion to provide o	or use the f	ollowi	ng type(s) of	f radio servio	e offering (e	enter all	that apply)				
(<u>)C</u> ommon	Carrier	() <u>N</u> on-Commo	on Carrier	() <u>P</u> rivate, ir	nternal comi	nunications	() <u>B</u> roadcas	t Services	() <u>B</u> and <u>I</u>	<u>/</u> anager
Туј	pe of Radio S	Service													
42	2) This filing is	s for autho	orizat	ion to provide t	he followin	g type	e(s) of radio s	service (cho	ose all that a	apply):					
() <u>F</u> ixed		(<u>)M</u> obile	() <u>R</u> ac	diolocation	() <u>S</u> atellite	(sound)	()Broadca	ast Servi	ces	
43	3) Does the A	pplicant p	ropo	se to provide s	ervice inter	conne	ected to the p	public teleph	one network	(?			() <u>Y</u> es	<u>N</u> o
		•		If any answer or the "Alien C	, .			ent explaini	ng the circu	mstand	ces. In pro	paring the	attachn	nent, re	fer to
44	4) Is the Appli	cant a for	eign	government or	the repres	entati	ve of any for	eign governi	ment?				() <u>Y</u> e:	5 <u>N</u> o
4	5) Is the Appli	cant an al	lien d	r the represent	ative of an	alien'	?						() <u>Y</u> e	s <u>N</u> o
46	6) Is the Appli	cant a coi	рога	tion organized	under the l	aws o	f any foreign	n governmer	it?				{) <u>Y</u> e	s <u>N</u> o
ti		atives, or	•	tion of which m foreign govern							-) a) <u>Y</u> e	s <u>N</u> o

owned	s the Applicant directly or indirectly controlled by any other corporation of which more than one-fourth of the capital stock () Yes No is of record or voted by aliens or their representatives, or by a foreign government or representative thereof, or by any ration organized under the laws of a foreign country?
48b) II	f the answer to 47 or 48a is 'Y' select one of the choices below.
	The Applicant is exempt from the provisions of Section 310(b).
	It is not necessary to file a petition for declaratory ruling if the Applicant includes in the attachment required by Item 47 or Item 48a a showing that the requested license(s) is exempt from the provisions of Section 310(b).
	The Applicant has received a declaratory ruling(s) approving its foreign ownership, and the application involves only the acquisition of additional spectrum for the provision of a wireless service in a geographic coverage area for which the Applicant has been previously authorized.
	If checked, include in the attachment required by Item 47 or Item 48a the citation(s) of the applicable declaratory ruling(s) by DA/FCC number, the FCC Record citation, if available, release date, and a statement that there has been no change in the foreign ownership of the Applicant since the issuance of its ruling.
	The Applicant: (i) has received a declaratory ruling(s) approving its foreign ownership, but is not able to make the certification specified immediately above; or (ii) is an "affiliate" of a Licensee or Lessee/Sublessee that received a declaratory ruling(s) under 47 CFR § 1.5000(a) and is relying on the affiliate's ruling for purposes of filing this application as permitted under the affiliate's ruling and 47 CFR § 1.5004(b)
	If checked, and if the Applicant received its declaratory ruling(s) on or after August 9, 2013, include in the attachment required by Item 47 or Item 48a the citation(s) of the Applicant's declaratory ruling(s) by DA/FCC number, the FCC Record citation, if available, release date, and a statement that the Applicant is in compliance with the terms and conditions of its ruling and with the Commission's Rules.
	If checked, and if the Applicant received its declaratory ruling(s) prior to August 9, 2013, include in the attachment required by Item 48a a copy of a petition for declaratory ruling filed contemporaneously with the Commission to extend the Applicant's existing ruling(s) to cover the same radio service(s) and geographic coverage area(s) involved in the application. Alternatively, the Applicant may request a new declaratory ruling pursuant to Section 1.5000(a) of the Commission's Rules, 47 CFR § 1.5000 (a). Petitions for declaratory ruling may be filed electronically on the Internet through the International Bureau Filing System (IBFS) (with a copy attached hereto).
	If checked, and if the Applicant is relying on an affiliate's ruling for purposes of filing this application, include in the attachment required by Item 47 or Item 48a the citation(s) of the applicable declaratory ruling(s) by DA/FCC number, the FCC Record citation, if available, release date, and a statement that the Applicant is in compliance with the terms and conditions of the named affiliate's ruling and with the Commission's Rules. The Applicant must also include a certification of compliance signed by the named affiliate or other qualified entity as specified in 47 CFR § 1.5004(b). See Main Form Instructions for Items 47 or 48a, as applicable.
	The Applicant has not received a declaratory ruling approving its foreign ownership and is requesting a declaratory ruling under 47 CFR § 1.5004(b) in a petition filed contemporaneously with the Commission.
	If checked, include in the attachment required by Item 47 or 48a a copy of the petition for declaratory ruling filed contemporaneously with the Commission pursuant to 47 CFR § 1.5004(b). Petitions for declaratory ruling may be filed electronically on the Internet through the International Bureau Filing System (IBFS) (with a copy attached hereto).

Basic Qualification Questions				
49) Has the Applicant or any party to this application had any FCC station authorization, license or construction permit revoked or had any application for an initial, modification or renewal of FCC station authorization, license, or construct permit denied by the Commission?	ion (() <u>Y</u> es	<u>N</u> o
50) Has the Applicant or any party to this application, or any party directly or indirectly controlling the Applicant, ever been convicted of a felony by any state or federal court?		(<u>)Y</u> es	<u>N</u> o
51) Has any court finally adjudged the Applicant or any party directly or indirectly controlling the Applicant guilty of unlawfully monopolizing or attempting unlawfully to monopolize radio communication, directly or indirectly, through control of manufacture or sale of radio apparatus, exclusive traffic arrangement, or any other means or unfair methods of competition?		() <u>Y</u> es	<u>N</u> o
Note: If the answer to any of 49-51 is 'Y', attach an exhibit explaining the circumstances.				
Aeronautical Advisory Station (Unicom) Certification 52) () I certify that the station will be located on property of the airport to be served, and, in cases where the airport does not have, RCO, or FAA flight service station, that I have notified the owner of the airport and all aviation service organizations to within ten days prior to application.				:
Broadband Radio Service and Educational Broadband Service Cable Cross-Ownership			12.5	
53a) Will the requested facilities be used to provide multichannel video programming service?		(<u>)Y</u> es	
53b) If the answer to question 53a is 'Y', does the Applicant operate, control or have an attributable interest (as defined in 47 CFR § 27.1202) in a cable television system whose franchise area is located within the geographic service area of the requested facilities?		(<u>)Y</u> es	<u>N</u> o
Note: If the answer to question 53b is 'Y', attach an exhibit explaining how the Applicant complies with 47 CFR § 27.1202 or justifying a waiver of that rule. If a waiver of the Commission Rule(s) is being requested, Item 11a must be answered 'Y'.				
Broadband Radio Service and Educational Broadband Service (Part 27)				
54) (For EBS only) Does the Applicant comply with the programming requirements contained in 47 CFR § 27.1203?	((<u>)Y</u> es	<u>N</u> o
Note: If the answer to item 54 is 'N', attach an exhibit explaining how the Applicant complies with 47 CFR § 27.1203 of the Commission's Rules or justifying a waiver of that rule. If a waiver of the Commission Rule(s) is being requested, Item 11a must answered 'Y'.	t be			
55) (For BRS and EBS) Does the Applicant comply with 47 CFR §§ 27.50, 27.55, and 27.1221?	- (() <u>Y</u> es	<u>N</u> o
Note: If the answer to item 55 is 'N', attach an exhibit justifying a waiver of that rule(s). If a waiver of the Commission Rule(s) is being requested, Item 11a must be answered 'Y'.	S			
For Applicants Who Participated in an Auction				
56) Is the Applicant a qualifying rural wireless partnership or a member of a qualifying rural wireless partnership?		() <u>Y</u> es	<u>N</u> o
Note: If the answer to item 56 is 'Y' , attach an exhibit listing all mombers of the qualifying rural wireless partnership, including FRN numbers.	their			
For Renewal Applicants				
57) Operation/Performance Requirement Certification				
[For a site-based license]: Applicant certifies that it is continuing to operate consistent with its most recently filed construction notification (or most recent authorization, if no construction notification was required).	() <u>Y</u> e	s <u>N</u> o	
[For a geographic license, commercial service - licensee in its initial license term with an interim performance requirement]. Applicant certifies that it has met its interim performance requirement, that over the portion of the license term	() <u>Y</u> e	s <u>N</u> o	
following the interim performance requirement, it continues to use its facilities to provide at least the level of service required by its interim performance requirement, it has met its final performance requirement, and it continues to use its facilities to provide at least the level of service required by its final performance requirement through the end of the license term.				
For a geographic license, commercial service - licensee in its initial license term with no interim performance requirement]: Applicant certifies that it has met its final performance requirement and it continues to use its facilities to provide at least the level of service required by its final performance requirement through the end of the license term. [Note: licensee must provide a showing demonstrating that the final performance requirement has been met, either separately in a timely application for notification of completion of construction, or as part of its renewal application, depending on the radio service.]	() <u>Y</u> e	s <u>N</u> o	
For a geographic license, commercial service - licensee in any subsequent term]: Applicant certifies that it continues to use its facilities to provide at least the level of service required by its final performance requirement through the end of any subsequent license terms.	() <u>Y</u> e	s <u>N</u> o	
[For a geographic license, private systems - licensee in its initial license term with an interim performance requirement]: Applicant certifies that it has met its interim performance requirement, that over the portion of the license term following the interim performance requirement, it continues to use its facilities to further its private business or public interest/public safety communications needs at or above the level required to meet its interim performance requirement, it has met its final performance requirement, and it continues to use its facilities to provide at least the level of operation required by its final performance requirement through the end of the license term.	() <u>Y</u> e	s <u>N</u> o	
For a geographic license, private systems - licensee in its initial license term with no interim performance requirement]: Applicant certifies that it has met its final performance requirement, it continues to use its facilities to further its private business or public interest/public safefy communications needs, and it continues to use its facilities to provide at least the level of operation required by its final performance requirement through the end of the license term. [Note: licensee must provide a showing demonstrating that the final performance requirement has been met, either separately in a timely application for notification of completion of construction, or as part of its renewal application, depending on the radio service.]	() <u>Y</u> e	s <u>N</u> o	

For a geographic license, private systems - licensee in any subsequent term]: Applicant certifies that it continues to use s facilities to further its private business or public interest/public safety communications needs at or above the level required to neet its final performance requirement through the end of any subsequent license terms.	() <u>Y</u> es <u>N</u> o
For a partitioned or disaggregated license without a performance requirement, for the first renewal application filed fter effective date of the rules]: Applicant certifies that the partitioned and/or disaggregated license that is the subject of this enewal application has no separate performance requirement and that this is the first renewal of this license filed subsequent to be effective date of the rules.	() <u>Y</u> es <u>N</u> o
For a partitioned or disaggregated license without a performance requirement, for any subsequent renewal filings]: pplicant certifies that it continues to use its facilities to provide service or to further the applicant's private business or public nterest/public safety needs.	() <u>Y</u> es <u>N</u> o
discontinuance of Service Certification	
58) Applicant certifies that no permanent discontinuance of service or operation, as applicable, occurred during its current license term.	() <u>Y</u> es <u>N</u> o
Note: If the response to either item 57 or item 58 is 'N', attach an exhibit that demonstrates that over the course of the license term, the Applicant provided and continues to provide service to the public, or operated and continues to operate the license to meet the Applicant's private business or public interest/public safety communications needs. This exhibit must include a detailed description of the Applicant's provision of service or, when allowed under the relevant service rules or pursuant to waiver, use of the spectrum for private business or public interest/public safety communications needs, during the entire license period and address, as applicable: 1) the level and quality of service provided by the applicant (e.g., the population served, the area served, the number of subscribers, the services offered); (2) the date service commenced, whether service was ever interrupted, and the duration of any interruption or outage; (3) the extent to which service is provided to rural areas; (4) the extent to which service is provided to qualifying tribal land as defined in 47 CFR § 1.2110(e)(3)(i); and (5) any other factors associated with the level of service to the public. The licensee may note in its exhibit: 1) any grant(s) of waiver or extension of a performance deadline or license renewal subject to meeting a performance requirement; or 2) if the final performance deadline and/or expiration date for the license accelerated because the licensee did not meet an interim performance requirement.	
egulatory Compliance Certification [same for all]	() <u>Y</u> es <u>N</u> o
tegulatory Compliance Certification [same for all] 59) Applicant certifies that it has substantially complied with all applicable FCC rules, policies, and the Communications Act of 1934, as amended.	

General Certification Statements

- 1) The Applicant waives any claim to the use of any particular frequency or of the electromagnetic spectrum as against the regulatory power of the United States because of the previous use of the same, whether by license or otherwise, and requests an authorization in accordance with this application.
- 2) The Applicant certifies that grant of this application would not cause the Applicant to be in violation of any pertinent cross-ownership or attribution rules.*

 *If the Applicant has sought a waiver of any such rule in connection with this application, it may make this certification subject to the outcome of the waiver request.
- 3) The Applicant certifies that all statements made in this application and in the exhibits, attachments, or documents incorporated by reference are material, are part of this application, and are true, complete, correct, and made in good faith.
- 4) The Applicant certifies that neither the Applicant nor any other party to the application is subject to a denial of Federal benefits pursuant to § 5301 of the Anti-Drug Abuse Act of 1988, 21 U.S.C. § 862, because of a conviction for possession or distribution of a controlled substance. This certification does not apply to applications filed in services exempted under § 1.2002(c) of the rules, 47 CFR § 1.2002(c). See 47 CFR § 1.2002(b) for the definition of "party to the application" as used in this certification.
- 5) The Applicant certifies that it either (1) has current required ownership data on file with the Commission, (2) is filing updated ownership data simultaneously with this application, or (3) is not required to file ownership data under the Commission's Rules.
- 6) The Applicant certifies that the facilities, operations, and transmitters for which this authorization is hereby requested are either: (1) categorically excluded from routine environmental evaluation for RF exposure as set forth in 47 CFR § 1.1307(b); or, (2) have been found not to cause human exposure to levels of radiofrequency radiation in excess of the limits specified in 47 CFR §§ 1.1310 and 2.1093; or, (3) are the subject of one or more Environmental Assessments filed with the Commission.
- 7) The Applicant certifies that it has reviewed the appropriate Commission Rules defining eligibility to hold the requested license(s) and is eligible to hold the requested license(s).
- 8) The Applicant certifies that it is not in default on any payment for Commission licenses and that it is not delinquent on any non-tax debt owed to any federal agency.
- The Applicant certifies that the Applicant and all of the related individuals and entities required to be disclosed on this application and FCC Form 602 (FCC Ownership Disclosure Information for the Wireless Telecommunications Services) are not person(s) who have been, for reasons of national security, barred by any agency of the Federal Government from bidding on a contract, participating in an auction, or receiving a grant. This certification applies only to applications for licenses for spectrum that is required by Sections 6103, 6401-6403 of the Middle Class Tax Relief and Job Creation Act of 2012, codified at 47 U.S.C. §§ 309, 1413, 1451-1452, to be assigned by a system of competitive bidding under 47 U.S.C. § 309(j).

Signature

60)Typed or Printed Name of Party Authorized to Sign First Name: MI: Last Name: Suffix: Cecil Mathew 61) Title: **Assistant Secretary - Compliance** Signature: 62) Date: Cecil 01/13/2023 Mathew FAILURE TO SIGN THIS APPLICATION MAY RESULT IN DISMISSAL OF THE APPLICATION AND FORFEITURE OF ANY FEES PAID. Upon grant of this license application, the Licensee may be subject to certain construction or coverage requirements. Failure to meet the construction or coverage requirements will result in termination of the license. Consult appropriate FCC regulations to determine the construction or coverage requirements that apply to the type of license requested in this application.

WILLFUL FALSE STATEMENTS MADE ON THIS FORM OR ANY ATTACHMENTS ARE PUNISHABLE BY FINE AND/OR IMPRISONMENT (U.S. Code, Title 18, § 1001) AND/OR REVOCATION OF ANY STATION LICENSE OR CONSTRUCTION PERMIT (U.S. Code, Title 47, § 312(a)(1)), AND/OR FORFEITURE (U.S. Code, Title 47, § 503).

Reference Copy Only. Do Not Mail to the FCC as an Application.

Submitted: 01/22/2024 at 14:24:20

File Number: 0010867648

FCC 601

Main Form

FCC Application for Radio Service Authorization: Wireless Telecommunications Bureau Public Safety and Homeland Security Bureau

Approved by OMB

3060 - 0798

See instructions for public burden estimate

1)	Radio Service Code:	1a) I	Existing Radio Service Co	ode:		'	
	AW						
Gen	eral Information						
2)	MD - Modification RM - F	Renewal Only Renewal/Modification Cancellation of License	AU - Administrative Up WD - Withdrawal of Ap RL - Registered Locati	plication EX	- Required Notifi (- Requests for E		Time
3a)	If this application is for a Demons attach the required exhibit as do				he code and	(N)	M S N/A
3b)	If this application is for Special Refer to Rule 1.915 for an expla				wise enter 'N'.	(<u>)Y</u> es <u>N</u> o
4)	If this application is for an Amer currently on file with the FCC.	ndment or Withdrawal, o	enter the file number of t	he pending applicati	on	File	Number
5)	If this application is for a Modific or Administrative Update, enter If this is a request for Registere	the call sign of the exis	sting FCC license.				all Sign GD472
6a)	If this application is for a New, A authorization expiration date (the		Only, or Renewal/Modific	ation, enter the requ	ested	ММ	DD t
6b)	If this application is for a Renew is the license used to provide so purposes or to meet the license	ervice to customers (C)	, or is the license used for	or private business (i		()	<u>C P</u>
7) Is	this application "major" as define radio service rules found in Pa certain site-specific applications	rts 22 and 90 of the C	ommission's Rules? (No	OTE: This question	the applicable only applies to	(<u>)Y</u> es <u>N</u> o
8)	Are attachments (other than asso	ociated schedules) bein	g filed with this applicati	on?		(<u>)Y</u> es <u>N</u> o
Fees	, Waivers, and Exemptions						
	s the Applicant exempt from FC0	application fees?				(N) <u>Y</u> es <u>N</u> o
10)	Is the Applicant exempt from FO	C regulatory fees?				(N	<u>)Y</u> es <u>N</u> o
11)	Does this application include a r Rule(s)? If 'Yes', attach an exh circumstances.					(N	<u>)Y</u> es <u>N</u> o
12)	Are the frequencies or parameter previously approved by waiver.	ers requested in this filir or functionally integrat	ng covered by grandfathe ed with an existing statio	ered privileges, on?		(<u>)Y</u> es <u>N</u> o

Applicant Information										
13) FCC Registration Number (FRN):										
0003291192										
14) Applicant/Licensee Legal Entity Type: (Select Or ()Individual ()Unincorporated Association		ıst ()Gov	emi	nent Entity	()Corpora	tion	(X)Limited	Liability	Company
()General Partnership ()Limited Partner	ship ()L	_imited	Liabilit	у Ра	ırtnership	()Consorti	um			
	. , ,			•		, ,				
() Other:									1 /	W N-
 If the Licensee name is being updated, is the up party and for which proper Commission appro 	val has no	ult from of been	the sa	ile (d ved	or transfer or proper	of control) of the notification not	provid	se(s) to ded?	() <u>Y</u> es <u>N</u> o
16) First Name (if individual):		MI:	Last N	lam	e:				Suffix	
17) Legal Entity Name (if other than individual):										
New Cingular Wireless PCS, LLC										
18) Attention To:										
National Regulatory Compliance										
19) P.O. Box:	And/Or	20)	Street	Add	ress:					
			208 S	Ak	ard St, 2	0 F				
21) City:						22) State:		23) Zip Coo	de:	
Dallas						тх		75202		
24) Telephone Number:				25	5) Fax:	l		l		
(855)699-7073										
(26) E-Mail Address:										
FCCMW@att.com										
27) Demographics (Optional)										
Race: ()American Indian or Alaska Native	Ethni		nie or I	otin	^		Gen	der:)Male		
()American indian of Alaska Native	- '	упіsраі	nic or L	.aum	U		١,	jiviale		
()Asian	()Not Hi	ispanic	OF L	_atino		()Female		
)Black or African-American										
()Native Hawaiian or Other Pacific Islander										
()White										
eal Party in Interest										
28) Name of Real Party in Interest of Applicant (If dif Applicant):	ferent from			29) FCC Re	gistration Numbe	er (FRN	l) of Real Par	rty in Int	erest:
ontact Information (If different from the Applicant)) Check here if same as Applicant.										
30) First Name:		MI:			lame:					Suffix:
Jessica		J	-)un	k					
31) Company Name: AT&T Services, Inc.										
32) Attention To: NRC										
33) P.O. Box:	And	34) 5	Street A	\ddr	ess:					
	/Or	2	208 S /	Aka	rd S t, 20	F				
35) City: Dallas	-				36) State	:			p Code: 202	
38) Telephone Number: (855)699-7073				39)	Fax:					
40) E-Mail Address:										
FCCMW@att.com										

Re	gulatory Status	3												
4	1) This filing is fo	or authoriz	ation to provide	or use the f	ollowii	ng type(s) of	radio servic	e offering (e	nter all th	nat apply):				
(<u>)C</u> ommon Ca	arrier () <u>N</u> on-Comm	on Carrier	() <u>P</u> rivate, in	iternal comm	nunications	()	<u>Broadcast</u>	Services	() <u>B</u> and <u>N</u>	anager
Туј	pe of Radio Sei	rvice												
42	2) This filing is fo	or authoriz	ation to provide	the following	g type	(s) of radio s	ervice (choo	se all that a	pply):					
(<u>)F</u> ixed	(<u>)M</u> obile	(<u>)R</u> ad	liolocation	() <u>S</u> atellite (sound)	() <u>B</u> roadca	st Servi	ces	
43	3) Does the App	olicant prop	ose to provide s	ervice inter	conne	cted to the p	ublic telepho	ne network	?			{) <u>Y</u> es	<u>N</u> o
	Alien Ownership Questions (If any answer is 'Y", provide an attachment explaining the circumstances. In preparing the attachment, refer to the Main Form Instructions for the "Alien Ownership Questions".)								er to					
44	4) Is the Applica	int a foreig	n government or	the represe	entativ	e of any fore	eign governn	nent?				() <u>Y</u> es	<u>N</u> o
43	5) Is the Applica	int an alier	or the represen	tative of an	alien?	,						() <u>Y</u> es	<u>N</u> o
46	6) Is the Applica	int a corpo	ration organized	under the l	aws o	f any foreign	government	?				{) <u>Y</u> es	<u>N</u> o
th			ration of which n a foreign govern							-		() <u>Y</u> e:	<u> М</u> о

wned	s the Applicant directly or indirectly controlled by any other corporation of which more than one-fourth of the capital stock () Yes No is of record or voted by aliens or their representatives, or by a foreign government or representative thereof, or by any ration organized under the laws of a foreign country?
48b) I	f the answer to 47 or 48a is 'Y' select one of the choices below.
	The Applicant is exempt from the provisions of Section 310(b).
	It is not necessary to file a petition for declaratory ruling if the Applicant includes in the attachment required by Item 47 or Item 48a a showing that the requested license(s) is exempt from the provisions of Section 310(b).
	The Applicant has received a declaratory ruling(s) approving its foreign ownership, and the application involves only the acquisition of additional spectrum for the provision of a wireless service in a geographic coverage area for which the Applicant has been previously authorized.
	If checked, include in the attachment required by Item 47 or Item 48a the citation(s) of the applicable declaratory ruling(s) by DA/FCC number, the FCC Record citation, if available, release date, and a statement that there has been no change in the foreign ownership of the Applicant since the issuance of its ruling.
	The Applicant: (i) has received a declaratory ruling(s) approving its foreign ownership, but is not able to make the certification specified immediately above; or (ii) is an "affiliate" of a Licensee or Lessee/Sublessee that received a declaratory ruling(s) under 47 CFR § 1.5000(a) and is relying on the affiliate's ruling for purposes of filing this application as permitted under the affiliate's ruling and 47 CFR § 1.5004(b)
	If checked, and if the Applicant received its declaratory ruling(s) on or after August 9, 2013, include in the attachment required by Item 47 or Item 48a the citation(s) of the Applicant's declaratory ruling(s) by DA/FCC number, the FCC Record citation, if available, release date, and a statement that the Applicant is in compliance with the terms and conditions of its ruling and with the Commission's Rules.
	If checked, and if the Applicant received its declaratory ruling(s) prior to August 9, 2013, include in the attachment required by Item 48a a copy of a petition for declaratory ruling filed contemporaneously with the Commission to extend the Applicant's existing ruling(s) to cover the same radio service(s) and geographic coverage area(s) involved in the application. Alternatively, the Applicant may request a new declaratory ruling pursuant to Section 1.5000(a) of the Commission's Rules, 47 CFR § 1.5000 (a). Petitions for declaratory ruling may be filed electronically on the Internet through the International Bureau Filing System (IBFS) (with a copy attached hereto).
	If checked, and if the Applicant is relying on an affiliate's ruling for purposes of filing this application, include in the attachment required by Item 47 or Item 48a the citation(s) of the applicable declaratory ruling(s) by DA/FCC number, the FCC Record citation, if available, release date, and a statement that the Applicant is in compliance with the terms and conditions of the named affiliate's ruling and with the Commission's Rules. The Applicant must also include a certification of compliance signed by the named affiliate or other qualified entity as specified in 47 CFR § 1.5004(b). See Main Form Instructions for Items 47 or 48a, as applicable.
	The Applicant has not received a declaratory ruling approving its foreign ownership and is requesting a declaratory ruling under 47 CFR § 1.5004(b) in a petition filed contemporaneously with the Commission.
	If checked, include in the attachment required by Item 47 or 48a a copy of the petition for declaratory ruling filed contemporaneously with the Commission pursuant to 47 CFR § 1.5004(b). Petitions for declaratory ruling may be filed electronically on the Internet through the International Bureau Filing System (IBFS) (with a copy attached hereto).

Basic Qualification Questions			
49) Has the Applicant or any party to this application had any FCC station authorization, license or construction permit revoked or had any application for an initial, modification or renewal of FCC station authorization, license, or construction permit denied by the Commission?	on () <u>Y</u> es	<u>N</u> o
50) Has the Applicant or any party to this application, or any party directly or indirectly controlling the Applicant, ever been convicted of a felony by any state or federal court?	(<u>)Y</u> es	<u>N</u> o
51) Has any court finally adjudged the Applicant or any party directly or indirectly controlling the Applicant guilty of unlawfully monopolizing or attempting unlawfully to monopolize radio communication, directly or indirectly, through control of manufacture or sale of radio apparatus, exclusive traffic arrangement, or any other means or unfair methods of competition?	() <u>Y</u> es	<u>N</u> o
Note: If the answer to any of 49-51 is 'Y', attach an exhibit explaining the circumstances.			
Aeronautical Advisory Station (Unicom) Certification 52) () I certify that the station will be located on property of the airport to be served, and, in cases where the airport does not be tower, RCO, or FAA flight service station, that I have notified the owner of the airport and all aviation service organizations located within ten days prior to application.			
Broadband Radio Service and Educational Broadband Service Cable Cross-Ownership 53a) Will the requested facilities be used to provide multichannel video programming service?) Y es	No
	(7—	
53b) If the answer to question 53a is "Y", does the Applicant operate, control or have an attributable interest (as defined in 47 CFR § 27.1202) in a cable television system whose franchise area is located within the geographic service area of the requested facilities?	(<u>)Y</u> es	<u>N</u> O
Note: If the answer to question 53b is 'Y', attach an exhibit explaining how the Applicant complies with 47 CFR § 27.1202 or justifying a waiver of that rule. If a waiver of the Commission Rule(s) is being requested, Item 11a must be answered 'Y'.			
Broadband Radio Service and Educational Broadband Service (Part 27)			
54) (For EBS only) Does the Applicant comply with the programming requirements contained in 47 CFR § 27.1203?	() <u>Y</u> es	<u>N</u> o
Note: If the answer to item 54 is 'N', attach an exhibit explaining how the Applicant complies with 47 CFR § 27.1203 of the Commission's Rules or justifying a waiver of that rule. If a waiver of the Commission Rule(s) is being requested, Item 11a must answered 'Y'.	be		
55) (For BRS and EBS) Does the Applicant comply with 47 CFR §§ 27.50, 27.55, and 27.1221?	() <u>Y</u> es	<u>N</u> o
Note: If the answer to item 55 is 'N', attach an exhibit justifying a waiver of that rule(s). If a waiver of the Commission Rule(s) is being requested, Item 11a must be answered 'Y'.	>		
For Applicants Who Participated in an Auction			
56) Is the Applicant a qualifying rural wireless partnership or a member of a qualifying rural wireless partnership?	() <u>Y</u> es	<u>N</u> o
Note: If the answer to item 56 is 'Y', attach an exhibit listing all mombers of the qualifying rural wireless partnership, including the FRN numbers.	:heir		
For Renewal Applicants			
_57) Operation/Performance Requirement Certification			
[For a site-based license]: Applicant certifies that it is continuing to operate consistent with its most recently filed construction notification (or most recent authorization, if no construction notification was required).	()	<u>Y</u> es <u>N</u> o	
[For a geographic license, commercial service - licensee in its initial license term with an interim performance requirement]: Applicant certifies that it has met its interim performance requirement, that over the portion of the license term	()	<u>Y</u> es <u>N</u> o	
following the interim performance requirement, it continues to use its facilities to provide at least the level of service required by its interim performance requirement, it has met its final performance requirement, and it continues to use its facilities to provide at least the level of service required by its final performance requirement through the end of the license term.			
For a geographic license, commercial service - licensee in its initial license term with no interim performance requirement]: Applicant certifies that it has met its final performance requirement and it continues to use its facilities to provide at least the level of service required by its final performance requirement through the end of the license term. [Note: licensee must provide a showing demonstrating that the final performance requirement has been met, either separately in a timely application for notification of completion of construction, or as part of its renewal application, depending on the radio service.]	()	<u>Y</u> es <u>N</u> o	
[For a geographic license, commercial service - licensee in any subsequent term]: Applicant certifies that it continues to use its facilities to provide at least the level of service required by its final performance requirement through the end of any subsequent license terms.	()	Yes No	
[For a geographic license, private systems - licensee in its initial license term with an interim performance requirement]: Applicant certifies that it has met its interim performance requirement, that over the portion of the license term following the interim performance requirement, it continues to use its facilities to further its private business or public interest/public safety communications needs at or above the level required to meet its interim performance requirement, it has met its final performance requirement, and it continues to use its facilities to provide at least the level of operation required by its final performance requirement through the end of the license term.	()	<u>Y</u> es <u>N</u> o	
For a geographic license, private systems - licensee in its initial license term with no interim performance requirement]: Applicant certifies that it has met its final performance requirement, it continues to use its facilities to further its private business or public interest/public safefy communications needs, and it continues to use its facilities to provide at least the level of operation required by its final performance requirement through the end of the license term. [Note: licensee must provide a showing demonstrating that the final performance requirement has been met, either separately in a timely application for notification of completion of construction, or as part of its renewal application, depending on the radio service.]	()	<u>Y</u> es <u>N</u> o	

For a geographic license, private systems - licensee in any subsequent term]: Applicant certifies that it continues to use s facilities to further its private business or public interest/public safety communications needs at or above the level required to neet its final performance requirement through the end of any subsequent license terms.	() <u>Y</u> es <u>N</u> o
For a partitioned or disaggregated license without a performance requirement, for the first renewal application filed fter effective date of the rules]: Applicant certifies that the partitioned and/or disaggregated license that is the subject of this enewal application has no separate performance requirement and that this is the first renewal of this license filed subsequent to be effective date of the rules.	() <u>Y</u> es <u>N</u> o
For a partitioned or disaggregated license without a performance requirement, for any subsequent renewal filings]: pplicant certifies that it continues to use its facilities to provide service or to further the applicant's private business or public nterest/public safety needs.	() <u>Y</u> es <u>N</u> o
discontinuance of Service Certification	
58) Applicant certifies that no permanent discontinuance of service or operation, as applicable, occurred during its current license term.	() <u>Y</u> es <u>N</u> o
Note: If the response to either item 57 or item 58 is 'N', attach an exhibit that demonstrates that over the course of the license term, the Applicant provided and continues to provide service to the public, or operated and continues to operate the license to meet the Applicant's private business or public interest/public safety communications needs. This exhibit must include a detailed description of the Applicant's provision of service or, when allowed under the relevant service rules or pursuant to waiver, use of the spectrum for private business or public interest/public safety communications needs, during the entire license period and address, as applicable: 1) the level and quality of service provided by the applicant (e.g., the population served, the area served, the number of subscribers, the services offered); (2) the date service commenced, whether service was ever interrupted, and the duration of any interruption or outage; (3) the extent to which service is provided to rural areas; (4) the extent to which service is provided to qualifying tribal land as defined in 47 CFR § 1.2110(e)(3)(i); and (5) any other factors associated with the level of service to the public. The licensee may note in its exhibit: 1) any grant(s) of waiver or extension of a performance deadline or license renewal subject to meeting a performance requirement; or 2) if the final performance deadline and/or expiration date for the license accelerated because the licensee did not meet an interim performance requirement.	
egulatory Compliance Certification [same for all]	() <u>Y</u> es <u>N</u> o
tegulatory Compliance Certification [same for all] 59) Applicant certifies that it has substantially complied with all applicable FCC rules, policies, and the Communications Act of 1934, as amended.	

General Certification Statements

- 1) The Applicant waives any claim to the use of any particular frequency or of the electromagnetic spectrum as against the regulatory power of the United States because of the previous use of the same, whether by license or otherwise, and requests an authorization in accordance with this application.
- 2) The Applicant certifies that grant of this application would not cause the Applicant to be in violation of any pertinent cross-ownership or attribution rules.*

 *If the Applicant has sought a waiver of any such rule in connection with this application, it may make this certification subject to the outcome of the waiver request.
- 3) The Applicant certifies that all statements made in this application and in the exhibits, attachments, or documents incorporated by reference are material, are part of this application, and are true, complete, correct, and made in good faith.
- 4) The Applicant certifies that neither the Applicant nor any other party to the application is subject to a denial of Federal benefits pursuant to § 5301 of the Anti-Drug Abuse Act of 1988, 21 U.S.C. § 862, because of a conviction for possession or distribution of a controlled substance. This certification does not apply to applications filed in services exempted under § 1.2002(c) of the rules, 47 CFR § 1.2002(c). See 47 CFR § 1.2002(b) for the definition of "party to the application" as used in this certification.
- 5) The Applicant certifies that it either (1) has current required ownership data on file with the Commission, (2) is filing updated ownership data simultaneously with this application, or (3) is not required to file ownership data under the Commission's Rules.
- 6) The Applicant certifies that the facilities, operations, and transmitters for which this authorization is hereby requested are either: (1) categorically excluded from routine environmental evaluation for RF exposure as set forth in 47 CFR § 1.1307(b); or, (2) have been found not to cause human exposure to levels of radiofrequency radiation in excess of the limits specified in 47 CFR §§ 1.1310 and 2.1093; or, (3) are the subject of one or more Environmental Assessments filed with the Commission.
- 7) The Applicant certifies that it has reviewed the appropriate Commission Rules defining eligibility to hold the requested license(s) and is eligible to hold the requested license(s).
- 8) The Applicant certifies that it is not in default on any payment for Commission licenses and that it is not delinquent on any non-tax debt owed to any federal agency.
- The Applicant certifies that the Applicant and all of the related individuals and entities required to be disclosed on this application and FCC Form 602 (FCC Ownership Disclosure Information for the Wireless Telecommunications Services) are not person(s) who have been, for reasons of national security, barred by any agency of the Federal Government from bidding on a contract, participating in an auction, or receiving a grant. This certification applies only to applications for licenses for spectrum that is required by Sections 6103, 6401-6403 of the Middle Class Tax Relief and Job Creation Act of 2012, codified at 47 U.S.C. §§ 309, 1413, 1451-1452, to be assigned by a system of competitive bidding under 47 U.S.C. § 309(j).

Signature 60) Typed or Printed Name of Party Authorized to Sign

First Name:	MI:	Last Name:		Suffix:
Jessica		Dunk		
61) Title: Assistant Secretary - Compliance				
Signature:			62) Date:	
Jessica Dunk			01/22/20)24

FAILURE TO SIGN THIS APPLICATION MAY RESULT IN DISMISSAL OF THE APPLICATION AND FORFEITURE OF ANY FEES PAID.

Upon grant of this license application, the Licensee may be subject to certain construction or coverage requirements. Failure to meet the construction or coverage requirements will result in termination of the license. Consult appropriate FCC regulations to determine the construction or coverage requirements that apply to the type of license requested in this application.

WILLFUL FALSE STATEMENTS MADE ON THIS FORM OR ANY ATTACHMENTS ARE PUNISHABLE BY FINE AND/OR IMPRISONMENT (U.S. Code, Title 18, § 1001) AND/OR REVOCATION OF ANY STATION LICENSE OR CONSTRUCTION PERMIT (U.S. Code, Title 47, § 312(a)(1)), AND/OR FORFEITURE (U.S. Code, Title 47, § 503).

REFERENCE COPY

This is not an official FCC license. It is a record of public information contained in the FCC's licensing database on the date that this reference copy was generated. In cases where FCC rules require the presentation, posting, or display of an FCC license, this document may not be used in place of an official FCC license.



Federal Communications Commission Wireless Telecommunications Bureau

RADIO STATION AUTHORIZATION

LICENSEE: NEW CINGULAR WIRELESS PCS, LLC

ATTN: NATIONAL REGULATORY COMPLIANCE NEW CINGULAR WIRELESS PCS, LLC 208 S AKARD ST, 20F DALLAS, TX 75202

Call Sigu WQGD759	File Number
	Service 10-1755 MHz and
	55 MHz)

FCC Registration Number (FRN): 0003291192

Graut Date 12-22-2021	Effective Date 01-23-2024	Expiration Date 12-18-2036	Priut Date
Market Number BEA073		nel Block C	Sub-Market Designator
	Mark e Memphis, TN		
st Build-out Date	2nd Build-out Date	3rd Build-out Date	4th Build-out Date

Waivers/Conditions:

This authorization is conditioned upon the licensee, prior to initiating operations from any base or fixed station, making reasonable efforts to coordinate frequency usage with known co-channel and adjacent channel incumbent federal users operating in the 1710-1755 MHz band whose facilities could be affected by the proposed operations. See, e.g., FCC and NTIA Coordination Procedures in the 1710-1755 MHz Band, Public Notice, FCC 06-50, WTB Docket No. 02-353, rel. April 20, 2006.

Grant of the request to update licensee name is conditioned on it not reflecting an assignment or transfer of control (see Rule 1.948); if an assignment or transfer occurred without proper notification or FCC approval, the grant is void and the station islicensed under the prior name.

Conditions:

Pursuant to §309(h) of the Communications Act of 1934, as amended, 47 U.S.C. §309(h), this license is subject to the following conditions: This license shall not vest in the licensee any right to operate the station nor any right in the use of the frequencies designated in the license beyond the term thereof nor in any other manner than authorized herein. Neither the license nor the right granted thereunder shall be assigned or otherwise transferred in violation of the Communications Act of 1934, as amended. See 47 U.S.C. § 310(d). This license is subject in terms to the right of use or control conferred by §706 of the Communications Act of 1934, as amended. See 47 U.S.C. §606.

This license may not authorize operation throughout the entire geographic area or spectrum identified on the hardcopy version. To view the specific geographic area and spectrum authorized by this license, refer to the Spectrum and Market Area information under the Market Tab of the license record in the Universal Licensing System (ULS). To view the license record, go to the ULS homepage at http://wireless.fcc.gov/uls/index.htm?job=home and select "License Search". Follow the instructions on how to search for license information.

Licensee Name: NEW CINGULAR WIRELESS PCS, LLC

Call Sign: WQGD759 File Number: Print Date:

700 MHz Relicensed Area Information:

Market Name Buildout Deadline Buildout Notification Status

Reference Copy Only. Do Not Mail to the FCC as an Application.

FCC Application or Notification for Spectrum Leasing Arrangement/ FCC Form 608 Notification of a Private Commons Arrangement Main Form

Wireless Telecommunications Bureau

3060-1058

Submitted: 01/24/2023 at

10:57:43

File Number: 0010339771 **General Information** Public Safety and Homeland Security Bureau

See 608 Main Form Instructions For public burden estimate

Application/Notification Purpose								
1a) Purpose of Filing (Select only one):								
(X) LN – New	() LM – Modification	()LU	- Administrative Update					
() LT – Transfer of Control	() LE – Extend the Te	erm () LC	C – Cancel					
() LI – Light Touch Leasing Certification	() AM – Amendment	() W	D –Withdraw					
1b) If this filing is for an Amendment (AM) or With Application/Notification currently on file with		mber of the pending	File Number:					
Classification of Filing								
For Leases/Subleases Only		1						
2a) Classification of Filing (Select only one):		2b) Type of Filing						
() ML – Spectrum Manager Lease		(X)L-Lease						
(X) TL – De Facto Transfer Lease		() S – Sublease (Must be filed manually)						
For Private Commons Arrangements Only (Mus	st be filed Manually)	1						
This filing will be a Private Commons Arrange only one):		2d) If a Private Commons Arra Sublease, choose the legal typ	ngement pursuant to a Lease or e (Select only one):					
() N— License		() M -Spectrum Manager						
() L — Lease		() T –De Facto Transfer						
() S — Sublease								
Term of Lease/Sublease								
3) Indicate whether the existing Lease/Sublease	is: (x) Long-Term or	() Short-Term					
Other Wireless Licenses								
Is this filing part of a series of filings involvious affiliates of the Licensee (e.g., parents, subare not included on this filing and for which Company are not included on this filing and for which Company in the company is the company of the company in the company in the company is the company in the company in the company in the company in the company is the company in	sidiaries, or commonly-controll	ed entities), or third parties that	(N) <u>Y</u> es <u>N</u> o					
4b) If the answer to 4a is 'Y', is this filing the lead	Application/Notification?		() <u>Y</u> es <u>N</u> o					
4c) If the answer to 4a is "Y" and the answer to 4 Application/Notification	File Number:							

Attachments	
5) Are attachments (other than associated schedules) being filed with this Application/Notification?	(_Y) <u>Y</u> es <u>N</u> o
Fees and Waivers	
Exemption from Application Fees	
6) Is the Applicant exempt from FCC application fees?	(N) Yes No
If the answer to 6 is 'Y', attach an exhibit demonstrating how the applicant is exempt from FCC application fees.	
Waiver/Deferral of Fees	
7) Is a waiver/deferral of the FCC application fees being requested?	(N) <u>Y</u> es <u>N</u> o
If the answer to 7 is 'Y', attach a date-stamped copy of the request for waiver/deferral of the FCC application fees.	
Waiver of Commission Rules	
8) Does this filing include a request for waiver of the Commission's Rules (other than a request for application fee waivers)?	(N) <u>Y</u> es <u>N</u> o
If the answer to 8 is 'Y', attach an exhibit specifying the rule section(s) for which a waiver is being	
requested and including a justification for the waiver request.	
Regulatory Status and Offerings	
Radio Service Offerings	
9) The Applicant will provide the following type(s) of radio service offerings (select all that apply):	
() Common Carrier () Non-common Carrier () Private, internal communication	ns () Broadcast Service:
All entities that are planning to use the leased spectrum for telecommunications services should select common of telecommunications services means the offering of telecommunications (i.e., the transmission, between or among information of the user's choosing, without change in the form or content of the information as sent and received) classes of users as to be effectively available directly to the public, regardless of the facilities used. Non-common indiscriminately for hire as carriers of communications provided by the customer. A person engaged in radio broad person is so engaged, be deemed a common carrier. Thus, those entities meeting this definition would select no internal users are those entities that utilize telecommunications services purely for internal business purposes or a for-hire or for-profit basis. Such entities should select 'Private' for this item. The term 'Broadcast Services' sha "broadcasting" in § 3(6) of the Communications Act of 1934, i.e., the dissemination of radio communications inter or by the intermediary of relay stations." 47 U.S.C. § 153(6).	g points specified by the user, of for a fee directly to the public, or to such carriers do not hold themselves out adcasting shall not, insofar as such in-common carrier for this item. Private public safety communications and not oil have the same meaning as that for
If the Applicant is modifying the type of radio service offerings it provides, please provide an exhibit explaining the	nodification.
Radio Service	
10) The Applicant will provide the following type(s) of radio service (select all that apply):	
() Fixed () Mobile () Radiolocation () Satellite (sour	nd) () Broadcast Services
11) Does the Applicant propose to provide service interconnected to the public telephone network?	() <u>Y</u> es <u>N</u> o

Designated Entity Information (If the answer to 12a, 12b or 12c is 'Y', Schedule A must be completed.) **Bidding Credits** 12a) Does this filing involve any spectrum associated with any licenses that were awarded with bidding credits (N) Yes No within the last five years? If the response to this item is 'Y', the licenses may be subject to the FCC's unjust enrichment rules, and the Applicant should answer relevant bidding credit questions. Closed Bidding 12b) Does this filing involve any spectrum associated with any licenses that were originally granted pursuant to closed bidding within the last five years? (N) Yes No If the response to this item is 'Y', the Applicant should answer relevant closed bidding questions. Competition-Related Information 13) Does this filing involve a license authorization or Spectrum Lease/Sublease that may be used to provide (γ) <u>Y</u>es <u>N</u>o interconnected mobile voice and/or data services that would create a geographic overlap with another license authorization(s) or spectrum leasing arrangement(s), that also could be used to provide interconnected mobile voice and/or data services, in which the Applicant already holds attributable interests, as defined in Section 20.22(b) of the Commission's Rules, either as a licensee or spectrum lessee/sublessee? If 'Y', specify in an exhibit all geographic areas/markets (e.g., BTA, CMA, county, etc.) where there are spectrum overlaps and the total amount of spectrum that the Assignee/Transferee will hold and/or lease in each geographic area/market. 14) If the answer to Item 13 is 'Y', would/does this application for a spectrum leasing or subleasing arrangement (**N**) <u>Y</u>es <u>N</u>o reduce the number of entities providing service in the affected market(s)? **Broadband Radio Service and Educational Broadband Service Information** 15a) Will the requested facilities be used to provide multichannel video programming service?) <u>Y</u>es <u>N</u>o (15b) If the answer to 15a is 'Y', does the Applicant operate, control or have an attributable interest (as defined in) <u>Y</u>es <u>N</u>o Section 27.1202 of the Commission's Rules) in a cable television system whose franchise area is located within the geographic service area of the requested facilities? If 'Y', provide an exhibit explaining how the Applicant (Lessee/Sublessee) complies with Section 27.1202 of the Commission's Rules or justifying a waiver of that rule. If a waiver of the Commission's Rule(s) is being requested, 8a must be answered 'Y'. 16) Does the Applicant comply with the programming requirements contained in Section 27.1203 of the) Yes No Commission's Rules? If 'N', provide an exhibit explaining how the Applicant complies with Section 27.1203 of the Commission's Rules or justifying a waiver of that rule. If a waiver of the Commission's Rule(s) is being requested, 8a must be answered 'Y'. Part 90 Public Safety Services

17) Is the Applicant a public safety entity or otherwise an entity that will use the leased spectrum to provide

communications in support of public safety operations pursuant to Section 90.523 of the Commission's

Eligibility

Rules?

FCC Form 608 - Main Form April 2022 - Page 3

) Yes No

600 MHz Band Information

18) Is the spectrum leasing/subleasing arrangement for a term of one year or more (either initially or cumulatively) and involves any licenses in the 600 MHz Band initially granted in the last six years that would, if leased, create a geographic overlap with another licenses(s) in which the Lessee/Sublessee already holds attributable interests, as defined in Section 20.22(b) of the Commission's Rules, either as a licensee or spectrum Lessee/Sublessee, and that would result in the Lessee/Sublessee holding an attributable interest, as defined in Section 20.22(b) of the Commission's Rules, in one-third or more of the total suitable and available below-1-GHz spectrum as calculated on a county-by-county population-weighted basis in the relevant license area, utilizing 2010 U.S. Census data?	
The initial grant date is the date that the license was originally granted by the Commission after an auction, even if the license was acquired in the secondary market. The initial grant date is not the date on which the Commission granted an assignment or transfer of control of the license.	
If 'Y', provide an exhibit detailing the proposed spectrum leasing/subleasing exchange of 600 MHz band spectrum in the same market(s), including a list of all file numbers for applications associated with the proposed spectrum leasing arrangement exchange, or describing the <i>pro forma</i> nature of the spectrum leasing arrangement, as appropriate.	
19) Is the spectrum leasing/subleasing arrangement for a term of one year or more (either initially or cumulatively) and involves any licenses that were initially granted as reserved spectrum licenses in the 600 MHz Band in the last six years? Otherwise, enter 'N'.	
The initial grant date is the date that the license was originally granted by the Commission after an auction, even if the license was acquired in the secondary market. The initial grant date is not the date on which the Commission granted an assignment or transfer of control of the license.	
If 'Y', provide an exhibit demonstrating how the Lessee/Sublessee would have qualified to bid on that reserved spectrum license(s) in Auction 1002 as of the FCC Form 175 filing deadline (February 10, 2016) for Auction 1002, the forward auction of the Broadcast Incentive Auction.	

Licensee Information FRN 20) FCC Registration Number: 0003291192 **Entity** 21) Licensee is a(n) (Select One):)Corporation (X)Limited Liability Company)Individual ()Unincorporated Association ()Trust ()Government Entity ()General Partnership ()Limited Partnership ()Limited Liability Partnership Licensee Name 22) Licensee Name (if entity): New Cingular Wireless PCS, LLC 23) Licensee Name (if individual): MI: Last: Suffix: 24) Attention To: Cecil J. Mathew Address 26) Street Address: 208 S. Akard Street, RM 1016 And 25) P.O. Box: 27) City: Dallas 28) State: TX 29) Zip Code: **75202** 30) Telephone Number: (855)699-7073 31) FAX Number: (214)746-6410 32) E-Mail Address: FCCMW@att.com 33) Demographics (Optional): Ethnicity: Gender: Race:)American Indian or Alaska Native)Hispanic or Latino)Male)Not Hispanic or Latino)Female)Black or African-American)Native Hawaiian or Other Pacific Islander)White **Licensee Contact Information** Contact Name (if other than Licensee)) Check here if same as Licensee Information Suffix: 34) Name: MI: Last: First: 35) Company Name: AT&T Mobility LLC 36) Attention To: Michael P. Goggin

Address					
37) P.O. Box:	And /Or	38) Street	38) Street Address: 1120 20th Street NW, Suite 1000		
39) City: Washington				40) State: DC	41) Zip Code: 20036
42) Telephone Number: (202)457-2055			43) FAX	(Number:	
44) E-Mail Address: michael.p.goggin@att.com					
				·	_

Addroos

Lessee Information 45) FCC Registration Number: 0030856223 **Entity** 46) Lessee is a(n) (Select One):)Individual ()Unincorporated Association ()Trust)Government Entity)Corporation (X)Limited Liability Company ()Limited Partnership)Limited Liability Partnership)Other: . Lessee Name 47) If the Lessee name is being updated, is the update a result of a change in ownership, corporate structure, or entity for) Yes No which proper Commission approval has not been received or proper notification not provided?" 48) Lessee Name (if entity): Trace-Tek 49) Lessee Name (if individual): MI: Last: Suffix: 50) Attention To: licenses@trace-tek.com Name of Real Party in Interest 51) Name of Real Party in Interest: Trace-Tek 52) FCC Registration Number (FRN): 0030856223 Address 53) P.O. Box: 54) Street Address: And 2625 Commons Boulevard /Or 55) City: Beavercreek 56) State: OH 57) Zip Code: 45341 58) Telephone Number: (972)672-0477 59) FAX Number: 60) E-Mail Address: licenses@trace-tek.com 61) Demographics (Optional): Race: Ethnicity: Gender:)American Indian or Alaska Native)Hispanic or Latino)Male)Asian)Not Hispanic or Latino)Female)Black or African-American)Native Hawaiian or Other Pacific Islander)White Lessee Contact Information Contact Name (if other than Lessee)) Check here if same as Lessee Information First: Dan MI: Suffix: 62) Name: Last: Burgess 63) Company Name: Trace-Tek

64) Attention To: licenses@trace-tek.com

Sublessee Information

_	_	в. і

FRN					
73) FCC Registration Number:					
Entity					
74) Sublessee is a(n) (Select One):	()Trust (nment Entity ()C	orporation ()Lim	ited Liability Company
	()Ellillo	a Liability I	artioismp		
()Other:					
Sublessee Name 75) If the Sublessee name is being updated, is the updated for which proper Commission approval has not been				ture, or entity	() <u>Y</u> es <u>N</u> o
76) Sublessee Name (if entity):					
77) Sublessee Name (if individual): First:		MI:	Last:		Suffix:
78) Attention To:			•		•
Name of Real Party in Interest					
79) Name of Real Party in Interest:					
80) FCC Registration Number (FRN):					
Address					
	And 82) Street	t Address:			
83) City:	Or		84) State:	85) Zip Code:	
86) Telephone Number:		1 87) FAX	K Number:		
88) E-Mail Address:		1 ,			
CO, E-Mail Address.					
89) Demographics (Optional):					
Race: ()American Indian or Alaska Native	Ethnicity ()His	: spanic or La	atino	Gender: ()Male	
()Asian	()Not	t Hispanic (or Latino	()Female)
()Black or African-American					
()Native Hawaiian or Other Pacific Islander					
()White					
Sublessee Contact Information Contact Name (if other than Sublessee) () Check here if same as Sublessee II	nformation				
90) Name: First:		MI:	Last:		Suffix:
91) Company Name:			•		<u> </u>
92) Attention To:					
Address					
	And 94) Street Or	t Address:			
95) City:			96) State:	97) Zip Code:	
98) Telephone Number:		99) FAX	Number:	-	
100) E-Mail Address:		_			

Transferee Information 101) FCC Registration Number: Entity 102) Transferee is a(n) (Select One):)Individual ()Unincorporated Association ()Trust ()Government Entity ()Corporation ()Limited Liability Company)General Partnership ()Limited Partnership)Limited Liability Partnership)Other: __ Transferee Name 103) Transferee Name (if entity): 104) Transferee Name (if individual): First: MI: Last: Suffix: 105) Attention To: Name of Real Party in Interest 106) Name of Real Party in Interest: 107) FCC Registration Number (FRN): Address 108) P.O. Box: And 109) Street Address: /Or 110) City: 111) State: 112) Zip Code: 113) Telephone Number: 114) FAX Number: 115) E-Mail Address: 116) Demographics (Optional): Ethnicity: Gender:)American Indian or Alaska Native)Hispanic or Latino)Male)Female)Not Hispanic or Latino)Asian)Black or African-American)Native Hawaiian or Other Pacific Islander)White **Transferee Contact Information** Contact Name (if other than Transferee)) Check here if same as Transferee Information 117) Name: MI: Last: Suffix: 118) Company Name: 119) Attention To: Address

121) Street Address:

123) State:

126) FAX Number:

And /Or

120) P.O. Box:

125) Telephone Number:

127) E-Mail Address:

122) City:

124) Zip Code:

Transferor Information 128) FCC Registration Number: **Entity** 129) Transferor is a(n) (Select One):)Unincorporated Association ()Limited Liability Company)Individual ()Trust ()Government Entity ()Corporation (()Limited Partnership)General Partnership ()Limited Liability Partnership)Other: __ Transferor Name 130) Transferor Name (if entity): 131) Transferor Name (if individual): First: MI: Last: Suffix: 132) Attention To: Address 133) P.O. Box: 134) Street Address: And /Ог 135) City: 136) State: 137) Zip Code: 138) Telephone Number: 139) FAX Number: 140) E-Mail Address: 139) Demographics (Optional): Ethnicity: Gender: Race:)American Indian or Alaska Native)Hispanic or Latino)Male)Asian)Not Hispanic or Latino)Female)Black or African-American)Native Hawaiian or Other Pacific Islander)White Transferor Contact Information Contact Name (if other than Transferor)) Check here if same as Transferor Information 140) Name: MI: Suffix: Last: 141) Company Name: 142) Attention To: Address 143) P.O. Box: 144) Street Address: And

146) State:

149) FAX Number:

145) City:

148) Telephone Number:

150) E-Mail Address:

147) Zip Code:

Ownership Disclosure Information

FCC Form 602

153a) Is the Applicant required to file FCC Form 602, Ownership Disclosure Information for the Wireless Telecommunications Services?	(Y) <u>Y</u> es <u>N</u> o
153b) If the answer to 151a is 'Y', provide the File Number of FCC Form 602 that has been filed in conjunction with application or is already on file with the FCC.	File Number: 0009774970

Alien Ownership Questions

Alien Ownership (If any answer is 'Y", provide an attachment explaining the circumstances. In preparing the attachment, refer to the Main Form Instructions for the "Alien Ownership Questions".)

IVICIII	Form instructions for the "Alien Ownership Questions".)			
154)	Is the Lessee/Sublessee or Post-Transfer Lessee/Sublessee a foreign government or the representative of any foreign government?	(N) <u>Y</u> es	<u>N</u> o
155)	Is the Lessee/Sublessee or Post-Transfer Lessee/Sublessee an alien or the representative of an alien?	(N) <u>Y</u> es	<u>N</u> o
156)	Is the Lessee/Sublessee or Post-Transfer Lessee/Sublessee a corporation organized under the laws of a foreign government?	(N) <u>Y</u> es	<u>N</u> o
157)	Is the Lessee/Sublessee or Post-Transfer Lessee/Sublessee a corporation of which more than one-fifth of the capital stock is owned of record or voted by aliens or their representatives, or by a foreign government or representative thereof, or by any corporation organized under the laws of a foreign country?	,) <u>Y</u> es	<u>N</u> o
158a) Is the Lessee/Sublessee or Post-Transfer Lessee/Sublessee directly or indirectly controlled by any other corporation of which more than one-fourth of the capital stock is owned of record or voted by aliens or their representatives, or by a foreign government or representative thereof, or by any corporation organized under the laws of a foreign country?	,) <u>Y</u> es	<u>N</u> o

158b)	If the answer to 155 or 156a is 'Y' select one of the choices below.
	The Lessee/Sublessee or Post-Transfer Lessee/Sublessee is exempt from the provisions of Section 310(b).
	It is not necessary to file a petition for declaratory ruling if the Lessee/Sublessee or Post-Transfer Lessee/Sublessee includes in the attachment required by Item 155 or Item 156a a showing that the subject Lease(s) is exempt from the provisions of Section 310(b).
	The Lessee/Sublessee or Post-Transfer Lessee/Sublessee has received a declaratory ruling(s) approving its foreign ownership, and the application/notification involves only the acquisition/use of additional spectrum for the provision of a wireless service in a geographic coverage area for which the Lessee/Sublessee or Post-Transfer Lessee/Sublessee has been previously authorized.
	If checked, include in the attachment required by Item 155 or Item 156a the citation(s) of the applicable declaratory ruling(s) by DA/FCC number, the FCC Record citation, if available, release date, and a statement that there has been no change in the foreign ownership of the Lessee/Sublessee or Post-Transfer Lessee/Sublessee since the issuance of its ruling.
	The Lessee/Sublessee or Post-Transfer Lessee/Sublessee: (i) has received a declaratory ruling(s) approving its foreign ownership, but is not able to make the certification specified immediately above; or (ii) is an "affiliate" of a Licensee or Lessee/SubLessee that received a declaratory ruling(s) under Section 1.990(a) of the Commission's Rules, 47 CFR § 1.990(a), and is relying on the affiliate's ruling for purposes of filing this application/notification as permitted under the affiliate's ruling and Section 1.994(b) of the Rules, 47 CFR § 1.994(b).
	If checked, and if the Lessee/Sublessee or Post-Transfer Lessee/Sublessee received its declaratory ruling(s) on or after August 9, 2013, include in the attachment required by Item 155 or Item 156a the citation(s) of the Lessee/Sublessee or Post-Transfer Lessee/Sublessee's declaratory ruling(s) by DA/FCC number, the FCC Record citation, if available, release date, and a statement that the Lessee/Sublessee or Post-Transfer Lessee/Sublessee is in compliance with the terms and conditions of its ruling and with the Commission's Rules.
	If checked, and if the Lessee/Sublessee or Post-Ttransfer Lessee/Sublessee received its declaratory ruling(s) prior to August 9, 2013, include in the attachment required by Item 156a a copy of a petition for declaratory ruling filed contemporaneously with the Commission to extend the Lessee/Sublessee or Post-Transfer Lessee/Sublessee's existing ruling(s) to cover the same radio service(s) and geographic coverage area(s) involved in the application/notification. Alternatively, the Lessee/Sublessee or Post-Transfer Lessee/Sublessee may request a new declaratory ruling pursuant to Section 1.990(a) of the Commission's Rules, 47 CFR § 1.990(a). Petitions for declaratory ruling may be filed electronically on the Internet through the International Bureau Filing System (IBFS) (with a copy attached hereto).
	If checked, and if the Lessee/Sublessee or Post-Transfer Lessee/Sublessee is relying on an affiliate's ruling for purposes of filing this application/notification, include in the attachment required by Item 155 or Item 156a the citation(s) of the applicable declaratory ruling(s) by DA/FCC number, the FCC Record citation, if available, release date, and a statement that the Lessee/Sublessee or Post-Transfer Lessee/Sublessee is in compliance with the terms and conditions of the named affiliate's ruling and with the Commission's Rules. The Lessee/Sublessee or Post-Transfer Lessee/Sublessee must also include a certification of compliance signed by the named affiliate or other qualified entity as specified in Section 1.994(b) of the Rules, 47 CFR § 1.994(b). See Main Form Instructions for Items 155 or 156a, as applicable.
	The Lessee/Sublessee or Post-Transfer Lessee/Sublessee has not received a declaratory ruling approving its foreign ownership and is requesting a declaratory ruling under Section 1.990(a) of the Commission's Rules, 47 CFR § 1.990(a), in a petition filed contemporaneously with the Commission.
	If checked, include in the attachment required by Item 155 or 156a a copy of the petition for declaratory ruling filed contemporaneously with the Commission pursuant to Section 1.990(a) of the Commission's Rules, 47 CFR § 1.990(a). Petitions for declaratory ruling may be filed electronically on the Internet through the International Bureau Filing System (IBFS) (with a copy attached hereto).
	ic Qualification Information Qualification Questions (If any answer is 'Y', provide an attachment explaining the circumstances)
	Has the Applicant or any party to this application had any FCC station authorization, license, or construction permit revoked or had any application for an initial, modification, or renewal of FCC station authorization, license, or construction permit denied by the Commission?
160)	Has the Applicant or any party to this filing, or any party directly or indirectly controlling the Applicant or any party to this filing ever been convicted of a felony by any state or federal court?
161)	Has any court finally adjudged the Applicant or any party directly or indirectly controlling the Applicant guilty of unlawfully monopolizing or attempting unlawfully to monopolize radio communication, directly or indirectly, through control of manufacture or sale of radio apparatus, exclusive traffic arrangement, or any other means or unfair methods of competition?

Spectrum Aggregation Limit Certification(s)	
162) The Licensee/Lessor/Sublessor certifies that grant of this application would not cause the Licensee/Lessor/Sublessor to be in violation of the 40 megahertz in-band spectrum aggregation limit set forth under section 96.31 of the Commission's rules for 3.5 GHz licenses, taking into consideration the spectrum attribution rules under section 20.22(b) of the Commission's rules. If the Licensee/Lessor/Sublessor has sought a waiver of section 96.31 in connection with this application, it may make this certification subject to the outcome of the waiver request.	() <u>Y</u> es <u>N</u> o
163) The Licensee/Lessor/Sublessor certifies that grant of this application would not cause the Licensee/Lessor/Sublessor to be in violation of the 40 megahertz in-band spectrum aggregation limit set forth under section 27.1606 of the Commission's rules for 3.45 GHz licenses, taking into consideration the spectrum attribution rules under section 20.22(b) of the Commission's rules. If the Licensee/Lessor/Sublessor has sought a waiver of section 27.1606 in connection with this application, it may make this certification subject to the outcome of the waiver request.	() <u>Y</u> es <u>N</u> o
164) The Lessee/Sublessee/Transferee certifies that grant of this application would not cause the Lessee/Sublessee/Transferee to be in violation of the 40 megahertz in-band spectrum aggregation limit set forth under section 96.31 of the Commission's rules for 3.5 GHz licenses, taking into consideration the spectrum attribution rules under section 20.22(b) of the Commission's rules. If the Lessee/Sublessee/Transferee has sought a waiver of section 96.31 in connection with this application, it may make this certification subject to the outcome of the waiver request.	() <u>Y</u> es <u>N</u> o
165) The Lessee/Sublessee/Transferee certifies that grant of this application would not cause the Lessee/Sublessee/Transferee to be in violation of the 40 megahertz in-band spectrum aggregation limit set forth under section 27.1606 of the Commission's rules for 3.45 GHz licenses, taking into consideration the spectrum attribution rules under section 20.22(b) of the Commission's rules.	() <u>Y</u> es <u>N</u> o

Licensee Certification Statements

1)	The Licensee agrees that the Lease is not a sale or transfer of the license itself.
2)	The Licensee certifies that it will not consent to assignment of the Lease except to the extent such assignment complies with the Commission's Rules and Regulations.
3)	The Licensee certifies that it holds exclusive use rights to use the licensed spectrum.
4)	The Licensee certifies that it is not in default on any payment for Commission licenses and that it is not delinquent on any non-tax debt owed to

The Licensee certifies that all of its statements made in this Application/Notification and in the schedules, exhibits, attachments, or documents incorporated by reference are material, are part of this Application/Notification, and are true, complete, correct, and made in

Type or Printed Name of Party Authorized to Sign							
166) First Name:	MI:	Last Name:	Suffix:				
Jessica	В	Lyons					
167) Title: Asst. Secretary of Manager							
168) Signature: Jessica B Lyons		165) Date: 01/24/2023					
		SSAL OF THE APPLICATION AND FORFEITURE OF ANY FE	_				
		Y ATTACHMENTS ARE PUNISHABLE BY FINE AND/OR IMPR					
Code, Title 18, Section 1001) AND/OR REVOCATION OF ANY STATION LICENSE OR CONSTRUCTION PERMIT (U.S. Code, Title 47, Section							
312(a)(1)), AND/OR FORFEITURE (U.S. Code, Title 47	, Section 5	503).					

_000	oo oo iiiioaiioii otatoiiioiito			
1)	The Lessee agrees that the Lease is not a	sale or transf	er of the license itself.	
2)			vith the Commission's Rules and Regulation y be revoked, cancelled, or terminated by e	ns and other applicable law at all times, and ither the Licensee or the Commission.
3)	Section 5301 of the Anti-Drug Abuse Act of substance. This certification does not app	of 1988, 21 U.S oly to application	the Application/Notification is subject to a d S.C. § 862, because of a conviction for poss ons filed in services exempted under Section e definition of "party to the application" as u	session or distribution of a controlled on 1.2002(c) of the Commission's Rules.
4)	acknowledges that it must cooperate fully Commission or the Licensee to conduct or	with any inves n-site inspectio	enforcement consistent with the license and tigation or inquiry conducted either by the Cons of transmission facilities, and suspend o suspension of operation would be consisted	commission or the Licensee, allow the perations at the direction of the
5)	that is the subject of this filing is revoked,	cancelled, tern will be required	ation held by a Licensee that has associated ninated, or otherwise ceases to be in effect, to terminate its operations no later than the otherwise authorized by the Commission.	the Lessee will have no continuing
6)	The Lessee agrees the Lease shall not be under the Commission's Rules and Regula		ny entity that is not eligible or qualified to er	nter into a spectrum leasing arrangement
7)	The Lessee waives any claim to the use o United States because of the previous use		r frequency or of the electromagnetic spectr whether by spectrum lease or otherwise.	rum as against the regulatory power of the
8)	The Lessee certifies that it is not in default any federal agency.	on any paymo	ent for Commission licenses and that it is no	ot delinquent on any non-tax debt owed to
9)	Ownership Disclosure Information for the security, barred by any agency of the Federertification applies only to applications for	Wireless Telece eral Governme r licenses for s	als and entities required to be disclosed on communications Services) are not person(s) ent from bidding on a contract, participating pectrum that is required by Sections 6103, 09, 1413, 1451-1452, to be assigned by a sec	who have been, for reasons of national in an auction, or receiving a grant. This 6401-6403 of the Middle Class Tax Relief
	ssee certifies that all of its statements nents incorporated by reference are materialth.			
Type	or Printed Name of Party Authoriz	ed to Sian		
168)	First Name: Dan	MI:	Last Name: Burgess	Suffix:
169)	Title: Manager]

Lessee Certification Statements

170) Signature: Dan Burgess

171) Date: 01/24/2023

FAILURE TO SIGN THIS APPLICATION MAY RESULT IN DISMISSAL OF THE APPLICATION AND FORFEITURE OF ANY FEES PAID.

WILLFUL FALSE STATEMENTS MADE ON THIS FORM OR ANY ATTACHMENTS ARE PUNISHABLE BY FINE AND/OR IMPRISONMENT (U.S. Code, Title 18, Section 1001) AND/OR REVOCATION OF ANY STATION LICENSE OR CONSTRUCTION PERMIT (U.S. Code, Title 47, Section 312(a)(1)), AND/OR FORFEITURE (U.S. Code, Title 47, Section 503).

1)	The Sublessee agrees that the Lease is not a, sale or tra	nsfer of the license itself.		
2)	The Sublessee acknowledges that it is required to comply and if the Sublessee fails to so comply, the Lease may be			
3)	The Sublessee certifies that neither it nor any other par Section 5301 of the Anti-Drug Abuse Act of 1988, 21 substance. This certification does not apply to application Section 1.2002(b) of the Commission's Rules for the defin	U.S.C. § 862, because of a as filed in services exempted to	conviction for possession or dist under Section 1.2002(c) of the Cor	ribution of a controlled
4)	The Sublessee hereby accepts Commission oversig acknowledges that it must cooperate fully with any involved Commission or the licensee to conduct on-site inspection or the Licensee and to the extent that such suspension	estigation or inquiry conducte s of transmission facilities, and	ed either by the Commission or the discretion of the discretions at the directions at the directions.	he Licensee, allow the on of the Commission
5)	The Sublessee acknowledges that in the event an auth- revoked, cancelled, terminated, or otherwise ceases to spectrum and will be required to terminate its operations under the license, unless otherwise authorized by the Cor	be in effect, the Sublesse no later than the date on whi	e will have no continuing autho	rity to use the leased
6)	The Sublessee agrees the Lease/Sublease shall not be a arrangement under the Commission's Rules and regulation		ot eligible or qualified to enter into	a spectrum leasing
7)	The Sublessee waives any claim to the use of any particular frequency or of the electromagnetic spectrum as against the regulatory power of the United States because of the previous use of the same, whether by spectrum lease or otherwise.			
8)	The Sublessee certifies that it is not in default on any pay to any federal agency.	ment for Commission licenses	and that it is not delinquent on any	y non-tax debt owed
9)	The Sublessee certifies that it and all of the related individ (FCC Ownership Disclosure Information for the Wireless national security, barred by any agency of the Federal Go This certification applies only to applications for licenses f Relief and Job Creation Act of 2012, codified at 47 U.S.C 47 U.S.C. § 309(j).	Telecommunications Services vernment from bidding on a c or spectrum that is required by) are not person(s) who have beer ontract, participating in an auction, y Sections 6103, 6401-6403 of the	n, for reasons of or receiving a grant. Middle Class Tax
	Sublessee certifies that all of its statements made in uments incorporated by reference are material, are part of .		•	
Туре о	or Printed Name of Party Authorized to Sign			
172) Fi	First Name: MI:	Last Name:		Suffix:
173) Ti	Title:			
174) Sig	Signature:	175) D	ate:	
FAILUR	URE TO SIGN THIS APPLICATION MAY RESULT IN DISMI	SSAL OF THE APPLICATION	AND FORFEITURE OF ANY FE	ES PAID.

WILLFUL FALSE STATEMENTS MADE ON THIS FORM OR ANY ATTACHMENTS ARE PUNISHABLE BY FINE AND/OR IMPRISONMENT (U.S. Code, Title 18, Section 1001) AND/OR REVOCATION OF ANY STATION LICENSE OR CONSTRUCTION PERMIT (U.S. Code, Title 47, Section 312(a)(1)), AND/OR FORFEITURE (U.S. Code, Title 47, Section 503).

Sublessee Certification Statements

FCC Form 608 – Main Form April 2022 - Page 15

Transferee Certification Statements The Transferee agrees that the Lease/Sublease is not a sale or transfer of the license itself. The Transferee acknowledges that it is required to comply with the Commission's Rules and Regulations and other applicable law at all times, 2) and if the Transferee fails to so comply, the Lease/Sublease may be revoked, cancelled, or terminated by either the licensee or the The Transferee certifies that neither it nor any other party to the Application/Notification is subject to a denial of Federal benefits pursuant to 3) Section 5301 of the Anti-Drug Abuse Act of 1988, 21 U.S.C. § 862, because of a conviction for possession or distribution of a controlled substance. This certification does not apply to applications filed in services exempted under Section 1.2002(c) of the Commission's Rules. See Section 1.2002(b) of the Commission's Rules for the definition of "party to the application" as used in this certification.) The Transferee hereby accepts Commission oversight and enforcement consistent with the license authorization. 4) acknowledges that it must cooperate fully with any investigation or inquiry conducted either by the Commission or the Licensee, allow the Commission or the licensee to conduct on-site inspections of transmission facilities, and suspend operations at the direction of the Commission or the Licensee and to the extent that such suspension of operation would be consistent with the applicable Commission policies. 5) The Transferee acknowledges that in the event an authorization held by a Licensee that has entered into a spectrum leasing arrangement is revoked, cancelled, terminated, or otherwise ceases to be in effect, the Transferee will have no continuing authority to use the leased spectrum and will be required to terminate its operations no later than the date on which the Licensee ceases to have any authority to operate under the license, unless otherwise authorized by the Commission. The Transferee agrees the Lease shall not be assigned to any entity that is not eligible or qualified to enter into a spectrum leasing 6) arrangement under the Commission's Rules and Regulations. The Transferee waives any claim to the use of any particular frequency or of the electromagnetic spectrum as against the regulatory power of 7) the United States because of the previous use of the same, whether by spectrum lease or otherwise. The Transferee certifies that it is not in default on any payment for Commission licenses and that it is not delinquent on any non-tax debt owed 8) to any federal agency. 9) The Transferee certifies that it and all of the related individuals and entities required to be disclosed on this application and FCC Form 602 (FCC Ownership Disclosure Information for the Wireless Telecommunications Services) are not person(s) who have been, for reasons of national security, barred by any agency of the Federal Government from bidding on a contract, participating in an auction, or receiving a grant. This certification applies only to applications for licenses for spectrum that is required by Sections 6103, 6401-6403 of the Middle Class Tax Relief and Job Creation Act of 2012, codified at 47 U.S.C. §§ 309, 1413, 1451-1452, to be assigned by a system of competitive bidding under 47 U.S.C. § 309(j). The Transferee certifies that all of its statements made in this Application/Notification and in the schedules, exhibits, attachments, or documents incorporated by reference are material, are part of this Application/Notification, and are true, complete, correct, and made in good faith. Type or Printed Name of Party Authorized to Sign 176) First Name: Last Name: Suffix:

312(a)(1)), AND/OR FORFEITURE (U.S. Code, Title 47, Section 503).

Transferor Certification Statements

1)	The Transferor certifies either (1) that control of the Lessee/Sublessee will not be transferred until consent of the Federal Communications
	Commission has been given, or (2) that prior Commission consent is not required because the Lease/Sublease is subject to streamlined
	notification procedures for pro forma transfers of control. See Federal Communications Bar Association's Petition for Forbearance from Section
	310(d) of the Communications Act Regarding Non-Substantial Assignments of Wireless Licenses and Transfers of Control Involving
	Telecommunications Carriers and Personal Communications Industry Association's Broadband Personal Communications Services Alliance's
	Petition for Forbearance For Broadband Personal Communications Services, Memorandum Opinion and Order, 13 FCC Rcd 6293 (1998)
2)	The Transferor certifies that it is not in default on any payment for Commission licenses and that it is not delinquent on any non-tax debt owed
•	to any federal agency.

The Transferor certifies that all of its statements made in this Application/Notification and in the schedules, exhibits, attachments, or documents incorporated by reference are material, are part of this Application/Notification, and are true, complete, correct, and made in good faith.

Type or Printed Name of Party 180) First Name:	y Authorized to Sign	Last Name:	Suffix:
181) Title:			
182) Signature:	_(-\)	183) Date:	
FAILURE TO SIGN THIS APPLICATI	ON MAY RESULT IN DISN	 IISSAL OF THE APPLICATION AND FO	DRFEITURE OF ANY FEES PAID.
	OR REVOCATION OF AN	NY STATION LICENSE OR CONSTRU	BLE BY FINE AND/OR IMPRISONMENT (U.S. CTION PERMIT (U.S. Code, Title 47, Section

Private Commons Manager Certification Statements

- 1) The Licensee/Lessee/Sublessee manager of the Private Commons certifies that it will retain *de facto* control of the use of the spectrum under the Private Commons arrangement, including that it will maintain reasonable oversight over the users' use of the spectrum under the arrangement so as to ensure that the use of the spectrum, and communications equipment employed, comply with all technical and service rules applicable under the license authorization.
- 2) The Licensee/Lessee/Sublessee manager of the Private Commons arrangement certifies that it will maintain the ability to ensure that users under the arrangement comply with all the technical and service rules applicable under the license authorization.
- The Licensee/Lessee/Sublessee manager of the Private Commons certifies that it and all of the related individuals and entities required to be disclosed on this application and FCC Form 602 (FCC Ownership Disclosure Information for the Wireless Telecommunications Services) are not person(s) who have been, for reasons of national security, barred by any agency of the Federal Government from bidding on a contract, participating in an auction, or receiving a grant. This certification applies only to applications for licenses for spectrum that is required by Sections 6103, 6401-6403 of the Middle Class Tax Relief and Job Creation Act of 2012, codified at 47 U.S.C. §§ 309, 1413, 1451-1452, to be assigned by a system of competitive bidding under 47 U.S.C. § 309(j).

The Licensee/Lessee/Sublessee manager of the Private Commons arrangement certifies that all of its statements made in this Notification and in the schedules, exhibits, attachments, or documents incorporated by reference are material, are part of this Notification, and are true, complete, correct, and made in good faith.

Type or Printed Name of Party Authoriz	zed to Sign		
184) First Name:	MI: Last Nar	ne:	Suffix:
	4		
185) Title:			
186) Signature:		187) Date:	
FAILURE TO SIGN THIS APPLICATION MAY RE			
WILLFUL FALSE STATEMENTS MADE ON THI			
Code, Title 18, Section 1001) AND/OR REVOCA		I LICENSE OR CONSTRUCTION	PERMIT (U.S. Code, Title 47, Section

License Authorization(s) or Identifiers (pertaining to Lease(s)/Sublease(s)/Private Commons) Associated with the Spectrum To Be Included in the Filing

188) Call Sign(s) or	189) Radio Service	190) Location Number	191) Path Number	192) Frequency	193) Lower	194) Upper
Lease/Sublease/ Private Commons Identifier(s)	Code		(Microwave only)	Number	Frequency (MHz)	Frequency (MHz)
WQGD703	AW - AWS (1710-1755 MHz and 2110-2155					
WQGD734	AW - AWS (1710-1755 MHz and 2110-2155	data.				
WQGD749	AW - AWS (1710-1755 MHz and 2110-2155					
WQGD759	AW - AWS (1710-1755 MHz and 2110-2155	CV_				
WQGD769	AW - AWS (1710-1755 MHz and 2110-2155					
WQGD769	AW - AWS (1710-1755 MHz and 2110-2155)			
WQGD769	AW - AWS (1710-1755 MHz and 2110-2155					
WQGG892	CW - PCS Broadband		1			
WQGV773	AW - AWS (1710-1755 MHz and 2110-2155		-			
WQIZ371	WY - 700 MHz Lower Band (Blocks A, B &		- (V		
WQIZ371	WY - 700 MHz Lower Band (Blocks A, B &					
WQIZ493	WY - 700 MHz Lower Band (Blocks A, B &			- (3	
WQIZ511	WY - 700 MHz Lower Band (Blocks A, B &			90		
WQIZ617	WY - 700 MHz Lower Band (Blocks A, B &			1,	O.	
WQIZ617	WY - 700 MHz Lower Band (Blocks A, B &				1	lo l
WQIZ618	WY - 700 MHz Lower Band (Blocks A, B &				-	<i>(</i>
WQIZ618	WY - 700 MHz Lower Band (Blocks A, B &				9	

^{*} Note: Items 190 – 194 are for New Leases involving spectrum associated with site-based authorizations when only a portion of the licensed locations, paths and/or frequencies will be leased.

FCC Form 608 Schedule A

Federal Communications Commission

Approved by OMB 3060 - 1058 See 608 Main Form Instructions for public burden estimate

Schedule for Licensees that Received Bidding Credits or Involving Licenses Won in Closed Bidding

Designated Entity Information Bidding Credits	
Has the full amount of the bidding credits awarded with regard to each of the subject license(s) been paid as part of unjust enrichment payment(s) in previous transaction(s)?	() <u>Y</u> es <u>N</u> o
If the response to Item 1 is 'Y', Items 2 and 3 are not required to be completed.	
Bidding Credits - (Spectrum Manager Leases Only)	
2a) Does the Applicant have a general partnership interest or have a direct or indirect ownership interests of ten percent or greater in the Licensee?	()Yes No
2b) Is the Applicant a "controlling interest holder" or "affiliate" of the current Licensee?	()Yes No
For purposes of determining whether the Licensee has retained the requisite degree of ownership and control over the leased spectrum in order to remain eligible for the license or for bidding credits, the <i>de jure</i> control standard in 47 CFR § 1.2110 and the <i>de facto</i> control standard in 47 CFR § 1.9010 will be applied (pursuant to the conditions set forth in 47 CFR § 1.9020).	
2c) Does the Applicant share office space, equipment, or other facilities with any party controlling the entity from which spectrum is being leased/subleased?	()Yes No
2d) Is the Applicant a disclosable interest holder that holds a ten percent or greater interest of any kind in the Licensee and is the Lease/Sublease for more than 25% of the spectrum capacity of the subject license(s)?	()Yes No
2e) Does the Licensee certify that the Lease/Sublease does not affect its continuing eligibility to retain bidding credit(s)?	() Yes No
Bidding Credits – (Long-Term <i>De Facto</i> Transfer Leases Only) Eligibility	
3a) With respect to each of the subject licenses, the Applicant:	
() qualifies for the same designated entity benefit as the current Licensee	
() qualifies for a different designated entity benefit than the current Licensee	
() does not qualify for any designated entity status	
3b) If the Applicant states in Item 3a that it qualifies for the same designated entity benefit as the current Licensee or designated entity status than the current Licensee, the Applicant qualifies for a (select one):	qualifies for a different
() small business bidding credit (%)	
() rural service provider bidding credit	
3c) Is the Applicant a disclosable interest holder that holds a ten percent or greater interest of any kind in the Licensee and is the Lease/Sublease for more than 25% of the spectrum capacity of the subject license(s)?	() Yes No

Closed Bidding Licenses	
4) Have construction notifications been submitted as required by the Commission's Rules for each of the subject licenses?	() Yes No
If the response to Item 4 is 'Y', Items 5 and 6 are not required to be completed.	
Closed Bidding Licenses – (Spectrum Manager Leases Only)	
5a) Does the Applicant have a general partnership interest or have a direct or indirect ownership interest of ten percent or greater in the Licensee?	()Yes No
5b) Is the Applicant a "controlling interest holder" or "affiliate" of the current Licensee?	() <u>Y</u> es <u>N</u> o
5c) Does the Applicant share office space, equipment or other facilities with any party controlling the entity from which spectrum is being leased?	() Y es N o
5d) Does the Licensee certify that the Lease/Sublease does not affect its continuing eligibility to retain closed bidding licenses?	() Y es N o
Closed Bidding Licenses – (Long-Term <i>De Facto</i> Transfer Leases Only) Eligibility	
With respect to each of the subject licenses, the Applicant: () a) qualifies for closed bidding	1
() b) does not qualify for closed bidding	

7) Revenue and Asset Informati Purpose (Check Modify if filing a provided on the original filing)		t ation and changing the Revenue and Asset Informat	ion from what was
Modify			
)		
Gross Revenue Disclosure	Nost Recent Repo	rtable Year	
8a) Were the Applicant and any pred If 'N', explain why in an attach		existence for a full year of the relevant period?	() <u>Y</u> es <u>N</u> o
If 'Y', provide the following infor	mation.		
8b) Gross Revenues	\$	(Format: 99,999.99)	
8c) Year-end Date:		(Date Format: MM/DD/YYYY)	
One Year Prior to Most Recent	Reportable Year		
9a) Were the Applicant and any pred If 'N', explain why in an attach		existence for a full year of the relevant period?	() <u>Y</u> es <u>N</u> o
If 'Y', provide the following inform	mation.		
9b) Gross Revenues	\$	(Format: 99,999.99)	
9c) Year-end Date:		(Date Format: MM/DD/YYYY)	
Two Years Prior to Most Recen	t Reportable Year		
	edecessors-in-interest in	existence for a full year of the relevant period?	() <u>Y</u> es <u>N</u> o
If 'Y', provide the following infor	mation.		
10b) Gross Revenues	\$	(Format: 99,999.99)	
10c) Year-end Date:		(Date Format: MM/DD/YYYY)	
Three Years Prior to Most Rece	ent Reportable Year		
	edecessors-in-interest in	existence for a full year of the relevant period? If	() <u>Y</u> es <u>N</u> o
If 'Y', provide the following information	n.		
11b) Gross Revenues	\$	(Format: 99,999.99)	
11c) Year-end Date:		(Date Format: MM/DD/YYYY)	
Four Years Prior to Most Recer	nt Reportable Year		
	edecessors-in-interest in	existence for a full year of the relevant period? If	() <u>Y</u> es <u>N</u> o
If 'Y', provide the following information	n.		
12b) Gross Revenues	\$	(Format: 99,999.99)	
12c) Year-end Date:		(Date Format: MM/DD/YYYY)	

Average Gross Revenue	
13) Average Gross Revenue of Reported Years: \$	(Format: 99,999.99)
Asset Disclosure	
14) Total Assets as of Application Filing Date: \$	
Financial Statements	
15) Audited or Unaudited (Check One)	
The Applicant used audited financial statements.	
The Applicant used unaudited financial statements prepared in accordance wit certified by the Applicant's chief financial officer or the equivalent.	th Generally Accepted Accounting Principles (GAAP) and

Closed Bidding/Designated Entity Eligibility

Total Gross Revenues for M	Most Recent Reportab	le Year
36a) Gross Revenues	\$	(Format: 99,99 9.99)
36b) Year-end Date:		(Date Format: MM/DD/YYYY)
Total Gross Revenues for C	One Year Prior to Most	t Recent Reportable Year
37a) Gross Revenues:	\$	(Format: 99,999.99)
37b) Year-end Date:		(Date Format: MM/DD/YYYY)
Total Gross Revenues for I	Two Years Prior to Mo	st Recent Reportable Year
38a) Gross Revenues:	\$	(Format: 99,999.99)
38b) Year-end Date:		(Date Format: MM/DD/YYYY)
Total Gross Revenues for	or Three Years Prio	r to the Most Recent Reportable Year
39a) Gross Revenues:	\$	(Format:
39b) Year-end Date:	1114700 10101	(Date Format:
otal Gross Revenues for	Four Years Prior to t	he Most Recent Reportable Year
40a) Gross Revenues:	\$	(Format: 99,999.99)
40b) Year-end Date:		(Date Format: MM/DD/YYYY)
Total Aggregate Average G Revenue Data)	iross Revenues for De	signated Entity (License(s) Requiring Disclosure of Three Years of Gross
41) Aggregate Average Gross F	Revenue: \$	(Format: 99,999.99)
Total Aggregate Average G Revenue Data)	ross Revenues for De	signated Entity (License(s) Requiring Disclosure of Five Years of Gross
41) Aggregate Average Gross	Revenue: \$	(Format: 99,999.99)
Total Aggregate Average G	ross Revenues for Clo	osed Bidding
42) Aggregate Average Gross F	Revenue: \$	(Format: 99, 999.99)
Total Assets Disclosure for	Closed Bidding	
	\$	_(Format: 99,999.99)

Rural Service Provider Bidding Credit	
36) Is the Applicant seeking a Rural Service Provider (RSP) bidding credit?	() <u>Y</u> es <u>N</u> o
If the Applicant (the Lessee/Sublessee/Transferee) is seeking a rural service provider (RSP) bidding credit, provid requested in a-e.	Let in an exhibit the following information
a) for the Applicant, submit the combined number of commercial communications service subscribers to wireless, that the Applicant serves and provide a list of the name(s) and the Federal Information Processing Standard (FIPS the Applicant has at least one commercial wireless, wireline, broadband, or cable subscriber; b) for each of the Applicant's Affiliates, Controlling Interests, and the Affiliates of its Controlling Interests, submit th Registration Number (FRN), its relationship to the Applicant, and its combined number of commercial communicat wireline, broadband, and cable services. For each of the Applicant's Affiliates, Controlling Interests, and the Affiliate provide a list of the name(s) and the FIPS number(s) for each county in which it has at least one commercial wirel subscriber; c) if neither the Applicant, nor any of its Affiliates, its Controlling Interests, or the Affiliates of its Controlling Interest broadband, or cable subscriber in a market for which the Applicant is applying for a license, list the market(s) in will Controlling Interests, and the Affiliates of its Controlling Interests have no such subscribers; d) a detailed explanation demonstrating that: (i) the Applicant is in the business of providing commercial communiserves predominantly rural areas; and (iii) the primary focus of the Applicant's business activity is the provision of counties with a population density of 100 or fewer persons per square mile); and e) If the Applicant is an existing rural partnership that was providing service as of July 16, 2015, provide a detailed member of the partnership is independently eligible for the RSP bidding credit by providing, with respect to each minformation as is required in a-d above.	S) number(s) for each county in which the individual or entity's name, its FCC tions service subscribers to wireless, attes of its Controlling Interests, also less, wireline, broadband, or cable the shave at least one wireless, wireline, which the Applicant, its Affiliates, its ideations services; (ii) the Applicant services to rural areas (defined as dexplanation demonstrating that each

Federal Communications Commission

Approved by OMB 3060 - 1058 See 608 Main Form Instructions for public burden estimate

Schedule for New Lease or New Sublease

Term of Lease [For New Leases Only]	
1) Indicate whether the Lease is:	
(x) Long-Term or () Short-Term*	
* The cumulative lease period for a Short-Term Lease cannot exceed 365 days from the original commencement da	te.
2) If this filing is for a Long-Term <i>De Facto</i> Transfer Lease, have the Licensee and Lessee entered into any Short-Term <i>De Facto</i> Transfer Lease(s) with regard to any spectrum covered by the license(s) that are part of this filing or within the same geographic area(s) of the license(s) that are part of this filing?	(N) Yes No
Leased Spectrum (For Geographically-Licensed Services) [For New Leases Only]	
3a) Does this filing involve geographic-area licenses where only a portion of the licensed spectrum and/or the licensed geographic area will be leased?	(ү) <u>Y</u> es <u>N</u> o
3b) If the answer to 3a is 'Yes', does this filing involve one or more individual point-to-point microwave links that will be leased?	(N) <u>Y</u> es <u>N</u> o
If the response to 3b is 'Yes', complete Schedule H. If the response to 3b is 'No', complete Schedule F and, if applicable, Schedule G.	
Leased Spectrum (For Site-Based Services) [For New Leases Only]	
3c) Does this filing involve site-based licenses where only a portion of the licensed locations, paths and/or frequencies	
will be leased?	() <u>Y</u> es <u>N</u> o
If the response to 3c is 'No', complete Items 184 (Call Sign) and 185 (Radio Service Code) on the Main Form. If the response to 3c is 'Yes', in addition to Items 184 (Call Sign) and 185 (Radio Service Code), complete Items 186-190 (Location Number, Path Number, Frequency Number, Lower Frequency and Upper Frequency), as appropriate, on the Main Form.	
Type and Term of Sublease [For New Subleases Only]	
4a) If the existing Lease is a Long-Term <i>De Facto</i> Transfer Lease, are the Lessee and Sublessee entering into a Spectru or a Long-Term <i>De Facto</i> Transfer Sublease?	m Manager Sublease
of a Long-Term De Facto Harister Sublease:	
() Spectrum Manager Sublease or () Long-Term <i>De Facto</i> Transfer Sublease	
4b) If the answer to 4a is 'Spectrum Manager Sublease', indicate whether the Sublease is:	
() Long-Term or () Short-Term	
5) If the existing Lease is a Long-Term Spectrum Manager Lease, indicate whether the Spectrum Manager Sublease is:	
() Long-Term or () Short-Term	

Federal Communications Commission

Approved by OMB 3060 - 1058 See 608 Main Form Instructions for public burden estimate

Schedule for Supplemental Information Pertaining to a New Lease, New Sublease, Revision to Extend the Term of an Existing Lease or Sublease, or Revision to Cancel an Existing Lease or Sublease

License Authorizations/Lease Identifiers/Sublease Identifiers (Complete as many Schedule E's as necessary)

Liberioe Mathematic	ons, Ecase Identificis,	bubicase identifiers (Complete as many Col	icadic L 3 d3 ficec33di	y <i>)</i>
1) Call Sign(s) or Lease/Sublease Identifier(s)	2) Radio Service Code	3) Commencement Date (MM/DD/YYYY) OR Check box for FCC Grant Date	4) Expiration Date (MM/DD/YYYY)	5) Revised Expiration Date (MM/DD/YYYY)	6) Cancellation Date (MM/DD/YYYY) OR Check box if Lease/Sublease Never Commenced
WQGD703	AW	X	09/16/2026		
WQGD734	AW	x	09/16/2026		
WQGD749	AW	<u>x</u> ,	09/16/2026		
WQGD759	AW	X	09/16/2026		
WQGD769	AW	X	09/16/2026		
WQGG892	CW	X	12/14/2024		
WQGV773	AW	X	09/16/2026		
WQIZ371	WY	X	09/16/2026		
WQIZ493	WY	X	09/16/2026		
WQIZ511	WY	X	09/16/2026		
WQIZ617	WY	X	09/16/2026		
WQIZ618	WY	X	09/16/2026	4	

Federal Communications Commission

	for Defined Geographic Area To Be Leased eographically-Licensed Services)	d
Call Sign		
1) Call Sign: <u>wqqD703</u>		
Geographic Area of Spectrum To Be In	cluded in Lease	
2) Defined Area to be Leased	3) Undefined Area to be Leased (Complete Schedule G)	4a) Population of Leased Area
	Schedule G # Attached:1	
5) Frequencies of Spectrum To Be Inc	luded in Lease (MHz)	
Spectrum Leased		
Lower Frequency/Ban	dwidth Upper	Frequency/Bandwidth

Federal Communications Commission

	for Defined Geographic Area To Be Leased eographically-Licensed Services)	i
Call Sign		
) Call Sign: <u>wqqp734</u>		
eographic Area of Spectrum To Be In	cluded in Lease	
2) Defined Area to be Leased	3) Undefined Area to be Leased (Complete Schedule G)	4a) Population of Leased Area
	Schedule G # Attached:2	
Frequencies of Spectrum To Be Included	uded in Lease (MHz)	
Lower Frequency/Ban	dwidth Upper	Frequency/Bandwidth

Federal Communications Commission

	for Defined Geographic Area To Be Lease eographically-Licensed Services)	d
Call Sign		
1) Call Sign: <u>WQGD749</u>		
Geographic Area of Spectrum To Be Inc	cluded in Lease	
2) Defined Area to be Leased	3) Undefined Area to be Leased (Complete Schedule G)	4a) Population of Leased Area
	Schedule G # Attached:3	
5) Frequencies of Spectrum To Be Incl	uded in Lease (MHz)	
Spectrum Leased		
Lower Frequency/Band	dwidth Upper	Frequency/Bandwidth

Federal Communications Commission

	for Defined Geographic Area To Be Lease eographically-Licensed Services)	d
Call Sign		
1) Call Sign: <u>wqqp759</u>		
Geographic Area of Spectrum To Be Inc	cluded in Lease	
2) Defined Area to be Leased	3) Undefined Area to be Leased (Complete Schedule G)	4a) Population of Leased Area
	Schedule G # Attached:4	
5) Frequencies of Spectrum To Be Incl	uded in Lease (MHz)	
Spectrum Leased		
Lower Frequency/Band	dwidth	Frequency/Bandwidth

Federal Communications Commission

all Sign	ographically-Licensed Services)	
Call Sign: wqqp769		
ographic Area of Spectrum To Be Inc	uded in Lease	
2) Defined Area to be Leased	3) Undefined Area to be Leased (Complete Schedule G)	4a) Population of Leased Area
	Schedule G # Attached:5	
Frequencies of Spectrum To Be Inclu	ded in Lease (MHz)	
ectrum Leased		
Lower Frequency/Band	width Upper	Frequency/Bandwidth

Federal Communications Commission

	for Defined Geographic Area To Be Leased eographically-Licensed Services)	i
Call Sign		
1) Call Sign: <u>WQGD769</u>		
Geographic Area of Spectrum To Be In	cluded in Lease	
2) Defined Area to be Leased	3) Undefined Area to be Leased (Complete Schedule G)	4a) Population of Leased Area
	Schedule G # Attached:6	
5) Frequencies of Spectrum To Be Incl	uded in Lease (MHz)	
Spectrum Leased		
Lower Frequency/Band	dwidth Upper	Frequency/Bandwidth
•	dwidth Upper	Frequency/Bandwidth

Federal Communications Commission

Defined Geographic Area To Be Leased	i
graphicany-Licensed Services)	
ded in Lease	
3) Undefined Area to be Leased (Complete Schedule G)	4a) Population of Leased Area
Schedule G # Attached:7	
ed in Lease (MHz)	
idth Upper	Frequency/Bandwidth
	ded in Lease 3) Undefined Area to be Leased (Complete Schedule G) Schedule G # Attached:7

Federal Communications Commission

	or Defined Geographic Area To Be Leased cographically-Licensed Services)	I
Call Sign		
1) Call Sign: <u>wqgg892</u>		
eographic Area of Spectrum To Be Inc	luded in Lease	
2) Defined Area to be Leased	3) Undefined Area to be Leased (Complete Schedule G)	4a) Population of Leased Area
	Schedule G # Attached:8	
Frequencies of Spectrum To Be Inclu	ided in Lease (MHz)	
pectrum Leased		
Lower Frequency/Band	width Upper	Frequency/Bandwidth

Federal Communications Commission

	for Defined Geographic Area To Be Leased eographically-Licensed Services)	d
all Sign		
Call Sign: <u>wqqv773</u>		
eographic Area of Spectrum To Be In	cluded in Lease	
2) Defined Area to be Leased	3) Undefined Area to be Leased (Complete Schedule G)	4a) Population of Leased Area
	Schedule G # Attached:9	
Frequencies of Spectrum To Be Included	uded in Lease (MHz)	
Lower Frequency/Ban	dwidth Upper	Frequency/Bandwidth

Federal Communications Commission

(Ge	for Defined Geographic Area To Be Leased eographically-Licensed Services)	•
Call Sign		
I) Call Sign: <u>wqiz371</u>		
eographic Area of Spectrum To Be Inc	luded in Lease	
2) Defined Area to be Leased	3) Undefined Area to be Leased (Complete Schedule G)	4a) Population of Leased Area
	Schedule G # Attached:10	
Frequencies of Spectrum To Be Incl	uded in Lease (MHz)	
pectrum Leased		
Lower Frequency/Band	lwidth Upper	Frequency/Bandwidth

Federal Communications Commission

(Ge	for Defined Geographic Area To Be Leased eographically-Licensed Services)	1
all Sign		
) Call Sign: <u>wqiz371</u>		
eographic Area of Spectrum To Be Inc	luded in Lease	
2) Defined Area to be Leased	3) Undefined Area to be Leased (Complete Schedule G)	4a) Population of Leased Area
	Schedule G # Attached:11	
Frequencies of Spectrum To Be Incluent	uded in Lease (MHz)	
Lower Frequency/Band	hwidth	Frequency/Bandwidth
Lower Frequency/Band	Оррег	Frequency/Bandwidth

Federal Communications Commission

	or Defined Geographic Area To Be Leased ographically-Licensed Services)	
1) Call Sign: <u>WQIZ493</u>		
eographic Area of Spectrum To Be Incl	uded in Lease	
2) Defined Area to be Leased	3) Undefined Area to be Leased (Complete Schedule G)	4a) Population of Leased Area
	Schedule G # Attached:12	
Frequencies of Spectrum To Be Inclue	ded in Lease (MHz)	
Lower Frequency/Bandy	width Upper	Frequency/Bandwidth

Federal Communications Commission

	ographically-Licensed Services)	
Call Sign		
1) Call Sign: <u>wqiz511</u>		
Seographic Area of Spectrum To Be Incl	uded in Lease	
2) Defined Area to be Leased	3) Undefined Area to be Leased (Complete Schedule G)	4a) Population of Leased Area
	Schedule G # Attached:13	
) Frequencies of Spectrum To Be Include	ded in Lease (MHz)	
Spectrum Leased		
Lower Frequency/Bandv	vidth Upper	Frequency/Bandwidth

Federal Communications Commission

	or Defined Geographic Area To Be Leased ographically-Licensed Services)	i
Call Sign		
) Call Sign: <u>wqiz617</u>		
eographic Area of Spectrum To Be Inc	luded in Lease	
2) Defined Area to be Leased	3) Undefined Area to be Leased (Complete Schedule G)	4a) Population of Leased Area
	Schedule G # Attached:14	
Frequencies of Spectrum To Be Inclu	uded in Lease (MHz)	
pectrum Leased		
Lower Frequency/Band	width Upper	Frequency/Bandwidth

Federal Communications Commission

(G	for Defined Geographic Area To Be Lease eographically-Licensed Services)	•
Call Sign		
) Call Sign: <u>WQIZ617</u>		
eographic Area of Spectrum To Be Inc	cluded in Lease	
2) Defined Area to be Leased	3) Undefined Area to be Leased (Complete Schedule G)	4a) Population of Leased Area
	Schedule G # Attached:15	
Frequencies of Spectrum To Be Incl	uded in Lease (MHz)	
pectrum Leased		
Lower Frequency/Band	lwidth Upper	Frequency/Bandwidth

Federal Communications Commission

		·
	or Defined Geographic Area To Be Leased ographically-Licensed Services)	1
	eographically-Licensed Services)	
all Sign		
) Call Sign: <u>wqız618</u>		
eographic Area of Spectrum To Be Inc	luded in Lease	
2) Defined Area to be Leased	3) Undefined Area to be Leased (Complete Schedule G)	4a) Population of Leased Area
	Schedule G # Attached:16	
Frequencies of Spectrum To Be Inclu	ided in Lease (MHz)	
ectrum Leased		
Lower Frequency/Band	width	Frequency/Bandwidth

Federal Communications Commission

	eographically-Licensed Services)	
all Sign		
) Call Sign: <u>wqız618</u>		
eographic Area of Spectrum To Be Inc	luded in Lease	
2) Defined Area to be Leased	3) Undefined Area to be Leased (Complete Schedule G)	4a) Population of Leased Area
	Schedule G # Attached:17	
Frequencies of Spectrum To Be Included	uded in Lease (MHz)	
Lower Frequency/Band	Width	Frequency/Bandwidth

F	CC	60	8
S	chec	lule	G

Approved by OMB 3060-1058 See 608 Main Form Instructions for public burden estimate

Mullibel.	Number:	1	
-----------	---------	---	--

Schedule for Leases that Involve an Undefined Geographic Area

For each undefined geographic area, complete up to 300 Latitude/Longitude combinations for every 3 degrees azimuth, using NAD83 Datum.

Latitude (DD-MM-SS.S-D)

1	37-18-24.8 N	077-20-56.0 W
2	37-18-25.7 N	077-20-42.1 W
3	37-18-16.5 N	077-20-39.5 W
4	37-18-05.9 N	077-20-40.3 W
5	37-18-05.3 N	077-20-48.4 W
6	37-18-11.7 N	077-20-55.7 W
7	37-18-24.8 N	077-20-56.0 W

F	CC	60	8
S	chec	lule	G

Approved by OMB 3060-1058 See 608 Main Form Instructions for public burden estimate

Num	ber:	2	
ITMIII	NCI.	_	

Schedule for Leases that Involve an Undefined Geographic Area

For each undefined geographic area, complete up to 300 Latitude/Longitude combinations for every 3 degrees azimuth, using NAD83 Datum.

Latitude (DD-MM-SS.S-D)

1	45-05-13.0 N	123-23-26.1 W
2	45-05-12.7 N	123-22-40.1 W
3	45-04-55.2 N	123-22-38.7 W
4	45-04-55.6 N	123-23-28.0 W
5	45-05-13.0 N	123-23-26.1 W

FC	C	60	8
Sch	ed	ule	G

Approved by OMB 3060-1058 See 608 Main Form Instructions for public burden estimate

Number:	3
---------	---

Schedule for Leases that Involve an Undefined Geographic Area

For each undefined geographic area, complete up to 300 Latitude/Longitude combinations for every 3 degrees azimuth, using NAD83 Datum.

Latitude (DD-MM-SS.S-D)

1	34-40-11.1 N	079-43-15.3 W
2	34-40-30.9 N	079-43-11.2 W
3	34-40-28.8 N	079-42-56.7 W
4	34-40-08.9 N	079-43-01.1 W
5	34-40-11.1 N	079-43-15.3 W

F	C	C	6	0	8
S	ch	ed	u	le	G

Approved by OMB 3060-1058 See 608 Main Form Instructions for public burden estimate

Number:	4
---------	---

Schedule for Leases that Involve an Undefined Geographic Area

For each undefined geographic area, complete up to 300 Latitude/Longitude combinations for every 3 degrees azimuth, using NAD83 Datum.

Latitude (DD-MM-SS.S-D)

1	34-59-04.6 N	090-48-28.4 W
2	34-59-03.1 N	090-47-26.3 W
3	34-58-23.7 N	090-47-26.6 W
4	34-58-25.8 N	090-48-30.6 W
5	34-59-04.6 N	090-48-28.4 W

FC	C	60	8
Sch	ed	ule	G

Approved by OMB 3060-1058 See 608 Main Form Instructions for public burden estimate

Number:	5
---------	---

Schedule for Leases that Involve an Undefined Geographic Area

For each undefined geographic area, complete up to 300 Latitude/Longitude combinations for every 3 degrees azimuth, using NAD83 Datum.

Latitude (DD-MM-SS.S-D)

1	39-38-38.4 N	105-06-31.9 W
2	39-38-38.7 N	105-06-14.9 W
3	39-38-20.8 N	105-06-15.4 W
4	39-38-21.4 N	105-06-24.6 W
5	39-38-33.6 N	105-06-32.2 W
6	39-38-38.4 N	105-06-31.9 W

F	C	C	6	0	8
Sc	ch	ed	u	le	G

Approved by OMB 3060-1058 See 608 Main Form Instructions for public burden estimate

Number: 6

Schedule for Leases that Involve an Undefined Geographic Area

For each undefined geographic area, complete up to 300 Latitude/Longitude combinations for every 3 degrees azimuth, using NAD83 Datum.

Latitude (DD-MM-SS.S-D)

1	31-28-20.6 N	092-27-03.8 W
2	31-28-20.4 N	092-25-59.5 W
3	31-27-39.4 N	092-26-05.1 W
4	31-27-41.9 N	092-27-06.3 W
5	31-28-20.6 N	092-27-03.8 W

F	CC	60	8
S	ched	lule	G

Approved by OMB 3060-1058 See 608 Main Form Instructions for public burden estimate

Number:	7	
---------	---	--

Schedule for Leases that Involve an Undefined Geographic Area

For each undefined geographic area, complete up to 300 Latitude/Longitude combinations for every 3 degrees azimuth, using NAD83 Datum.

Latitude (DD-MM-SS.S-D)

1	32-43-10.6 N	109-43-27.1 W
2	32-42-58.5 N	109-43-19.9 W
3	32-42-53.7 N	109-43-31.8 W
4	32-42-59.2 N	109-43-34.9 W
5	32-43-03.3 N	109-43-34.9 W
6	32-43-10.6 N	109-43-27.1 W

F	C	C	6	0	8
S	ch	ed	u	le	G

Approved by OMB 3060-1058 See 608 Main Form Instructions for public burden estimate

Number:	8	
---------	---	--

Schedule for Leases that Involve an Undefined Geographic Area

For each undefined geographic area, complete up to 300 Latitude/Longitude combinations for every 3 degrees azimuth, using NAD83 Datum.

Latitude (DD-MM-SS.S-D)

1	41-26-18.6 N	073-28-18.5 W
2	41-26-19.8 N	073-27-51.5 W
3	41-26-02.2 N	073-27-50.9 W
4	41-26-00.4 N	073-28-06.5 W
5	41-26-18.6 N	073-28-18.5 W

F	CC	60	8
Sc	ched	lule	G

Approved by OMB 3060-1058 See 608 Main Form Instructions for public burden estimate

Number: 9	oer: 9
-----------	--------

Schedule for Leases that Involve an Undefined Geographic Area

For each undefined geographic area, complete up to 300 Latitude/Longitude combinations for every 3 degrees azimuth, using NAD83 Datum.

Latitude (DD-MM-SS.S-D)

1	40-46-13.4 N	080-42-25.5 W
2	40-46-19.4 N	080-42-28.9 W
3	40-46-26.9 N	080-42-23.0 W
4	40-46-28.2 N	080-42-17.8 W
5	40-46-24.8 N	080-42-06.9 W
6	40-46-18.7 N	080-42-03.9 W
7	40-46-15.2 N	080-42-13.6 W
8	40-46-14.5 N	080-42-16.6 W
9	40-46-13.4 N	080-42-25.5 W

F	CC	60	8
S	chec	lule	G

Approved by OMB 3060-1058 See 608 Main Form Instructions for public burden estimate

Number:	10	
---------	----	--

Schedule for Leases that Involve an Undefined Geographic Area

For each undefined geographic area, complete up to 300 Latitude/Longitude combinations for every 3 degrees azimuth, using NAD83 Datum.

Latitude (DD-MM-SS.S-D)

1	37-17-51.7 N	077-20-56.5 W
2	37-17-59.2 N	077-21-01.2 W
3	37-18-03.8 N	077-20-51.0 W
4	37-18-04.5 N	077-20-39.0 W
5	37-17-58.5 N	077-20-37.3 W
6	37-17-51.7 N	077-20-56.5 W

F	CC	60	8
S	ched	ule	G

Approved by OMB 3060-1058 See 608 Main Form Instructions for public burden estimate

Num	ber:	11	

Schedule for Leases that Involve an Undefined Geographic Area

For each undefined geographic area, complete up to 300 Latitude/Longitude combinations for every 3 degrees azimuth, using NAD83 Datum.

Latitude (DD-MM-SS.S-D)

1	37-18-24.8 N	077-20-56.0 W
2	37-18-25.7 N	077-20-42.1 W
3	37-18-16.5 N	077-20-39.5 W
4	37-18-05.9 N	077-20-40.3 W
5	37-18-05.3 N	077-20-48.4 W
6	37-18-11.7 N	077-20-55.7 W
7	37-18-24.8 N	077-20-56.0 W

FC	C	60	8
Sch	ed	ule	G

Approved by OMB 3060-1058 See 608 Main Form Instructions for public burden estimate

Number: 12	
------------	--

Schedule for Leases that Involve an Undefined Geographic Area

For each undefined geographic area, complete up to 300 Latitude/Longitude combinations for every 3 degrees azimuth, using NAD83 Datum.

Latitude (DD-MM-SS.S-D)

1	34-59-04.6 N	090-48-28.4 W
2	34-59-03.1 N	090-47-26.3 W
3	34-58-23.7 N	090-47-26.6 W
4	34-58-25.8 N	090-48-30.6 W
5	34-59-04.6 N	090-48-28.4 W

F	CC	60	8
S	chec	lule	G

Approved by OMB 3060-1058 See 608 Main Form Instructions for public burden estimate

Number:	13	

Schedule for Leases that Involve an Undefined Geographic Area

For each undefined geographic area, complete up to 300 Latitude/Longitude combinations for every 3 degrees azimuth, using NAD83 Datum.

Latitude (DD-MM-SS.S-D)

1	32-53-41.3 N	090-27-04.6 W
2	32-53-44.5 N	090-25-39.4 W
3	32-52-45.6 N	090-25-38.1 W
4	32-52-47.0 N	090-27-01.3 W
5	32-53-41.3 N	090-27-04.6 W
	02 30 41.0 N	000 ZF 04.0 W

F	CC	60	8
S	ched	lule	G

Approved by OMB 3060-1058 See 608 Main Form Instructions for public burden estimate

Number: 14	
------------	--

Schedule for Leases that Involve an Undefined Geographic Area

For each undefined geographic area, complete up to 300 Latitude/Longitude combinations for every 3 degrees azimuth, using NAD83 Datum.

Latitude (DD-MM-SS.S-D)

1	41-08-11.4 N	076-56-10.6 W
2	41-08-13.2 N	076-55-04.6 W
3	41-07-28.8 N	076-54-47.3 W
4	41-07-24.9 N	076-56-11.2 W
5	41-08-11.4 N	076-56-10.6 W
5	41-00-11.4 IN	076-36-10.6 W

F	CC	60	8
S	ched	lule	G

FEDERAL COMMUNICATIONS COMMISSION

Approved by OMB 3060-1058 See 608 Main Form Instructions for public burden estimate

Number:	15
---------	----

Schedule for Leases that Involve an Undefined Geographic Area

For each undefined geographic area, complete up to 300 Latitude/Longitude combinations for every 3 degrees azimuth, using NAD83 Datum.

Latitude (DD-MM-SS.S-D)

Longitude (DDD-MM-SS.S-D)

1	41-26-18.6 N	073-28-18.5 W
2	41-26-19.8 N	073-27-51.5 W
3	41-26-02.2 N	073-27-50.9 W
4	41-26-00.4 N	073-28-06.5 W
5	41-26-18.6 N	073-28-18.5 W
	· ·	

F	CC	60	8
S	chec	lule	G

FEDERAL COMMUNICATIONS COMMISSION

Approved by OMB 3060-1058 See 608 Main Form Instructions for public burden estimate

Number:	16	
HAIIINGI.		

Schedule for Leases that Involve an Undefined Geographic Area

For each undefined geographic area, complete up to 300 Latitude/Longitude combinations for every 3 degrees azimuth, using NAD83 Datum.

Latitude (DD-MM-SS.S-D)

Longitude (DDD-MM-SS.S-D)

1	39-23-07.6 N	075-09-51.9 W
2	39-23-15.7 N	075-09-29.3 W
3	39-22-58.0 N	075-09-18.1 W
4	39-22-55.9 N	075-09-23.1 W
5	39-22-55.1 N	075-09-44.0 W
6	39-23-07.6 N	075-09-51.9 W

F	CC	60	8
S	ched	lule	G

FEDERAL COMMUNICATIONS COMMISSION

Approved by OMB 3060-1058 See 608 Main Form Instructions for public burden estimate

Number:	17
---------	----

Schedule for Leases that Involve an Undefined Geographic Area

For each undefined geographic area, complete up to 300 Latitude/Longitude combinations for every 3 degrees azimuth, using NAD83 Datum.

Latitude (DD-MM-SS.S-D)

Longitude (DDD-MM-SS.S-D)

1	40-44-09.6 N	076-21-11.0 W
2	40-44-06.8 N	076-20-19.5 W
3	40-43-43.4 N	076-20-17.2 W
4	40-43-41.9 N	076-21-08.8 W
5	40-44-09.6 N	076-21-11.0 W

Attachment(s):

Туре	Description	Date Entered
0	Exhibit 3 - Site Information	01/04/2023
0	Exhibit 2 - Description of Licenses	01/04/2023
0	Exhibit 1 - Description of Transaction	01/04/2023

Reference Copy Only. Do Not Mail to the FCC as an Application.

Submitted: 01/22/2024 at 14:24:20

File Number: 0010867738

FCC 601

Main Form

FCC Application for Radio Service Authorization: Wireless Telecommunications Bureau Public Safety and Homeland Security Bureau

Approved by OMB

3060 - 0798

See instructions for public burden estimate

1)	Radio Service Code: 1a) Existing Radio Service Code:	
	AW	
Gen	eral Information	
2)	(Select only one) (AU) NE - New RO - Renewal Only AU - Administrative Update MD - Modification AM - Amendment CA - Cancellation of License RL - Registered Location/Link NT - Required Notifier EX - Requests for EX - Requests	
3a)	f this application is for a Demonstration License or a Special Temporary Authorization (STA), enter the code and atlach the required exhibit as described in the instructions. Otherwise enter 'N/A' (Not Applicable).	(N) <u>M S N/A</u>
3b)	If this application is for Special Temporary Authority due to an emergency situation, enter 'Y'; otherwise enter 'N'. Refer to Rule 1.915 for an explanation of situations considered to be an emergency.	(<u>)Y</u> es <u>N</u> o
4)	If this application is for an Amendment or Withdrawal, enter the file number of the pending application currently on file with the FCC.	File Number
5)	If this application is for a Modification, Renewal Only, Renewal/Modification, Cancellation of License, or Administrative Update, enter the call sign of the existing FCC license. If this is a request for Registered Location/Link, enter the FCC call sign assigned to the geographic license.	Call Sign WQGD759
6a)	If this application is for a New, Amendment, Renewal Only, or Renewal/Modification, enter the requested authorization expiration date (this item is optional).	MM DD
6b)	If this application is for a Renewal Only or Renewal/Modification and the license is a geographic area license, is the license used to provide service to customers (C), or is the license used for private business (internal) purposes or to meet the licensee's public interest/public safety communications needs (P)?	() <u>C</u> P
7) Is	this application "major" as defined in § 1.929 of the Commission's Rules when read in conjunction with the applicable radio service rules found in Parls 22 and 90 of the Commission's Rules? (NOTE: This question only applies to certain site-specific applications. See the instructions for applicability and full text of § 1.929).	(<u>)Y</u> es <u>N</u> o
8) .	Are attachments (other than associated schedules) being filed with this application?	(<u>)Y</u> es <u>N</u> o
	, Waivers, and Exemptions	
9) 1	s the Applicant exempt from FCC application fees?	(N) <u>Y</u> es <u>N</u> o
10)	Is the Applicant exempt from FCC regulatory fees?	(N <u>)Y</u> es <u>N</u> o
11)	Does this application include a request for a Waiver of the Commission's Rule(s)? If 'Yes', attach an exhibit providing rule number(s) and explaining circumstances.	(N) <u>Y</u> es <u>N</u> o
12)	Are the frequencies or parameters requested in this filing covered by grandfathered privileges, previously approved by waiver, or functionally integrated with an existing station?	(<u>)Y</u> es <u>N</u> o

Applicant Information										
13) FCC Registration Number (FRN):										
0003291192										
14) Applicant/Licensee Legal Entity Type: (Select Or ()Individual ()Unincorporated Association		ıst ()Gov	emi	nent Entity	/ ()Corpora	tion	(X)Limited	Liability	Company
()General Partnership ()Limited Partner	ship ()L	_imited	Liabilit	у Ра	ırtnership	()Consorti	um			
	. , ,			•		, ,				
() Other:									1 /	W N-
 If the Licensee name is being updated, is the up party and for which proper Commission appro 	val has no	ult from of been	the sa	ile (d ved	or transfer or proper	of control) of the notification not	provid	se(s) to ded?	() <u>Y</u> es <u>N</u> o
16) First Name (if individual):		MI:	Last N	lam	e:				Suffix	
17) Legal Entity Name (if other than individual):										
New Cingular Wireless PCS, LLC										
18) Attention To:										
National Regulatory Compliance										
19) P.O. Box:	And/Or	20)	Street	Add	ress:					
			208 S	Ak	ard St, 2	0 F				
21) City:						22) State:		23) Zip Coo	de:	
Dallas						тх		75202		
24) Telephone Number:				25	5) Fax:	l		l		
(855)699-7073										
(26) E-Mail Address:										
FCCMW@att.com										
27) Demographics (Optional)										
Race: ()American Indian or Alaska Native	Ethni		nie or I	otin	^		Gen	der:)Male		
()American indian of Alaska Native	- '	упіsраі	nic or L	.aum	U		'	jiviale		
()Asian	()Not Hi	ispanic	OF L	_atino		()Female		
)Black or African-American										
()Native Hawaiian or Other Pacific Islander										
()White										
eal Party in Interest										
28) Name of Real Party in Interest of Applicant (If dif Applicant):	ferent from			29) FCC Re	gistration Numbe	er (FRN	l) of Real Par	rty in Int	erest:
ontact Information (If different from the Applicant)) Check here if same as Applicant.										
30) First Name:		MI:			lame:					Suffix:
Jessica		J)un	k					
31) Company Name: AT&T Services, Inc.										
32) Attention To: NRC										
33) P.O. Box:	And	34) 5	Street A	\ddr	ess:					
	/Or	2	208 S /	Aka	rd S t, 20	F				
35) City: Dallas	-				36) State	:			p Code: 202	
38) Telephone Number: (855)699-7073				39)	Fax:					
40) E-Mail Address:										
FCCMW@att.com										

Re	gulatory Status	3												
4	1) This filing is fo	or authoriz	ation to provide	or use the f	ollowii	ng type(s) of	radio servic	e offering (e	nter all th	nat apply):				
(<u>)C</u> ommon Ca	arrier () <u>N</u> on-Comm	on Carrier	() <u>P</u> rivate, in	iternal comm	nunications	()	<u>Broadcast</u>	Services	() <u>B</u> and <u>N</u>	anager
Туј	pe of Radio Sei	rvice												
42	2) This filing is fo	or authoriz	ation to provide	the following	g type	(s) of radio s	ervice (choo	se all that a	pply):					
(<u>)F</u> ixed	(<u>)M</u> obile	(<u>)R</u> ad	liolocation	() <u>S</u> atellite (sound)	() <u>B</u> roadca	st Servi	ces	
43	3) Does the App	olicant prop	ose to provide s	ervice inter	conne	cted to the p	ublic telepho	ne network	?			{) <u>Y</u> es	<u>N</u> o
			(If any answer				nt explainin	g the circu	mstance	es. In pre	paring the	attachn	nent, ref	er to
44	4) Is the Applica	int a foreig	n government or	the represe	entativ	e of any fore	eign governn	nent?				() <u>Y</u> es	<u>N</u> o
43	5) Is the Applica	int an alier	or the represen	tative of an	alien?	,						() <u>Y</u> es	<u>N</u> o
46	6) Is the Applica	int a corpo	ration organized	under the l	aws o	f any foreign	government	?				{) <u>Y</u> es	<u>N</u> o
th			ration of which n a foreign govern							-		() <u>Y</u> e:	<u> М</u> о

wned	s the Applicant directly or indirectly controlled by any other corporation of which more than one-fourth of the capital stock () Yes No is of record or voted by aliens or their representatives, or by a foreign government or representative thereof, or by any ration organized under the laws of a foreign country?
48b) I	f the answer to 47 or 48a is 'Y' select one of the choices below.
	The Applicant is exempt from the provisions of Section 310(b).
	It is not necessary to file a petition for declaratory ruling if the Applicant includes in the attachment required by Item 47 or Item 48a a showing that the requested license(s) is exempt from the provisions of Section 310(b).
	The Applicant has received a declaratory ruling(s) approving its foreign ownership, and the application involves only the acquisition of additional spectrum for the provision of a wireless service in a geographic coverage area for which the Applicant has been previously authorized.
	If checked, include in the attachment required by Item 47 or Item 48a the citation(s) of the applicable declaratory ruling(s) by DA/FCC number, the FCC Record citation, if available, release date, and a statement that there has been no change in the foreign ownership of the Applicant since the issuance of its ruling.
	The Applicant: (i) has received a declaratory ruling(s) approving its foreign ownership, but is not able to make the certification specified immediately above; or (ii) is an "affiliate" of a Licensee or Lessee/Sublessee that received a declaratory ruling(s) under 47 CFR § 1.5000(a) and is relying on the affiliate's ruling for purposes of filing this application as permitted under the affiliate's ruling and 47 CFR § 1.5004(b)
	If checked, and if the Applicant received its declaratory ruling(s) on or after August 9, 2013, include in the attachment required by Item 47 or Item 48a the citation(s) of the Applicant's declaratory ruling(s) by DA/FCC number, the FCC Record citation, if available, release date, and a statement that the Applicant is in compliance with the terms and conditions of its ruling and with the Commission's Rules.
	If checked, and if the Applicant received its declaratory ruling(s) prior to August 9, 2013, include in the attachment required by Item 48a a copy of a petition for declaratory ruling filed contemporaneously with the Commission to extend the Applicant's existing ruling(s) to cover the same radio service(s) and geographic coverage area(s) involved in the application. Alternatively, the Applicant may request a new declaratory ruling pursuant to Section 1.5000(a) of the Commission's Rules, 47 CFR § 1.5000 (a). Petitions for declaratory ruling may be filed electronically on the Internet through the International Bureau Filing System (IBFS) (with a copy attached hereto).
	If checked, and if the Applicant is relying on an affiliate's ruling for purposes of filing this application, include in the attachment required by Item 47 or Item 48a the citation(s) of the applicable declaratory ruling(s) by DA/FCC number, the FCC Record citation, if available, release date, and a statement that the Applicant is in compliance with the terms and conditions of the named affiliate's ruling and with the Commission's Rules. The Applicant must also include a certification of compliance signed by the named affiliate or other qualified entity as specified in 47 CFR § 1.5004(b). See Main Form Instructions for Items 47 or 48a, as applicable.
	The Applicant has not received a declaratory ruling approving its foreign ownership and is requesting a declaratory ruling under 47 CFR § 1.5004(b) in a petition filed contemporaneously with the Commission.
	If checked, include in the attachment required by Item 47 or 48a a copy of the petition for declaratory ruling filed contemporaneously with the Commission pursuant to 47 CFR § 1.5004(b). Petitions for declaratory ruling may be filed electronically on the Internet through the International Bureau Filing System (IBFS) (with a copy attached hereto).

Basic Qualification Questions			
49) Has the Applicant or any party to this application had any FCC station authorization, license or construction permit revoked or had any application for an initial, modification or renewal of FCC station authorization, license, or construction permit denied by the Commission?	on () <u>Y</u> es	<u>N</u> o
50) Has the Applicant or any party to this application, or any party directly or indirectly controlling the Applicant, ever been convicted of a felony by any state or federal court?	(<u>)Y</u> es	<u>N</u> o
51) Has any court finally adjudged the Applicant or any party directly or indirectly controlling the Applicant guilty of unlawfully monopolizing or attempting unlawfully to monopolize radio communication, directly or indirectly, through control of manufacture or sale of radio apparatus, exclusive traffic arrangement, or any other means or unfair methods of competition?	() <u>Y</u> es	<u>N</u> o
Note: If the answer to any of 49-51 is 'Y', attach an exhibit explaining the circumstances.			
Aeronautical Advisory Station (Unicom) Certification 52) () I certify that the station will be located on property of the airport to be served, and, in cases where the airport does not be tower, RCO, or FAA flight service station, that I have notified the owner of the airport and all aviation service organizations located within ten days prior to application.			
Broadband Radio Service and Educational Broadband Service Cable Cross-Ownership 53a) Will the requested facilities be used to provide multichannel video programming service?) Y es	No
	(7—	
53b) If the answer to question 53a is "Y", does the Applicant operate, control or have an attributable interest (as defined in 47 CFR § 27.1202) in a cable television system whose franchise area is located within the geographic service area of the requested facilities?	(<u>)Y</u> es	<u>N</u> O
Note: If the answer to question 53b is 'Y', attach an exhibit explaining how the Applicant complies with 47 CFR § 27.1202 or justifying a waiver of that rule. If a waiver of the Commission Rule(s) is being requested, Item 11a must be answered 'Y'.			
Broadband Radio Service and Educational Broadband Service (Part 27)			
54) (For EBS only) Does the Applicant comply with the programming requirements contained in 47 CFR § 27.1203?	() <u>Y</u> es	<u>N</u> o
Note: If the answer to item 54 is 'N', attach an exhibit explaining how the Applicant complies with 47 CFR § 27.1203 of the Commission's Rules or justifying a waiver of that rule. If a waiver of the Commission Rule(s) is being requested, Item 11a must answered 'Y'.	be		
55) (For BRS and EBS) Does the Applicant comply with 47 CFR §§ 27.50, 27.55, and 27.1221?	() <u>Y</u> es	<u>N</u> o
Note: If the answer to item 55 is 'N', attach an exhibit justifying a waiver of that rule(s). If a waiver of the Commission Rule(s) is being requested, Item 11a must be answered 'Y'.	>		
For Applicants Who Participated in an Auction			
56) Is the Applicant a qualifying rural wireless partnership or a member of a qualifying rural wireless partnership?	() <u>Y</u> es	<u>N</u> o
Note: If the answer to item 56 is 'Y', attach an exhibit listing all mombers of the qualifying rural wireless partnership, including the FRN numbers.	:heir		
For Renewal Applicants			
_57) Operation/Performance Requirement Certification			
[For a site-based license]: Applicant certifies that it is continuing to operate consistent with its most recently filed construction notification (or most recent authorization, if no construction notification was required).	()	<u>Y</u> es <u>N</u> o	
[For a geographic license, commercial service - licensee in its initial license term with an interim performance requirement]: Applicant certifies that it has met its interim performance requirement, that over the portion of the license term	()	<u>Y</u> es <u>N</u> o	
following the interim performance requirement, it continues to use its facilities to provide at least the level of service required by its interim performance requirement, it has met its final performance requirement, and it continues to use its facilities to provide at least the level of service required by its final performance requirement through the end of the license term.			
For a geographic license, commercial service - licensee in its initial license term with no interim performance requirement]: Applicant certifies that it has met its final performance requirement and it continues to use its facilities to provide at least the level of service required by its final performance requirement through the end of the license term. [Note: licensee must provide a showing demonstrating that the final performance requirement has been met, either separately in a timely application for notification of completion of construction, or as part of its renewal application, depending on the radio service.]	()	<u>Y</u> es <u>N</u> o	
[For a geographic license, commercial service - licensee in any subsequent term]: Applicant certifies that it continues to use its facilities to provide at least the level of service required by its final performance requirement through the end of any subsequent license terms.	()	Yes No	
[For a geographic license, private systems - licensee in its initial license term with an interim performance requirement]: Applicant certifies that it has met its interim performance requirement, that over the portion of the license term following the interim performance requirement, it continues to use its facilities to further its private business or public interest/public safety communications needs at or above the level required to meet its interim performance requirement, it has met its final performance requirement, and it continues to use its facilities to provide at least the level of operation required by its final performance requirement through the end of the license term.	()	<u>Y</u> es <u>N</u> o	
For a geographic license, private systems - licensee in its initial license term with no interim performance requirement]: Applicant certifies that it has met its final performance requirement, it continues to use its facilities to further its private business or public interest/public safefy communications needs, and it continues to use its facilities to provide at least the level of operation required by its final performance requirement through the end of the license term. [Note: licensee must provide a showing demonstrating that the final performance requirement has been met, either separately in a timely application for notification of completion of construction, or as part of its renewal application, depending on the radio service.]	()	<u>Y</u> es <u>N</u> o	

For a geographic license, private systems - licensee in any subsequent term]: Applicant certifies that it continues to use s facilities to further its private business or public interest/public safety communications needs at or above the level required to neet its final performance requirement through the end of any subsequent license terms.	() <u>Y</u> es <u>N</u> o
For a partitioned or disaggregated license without a performance requirement, for the first renewal application filed fter effective date of the rules]: Applicant certifies that the partitioned and/or disaggregated license that is the subject of this enewal application has no separate performance requirement and that this is the first renewal of this license filed subsequent to be effective date of the rules.	() <u>Y</u> es <u>N</u> o
For a partitioned or disaggregated license without a performance requirement, for any subsequent renewal filings]: pplicant certifies that it continues to use its facilities to provide service or to further the applicant's private business or public nterest/public safety needs.	() <u>Y</u> es <u>N</u> o
discontinuance of Service Certification	
58) Applicant certifies that no permanent discontinuance of service or operation, as applicable, occurred during its current license term.	() <u>Y</u> es <u>N</u> o
Note: If the response to either item 57 or item 58 is 'N', attach an exhibit that demonstrates that over the course of the license term, the Applicant provided and continues to provide service to the public, or operated and continues to operate the license to meet the Applicant's private business or public interest/public safety communications needs. This exhibit must include a detailed description of the Applicant's provision of service or, when allowed under the relevant service rules or pursuant to waiver, use of the spectrum for private business or public interest/public safety communications needs, during the entire license period and address, as applicable: 1) the level and quality of service provided by the applicant (e.g., the population served, the area served, the number of subscribers, the services offered); (2) the date service commenced, whether service was ever interrupted, and the duration of any interruption or outage; (3) the extent to which service is provided to rural areas; (4) the extent to which service is provided to qualifying tribal land as defined in 47 CFR § 1.2110(e)(3)(i); and (5) any other factors associated with the level of service to the public. The licensee may note in its exhibit: 1) any grant(s) of waiver or extension of a performance deadline or license renewal subject to meeting a performance requirement; or 2) if the final performance deadline and/or expiration date for the license accelerated because the licensee did not meet an interim performance requirement.	
egulatory Compliance Certification [same for all]	() <u>Y</u> es <u>N</u> o
tegulatory Compliance Certification [same for all] 59) Applicant certifies that it has substantially complied with all applicable FCC rules, policies, and the Communications Act of 1934, as amended.	

General Certification Statements

- 1) The Applicant waives any claim to the use of any particular frequency or of the electromagnetic spectrum as against the regulatory power of the United States because of the previous use of the same, whether by license or otherwise, and requests an authorization in accordance with this application.
- 2) The Applicant certifies that grant of this application would not cause the Applicant to be in violation of any pertinent cross-ownership or attribution rules.*

 *If the Applicant has sought a waiver of any such rule in connection with this application, it may make this certification subject to the outcome of the waiver request.
- 3) The Applicant certifies that all statements made in this application and in the exhibits, attachments, or documents incorporated by reference are material, are part of this application, and are true, complete, correct, and made in good faith.
- 4) The Applicant certifies that neither the Applicant nor any other party to the application is subject to a denial of Federal benefits pursuant to § 5301 of the Anti-Drug Abuse Act of 1988, 21 U.S.C. § 862, because of a conviction for possession or distribution of a controlled substance. This certification does not apply to applications filed in services exempted under § 1.2002(c) of the rules, 47 CFR § 1.2002(c). See 47 CFR § 1.2002(b) for the definition of "party to the" application" as used in this certification.
- 5) The Applicant certifies that it either (1) has current required ownership data on file with the Commission, (2) is filing updated ownership data simultaneously with this application, or (3) is not required to file ownership data under the Commission's Rules.
- 6) The Applicant certifies that the facilities, operations, and transmitters for which this authorization is hereby requested are either: (1) categorically excluded from routine environmental evaluation for RF exposure as set forth in 47 CFR § 1.1307(b); or, (2) have been found not to cause human exposure to levels of radiofrequency radiation in excess of the limits specified in 47 CFR §§ 1.1310 and 2.1093; or, (3) are the subject of one or more Environmental Assessments filed with the Commission.
- 7) The Applicant certifies that it has reviewed the appropriate Commission Rules defining eligibility to hold the requested license(s) and is eligible to hold the requested license(s).
- 8) The Applicant certifies that it is not in default on any payment for Commission licenses and that it is not delinquent on any non-tax debt owed to any federal agency.
- The Applicant certifies that the Applicant and all of the related individuals and entities required to be disclosed on this application and FCC Form 602 (FCC Ownership Disclosure Information for the Wireless Telecommunications Services) are not person(s) who have been, for reasons of national security, barred by any agency of the Federal Government from bidding on a contract, participating in an auction, or receiving a grant. This certification applies only to applications for licenses for spectrum that is required by Sections 6103, 6401-6403 of the Middle Class Tax Relief and Job Creation Act of 2012, codified at 47 U.S.C. §§ 309, 1413, 1451-1452, to be assigned by a system of competitive bidding under 47 U.S.C. § 309(j).

Signature 60) Typed or Printed Name of Party Authorized to Sign

First Name:	MI:	Last Name:		Suffix:					
Jessica		Dunk							
61) Title: Assistant Secretary - Compliance									
Signature:			62) Date:						
Jessica Dunk			01/22/20)24					

FAILURE TO SIGN THIS APPLICATION MAY RESULT IN DISMISSAL OF THE APPLICATION AND FORFEITURE OF ANY FEES PAID.

Upon grant of this license application, the Licensee may be subject to certain construction or coverage requirements. Failure to meet the construction or coverage requirements will result in termination of the license. Consult appropriate FCC regulations to determine the construction or coverage requirements that apply to the type of license requested in this application.

WILLFUL FALSE STATEMENTS MADE ON THIS FORM OR ANY ATTACHMENTS ARE PUNISHABLE BY FINE AND/OR IMPRISONMENT (U.S. Code, Title 18, § 1001) AND/OR REVOCATION OF ANY STATION LICENSE OR CONSTRUCTION PERMIT (U.S. Code, Title 47, § 312(a)(1)), AND/OR FORFEITURE (U.S. Code, Title 47, § 503).

REFERENCE COPY

This is not an official FCC license. It is a record of public information contained in the FCC's licensing database on the date that this reference copy was generated. In cases where FCC rules require the presentation, posting, or display of an FCC license, this document may not be used in place of an official FCC license.



Federal Communications Commission Wireless Telecommunications Bureau

RADIO STATION AUTHORIZATION

LICENSEE: NEW CINGULAR WIRELESS PCS, LLC

ATTN: NATIONAL REGULATORY COMPLIANCE NEW CINGULAR WIRELESS PCS, LLC 208 S AKARD ST, 20F DALLAS, TX 75202

Call Sigu WQQQ237	File Number
	Service Broadband
011 100	Dividolaki

FCC Registration Number (FRN): 0003291192

Grant Date 04-11-2017	Effective Date 01-24-2024	Expiration Date 04-28-2027	Priut Date
Market Number BTA314	40000	el Block F	Sub-Market Designator 2
	Market Nashvil		
st Build-out Date	2nd Build-out Date	3rd Build-out Date	4th Build-out Date

Waivers/Conditions:

This authorization is subject to the condition that, in the event that systems using the same frequencies as granted herein are authorized in an adjacent foreign territory (Canada/United States), future coordination of any base station transmitters within 72 km (45 miles) of the United States/Canada border shall be required to eliminate any harmful interference to operations in the adjacent foreign territory and to ensure continuance of equal access to the frequencies by both countries.

This authorization is conditioned upon the full and timely payment of all monies due pursuant to Sections 1.2110 and 24.716 of the Conumission's Rules and the terms of the Conumission's installment plan as set forth in the Note and Security Agreement executed by the licensee. Failure to comply with this condition will result in the automatic cancellation of this authorization.

Conditions:

Pursuant to §309(h) of the Communications Act of 1934, as amended, 47 U.S.C. §309(h), this license is subject to the following conditions: This license shall not vest in the licensee any right to operate the station nor any right in the use of the frequencies designated in the license beyond the term thereof nor in any other manner than authorized herein. Neither the license nor the right granted thereunder shall be assigned or otherwise transferred in violation of the Communications Act of 1934, as amended. See 47 U.S.C. § 310(d). This license is subject in terms to the right of use or control conferred by §706 of the Communications Act of 1934, as amended. See 47 U.S.C. §606.

This license may not authorize operation throughout the entire geographic area or spectrum identified on the hardcopy version. To view the specific geographic area and spectrum authorized by this license, refer to the Spectrum and Market Area information under the Market Tab of the license record in the Universal Licensing System (ULS). To view the license record, go to the ULS homepage at http://wireless.fcc.gov/uls/index.htm?job=home and select "License Search". Follow the instructions on how to search for license information.

Licensee Name: NEW CINGULAR WIRELESS PCS, LLC

Call Sign: WQQQ237 File Number: Print Date:

700 MHz Relicensed Area Information:

Market Name Buildout Deadline Buildout Notification Status

Reference Copy Only. Do Not Mail to the FCC as an Application.

Submitted: 01/13/2023 at 18:08:22

File Number: 0010369386

FCC 601

Main Form

FCC Application for Radio Service Authorization: Wireless Telecommunications Bureau Public Safety and Homeland Security Bureau

Approved by OMB

3060 - 0798

See instructions for public burden estimate

1) Radio Service Code:	1a) Existing Radio Service Code:		F
cw			
General Information			
2) (Select only one) (AU) NE - New RO - Renewal Only MD - Modification RM - Renewal/Modification of	AU - Administrative Update ication WD - Withdrawal of Application License RL - Registered Location/Link	NT - Required Notifi EX - Requests for E	
3a) If this application is for a Demonstration License attach the required exhibit as described in the			(N) <u>MSN/A</u>
3b) If this application is for Special Temporary Aut Refer to Rule 1.915 for an explanation of situa		Y'; otherwise enter 'N'.	(<u>)Y</u> es <u>N</u> o
 If this application is for an Amendment or With currently on file with the FCC. 	ndrawal, enter the file number of the pending	application	File Number
5) If this application is for a Modification, Renewa or Administrative Update, enter the call sign o If this is a request for Registered Location/Link	f the existing FCC license.		Call Sign WQQQ237
6a) If this application is for a New, Amendment, R authorization expiration date (this item is option)		the requested	MM DD
6b) If this application is for a Renewal Only or Rer is the license used to provide service to custo purposes or to meet the licensee's public inter	mers (C), or is the license used for private bu	ısiness (internal)	(<u>)C P</u>
7) Is this application "major" as defined in § 1.929 of radio service rules found in Parls 22 and 90 certain site-specific applications. See the instr	of the Commission's Rules? (NOTE: This q	uestion only applies to	(<u>)Y</u> es <u>N</u> o
Are attachments (other than associated schedule)	lles) being filed with this application?		(<u>)Y</u> es <u>N</u> o
Fees, Waivers, and Exemptions			
9) Is the Applicant exempt from FCC application for	ees?		(N) <u>Y</u> es <u>N</u> o
10) Is the Applicant exempt from FCC regulatory for	ees?		(N <u>)Y</u> es <u>N</u> o
11) Does this application include a request for a W Rule(s)? If 'Yes', attach an exhibit providing r circumstances.	ule number(s) and explaining		(N) <u>Y</u> es <u>N</u> o
12) Are the frequencies or parameters requested in previously approved by waiver, or functionally		les,	(<u>)Y</u> es <u>N</u> o

Applicant Information										
13) FCC Registration Number (FRN):										
0003291192										
14) Applicant/Licensee Legal Entity Type: (Select One) ()Individual ()Unincorporated Association		st ()Gov	emi	nent Entity	()Corpore	ation	(X)Limited	Liability	Company
()General Partnership ()Limited Partnersh	ip ()L	imited	Liability	у Ра	ırtnership	()Consort	ium			
				•	·	, ,				
() Other:					4 6				1 /	Waa Na
 If the Licensee name is being updated, is the updated party and for which proper Commission approva 	ate a resu al has no	ılt from t been	the sa receiv	le (d red	or transfer or proper	of control) of the notification not	e licens : provid	se(s) to ded?	(<u>)Y</u> es <u>N</u> o
16) First Name (if individual):	1	MI:	Last N	lam	e:				Suffix	:
17) Legal Entity Name (if other than individual):										
NEW CINGULAR WIRELESS PCS, LLC										
18) Attention To:										
FCC Group										
19) P.O. Box:	And/Or	20)	Street /	Add	ress:					
			208 S .	. Al	card St. 2	:0F				
21) City:						22) State:		23) Zip Coo	de:	
Dallas						TX		75202		
24) Telephone Number:				25	5) Fax:			<u> </u>		
(855)699-7073					(214)74	6-6410				
26) E-Mail Address:					• •					
FCCMW@att.com										
27) Demographics (Optional)										
Race:	Ethnic						Gen			
()American Indian or Alaska Native)Hispar	nic or L	.atin	0		()Male		
()Asian	())Not Hi	ispanic	огl	_atino		()Female		
()Black or African-American										
()Native Hawaiian or Other Pacific Islander										
()White										
eal Party in Interest										
28) Name of Real Party in Interest of Applicant (If differ Applicant):	rent from			29) FCC Reg	jistration Numb	er (FRN	l) of Real Par	rty in Int	erest:
ontact Information (If different from the Applicant)) Check here if same as Applicant.										
30) First Name:		MI:	La	st N	Name:					Suffix:
Cecil		J	N N	/lati	new					
31) Company Name: AT&T Services, Inc.										
32) Attention To:										
FCC Group										
33) P.O. Box:	And		Street A							
	/Or	2	บช S	AK	ard St. 20					
35) City: Dallas					36) State:				p Code: 202	
38) Telephone Number: (855)699-7073				39)	Fax: (214)740	6-6410				
40) E-Mail Address: FCCMW@att.com					-					

R	Regulatory Status										
Γ	41) This filing is for au	ithorization to provide	or use the follow	ving type(s) of ra	dio service	offering (enter al	l that apply):				
	() <u>C</u> ommon Carrier	r (<u>)N</u> on-Cornr	non Carrier () <u>P</u> rivate, inte	rnal comm	unications () <u>B</u> roadcast	Services	(Band M	anager
T	ype of Radio Service	•									
Γ	42) This filing is for au	uthorization to provide	e the following typ	oe(s) of radio ser	vice (choo:	se all that apply):					
	(<u>)F</u> ixed	(<u>)M</u> obile	(<u>)R</u>	adiolocation	() <u>S</u> atellite (sound) () <u>B</u> roadcas	st Servic	es	
Γ	43) Does the Applicar	nt propose to provide	service intercon	nected to the pub	lic telepho	ne network?			() <u>Y</u> es	<u>N</u> o
	alien Ownership Ques	, .	, .		explaining	g the circumstan	ces. In pre	paring the a	attachm	ent, refe	er to
Γ	44) Is the Applicant a	foreign government	or the representa	tive of any foreig	n governm	ent?			() <u>Y</u> es	<u>N</u> o
r	45) Is the Applicant ar	n alien or the represe	ntative of an alie	n?					() <u>Y</u> es	<u>N</u> o
ľ	46) Is the Applicant a	corporation organize	d under the laws	of any foreign go	overnment'	?			{) <u>Y</u> es	<u>N</u> o
l	47) Is the Applicant a their representatives, foreign country?	•					,		() <u>Y</u> es	<u>N</u> o

wned	s the Applicant directly or indirectly controlled by any other corporation of which more than one-fourth of the capital stock () Yes No is of record or voted by aliens or their representatives, or by a foreign government or representative thereof, or by any ration organized under the laws of a foreign country?
48b) I	f the answer to 47 or 48a is 'Y' select one of the choices below.
	The Applicant is exempt from the provisions of Section 310(b).
	It is not necessary to file a petition for declaratory ruling if the Applicant includes in the attachment required by Item 47 or Item 48a a showing that the requested license(s) is exempt from the provisions of Section 310(b).
	The Applicant has received a declaratory ruling(s) approving its foreign ownership, and the application involves only the acquisition of additional spectrum for the provision of a wireless service in a geographic coverage area for which the Applicant has been previously authorized.
	If checked, include in the attachment required by Item 47 or Item 48a the citation(s) of the applicable declaratory ruling(s) by DA/FCC number, the FCC Record citation, if available, release date, and a statement that there has been no change in the foreign ownership of the Applicant since the issuance of its ruling.
	The Applicant: (i) has received a declaratory ruling(s) approving its foreign ownership, but is not able to make the certification specified immediately above; or (ii) is an "affiliate" of a Licensee or Lessee/Sublessee that received a declaratory ruling(s) under 47 CFR § 1.5000(a) and is relying on the affiliate's ruling for purposes of filing this application as permitted under the affiliate's ruling and 47 CFR § 1.5004(b)
	If checked, and if the Applicant received its declaratory ruling(s) on or after August 9, 2013, include in the attachment required by Item 47 or Item 48a the citation(s) of the Applicant's declaratory ruling(s) by DA/FCC number, the FCC Record citation, if available, release date, and a statement that the Applicant is in compliance with the terms and conditions of its ruling and with the Commission's Rules.
	If checked, and if the Applicant received its declaratory ruling(s) prior to August 9, 2013, include in the attachment required by Item 48a a copy of a petition for declaratory ruling filed contemporaneously with the Commission to extend the Applicant's existing ruling(s) to cover the same radio service(s) and geographic coverage area(s) involved in the application. Alternatively, the Applicant may request a new declaratory ruling pursuant to Section 1.5000(a) of the Commission's Rules, 47 CFR § 1.5000 (a). Petitions for declaratory ruling may be filed electronically on the Internet through the International Bureau Filing System (IBFS) (with a copy attached hereto).
	If checked, and if the Applicant is relying on an affiliate's ruling for purposes of filing this application, include in the attachment required by Item 47 or Item 48a the citation(s) of the applicable declaratory ruling(s) by DA/FCC number, the FCC Record citation, if available, release date, and a statement that the Applicant is in compliance with the terms and conditions of the named affiliate's ruling and with the Commission's Rules. The Applicant must also include a certification of compliance signed by the named affiliate or other qualified entity as specified in 47 CFR § 1.5004(b). See Main Form Instructions for Items 47 or 48a, as applicable.
	The Applicant has not received a declaratory ruling approving its foreign ownership and is requesting a declaratory ruling under 47 CFR § 1.5004(b) in a petition filed contemporaneously with the Commission.
	If checked, include in the attachment required by Item 47 or 48a a copy of the petition for declaratory ruling filed contemporaneously with the Commission pursuant to 47 CFR § 1.5004(b). Petitions for declaratory ruling may be filed electronically on the Internet through the International Bureau Filing System (IBFS) (with a copy attached hereto).

Basic Qualification Questions			
49) Has the Applicant or any party to this application had any FCC station authorization, license or construction permit revoked or had any application for an initial, modification or renewal of FCC station authorization, license, or construction permit denied by the Commission?	on () <u>Y</u> es	<u>N</u> o
50) Has the Applicant or any party to this application, or any party directly or indirectly controlling the Applicant, ever been convicted of a felony by any state or federal court?	(<u>)Y</u> es	<u>N</u> o
51) Has any court finally adjudged the Applicant or any party directly or indirectly controlling the Applicant guilty of unlawfully monopolizing or attempting unlawfully to monopolize radio communication, directly or indirectly, through control of manufacture or sale of radio apparatus, exclusive traffic arrangement, or any other means or unfair methods of competition?	() <u>Y</u> es	<u>N</u> o
Note: If the answer to any of 49-51 is 'Y', attach an exhibit explaining the circumstances.			
Aeronautical Advisory Station (Unicom) Certification 52) () I certify that the station will be located on property of the airport to be served, and, in cases where the airport does not be tower, RCO, or FAA flight service station, that I have notified the owner of the airport and all aviation service organizations located within ten days prior to application.			
Broadband Radio Service and Educational Broadband Service Cable Cross-Ownership 53a) Will the requested facilities be used to provide multichannel video programming service?) Y es	No
	(7—	
53b) If the answer to question 53a is "Y", does the Applicant operate, control or have an attributable interest (as defined in 47 CFR § 27.1202) in a cable television system whose franchise area is located within the geographic service area of the requested facilities?	(<u>)Y</u> es	<u>N</u> O
Note: If the answer to question 53b is 'Y', attach an exhibit explaining how the Applicant complies with 47 CFR § 27.1202 or justifying a waiver of that rule. If a waiver of the Commission Rule(s) is being requested, Item 11a must be answered 'Y'.			
Broadband Radio Service and Educational Broadband Service (Part 27)			
54) (For EBS only) Does the Applicant comply with the programming requirements contained in 47 CFR § 27.1203?	() <u>Y</u> es	<u>N</u> o
Note: If the answer to item 54 is 'N', attach an exhibit explaining how the Applicant complies with 47 CFR § 27.1203 of the Commission's Rules or justifying a waiver of that rule. If a waiver of the Commission Rule(s) is being requested, Item 11a must answered 'Y'.	be		
55) (For BRS and EBS) Does the Applicant comply with 47 CFR §§ 27.50, 27.55, and 27.1221?	() <u>Y</u> es	<u>N</u> o
Note: If the answer to item 55 is 'N', attach an exhibit justifying a waiver of that rule(s). If a waiver of the Commission Rule(s) is being requested, Item 11a must be answered 'Y'.	>		
For Applicants Who Participated in an Auction			
56) Is the Applicant a qualifying rural wireless partnership or a member of a qualifying rural wireless partnership?	() <u>Y</u> es	<u>N</u> o
Note: If the answer to item 56 is 'Y', attach an exhibit listing all mombers of the qualifying rural wireless partnership, including the FRN numbers.	:heir		
For Renewal Applicants			
_57) Operation/Performance Requirement Certification			
[For a site-based license]: Applicant certifies that it is continuing to operate consistent with its most recently filed construction notification (or most recent authorization, if no construction notification was required).	()	<u>Y</u> es <u>N</u> o	
[For a geographic license, commercial service - licensee in its initial license term with an interim performance requirement]: Applicant certifies that it has met its interim performance requirement, that over the portion of the license term	()	<u>Y</u> es <u>N</u> o	
following the interim performance requirement, it continues to use its facilities to provide at least the level of service required by its interim performance requirement, it has met its final performance requirement, and it continues to use its facilities to provide at least the level of service required by its final performance requirement through the end of the license term.			
For a geographic license, commercial service - licensee in its initial license term with no interim performance requirement]: Applicant certifies that it has met its final performance requirement and it continues to use its facilities to provide at least the level of service required by its final performance requirement through the end of the license term. [Note: licensee must provide a showing demonstrating that the final performance requirement has been met, either separately in a timely application for notification of completion of construction, or as part of its renewal application, depending on the radio service.]	()	<u>Y</u> es <u>N</u> o	
[For a geographic license, commercial service - licensee in any subsequent term]: Applicant certifies that it continues to use its facilities to provide at least the level of service required by its final performance requirement through the end of any subsequent license terms.	()	Yes No	
[For a geographic license, private systems - licensee in its initial license term with an interim performance requirement]: Applicant certifies that it has met its interim performance requirement, that over the portion of the license term following the interim performance requirement, it continues to use its facilities to further its private business or public interest/public safety communications needs at or above the level required to meet its interim performance requirement, it has met its final performance requirement, and it continues to use its facilities to provide at least the level of operation required by its final performance requirement through the end of the license term.	()	<u>Y</u> es <u>N</u> o	
For a geographic license, private systems - licensee in its initial license term with no interim performance requirement]: Applicant certifies that it has met its final performance requirement, it continues to use its facilities to further its private business or public interest/public safefy communications needs, and it continues to use its facilities to provide at least the level of operation required by its final performance requirement through the end of the license term. [Note: licensee must provide a showing demonstrating that the final performance requirement has been met, either separately in a timely application for notification of completion of construction, or as part of its renewal application, depending on the radio service.]	()	<u>Y</u> es <u>N</u> o	

For a geographic license, private systems - licensee in any subsequent term]: Applicant certifies that it continues to use s facilities to further its private business or public interest/public safety communications needs at or above the level required to neet its final performance requirement through the end of any subsequent license terms.	() <u>Y</u> es <u>N</u> o
For a partitioned or disaggregated license without a performance requirement, for the first renewal application filed fter effective date of the rules]: Applicant certifies that the partitioned and/or disaggregated license that is the subject of this enewal application has no separate performance requirement and that this is the first renewal of this license filed subsequent to be effective date of the rules.	() <u>Y</u> es <u>N</u> o
For a partitioned or disaggregated license without a performance requirement, for any subsequent renewal filings]: pplicant certifies that it continues to use its facilities to provide service or to further the applicant's private business or public nterest/public safety needs.	() <u>Y</u> es <u>N</u> o
discontinuance of Service Certification	
58) Applicant certifies that no permanent discontinuance of service or operation, as applicable, occurred during its current license term.	() <u>Y</u> es <u>N</u> o
Note: If the response to either item 57 or item 58 is 'N', attach an exhibit that demonstrates that over the course of the license term, the Applicant provided and continues to provide service to the public, or operated and continues to operate the license to meet the Applicant's private business or public interest/public safety communications needs. This exhibit must include a detailed description of the Applicant's provision of service or, when allowed under the relevant service rules or pursuant to waiver, use of the spectrum for private business or public interest/public safety communications needs, during the entire license period and address, as applicable: 1) the level and quality of service provided by the applicant (e.g., the population served, the area served, the number of subscribers, the services offered); (2) the date service commenced, whether service was ever interrupted, and the duration of any interruption or outage; (3) the extent to which service is provided to rural areas; (4) the extent to which service is provided to qualifying tribal land as defined in 47 CFR § 1.2110(e)(3)(i); and (5) any other factors associated with the level of service to the public. The licensee may note in its exhibit: 1) any grant(s) of waiver or extension of a performance deadline or license renewal subject to meeting a performance requirement; or 2) if the final performance deadline and/or expiration date for the license accelerated because the licensee did not meet an interim performance requirement.	
egulatory Compliance Certification [same for all]	() <u>Y</u> es <u>N</u> o
tegulatory Compliance Certification [same for all] 59) Applicant certifies that it has substantially complied with all applicable FCC rules, policies, and the Communications Act of 1934, as amended.	

General Certification Statements

- 1) The Applicant waives any claim to the use of any particular frequency or of the electromagnetic spectrum as against the regulatory power of the United States because of the previous use of the same, whether by license or otherwise, and requests an authorization in accordance with this application.
- 2) The Applicant certifies that grant of this application would not cause the Applicant to be in violation of any pertinent cross-ownership or attribution rules.*

 *If the Applicant has sought a waiver of any such rule in connection with this application, it may make this certification subject to the outcome of the waiver request.
- 3) The Applicant certifies that all statements made in this application and in the exhibits, attachments, or documents incorporated by reference are material, are part of this application, and are true, complete, correct, and made in good faith.
- 4) The Applicant certifies that neither the Applicant nor any other party to the application is subject to a denial of Federal benefits pursuant to § 5301 of the Anti-Drug Abuse Act of 1988, 21 U.S.C. § 862, because of a conviction for possession or distribution of a controlled substance. This certification does not apply to applications filed in services exempted under § 1.2002(c) of the rules, 47 CFR § 1.2002(c). See 47 CFR § 1.2002(b) for the definition of "party to the" application" as used in this certification.
- 5) The Applicant certifies that it either (1) has current required ownership data on file with the Commission, (2) is filing updated ownership data simultaneously with this application, or (3) is not required to file ownership data under the Commission's Rules.
- 6) The Applicant certifies that the facilities, operations, and transmitters for which this authorization is hereby requested are either: (1) categorically excluded from routine environmental evaluation for RF exposure as set forth in 47 CFR § 1.1307(b); or, (2) have been found not to cause human exposure to levels of radiofrequency radiation in excess of the limits specified in 47 CFR §§ 1.1310 and 2.1093; or, (3) are the subject of one or more Environmental Assessments filed with the Commission.
- 7) The Applicant certifies that it has reviewed the appropriate Commission Rules defining eligibility to hold the requested license(s) and is eligible to hold the requested license(s).
- 8) The Applicant certifies that it is not in default on any payment for Commission licenses and that it is not delinquent on any non-tax debt owed to any federal agency.
- The Applicant certifies that the Applicant and all of the related individuals and entities required to be disclosed on this application and FCC Form 602 (FCC Ownership Disclosure Information for the Wireless Telecommunications Services) are not person(s) who have been, for reasons of national security, barred by any agency of the Federal Government from bidding on a contract, participating in an auction, or receiving a grant. This certification applies only to applications for licenses for spectrum that is required by Sections 6103, 6401-6403 of the Middle Class Tax Relief and Job Creation Act of 2012, codified at 47 U.S.C. §§ 309, 1413, 1451-1452, to be assigned by a system of competitive bidding under 47 U.S.C. § 309(j).

Signature

60)Typed or Printed Name of Party Authorized to Sign First Name: MI: Last Name: Suffix: Cecil Mathew 61) Title: **Assistant Secretary - Compliance** Signature: 62) Date: Cecil 01/13/2023 Mathew FAILURE TO SIGN THIS APPLICATION MAY RESULT IN DISMISSAL OF THE APPLICATION AND FORFEITURE OF ANY FEES PAID. Upon grant of this license application, the Licensee may be subject to certain construction or coverage requirements. Failure to meet the construction or coverage requirements will result in termination of the license. Consult appropriate FCC regulations to determine the construction or coverage requirements that apply to the type of license requested in this application.

WILLFUL FALSE STATEMENTS MADE ON THIS FORM OR ANY ATTACHMENTS ARE PUNISHABLE BY FINE AND/OR IMPRISONMENT (U.S. Code, Title 18, § 1001) AND/OR REVOCATION OF ANY STATION LICENSE OR CONSTRUCTION PERMIT (U.S. Code, Title 47, § 312(a)(1)), AND/OR FORFEITURE (U.S. Code, Title 47, § 503).

Reference Copy Only. Do Not Mail to the FCC as an Application.

Submitted: 01/23/2024 at 17:43:02

File Number: 0010873886

FCC 601

FCC Application for Radio Service Authorization: Wireless Telecommunications Bureau Main Form **Public Safety and Homeland Security Bureau**

Approved by OMB

3060 - 0798

See instructions for public burden estimate

1)	Radio Service Code:	1a) Existing Radio Service Code:				
	cw					
	eral Information					
2)	(Select only one) (AU) NE - New RO - Renewal Only AU - Administrative Update NT - Required Notifications MD - Modification RM - Renewal/Modification WD - Withdrawal of Application EX - Requests for Extension of Time AM - Amendment CA - Cancellation of License RL - Registered Location/Link					
3a)	f this application is for a Demonstration License of attach the required exhibit as described in the in			(N) <u>MSN/A</u>		
3b)	If this application is for Special Temporary Author Refer to Rule 1.915 for an explanation of situation		otherwise enter 'N'.	(<u>)Y</u> es <u>N</u> o		
4)) If this application is for an Amendment or Withdrawal, enter the file number of the pending application currently on file with the FCC.					
5)	If this application is for a Modification, Renewal or Administrative Update, enter the call sign of the lifthis is a request for Registered Location/Link, to	he existing FCC license.		Call Sign WQQQ237		
6a)	If this application is for a New, Amendment, Ren authorization expiration date (this item is optional)		requested	MM DD		
6b)	If this application is for a Renewal Only or Renew is the license used to provide service to custome purposes or to meet the licensee's public interes	ers (C), or is the license used for private busin	nic area license, ess (internal)	() <u>C</u> P		
7) Is	this application "major" as defined in § 1.929 of the radio service rules found in Parts 22 and 90 of certain site-specific applications. See the instruc	f the Commission's Rules? (NOTE: This que:		(<u>)Y</u> es <u>N</u> o		
8)	Are attachments (other than associated schedules	s) being filed with this application?		(<u>)Y</u> es <u>N</u> o		
Fees	, Waivers, and Exemptions					
9)	s the Applicant exempt from FCC application fees	s?		(N) <u>Y</u> es <u>N</u> o		
10)	Is the Applicant exempt from FCC regulatory fee:	s?		(N) <u>Y</u> es <u>N</u> o		
11)	Does this application include a request for a Wair Rule(s)? If 'Yes', attach an exhibit providing rule circumstances.			(N) <u>Y</u> es <u>N</u> o		
12)	Are the frequencies or parameters requested in t previously approved by waiver, or functionally in			(<u>)Y</u> es <u>N</u> o		

Applicant Information										
13) FCC Registration Number (FRN):										
0003291192										
14) Applicant/Licensee Legal Entity Type: (Select Ond ()Individual ()Unincorporated Association		st ()Gov	/emr	ment Entity	()Corpora	ation	(X)Limited	Liability	Company
()General Partnership ()Limited Partners	hip ()L	.imited	Liabilit	γ Ρε	artnership	()Consort	tium			
, ,	,			,		,,,,,,,,,,,,,,,,,,,,,,,,,,,,,,,,,,,,,,,				
() Other:									1 (W N-
15) If the Licensee name is being updated, is the updated and for which proper Commission approvements.	late a resu Mai has no	ılt from t been	the sa	ile (d ved	or transfer or proper	of control) of the notification not	e licens t provid	se(s) to ded?	() <u>Y</u> es <u>N</u> o
16) First Name (if individual):		MI:	Last N	Vam	e:				Suffix	·- ·-
17) Legal Entity Name (if other than individual):										
New Cingular Wireless PCS, LLC										
18) Attention To:										
National Regulatory Compliance										
19) P.O. Box:	And/Or	20)	Street	Add	ress:					
			208 S	Ak	ard St, 2	0F				
21) City:						22) State:		23) Zip Coo	de:	
Dallas						TX		75202		
24) Telephone Number:				25) Fax:					
(855)699-7073					(214)74	6-6410				
26) E-Mail Address:										
FCCMW@att.com										
27) Demographics (Optional)										
Race:	Ethnie						Gen			
()American Indian or Alaska Native)Hispar	nic or L	_atın	10		1)Male		
()Asian	())Not Hi	ispanic	: or L	_atino		()Female		
()Black or African-American										
()Native Hawaiian or Other Pacific Islander										
()White										
eal Party in Interest										
28) Name of Real Party in Interest of Applicant (If diff Applicant):	erent from			29) FCC Reg	gistration Numb	er (FRN	l) of Real Par	rty in Int	erest:
ontact Information (If different from the Applicant)) Check here if same as Applicant.										
30) First Name:		MI:	Lá	ast N	Name:					Suffix:
Jessica		J	0	Dun	k					
31) Company Name: AT&T Services, Inc.										
32) Attention To:										
33) P.O. Box:	And	34) S	Street A	Addr	ess:					
· · · · · · · · · · · · · · · · · · ·	/Or				rd S t, 20	F				
35) City:				\neg	36) State			37) Zij	p Code:	
Dallas					TX				202	
38) Telephone Number: (855)699-7073				39) Fax: (214)746-6410						
40) E-Mail Address: FCCMW@att.com					· · · · · · · · · · · · · · · · · · ·					

R	Regulatory Status										
Γ	41) This filing is for au	ithorization to provide	or use the follow	ving type(s) of ra	dio service	offering (enter al	l that apply):				
	() <u>C</u> ommon Carrier	r (<u>)N</u> on-Cornr	non Carrier () <u>P</u> rivate, inte	rnal comm	unications () <u>B</u> roadcast	Services	(Band M	anager
T	ype of Radio Service	•									
Γ	42) This filing is for au	uthorization to provide	e the following typ	oe(s) of radio ser	vice (choo:	se all that apply):					
	(<u>)F</u> ixed	(<u>)M</u> obile	(<u>)R</u>	adiolocation	() <u>S</u> atellite (sound) () <u>B</u> roadcas	st Servic	es	
Γ	43) Does the Applicar	nt propose to provide	service intercon	nected to the pub	lic telepho	ne network?			() <u>Y</u> es	<u>N</u> o
	alien Ownership Ques	, .	, .		explaining	g the circumstan	ces. In pre	paring the a	attachm	ent, refe	er to
Γ	44) Is the Applicant a	foreign government	or the representa	tive of any foreig	n governm	ent?			() <u>Y</u> es	<u>N</u> o
r	45) Is the Applicant ar	n alien or the represe	ntative of an alie	n?					() <u>Y</u> es	<u>N</u> o
ľ	46) Is the Applicant a	corporation organize	d under the laws	of any foreign go	overnment'	?			{) <u>Y</u> es	<u>N</u> o
l	47) Is the Applicant a their representatives, foreign country?	•					,		() <u>Y</u> es	<u>N</u> o

wned	s the Applicant directly or indirectly controlled by any other corporation of which more than one-fourth of the capital stock () Yes No is of record or voted by aliens or their representatives, or by a foreign government or representative thereof, or by any ration organized under the laws of a foreign country?
48b) I	f the answer to 47 or 48a is 'Y' select one of the choices below.
	The Applicant is exempt from the provisions of Section 310(b).
	It is not necessary to file a petition for declaratory ruling if the Applicant includes in the attachment required by Item 47 or Item 48a a showing that the requested license(s) is exempt from the provisions of Section 310(b).
	The Applicant has received a declaratory ruling(s) approving its foreign ownership, and the application involves only the acquisition of additional spectrum for the provision of a wireless service in a geographic coverage area for which the Applicant has been previously authorized.
	If checked, include in the attachment required by Item 47 or Item 48a the citation(s) of the applicable declaratory ruling(s) by DA/FCC number, the FCC Record citation, if available, release date, and a statement that there has been no change in the foreign ownership of the Applicant since the issuance of its ruling.
	The Applicant: (i) has received a declaratory ruling(s) approving its foreign ownership, but is not able to make the certification specified immediately above; or (ii) is an "affiliate" of a Licensee or Lessee/Sublessee that received a declaratory ruling(s) under 47 CFR § 1.5000(a) and is relying on the affiliate's ruling for purposes of filing this application as permitted under the affiliate's ruling and 47 CFR § 1.5004(b)
	If checked, and if the Applicant received its declaratory ruling(s) on or after August 9, 2013, include in the attachment required by Item 47 or Item 48a the citation(s) of the Applicant's declaratory ruling(s) by DA/FCC number, the FCC Record citation, if available, release date, and a statement that the Applicant is in compliance with the terms and conditions of its ruling and with the Commission's Rules.
	If checked, and if the Applicant received its declaratory ruling(s) prior to August 9, 2013, include in the attachment required by Item 48a a copy of a petition for declaratory ruling filed contemporaneously with the Commission to extend the Applicant's existing ruling(s) to cover the same radio service(s) and geographic coverage area(s) involved in the application. Alternatively, the Applicant may request a new declaratory ruling pursuant to Section 1.5000(a) of the Commission's Rules, 47 CFR § 1.5000 (a). Petitions for declaratory ruling may be filed electronically on the Internet through the International Bureau Filing System (IBFS) (with a copy attached hereto).
	If checked, and if the Applicant is relying on an affiliate's ruling for purposes of filing this application, include in the attachment required by Item 47 or Item 48a the citation(s) of the applicable declaratory ruling(s) by DA/FCC number, the FCC Record citation, if available, release date, and a statement that the Applicant is in compliance with the terms and conditions of the named affiliate's ruling and with the Commission's Rules. The Applicant must also include a certification of compliance signed by the named affiliate or other qualified entity as specified in 47 CFR § 1.5004(b). See Main Form Instructions for Items 47 or 48a, as applicable.
	The Applicant has not received a declaratory ruling approving its foreign ownership and is requesting a declaratory ruling under 47 CFR § 1.5004(b) in a petition filed contemporaneously with the Commission.
	If checked, include in the attachment required by Item 47 or 48a a copy of the petition for declaratory ruling filed contemporaneously with the Commission pursuant to 47 CFR § 1.5004(b). Petitions for declaratory ruling may be filed electronically on the Internet through the International Bureau Filing System (IBFS) (with a copy attached hereto).

Basic Qualification Questions			
49) Has the Applicant or any party to this application had any FCC station authorization, license or construction permit revoked or had any application for an initial, modification or renewal of FCC station authorization, license, or construction permit denied by the Commission?	on () <u>Y</u> es	<u>N</u> o
50) Has the Applicant or any party to this application, or any party directly or indirectly controlling the Applicant, ever been convicted of a felony by any state or federal court?	(<u>)Y</u> es	<u>N</u> o
51) Has any court finally adjudged the Applicant or any party directly or indirectly controlling the Applicant guilty of unlawfully monopolizing or attempting unlawfully to monopolize radio communication, directly or indirectly, through control of manufacture or sale of radio apparatus, exclusive traffic arrangement, or any other means or unfair methods of competition?	() <u>Y</u> es	<u>N</u> o
Note: If the answer to any of 49-51 is 'Y', attach an exhibit explaining the circumstances.			
Aeronautical Advisory Station (Unicom) Certification 52) () I certify that the station will be located on property of the airport to be served, and, in cases where the airport does not be tower, RCO, or FAA flight service station, that I have notified the owner of the airport and all aviation service organizations located within ten days prior to application.			
Broadband Radio Service and Educational Broadband Service Cable Cross-Ownership 53a) Will the requested facilities be used to provide multichannel video programming service?) Y es	No
	(7—	
53b) If the answer to question 53a is "Y", does the Applicant operate, control or have an attributable interest (as defined in 47 CFR § 27.1202) in a cable television system whose franchise area is located within the geographic service area of the requested facilities?	(<u>)Y</u> es	<u>N</u> O
Note: If the answer to question 53b is 'Y', attach an exhibit explaining how the Applicant complies with 47 CFR § 27.1202 or justifying a waiver of that rule. If a waiver of the Commission Rule(s) is being requested, Item 11a must be answered 'Y'.			
Broadband Radio Service and Educational Broadband Service (Part 27)			
54) (For EBS only) Does the Applicant comply with the programming requirements contained in 47 CFR § 27.1203?	() <u>Y</u> es	<u>N</u> o
Note: If the answer to item 54 is 'N', attach an exhibit explaining how the Applicant complies with 47 CFR § 27.1203 of the Commission's Rules or justifying a waiver of that rule. If a waiver of the Commission Rule(s) is being requested, Item 11a must answered 'Y'.	be		
55) (For BRS and EBS) Does the Applicant comply with 47 CFR §§ 27.50, 27.55, and 27.1221?	() <u>Y</u> es	<u>N</u> o
Note: If the answer to item 55 is 'N', attach an exhibit justifying a waiver of that rule(s). If a waiver of the Commission Rule(s) is being requested, Item 11a must be answered 'Y'.	>		
For Applicants Who Participated in an Auction			
56) Is the Applicant a qualifying rural wireless partnership or a member of a qualifying rural wireless partnership?	() <u>Y</u> es	<u>N</u> o
Note: If the answer to item 56 is 'Y', attach an exhibit listing all mombers of the qualifying rural wireless partnership, including the FRN numbers.	:heir		
For Renewal Applicants			
_57) Operation/Performance Requirement Certification			
[For a site-based license]: Applicant certifies that it is continuing to operate consistent with its most recently filed construction notification (or most recent authorization, if no construction notification was required).	()	<u>Y</u> es <u>N</u> o	
[For a geographic license, commercial service - licensee in its initial license term with an interim performance requirement]: Applicant certifies that it has met its interim performance requirement, that over the portion of the license term	()	<u>Y</u> es <u>N</u> o	
following the interim performance requirement, it continues to use its facilities to provide at least the level of service required by its interim performance requirement, it has met its final performance requirement, and it continues to use its facilities to provide at least the level of service required by its final performance requirement through the end of the license term.			
For a geographic license, commercial service - licensee in its initial license term with no interim performance requirement]: Applicant certifies that it has met its final performance requirement and it continues to use its facilities to provide at least the level of service required by its final performance requirement through the end of the license term. [Note: licensee must provide a showing demonstrating that the final performance requirement has been met, either separately in a timely application for notification of completion of construction, or as part of its renewal application, depending on the radio service.]	()	<u>Y</u> es <u>N</u> o	
[For a geographic license, commercial service - licensee in any subsequent term]: Applicant certifies that it continues to use its facilities to provide at least the level of service required by its final performance requirement through the end of any subsequent license terms.	()	Yes No	
[For a geographic license, private systems - licensee in its initial license term with an interim performance requirement]: Applicant certifies that it has met its interim performance requirement, that over the portion of the license term following the interim performance requirement, it continues to use its facilities to further its private business or public interest/public safety communications needs at or above the level required to meet its interim performance requirement, it has met its final performance requirement, and it continues to use its facilities to provide at least the level of operation required by its final performance requirement through the end of the license term.	()	<u>Y</u> es <u>N</u> o	
For a geographic license, private systems - licensee in its initial license term with no interim performance requirement]: Applicant certifies that it has met its final performance requirement, it continues to use its facilities to further its private business or public interest/public safefy communications needs, and it continues to use its facilities to provide at least the level of operation required by its final performance requirement through the end of the license term. [Note: licensee must provide a showing demonstrating that the final performance requirement has been met, either separately in a timely application for notification of completion of construction, or as part of its renewal application, depending on the radio service.]	()	<u>Y</u> es <u>N</u> o	

For a geographic license, private systems - licensee in any subsequent term]: Applicant certifies that it continues to use s facilities to further its private business or public interest/public safety communications needs at or above the level required to neet its final performance requirement through the end of any subsequent license terms.	() <u>Y</u> es <u>N</u> o
For a partitioned or disaggregated license without a performance requirement, for the first renewal application filed fter effective date of the rules]: Applicant certifies that the partitioned and/or disaggregated license that is the subject of this enewal application has no separate performance requirement and that this is the first renewal of this license filed subsequent to be effective date of the rules.	() <u>Y</u> es <u>N</u> o
For a partitioned or disaggregated license without a performance requirement, for any subsequent renewal filings]: pplicant certifies that it continues to use its facilities to provide service or to further the applicant's private business or public nterest/public safety needs.	() <u>Y</u> es <u>N</u> o
discontinuance of Service Certification	
58) Applicant certifies that no permanent discontinuance of service or operation, as applicable, occurred during its current license term.	() <u>Y</u> es <u>N</u> o
Note: If the response to either item 57 or item 58 is 'N', attach an exhibit that demonstrates that over the course of the license term, the Applicant provided and continues to provide service to the public, or operated and continues to operate the license to meet the Applicant's private business or public interest/public safety communications needs. This exhibit must include a detailed description of the Applicant's provision of service or, when allowed under the relevant service rules or pursuant to waiver, use of the spectrum for private business or public interest/public safety communications needs, during the entire license period and address, as applicable: 1) the level and quality of service provided by the applicant (e.g., the population served, the area served, the number of subscribers, the services offered); (2) the date service commenced, whether service was ever interrupted, and the duration of any interruption or outage; (3) the extent to which service is provided to rural areas; (4) the extent to which service is provided to qualifying tribal land as defined in 47 CFR § 1.2110(e)(3)(i); and (5) any other factors associated with the level of service to the public. The licensee may note in its exhibit: 1) any grant(s) of waiver or extension of a performance deadline or license renewal subject to meeting a performance requirement; or 2) if the final performance deadline and/or expiration date for the license accelerated because the licensee did not meet an interim performance requirement.	
egulatory Compliance Certification [same for all]	() <u>Y</u> es <u>N</u> o
tegulatory Compliance Certification [same for all] 59) Applicant certifies that it has substantially complied with all applicable FCC rules, policies, and the Communications Act of 1934, as amended.	

General Certification Statements

- 1) The Applicant waives any claim to the use of any particular frequency or of the electromagnetic spectrum as against the regulatory power of the United States because of the previous use of the same, whether by license or otherwise, and requests an authorization in accordance with this application.
- 2) The Applicant certifies that grant of this application would not cause the Applicant to be in violation of any pertinent cross-ownership or attribution rules.*

 *If the Applicant has sought a waiver of any such rule in connection with this application, it may make this certification subject to the outcome of the waiver request.
- 3) The Applicant certifies that all statements made in this application and in the exhibits, attachments, or documents incorporated by reference are material, are part of this application, and are true, complete, correct, and made in good faith.
- 4) The Applicant certifies that neither the Applicant nor any other party to the application is subject to a denial of Federal benefits pursuant to § 5301 of the Anti-Drug Abuse Act of 1988, 21 U.S.C. § 862, because of a conviction for possession or distribution of a controlled substance. This certification does not apply to applications filed in services exempted under § 1.2002(c) of the rules, 47 CFR § 1.2002(c). See 47 CFR § 1.2002(b) for the definition of "party to the" application" as used in this certification.
- 5) The Applicant certifies that it either (1) has current required ownership data on file with the Commission, (2) is filing updated ownership data simultaneously with this application, or (3) is not required to file ownership data under the Commission's Rules.
- 6) The Applicant certifies that the facilities, operations, and transmitters for which this authorization is hereby requested are either: (1) categorically excluded from routine environmental evaluation for RF exposure as set forth in 47 CFR § 1.1307(b); or, (2) have been found not to cause human exposure to levels of radiofrequency radiation in excess of the limits specified in 47 CFR §§ 1.1310 and 2.1093; or, (3) are the subject of one or more Environmental Assessments filed with the Commission.
- 7) The Applicant certifies that it has reviewed the appropriate Commission Rules defining eligibility to hold the requested license(s) and is eligible to hold the requested license(s).
- 8) The Applicant certifies that it is not in default on any payment for Commission licenses and that it is not delinquent on any non-tax debt owed to any federal agency.
- The Applicant certifies that the Applicant and all of the related individuals and entities required to be disclosed on this application and FCC Form 602 (FCC Ownership Disclosure Information for the Wireless Telecommunications Services) are not person(s) who have been, for reasons of national security, barred by any agency of the Federal Government from bidding on a contract, participating in an auction, or receiving a grant. This certification applies only to applications for licenses for spectrum that is required by Sections 6103, 6401-6403 of the Middle Class Tax Relief and Job Creation Act of 2012, codified at 47 U.S.C. §§ 309, 1413, 1451-1452, to be assigned by a system of competitive bidding under 47 U.S.C. § 309(j).

Signature 60)Typed or Printed Name of Party Authorized to Sign

First Name:	MI:	Last Name:	Suffix:	
Jessica		Dunk		
61) Title: Assistant Secretary - Compliance				
Signature:			62) Date:	
Jessica Dunk			01/23/2024	
FAILURE TO SIGN THIS APPLICATION MAY RESULT IN DISMISSAL OF THE APPLICATION AND FORFEITURE OF ANY FEES PAID.				

Upon grant of this license application, the Licensee may be subject to certain construction or coverage requirements. Failure to meet the construction or coverage requirements will result in termination of the license. Consult appropriate FCC regulations to determine the construction or coverage requirements that apply to the type of license requested in this application.

WILLFUL FALSE STATEMENTS MADE ON THIS FORM OR ANY ATTACHMENTS ARE PUNISHABLE BY FINE AND/OR IMPRISONMENT (U.S. Code, Title 18, § 1001) AND/OR REVOCATION OF ANY STATION LICENSE OR CONSTRUCTION PERMIT (U.S. Code, Title 47, § 312(a)(1)), AND/OR FORFEITURE (U.S. Code, Title 47, § 503).

EXHIBIT B

SITE DEVELOPMENT PLAN:

500' VICINITY MAP
LEGAL DESCRIPTIONS
FLOOD PLAIN CERTIFICATION
SITE PLAN
VERTICAL TOWER PROFILE



KALER MILL

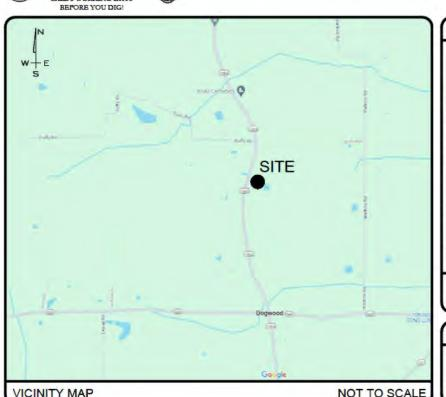
FA# 16147975 PACE# MRTNK068634 USID# 329278 IWM# WSTNK0004943

NEW BUILD SITE WITH PROPOSED 190'-0" MONOPOLE WITH A 5' LIGHTNING ARRESTOR & INSTALLATION OF PROPOSED WUC & GENERATOR ON A 10' X 17' CONCRETE PAD









DRIVE DIRECTIONS STARTING AT GRAVES CO FISCAL COURT 1102 PARIS RD SUITE 2, MAYFIELD, KY 42066: TAKE BARTON DR TO KY-121 BYPASS S HEAD NORTH TOWARD BARTON DR 203 FT TURN RIGHT 0.3 MI TURN LEFT ONTO BARTON DR 0.1 MI TURN RIGHT ONTO S COMMONWEALTH DR 384 FT TURN LEFT TOWARD KY-121 BYPASS S 413 FT TAKE KY-131 N TO KY-1684 N IN BOAZ 13.1 MI TURN LEFT ONTO KY-121 BYPASS S 1.6 MI TURN RIGHT ONTO KY-58 E 1.7 MI TURN LEFT ONTO KY-131 N 7.9 MI TURN LEFT ONTO KY-1684 N 2.0 MI ARRIVE AT SITE ACCESS DRIVE ON THE RIGHT

DIRECTIONS PREPARED BY MARK PATTERSON (502) 276-2779

SCOPE OF WORK

CONSTRUCTION DRAWINGS FOR: CONSTRUCTION OF A NEW UNMANNED TELECOMMUNICATIONS FACILITY.

SITE WORK: NEW TOWER, UNMANNED EQUIPMENT CABINET, AND UTILITY

PROJECT INFORMATION

SITE ADDRESS: 1950 STATE ROUTE 1684 BOAZ, KY 42027 APPLICANT: NEW CINGULAR WIRELESS

> LIMITED LIABILITY PLACE 4TH FLOOR

36°53'41.349908" (36.894819)

CONTACT INFORMATION

LANDLORD APPROVAL

COUNTY:

PSC LLC A DELAWARE COMPANY, D/B/A AT&T MOBILITY, 534 ARMORY LOUISVILLE, KY 40202.

LATITUDE: LONGITUDE - 88°34'37.685318° (-88.577135)

EMERGENCY

FOR ANY CONFLICTS BETWEEN SECTIONS OF LISTED. CODES AND STANDARDS, THE MOST RESTRICTIVE REQUIREMENT SHALL GOVERN

BUILDING CODES AND STANDARDS

APPLICABLE NATIONAL STATE AND LOCAL CODES AS

CONTRACTOR'S WORK SHALL COMPLY WITH THE

LATEST EDITION OF THE FOLLOWING STANDARDS:

AMERICAN INSTITUTE OF STEEL CONSTRUCTION

TELECOMMUNICATIONS INDUSTRY ASSOCIATION

STRUCTURAL STANDARDS FOR STEEL ANTENNA TOWER AND SUPPORTING STRUCTURES TIA-601

REQUIREMENTS FOR TELECOMMUNICATIONS

ENGINEERS IEEE-81, IEEE 1100, IEEE C62.41

TELECOM, ENVIRONMENTAL PROTECTION

INSTITUTE FOR ELECTRICAL AND ELECTRONICS

COMMERCIAL BUILDING GROUNDING AND BONDING

ANSI T1 311, FOR TELECOM - DC POWER SYSTEMS

2018 KENTUCKY BUILDING CODE, 4TH EDITION/2015

2018 KENTUCKY BUILDING CODE, 4TH EDITION/2015

2018 KENTUCKY BUILDING CODE, 4TH EDITION/2017

CONTRACTOR'S WORK SHALL COMPLY WITH ALL

ADOPTED BY THE LOCAL AUTHORITY HAVING

AMERICAN CONCRETE INSTITUTE 318

MANUAL OF STEEL CONSTRUCTION

JURISDICTION FOR THE LOCATION.

IBC W/ AMENDMENTS

IMC W/ AMENDMENTS

SHEET INDEX

TITLE SHEET & PROJECT INFORMATION

SURVEY

SITE SURVEY B-2 - B-2.1 500' RADIUS & ABUTTERS MAP

GENERAL NOTES & SPECIFICATIONS GN-2 ANTENNA INSTALLATION NOTES

OVERALL SITE PLAN ENLARGED SITE PLAN COMPOUND SITE PLAN TOWER ELEVATION
POWER INSTALLATION DETAIL HANGER SPECS

C-3 C-4 C-4.1 C-4.2 C-5 C-5.1 C-5.2 C-5.3 C-5.4 C-6 C-7 WUC SPECS RECTIFIER SPECS **BATTERY SPECS** OVP & FIBER CABINET SPECS PTLS & MTS SPECS

GENERATOR SPECS FENCE DETAILS AT&T SIGNAGE DETAILS WUC FOUNDATION PLAN (PAD) GROUND EQUIPMENT SPÈCS

ENCY DATA SHEETS: PLUMBING DIAGRAM ANTENNA MOUNT & ORIENTATION PROPOSED EQUIPMENT SCHEDULE **FOLIPMENT SPECS**

MOUNT PARTS LIST ATTACHED: MOUNT SPECIFICATIONS

PREPARED BY 11490 BLUEGRASS PARKWAY LOUISVILLE, KY 40299 502-437-5252

PREPARED FOR:





ATLANTA, GA 30324-3300



EN PERMIT: 3594

ZONING DRAWINGS

Ш	REV.	DATE	DESCRIPTION	
l	Α	11/02/23	PRELIM ISSUE	
Ш	0	03/05/24	CONSTRUCTION	
	1	04/10/24	CONSTRUCTION	

SITE NAME: KALER MILL

SITE INFORMATION: 1950 STATE ROUTE 1684 BOAZ, KY 42027 **GRAVES COUNTY**

> FA NUMBER: 16147975

> > USID: 329278

POD PROJECT NUMBER: 23-157797 DRAWN BY FW MEP

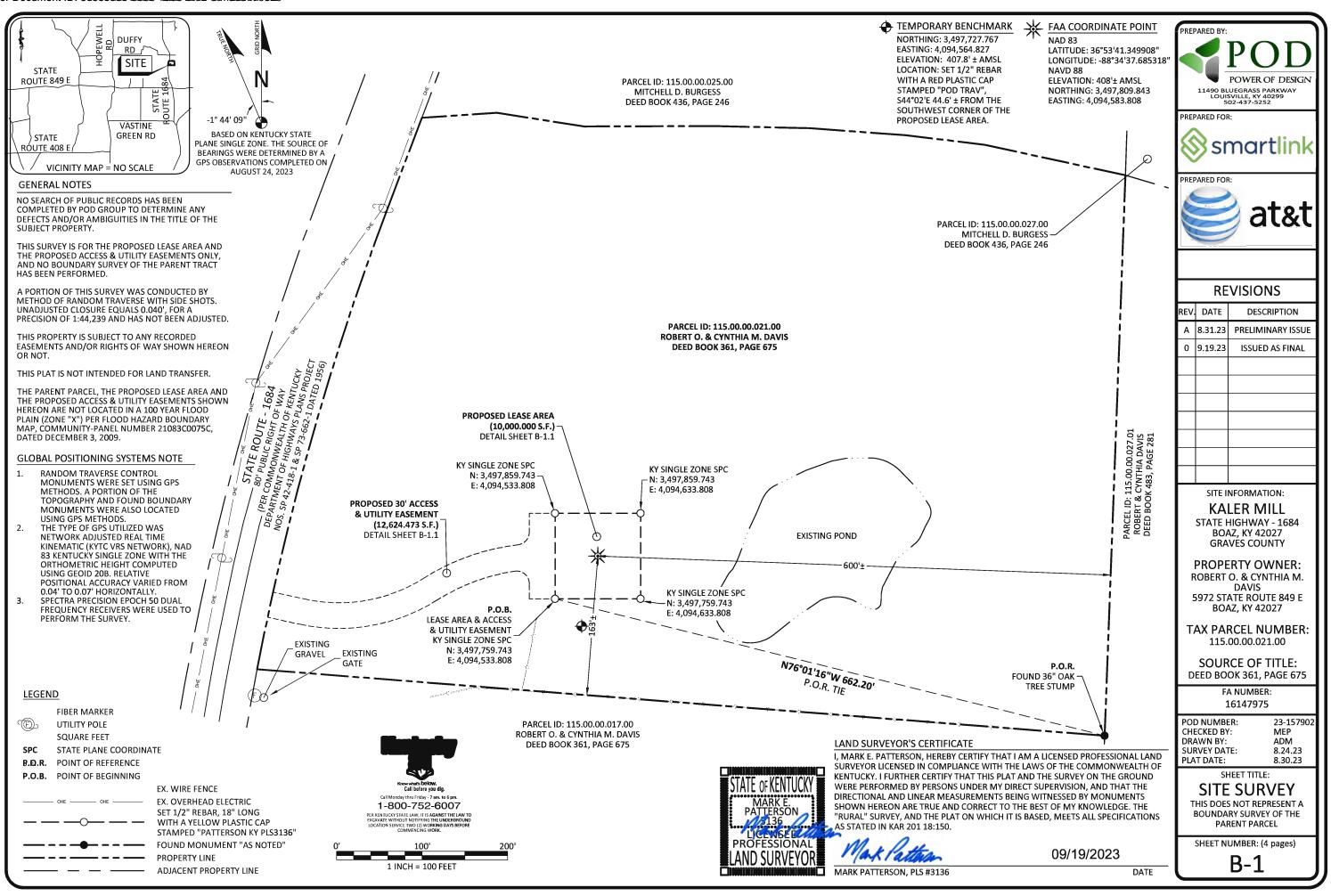
CHECKED BY:

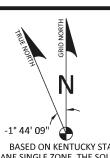
SHEET TITLE: TITLE SHEET & PROJECT

04/10/24

SHEET NUMBER:

INFORMATION





BASED ON KENTUCKY STATE PLANE SINGLE ZONE. THE SOURCE OF BEARINGS WERE DETERMINED BY A **GPS OBSERVATIONS COMPLETED ON**

LAND SURVEYOR'S CERTIFICATE

AS STATED IN KAR 201 18:150.

MARK PATTERSON, PLS #3136

I, MARK E. PATTERSON, HEREBY CERTIFY THAT I AM A LICENSED PROFESSIONAL LAND

SURVEYOR LICENSED IN COMPLIANCE WITH THE LAWS OF THE COMMONWEALTH OF

KENTUCKY. I FURTHER CERTIFY THAT THIS PLAT AND THE SURVEY ON THE GROUND

WERE PERFORMED BY PERSONS UNDER MY DIRECT SUPERVISION, AND THAT THE

DIRECTIONAL AND LINEAR MEASUREMENTS BEING WITNESSED BY MONUMENTS

SHOWN HEREON ARE TRUE AND CORRECT TO THE BEST OF MY KNOWLEDGE. THE

"RURAL" SURVEY, AND THE PLAT ON WHICH IT IS BASED, MEETS ALL SPECIFICATIONS

09/19/2023

DATE

GENERAL NOTES

NO SEARCH OF PUBLIC RECORDS HAS BEEN COMPLETED BY POD GROUP TO DETERMINE ANY DEFECTS AND/OR AMBIGUITIES IN THE TITLE OF THE SUBJECT PROPERTY

THIS SURVEY IS FOR THE PROPOSED LEASE AREA AND THE PROPOSED ACCESS & UTILITY EASEMENTS ONLY, AND NO BOUNDARY SURVEY OF THE PARENT TRACT HAS BEEN PERFORMED.

A PORTION OF THIS SURVEY WAS CONDUCTED BY METHOD OF RANDOM TRAVERSE WITH SIDE SHOTS. UNADJUSTED CLOSURE EQUALS 0.040', FOR A PRECISION OF 1:44,239 AND

MARK

PROFESSIONAL

THIS PROPERTY IS SUBJECT TO ANY RECORDED EASEMENTS AND/OR RIGHTS OF WAY SHOWN HEREON OR NOT.

TEMPORARY BENCHMARK

NORTHING: 3,497,727,767 EASTING: 4,094,564.827 ELEVATION: 407.8' ± AMSL LOCATION: SET 1/2" REBAR WITH A RED PLASTIC CAP STAMPED "POD TRAV". S44°02'E 44.6' ± FROM THE SOUTHWEST CORNER OF THE PROPOSED LEASE AREA.

FAA COORDINATE POINT

NAD 83 LATITUDE: 36°53'41.349908" LONGITUDE: -88°34'37.685318" NAVD 88 ELEVATION: 408'± AMSL NORTHING: 3,497,809.843 EASTING: 4,094,583.808

GLOBAL POSITIONING SYSTEMS NOTE

ROW

RIGHT OF WAY

SQUARE FEET

P.O.R. POINT OF REFERENCE

P.O.B. POINT OF BEGINNING

DITCH & FLOW DIRECTION

EX. OVERHEAD ELECTRIC

SET 1/2" REBAR, 18" LONG

WITH A YELLOW PLASTIC CAP STAMPED "PATTERSON KY PLS3136"

FOUND MONUMENT "AS NOTED"

EX. WIRE FENCE

PROPERTY LINE

ADJACENT PROPERTY LINE

- RANDOM TRAVERSE CONTROL MONUMENTS WERE SET USING GPS 1. METHODS. A PORTION OF THE TOPOGRAPHY AND FOUND BOUNDARY MONUMENTS WERE ALSO LOCATED USING GPS METHODS.
- THE TYPE OF GPS UTILIZED WAS NETWORK ADJUSTED REAL TIME KINEMATIC (KYTC VRS NETWORK), NAD 83 KENTUCKY SINGLE ZONE WITH THE ORTHOMETRIC HEIGHT COMPUTED USING GEOID 20B. RELATIVE POSITIONAL ACCURACY VARIED FROM 0.04' TO 0.07' HORIZONTALLY.
- SPECTRA PRECISION EPOCH 50 DUAL FREQUENCY RECEIVERS WERE USED TO PERFORM THE SURVEY.



LOUISVILLE, KY 40299 502-437-5252 PREPARED FOR:



PREPARED FOR:



REVISIONS

REV.	DATE	DESCRIPTION
Α	8.31.23	PRELIMINARY ISSU
0	9.19.23	ISSUED AS FINAI

SITE INFORMATION:

KALER MILL

STATE HIGHWAY - 1684 BOAZ, KY 42027 **GRAVES COUNTY**

PROPERTY OWNER: ROBERT O. & CYNTHIA M.

5972 STATE ROUTE 849 E BOAZ, KY 42027

TAX PARCEL NUMBER: 115.00.00.021.00

SOURCE OF TITLE: DEED BOOK 361, PAGE 675

> FA NUMBER: 16147975

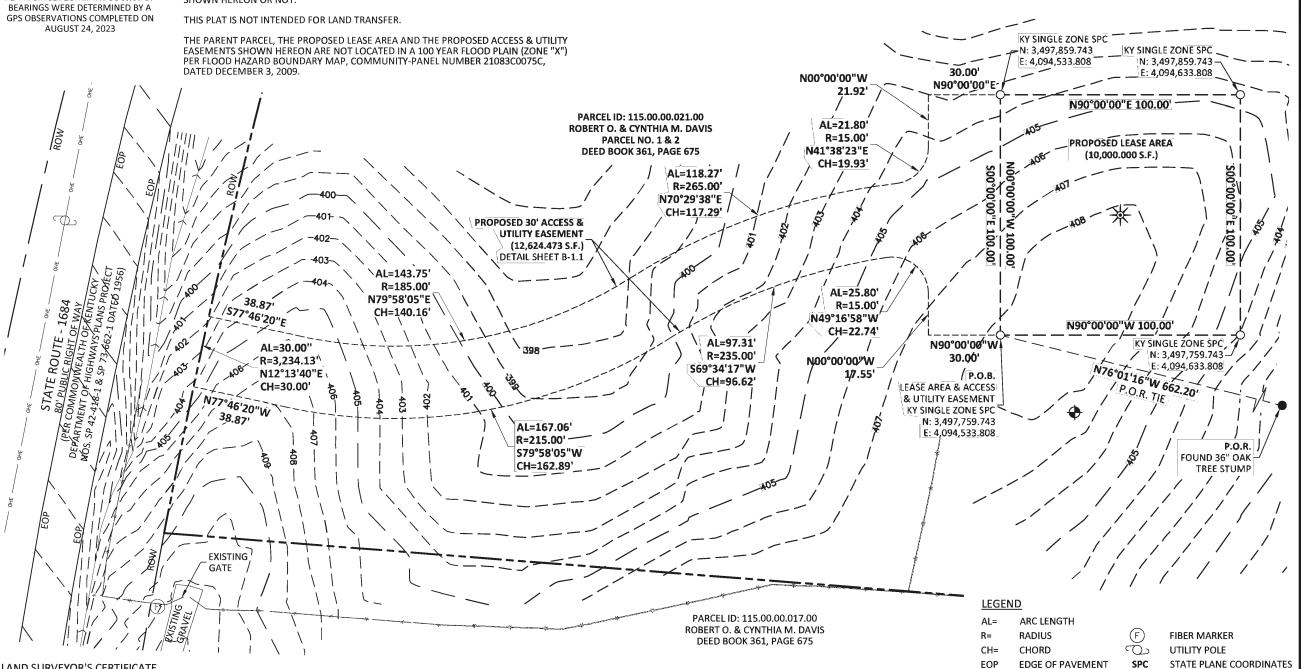
POD NUMBER: 23-157902 CHECKED BY: MEP DRAWN BY: ADM SURVEY DATE: 8.24.23 PLAT DATE: 8.30.23

SHEET TITLE:

SITE SURVEY

THIS DOES NOT REPRESENT A **BOUNDARY SURVEY OF THE** PARENT PARCEL

SHEET NUMBER: (4 pages)



1-800-752-6007

40'

1 INCH = 40 FEET

LEGAL DESCRIPTIONS

PROPOSED LEASE AREA

THE FOLLOWING IS A DESCRIPTION OF THE PROPOSED LEASE AREA TO BE GRANTED FROM THE PROPERTY CONVEYED TO ROBERT O. & CYNTHIA M. DAVIS AS RECORDED IN DEED BOOK 361, PAGE 675, PARCEL ID: 115.00.00.021.00, IN THE OFFICE OF THE CLERK OF GRAVES COUNTY, KENTUCKY, WHICH IS MORE PARTICULARLY

BEARING DATUM USED HEREIN IS BASED UPON KENTUCKY SINGLE ZONE STATE PLANE COORDINATE SYSTEM, NAD 83, FROM A REAL TIME KINEMATIC GLOBAL POSITIONING SYSTEM OBSERVATION USING THE KENTUCKY TRANSPORTATION CABINET VRS NETWORK COMPLETED ON AUGUST 24, 2023.

BEGINNING AT A SET 1/2" REBAR, 18" LONG WITH A YELLOW PLASTIC CAP STAMPED "PATTERSON KY PLS3136", HEREAFTER REFERRED TO AS A "SET IPC", BEING THE SOUTHWEST CORNER OF THE PROPOSED LEASE AREA, HAVING KY SINGLE ZONE STATE PLANE COORDINATE VALUES N:3, 497,759,743 E: 4,094,533.808, FOR REFERENCE, SAID POINT OF BEGINNING BEING N76°01'16"W 662.20' FROM A FOUND 36" OAK TREE STUMP IN THE SOUTHEAST CORNER OF THE PROPERTY CONVEYED TO ROBERT O. & CYNTHIA M. DAVIS AS RECORDED IN DEED BOOK 361, PAGCE 105: 115.00.00.021.00; THENCE WITH THE WEST LINE OF THE PROPOSED LEASE BOOK 361, PAGE 675, PARCEL ID: 115.0U.0U.012.100; THENCE WITH THE WEST LINE OF THE PROPOSED LEASE AREA, NOO*00'00"W 100.00" TO A "SET IPC" HAVING KY SINGLE ZONE STATE PLANE COORDINATE VALUES N: 3,497,859.743 E: 4,094,533.808; THENCE N90°00'00"E 100.00" TO A "SET IPC" HAVING KY SINGLE ZONE STATE PLANE COORDINATE VALUES N:3,497,859.743 E: 4,094,633.808; THENCE SO0°00'00"E 100.00" TO A "SET IPC" HAVING KY SINGLE ZONE STATE PLANE COORDINATE VALUES N:3,497,759.743 E: 4,094,633.808; THENCE N90°00'00"W 100.00" TO THE POINT OF BEGINNING CONTAINING 10,000.000 SQUARE FEET AS PER SURVEY BY MADVE B DATTEPSCAN DIS #3425 DATED AUGUST 2, 2022 MARK E. PATTERSON, PLS #3136 DATED AUGUST 24, 2023.

PROPOSED 30' ACCESS & UTILITY EASEMENT

THE FOLLOWING IS A DESCRIPTION OF THE PROPOSED 30' ACCESS & UTILITY EASEMENT TO BE GRANTED FROM THE PROPERTY CONVEYED TO ROBERT O. & CYNTHIA M. DAVIS AS RECORDED IN DEED BOOK 361, PAGE 675. PARCEL ID: 115.00.00.021.00, IN THE OFFICE OF THE CLERK OF GRAVES COUNTY, KENTUCKY, WHICH IS MORE PARTICULARLY DESCRIBED AS FOLLOWS:

BEARING DATUM USED HEREIN IS BASED UPON KENTUCKY SINGLE ZONE STATE PLANE COORDINATE SYSTEM, NAD 83, FROM A REAL TIME KINEMATIC GLOBAL POSITIONING SYSTEM OBSERVATION USING THE KENTUCKY TRANSPORTATION CABINET VRS NETWORK COMPLETED ON AUGUST 24, 2023.

BEGINNING AT A SET 1/2" REBAR, 18" LONG WITH A YELLOW PLASTIC CAP STAMPED "PATTERSON KY PLS3136", HEREAFTER REFERRED TO AS A "SET IPC", BEING THE SOUTHWEST CORNER OF THE PROPOSED LEASE AREA, HAVING KY SINGLE ZONE STATE PLANE COORDINATE VALUES N:3,497,759,743 E: 4,094,533,808, AND THE SOUTHEAST CORNER OF THE PROPOSED 30' ACCESS & UTILITY EASEMENT, FOR REFERENCE, SAID POINT OF BEGINNING BEING N76°01'16"W 662.20' FROM A FOUND 36" OAK TREE STUMP IN THE SOUTHEAST CORNER OF THE PROPERTY CONVEYED TO ROBERT O. & CYNTHIA M. DAVIS AS RECORDED IN DEED BOOK 361, PAGE 675, PARCEL ID: 115.00.00.021.00; THENCE WITH THE SOUTH LINE OF THE PROPOSED 30' / VARIABLE WIDTH ACCESS & UTILITY EASEMENT, N90°00'00"W 30.00'; THENCE N00°00'00"W 17.55'; THENCE ALONG THE ARC OF A CURVE TO THE LEFT HAVING A RADIUS OF 15.00', ARC LENGTH OF 25.80', THE CHORD OF WHICH BEARS N49°16'58"W 22.74'; THENCE ALONG THE ARC OF A COMPOUND CURVE TO THE LEFT HAVING A RADIUS OF 235.00', ARC LENGTH OF 97.31', THE CHORD OF WHICH BEARS S69°34'17"W 96.62'; THENCE ALONG THE DE 283.00', ARC LENGTH OF 97.31', THE CHORD OF WHICH BEARS S69'34'17"W 96.62'; THENCE ALONG THE ARC OF A REVERSE CURVE TO THE RIGHT HAVING A RADIUS OF 215.00', ARC LENGTH OF 167.06', THE CHORD OF WHICH BEARS 799'58'05'W 162.89'; THENCE AYD 38.87' TO POINT IN THE WEST LINE OF SAID DAVIS ALSO BEING IN THE EAST RIGHT OF WAY LINE OF KENTUCKY STATE ROUTE 1684 PER COMMONWEALTH OF KENTUCKY DEPARTMENT OF HIGHWAYS PLANS PROJECT NOS. 59' 42-418-1 & S. 87' 3-662-1 DATED 1956; THENCE WITH THE WEST LINE OF SAID DAVIS AND THE EAST RIGHT OF WAY LINE OF KENTUCKY STATE ROUTE 1684, ALONG THE ARC OF A NON-TANGENT CURVE TO THE RIGHT HAVING A RADIUS OF 3,234.13', ARC LENGTH OF 30.00', THE CHORD OF WHICH BEARS N12*13'40'E 30.00'; THENCE LEAVING THE EAST RIGHT OF WAY LINE OF KENTUCKY STATE ROUTE 1684, AND LEAVING THE WEST LINE OF SAID DAVIS, S77"46'20'E 38.87'; THENCE ALONG THE WEST LINE OF SAID DAVIS AND TRAVERSING THE LAND OF SAID DAVIS, S77"46'20'E 38.87'; THENCE ALONG THE ARC OF A CURVE TO THE LEFT HAVING A RADIUS OF 185.00', ARC LENGTH OF 143.75', THE CHORD OF WHICH BEARS N79*58'05'E 140.16'; THENCE ALONG THE ARC OF A REVERSE CURVE TO THE RIGHT HAVING A RADIUS OF 185.00', ARC LENGTH OF 147.29'; THENCE ALONG THE ARC OF A REVERSE CURVE TO THE RIGHT HAVING A RADIUS OF A REVERSE CURVE TO THE RIGHT HAVING A RADIUS OF 15.00', ARC LENGTH OF 18.27', THE CHORD OF WHICH BEARS N79*58'11' 19.33'; THENCE HORD OF WHICH BEARS N41*38'23'*19.93'; THENCE N00°00'00'W 21.92'; THENCE N00°0'00'W 21.92'; THENCE N90°0'00'E 30.00' TO A "SET IPC" IN THE NORTHWEST CORNER OF THE PROPOSED LEASE AREA HAVING KY SINGLE ZONE STATE PLANE COORDINATE VALUES N: 3,497,859,743 E:4,094,533.808; THENCE WITH THE WEST LINE OF THE PROPOSED LEASE AREA S00°0'0'00'E 100.00'; TO THE PROPOSED LEASE AREA S00°0'0'0'E 20.00'; TO THE PROPOSED LEASE AREA S00°0'0'0'E 20.00'; TO THE PROPOSED

LAND SURVEYOR'S CERTIFICATE

I, MARK E. PATTERSON, HEREBY CERTIFY THAT I AM A LICENSED PROFESSIONAL LAND SURVEYOR LICENSED IN COMPLIANCE WITH THE LAWS OF THE COMMONWEALTH OF KENTUCKY, I FURTHER CERTIFY THAT THIS PLAT AND THE SURVEY ON THE GROUND WERE PERFORMED BY PERSONS UNDER MY DIRECT SUPERVISION, AND THAT THE DIRECTIONAL AND LINEAR MEASUREMENTS BEING WITNESSED BY MONUMENTS SHOWN HEREON ARE TRUE AND CORRECT TO THE BEST OF MY KNOWLEDGE. THE "RURAL" SURVEY, AND THE PLAT ON WHICH IT IS BASED, MEETS ALL SPECIFICATIONS AS STATED IN KAR 201 18:150.



DATE

09/19/2023



REPORT OF TITLE - PARCEL NO. 115.00.00.021.00, DEED BOOK 361, PAGE 675

THIS SURVEY DOES NOT CONSTITUTE A TITLE SEARCH BY POD GROUP, LLC AND AS SUCH WE ARE NOT RESPONSIBLE FOR THE INVESTIGATION OR INDEPENDENT SEARCH FOR EASEMENTS OF RECORD, ENCUMBRANCES, RESTRICTIVE COVENANTS, OWNERSHIP TITLE EVIDENCE, UNRECORDED EASEMENTS, AUGMENTING EASEMENTS, IMPLIED OR PRESCRIPTIVE EASEMENTS, OR ANY OTHER FACTS THAT AN ACCURATE AND CURRENT TITLE SEARCH MAY DISCLOSE. INFORMATION REGARDING THESE MATTERS WERE GAINED FROM AMC SETTLEMENT SERVICES, ORDER #: 50030213, DATED JULY 21, 2023. THE FOLLOWING COMMENTS ARE IN REGARD TO SAID REPORT AND THE NUMBERS IN THE COMMENTS CORRESPOND TO THE NUMBERING SYSTEM IN SAID REPORT.

TAX INFORMATION: TAX TYPE : COUNTY TAX PERIOD: ANNUALLY

STATUS:PAID AMOUNT:\$432.69 DUE DATE:

ADDITIONAL INFORMATION: ASSESSED AS 110.5 ACRES

ASSESSMENT INFORMATION

BUILDING: \$0.00 TOTAL: \$355,000.00 LAND: \$0.00

MORTGAGE/ DEED OF TRUST INFORMATION

FIRST KENTUCKY BANK, INC. ROBERT O. DAVIS AND WIFE, CYNTHIA M. DAVIS MORTGAGOR

AMOUNT: \$255,000.00

DATED: 04/11/2016 RECORDED: 04/19/2016

REFERENCE: BOOK / PAGE: 861 / 529 OPEN ENDED AMOUNT: \$255,000.00 OPEN ENDED:

DOES MORTGAGE COVER MULTIPLE PARCELS/TRACTS:

MODIFICATION TO EXTEND MATURITY DATE TO 3/30/2018 RECORDED 4/12/2017 IN BOOK 882, PAGE 272. MODIFICATION TO EXTEND MATURITY DATE TO 4/1/2019 RECORDED 4/3/2018 IN BOOK 901, PAGE 321. MODIFICATION TO EXTEND MATURITY DATE TO 4/1/2020 RECORDED 4/2/2019 IN BOOK 919, PAGE 627. MODIFICATION TO EXTEND MATURITY DATE TO 3/30/2022 RECORDED 4/13/2020 IN BOOK 941, PAGE 634. ADDITIONAL INFORMATION:

MODIFICATION TO EXTEND MATURITY DATE TO 2/28/2024 RECORDED 3/2/2022 IN BOOK 1003, PAGE 178

TAX ID#:115.00.00.021.00

MORTGAGEE: MORTGAGOR:

FIRST KENTUCKY BANK, INC. ROBERT O. DAVIS AND WIFE, CYNTHIA M. DAVIS

AMOUNT: DATED:

RECORDED: 03/02/2022 BOOK / PAGE: 1003 / 184 OPEN ENDED AMOUNT OPEN ENDED

DOES MORTGAGE COVER MULTIPLE PARCELS/TRACTS: IF YES, EXPLAIN: ADDITIONAL INFORMATION:

JUDGMENT AND LIEN INFORMATION

OTHER INFORMATION

NONE OF RECORD.

NONE OF RECORD

EXCEPTIONS

1. PLEASE NOTE: THE LIABILITY FOR THIS REPORT IS LIMITED TO THE COST OF THE REPORT.



PREPARED FOR:



PREPARED FOR:



REVISIONS

	ΝE	CVIDICIVS
REV.	DATE	DESCRIPTION
Α	8.31.23	PRELIMINARY ISSUE
0	9.19.23	ISSUED AS FINAL

SITE INFORMATION:

KALER MILL

STATE HIGHWAY - 1684 BOAZ, KY 42027 **GRAVES COUNTY**

PROPERTY OWNER: ROBERT O. & CYNTHIA M. 5972 STATE ROUTE 849 E BOAZ, KY 42027

TAX PARCEL NUMBER: 115.00.00.021.00

SOURCE OF TITLE: DEED BOOK 361, PAGE 675

> FA NUMBER: 16147975

POD NUMBER: 23-157902 CHECKED BY: MEP DRAWN BY: ADM SURVEY DATE: 8.24.23 PLAT DATE: 8.30.23

SITE SURVEY

THIS DOES NOT REPRESENT A **BOUNDARY SURVEY OF THE** PARENT PARCEL

SHEET NUMBER: (4 pages)

LEGAL DESCRIPTION, PARCEL NO. 115.00.00.021.00, DEED BOOK 361, PAGE 675 (NOT FIELD SURVEYED)

ALL THAT PARCEL OF LAND IN THE COUNTY OF GRAVES AND COMMONWEALTH OF KENTUCKY AS MORE FULLY DESCRIBED IN DEED BOOK 361 PAGE 675 AND PARCEL #115.00.00.021.00. BEING KNOWN AND DESIGNATED AS:

PARCEL NO. 1: BEING 4 ACRES OFF OF THE EAST SIDE OF A 60 ACRE. MORE OR LESS, TRACT CONVEYED TO CRATE BOYD AND WIFE. HAZEL BOYD, BY DEED FROM OLLIE MCNEILL, SINGLE, DATED APRIL 28, 1965, RECORDED APRIL 28, 1956, IN DEED BOOK 160, PAGE 605, GRAVES COUNTY COURT CLERK'S OFFICE, AND BEING ALL OF SAID 60 ACRE TRACT LYING EAST FROM THE CENTER OF THE CREEK AND SAID 4 ACRES IS BOUNDED ON THE EAST BY DAVID GIBSON, ON TEH SOUTH BY POWELL AND WHAT WAS FORMERLY THE MCNEILL TRACT, AND ON THE WEST BY THE CENTER OF THE CREEK.

PARCEL NO. II: BEING 3-1/2 ACRES OF LAND MORE OR LESS OUT OF THE NORTHWEST CORNER OF A 22 ACRE AND 151 POLE TRACT OF LAND, AND BEING PART OF THE N E & N W QRS. OF SEC. 19 T 5 R 2 E. THE 3-1/2 ACRES OF LAND HEREIN CONVEYED BY THIS DEED IS DESCRIBED AND BOUNDED AS FOLLOWS: BEGINNING IN THE CENTER OF THE MAYFIELD AND PADUCAH ROAD OR THE MAYFIELD AND PADUCAH ROAD OR THE MAYFIELD AND HARDMONEY ROAD ON THE WEST LINE OF SAID TRACT AND ON THE SOUTH LINE OF H.A. BOYD'S LAND; THENCE SOUTH ALONG THE CENTER OF SAID ROAD 25 POLES TO A STAKE; THENCE WEST 23 POLES MORE OR LESS TO THE WEST LINE OF SAID TRACT ON MERRITT COLLIER'S EAST LINE; THENCE NORTH ALONG SAID COLLIER'S EAST LINE 25 POLES TO THE NORTHWEST CORNER OF SAID 32 ACRE 151 POLE TRACT ON H.A. BOYD'S SOUTH LINE; THENCE EAST ALONG SAID H.A. BOYD'S SOUTH LINE 23 POLES MORE OR LESS TO THE BEGINNING CORNER.

THIS PARCEL IS BEING CONVEYED SUBJECT TO A LIFE ESTATE TOGETHER WITH ACCESS THERETO ON THE TWO DWELLING HOUSES AND A CAR GARAGE LOCATED ON THIS PARCEL

PARCEL NO. III: BEING 2 ACRES OF LAND IN THE NE & N W QUARTERS OF SEC. 19 T 5 R 2 E AND COMING OUT OF THE NORTH EAST CORNER OF THE 13 ACRES AND 32 SQUARE POLES OF LAND, MORE OR LESS, CONVEYED TO MARY T. COLLIER, DEED BOOK 59, PAGE 7 IN THE GRAVES COUNTY COURT CLERK'S OFFICE.

THE 2 ACRES, MORE OR LESS, CONVEYED IS MORE PARTICULARLY DESCRIBED AS BEGINNING AT THE NORTH EAST CORNER OF THE SAID 13 ACRES AND 32 SQUARE POLES OF LAND; THENCE SOUTH 87° W FOLLOWING THE OLD FENCE ROW. 27 POLES TO A STAKE WHERE ANOTHER OLD FENCE ROW STRIKES THIS LINE: THENCE NORTH 3° W FOLLOWING THE OLD FENCE ROW. 14 POLES AND 5 FEET TO THE NORTH LINE OF THE SAID 13 ACRES AND 32 SQUARE POLES: THENCE NORTH 87° E 27 POLES TO THE BEGINNING CORNER. CONTAINING AS AFORESAID, 2 ACRES OF LAND, MORE OR LESS,

PARCEL NO. IV: BEING 3 ACRES OF LAND IN THE N E AND N W QUARTERS OF SECTION 19 T 5 R 2 E AND COMING OUT OF THE NORTH EAST CORNER OF THE 13 ACRES AND 32 SQUARE POLES OF LAND CONVEYED TO MARY T. COLLIER, DEED BOOK 59, PAGE 7 AND THE 3 ACRES CONVEYED IS DESCRIBED AS BEGINNING AT THE NORTHWEST CORNER OF THE 2 ACRES CONVEYED BY GRANTOR TO GRANTEE ON OCTOBER 5, 1944, RECORDED IN DEED BOOK 130, PAGE 429; THENCE SOUTH WITH THE WEST LINE OF SAID 2 ACRES TO THE SOUTH WEST CORNER OF SAME. A FENCE; THENCE WEST WITH THE FENCE TO A DITCH; THENCE NORTH WITH THE DITCH TO THE NORTH LINE OF TRACT AND SOUTH LINE OF LAND OWNED BY CRATE BOYD; THENCE EAST WITH THIS LINE TO THE BEGINNING. CONTAINING 3 ACRES OF LAND, MORE OR LESS.

PARCEL NO. V: BEING 45 ACRES OF LAND, MORE OR LESS, IN THE N E & NW QUARTERS OF SEC. 19 T 5 R 2 E AND MORE PARTICULARLY DESCRIBED AS BEGINNING IN THE CENTER OF A DITCH, AT THE NORTH EAST CORNER OF THE DOWER ALLOTTED TO MRS. BOYD; THENCE SOUTH 87° W 194 POLES 18-1/2 LINKS TO THE NORTH WEST CORNER OF THE 10 ACRE TRACT; THENCE SOUTH 3° E 38 POLES AND 6 LINKS TO THE SO1ITH WEST CORRIER OF THE 10 ACRE TRACT; THENCE NORTH 87° E 194 POLES 18~1/2 LINKS TO THE SOUTH EAST CORNER OF THE 20 ACRE TRACT; THENCE NORTH 5° W 39 POLES AND I LINK TO THE BEGINNING.

THE 10 ACRE TRACT AND THE 20 ACRE TRACT MENTIONED ABOVE AND INCLUDED II\ THE ABOVE DESCRIPTION ARE THE SAME THAT WERE CONVEYED TO H.A. BOYD BY F.H. BOYD BY DEED DATED JULY 16, 1918, RECORDED IN DEED BOOK 64, PAGE 527, WHICH ALSO INCLUDED AN INTEREST IN A 16 FOOT ROADWAY, WHICH INTEREST IN SAID ROADWAY IS ALSO INCLUDED IN THE ABOVE DESCRIPTION AND IS CONVEYED BY THIS DEED.

15 ACRES OF THE ABOVE DESCRIBED LAND WHICH LIES SOUTH OF THE 16 FOOT ROADWAY, AND BETWEEN THE 20 ACRE TRACT AND THE 10 ACRE TRACT INCLUDED IN THE ABOVE DESCRIPTION, WAS CONVEYED TO H.A. BOYD BY J.E. CARMAN, SPECIAL COMMISSIONER, BY DEED DATED MARCH 4, 1915, RECORDED IN DEED BOOK 59, PAGE 333, ALL IN THE GRAVES COUNTY COURT CLERK'S OFFICE

FOR SURVEYOR'S RECORD OF THE LAND ABOVE DESCRIBED, SEE SURVEYOR'S RECORD BOOK 1, PAGE 440, GRAVES COUNTY COURT CLERK'S OFFICE.

EXCEPT: THERE IS EXCEPTED OFF OF THE 45 ACRE PARCEL DESCRIBED ABOVE A PARCEL OF LITND CONVEYED BY CRATE BOYD, TO JOHN ALLEN BOYD, DATED AUGUST 25, 1964, RECORDED SEPTEMBE1- 12, 1964, IN DEED BOOK 192, PAGE 492, GRAVES COUNTY COURT CLERK'S OFFICE SAID REAL ESTATE

"BEING A STRIP OF LAND 9 RODS EAST AND WEST AND 18 ROD, NORTH AND SOUTH AND SOUTH AND LYING IMMEDIATELY WEST OF A LOT CONVEYED TO JOHN ALLEN BOYD BY CRATE BOYD AND WIFE, HAZEL BOYD BY DEED DATED MARCH 24, 1951, RECORDED IN DEED BOOK 149, PAGE 347, GRAVES COUNTY COURT CLERK'S OFFICE, AND BEING MORE PARTICULARLY DESCRIBED AS FOLLOWS:

BEGINNING AT A STAKE ON THE NORTHWEST CORNER OF A LOT CONVEYED LO .JOHN ALLEN BOYD BY CRATE BOYD AND WIFE BY DEED DATED MARCH 24, 1951, DEED BOOK 149, PAGE 347, GRAVES COUNTY COURT CLERK'S OFFICE; THENCE IN A WESTERLY DIRECTION WITH THE SOUTH LINE OF THE S.F. DAVIDSON FARM NOW OWNED BY HEATH 9 RODS TO A STAKE; THENCE IN A SOUTHERLY DIRECTION PARALLEL WITH THE WEST LINE OF THE LOT CONVEYED TO JOHN ALLEN BOYD IN DEED BOOK 149, PAGE 347, GRAVES COUNTY COURT CLERK'S OFFICE, 18 RODS TO A STAKE; THENCE IN AN EASTERLY DIRECTION 9 RODS TO A STAKE, SAID STAKE BEING THE SOUTHWEST CORNER OF THE LOT CONVEYED TO JOHN ALLEN BOYD IN DEED BOOK 149, PAGE 347, GRAVES COUNTY COURT CLERK'S OFFICE; THENCE IN A NORTHERLY DIRECTION ALONG THE WEST LINE OF THE LOT CONVEYED TO JOHN ALLEN BOYD BY DEED FROM C.-ATE BOYD AND WIFE IN DEED BOOK 149, PAGE 347, GRAVES COUNTY COURT CLERK'S OFFICE, 18 RODS TO THE POINT OF BEGINNING, THE STRIP OF LAND ABOVE CONVEYED IS PART OF THE SE OR, OF SEC. 19 T 5 R 2 E.

THERE IS ALSO EXCEPTED OFF OF THE ABOVE DESCRIBED REAL ESTATE A PARCEL OF LAND 106 FEET NORTH AND 288 FEET EAST AND WEST THAT LIES IMMEDIATELY SOUTH OF THE PREVIOUS EXCEPTION MENTIONED ABOVE DESCRIBED IN DEED BOOK 192, PAGE 492, GRAVES COUNTY COURT CLERK'S OFFICE, WHICH FRONTS ON THE DOGWOOD AND WADESBORO ROAD FROM THE WEST EDGE OF SAID ROAD AND WAS CONVEYED TO JOHN ALLEN BOYD BY CRATE BOYD AND WIFE ON OR ABOUT THE YEAR 1969.

THERE IS ALSO EXCEPTED OFF OF THE 45 ACRE PARCEL MENTIONED ABOVE A PARCEL CONVEYED BY CRATE BOYD AND WIFE TO JOHN ALLEN BOYD AND WIFE DATED MARCH 29, 1974, IN DEED BOOK 244, PAGE 480, GRAVES COUNTY COURT CLERK'S OFFICE, SAID PARCEL EXCEPTED BEING MORE

"BEING A PARCEL OF LAND THAT LIES IMMEDIATELY WEST OF A PARCEL CONVEYED TO JOHN ALLEN BOYD IN DEED BOOK 192, PAGE 492, GRAVES COUNTY COURT CLERK'S OFFICE, AND BEING MORE PARTICULARLY DESCRIBED AS FOLLOWS:

REGINNING AT A STAKE AT THE NORTHWEST CORNER OF THE PARCEL CONVEYED TO JOHN ALLEN BOYD IN DEED BOOK 192 PAGE 492 GRAVES COLINTY COLIRT CLERK'S OFFICE: THENCE IN A SOLITHERLY DIRECTION ALONG THE WEST LINE OF THE PARCEL CONVEYED TO JOHN ALLEN BOYD IN DEED BOOK 192 PAGE 492 GRAVES COUNTY COURT CLERK'S OFFICE, 337 FEET TO A STAKE, SAID STAKE BEIR1G THE SOUTHWEST CORNER OF THE PARCEL CONVEYED TO JOHN ALLEN BOYD IN DEED BOOK 192, PAGE 492, GRAVES COUNTY COURT CLERK'S OFFICE; THENCE IN A WESTERLY DIRECTION 462 FEET TO A STAKE; THENCE IN A NORTHERLY DIRECTION PARALLEL WITH THE WEST LINE OF THE PARCEL CONVEYED TO JOHN ALLEN BOYD IN DEED BOOK 192. PAGE 492. GRAVES COUNTY COURT CLERK'S OFFICE, 337 FEET TO A STAKE: THENCE IN AN EASTERLY DIRECTION 462 FEET TO THE POINT OF BEGINNING.

PARCEL NO. VI: 40 ACRES OF LAND, MORE OR LESS, BEGINNING AT THE S W CORNER OF FRANK DAVIDSON TRACT OF LAND; THENCE SOUTH 88°W 22 POLES IN CENTER OF COLLIER CREEK; THENCE SOUTH 5° E 5 POLES; THENCE SOUTH 83° W WITH MEANDERINGS OF SAID CREEK 79 POLES 19 LINKS TO A STONE: THENCE SOUTH 3° E 54 POLES 18 LINKS TO A STONE: THENCE NORTH 88° E 9 POLES 16 LINKS TO A STONE: THENCE NORTH 88° E 9 POLES 16 LINKS TO A STONE: THENCE NORTH 88° E 30 POLES 16 LINKS TO A STONE: THENCE NORTH 88° E 30 POLES 18 LINKS TO A STONE RESPONDENCE NORTH 88° E 30 POLES 18 LINKS TO A STONE RESPONDENCE NORTH 88° E 30 POLES 18 LINKS TO A STONE RESPONDENCE NORTH 88° E 30 POLES 18 LINKS TO A STONE RESPONDENCE NORTH 88° E 30 POLES 18 LINKS TO A STONE RESPONDENCE NORTH 88° E 30 POLES 18 LINKS TO A STONE RESPONDENCE NORTH 88° E 30 POLES 18 LINKS TO A STONE RESPONDENCE NORTH 88° E 30 POLES 18 LINKS TO A STONE RESPONDENCE NORTH 88° E 30 POLES 18 LINKS TO A STONE RESPONDENCE NORTH 88° E 30 POLES 18 LINKS TO A STONE RESPONDENCE NORTH 88° E 30 POLES 18 LINKS TO A STONE RESPONDENCE NORTH 88° E 30 POLES 18 LINKS TO A STONE RESPONDENCE NORTH 88° E 30 POLES 18 LINKS TO A STONE RESPON POLES AND 21 LINKS TO THE BEGINNING CORNER, CONTAINING AS AFORESAID 40 ACRES, MORE OR LESS, OF LAND IN SAID BOUNDARY, BEING A PORTION OF THE SAME LAND CONVEYED TO F.H. BOYD BY DEED OF DATE JULY 16, 1918, OF RECORD IN DEED BOOK 64, PAGE 525.

PARCEL NO. VII: BEGINNING AT A STAKE ON JOE CAMBELLA CAST LINE WHICH IS THE WEST LINE OF SEC. 19 T 5 R 2 E, THENCE N 30" W WITH SAID TOWNSHIP LINE 48 POLES TO A. STAKE IN THE CENTER OF A CREEK WHICH IS SAM MCNEILL'S SOUTH LINE; THENCE WITH THE MEANDERINGS OF SAID CREEK 73 POLES MORE OR LESS TO A ROCK; THENCE S 30° E 49 POLES AND 8 LINKS TO A ROCK ON THE NORTH LINE OF NANCY J. BOYD'S HOMESTEAD; THENCE S 87° WITH SAID HOMESTEAD LINE 72 POLES TO THE BEGINNING CORNER CONTAINING 24 ACRES MORE OR LESS.

BEING THE SAME REAL ESTATE CONVEYED TO DATHA DAVIS AND HUSBAND, THOMAS H, DAVIS BY DEED FROM CRATE BOYD AND WIFE, HAZEL BOYD, DATED MARCH 28, 1974, AND RECORDED MARCH 29, 1974 IN DEED BOOK 244, PAGE 482, GRAVES COUNTY COURT CLERK'S OFFICE.

PARCEL NO. VIII: BEING 10 ACRES, MORE OR LESS, OF THE NORTH SIDE OF A 32 ACRE TRACT DESCRIBED IN DEED BOOK 145, PAGE 306, AND THE PART CONVEYED BY THIS DEED IS MORE PARTICULARLY DESCRIBED AS BEGINNING AT A STAKE IN THE CENTER OF THE HARDMONEY DOGWOOD ROAD AT A POINT WHICH IS THE SOUTH EAST CORNER OF THE CRATE BOYD PLACE; THENCE NORTH ALONG THE CENTER OF SAID ROAD 25 RODS TO THE CRATE BOYD PROPERTY OF THE DAVIDSON PROPERTY OF A STAKE;

BEING THE SAME REAL ESTATE CONVEYED TO DATHA BOYD DAVIS BY DEED FROM CRATE BOYD AND WIFE, HAZEL BOYD, DATED APRIL 5, 1952, AND RECORDED OCTOBER 18, 1952 IN DEED BOOK 153, PAGE 521, GRAVES COUNTY COURT CLERK'S OFFICE.

PARCEL NUMBER: 115.00.00.021.00

BY FEE SIMPLE DEED FROM THOMAS H. DAVIS AND WIFE, DATHA DAVIS, RESERVING A LIFE ESTATE IN PARCEL NO. 1 AND PARCEL NO. 2 AS SET FORTH IN DEED BOOK / PAGE: 361 / 675, DATED 06/04/1996, GRAVES COUNTY RECORDS, STATE OF KENTUCKY.

LAND SURVEYOR'S CERTIFICATE

I, MARK E. PATTERSON, HEREBY CERTIFY THAT I AM A LICENSED PROFESSIONAL LAND SURVEYOR LICENSED IN COMPILANCE WITH THE LAWS OF THE COMMONWEALTH OF KENTUCKY, I FURTHER CERTIFY THAT THIS PLAT AND THE SURVEY ON THE GROUND WERE PERFORMED BY PERSONS UNDER MY DIRECT SUPERVISION, AND THAT THE DIRECTIONAL AND LINEAR MEASUREMENTS BEING WITNESSED BY MONUMENTS SHOWN HEREON ARE TRUE AND CORRECT TO THE BEST OF MY KNOWLEDGE. THE "RURAL" SURVEY, AND THE PLAT ON WHICH IT IS BASED, MEETS ALL SPECIFICATIONS AS STATED IN KAR 201 18:150.



09/19/2023

DATE





PREPARED FOR:





REVISIONS

REV.	DATE	DESCRIPTION
Α	8.31.23	PRELIMINARY ISSUE
0	9.19.23	ISSUED AS FINAL

SITE INFORMATION:

KALER MILL STATE HIGHWAY - 1684 BOAZ, KY 42027 **GRAVES COUNTY**

PROPERTY OWNER: ROBERT O. & CYNTHIA M. DAVIS 5972 STATE ROUTE 849 E BOAZ, KY 42027

TAX PARCEL NUMBER: 115.00.00.021.00

SOURCE OF TITLE: DEED BOOK 361, PAGE 675

> FA NUMBER: 16147975

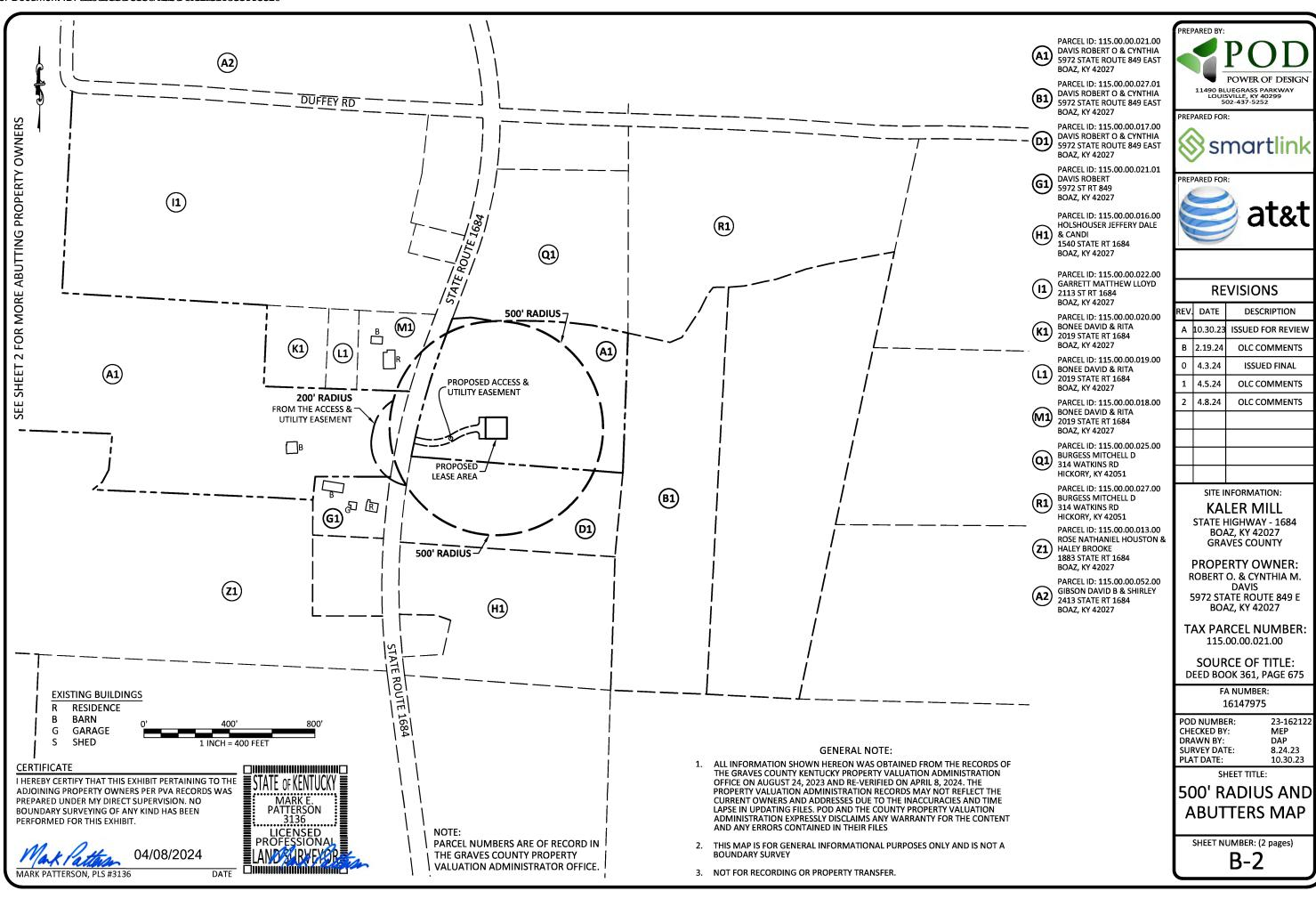
POD NUMBER 23-157902 CHECKED BY: MEP DRAWN BY: ADM SURVEY DATE: 8.24.23 PLAT DATE: 8.30.23

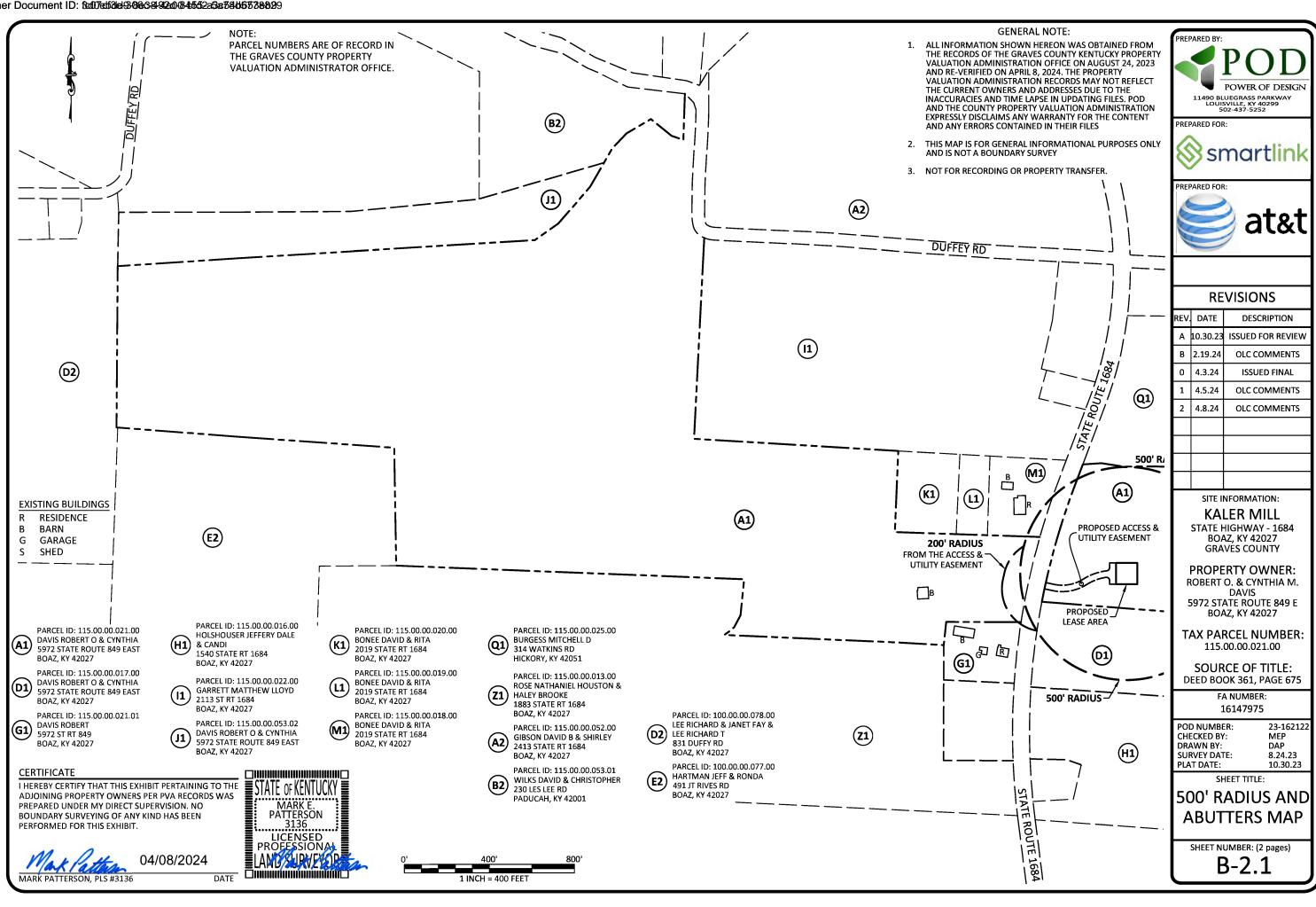
SHEET TITLE:

SITE SURVEY

THIS DOES NOT REPRESENT A **BOUNDARY SURVEY OF THE** PARENT PARCEL

SHEET NUMBER: (4 pages)





NOTES:

THE CONTRACTOR MUST PROVIDE CLOSE-OUT DOCUMENTS AT THE FINAL INSPECTION WALK

GENERAL REQUIREMENTS:

- THE CONTRACTOR SHALL GIVE ALL NOTICES AND COMPLY WITH ALL LAWS. ORDINANCES, RULES, REGULATIONS AND LAWFUL ORDERS OF ANY PUBLIC AUTHORITY MUNICIPAL AND UTILITY COMPANY, SPECIFICATIONS AND LOCAL AND STATE JURISDICTIONAL CODES BEARING ON THE PERFORMANCE OF THE WORK. THE WORK PERFORMED ON THE PROJECT AND THE MATERIALS INSTALLED SHALL BE IN STRICT ACCORDANCE WITH ALL APPLICABLE CODES. REGULATIONS AND
- THE ARCHITECT/ENGINEER HAVE MADE EVERY EFFORT TO SET FORTH IN THE CONSTRUCTION AND CONTRACT DOCUMENTS, THE COMPLETE SCOPE OF WORK. THE CONTRACTOR BIDDING THE JOB IS NEVERTHELESS CAUTIONED THAT MINOR OMISSIONS OR ERRORS IN THE DRAWINGS AND/OR SPECIFICATIONS SHALL NOT EXCUSE SAID CONTRACTOR FROM COMPLETING THE PROJECT AND IMPROVEMENTS IN ACCORDANCE WITH THE INTENT OF THESE DOCUMENTS
- THE CONTRACTOR OR BIDDER SHALL BEAR THE RESPONSIBILITY OF NOTIFYING (IN WRITING) AT&T'S REPRESENTATIVE OF ANY CONFLICTS, ERRORS OR OMISSIONS PRIOR TO THE SUBMISSION OF CONTRACTOR'S PROPOSAL OR PERFORMANCE OF WORK
- THE SCOPE OF WORK SHALL INCLUDE FURNISHING ALL MATERIALS, EQUIPMENT, LABOR AND ALL OTHER MATERIALS AND LABOR DEEMED NECESSARY TO COMPLETE THE WORK/PROJECT AS DESCRIBED HEREIN
- THE CONTRACTOR SHALL VISIT THE JOB SITE PRIOR TO THE SUBMISSION OF BIDS OR PERFORMING WORK AND FAMILIARIZE HIMSELF WITH THE FIELD CONDITIONS AND TO VERIFY THAT THE PROJECT CAN BE CONSTRUCTED IN ACCORDANCE WITH THE CONTRACT.
- THE CONTRACTOR SHALL OBTAIN AUTHORIZATION TO PROCEED WITH CONSTRUCTION PRIOR TO STARTING WORK ON ANY ITEM NOT CLEARLY DEFINED BY THE CONSTRUCTION DRAWINGS/CONTRACT
- THE CONTRACTOR SHALL INSTALL ALL EQUIPMENT AND MATERIALS ACCORDING TO THE MANUFACTURER'S/VENDOR'S SPECIFICATIONS UNLESS OTHERWISE NOTED OR WHERE LOCAL CODES OR ORDINANCES TAKE PRECEDENCE
- THE CONTRACTOR SHALL MAINTAIN A FULL SET OF CONSTRUCTION DOCUMENTS AT THE SITE, UPDATED WITH THE LATEST REVISIONS AND ADDENDUMS OR CLARIFICATIONS AVAILABLE FOR THE USE BY ALL PERSONNEL INVOLVED WITH THE PROJECT.
- 9. THE CONTRACTOR SHALL SUPERVISE AND DIRECT THE PROJECT DESCRIBED HEREIN, THE CONTRACTOR SHALL BE SOLELY RESPONSIBLE FOR ALL CONSTRUCTION MEANS, METHODS, TECHNIQUES, SEQUENCES AND PROCEDURES, AND FOR COORDINATING ALL PORTIONS OF THE WORK UNDER THE CONTRACT
- 10. THE CONTRACTOR SHALL BE RESPONSIBLE FOR OBTAINING ALL PERMITS AND INSPECTIONS WHICH MAY BE REQUIRED FOR THE WORK BY THE ARCHITECT/ENGINEER, THE STATE, COUNTY OR LOCAL GOVERNMENT AUTHORITY.
- THE CONTRACTOR SHALL MAKE NECESSARY PROVISIONS TO PROTECT EXISTING IMPROVEMENTS, EASEMENTS, PAVING, CURBING, ETC., DURING SHALL REPAIR ANY DAMAGE THAT MAY HAVE OCCURRED DUE TO CONSTRUCTION ON OR ABOUT THE PROPERT
- 12. THE CONTRACTOR SHALL KEEP THE GENERAL WORK AREA CLEAN AND HAZARD FREE DURING CONSTRUCTION AND DISPOSE OF ALL DIRT, DEBRIS/RUBBISH AND REMOVE EQUIPMENT NOT SPECIFIED AS REMAINING ON THE PROPERTY.
- 13. THE CONTRACTOR SHALL COMPLY WITH ALL PERTINENT SECTIONS OF THE APPLICABLE UILDING CODES AND ALL OSHA REQUIREMENTS AS THEY APPLY TO THIS PROJECT
- 14. THE CONTRACTOR SHALL NOTIFY AT&T'S REPRESENTATIVE WHERE A CONFLICT OCCURS ON ANY OF THE CONTRACT DOCUMENTS. THE CONTRACTOR IS NOT TO ORDER MATERIAL OR CONSTRUCT ANY PORTION OF THE WORK THAT IS IN CONFLICT UNTIL THAT CONFLICT IS RESOLVED BY AT&T'S REPRESENTATIVE
- THE CONTRACTOR SHALL VERIFY ALL DIMENSIONS, ELEVATIONS.
- 16. THE CONTRACTOR SHALL NOTIFY THE RF ENGINEER FOR ANTENNA AZIMUTH VERIFICATION (DURING ANTENNA INSTALLATION) PRIOR TO COORDINATING SITE SWEEPING
- THE CONTRACTOR SHALL SUBMIT, AT THE END OF THE PROJECT, A COMPLETE SET OF AS-BUILT DRAWINGS TO AT&T'S PROJECT MANAGER

SITE WORK AND DRAINAGE

EARTHWORK, EXCAVATION AND GRADING

PART 1 GENERAL

- 1.01 WORK INCLUDED: REFER TO SURVEY AND SITE PLAN FOR WORK INCLUDED. 1.02 RELATED WORK
- A. CONSTRUCTION OF EQUIPMENT FOUNDATIONS
- B. INSTALLATION OF ANTENNA SYSTEM C SITE PREPARATION
- 1.03 DESCRIPTIONS
- A ACCESS BOAD TURNAROUND AREAS AND SITES ARE CONSTRUCTED TO PROVIDE A WELL DRAINED, EASILY MAINTAINED, EVEN SURFACE FOR MATERIAL AND EQUIPMENT DELIVERIES AND MAINTENANCE PERSONNEL ACCESS
- 1.04 QUALITY ASSURANCE
- A. APPLY SOIL STERILIZER IN ACCORDANCE WITH MANUFACTURER'S RECOMMENDATION (USE AS NEEDED)
- B. VEGETATION LANDSCAPING, IF INCLUDED WITHIN THE CONTRACT WILL BE PLACED AND MAINTAINED AS RECOMMENDED BY NURSERY INDUSTRY STANDARDS

1.05 SEQUENCING

- A. CONTRACTOR IS RESPONSIBLE FOR LAYOUT AND CONSTRUCTION STAKING.
- B. GRUB THE COMPLETE ROAD AND SITE AREA PRIOR TO FOUNDATION CONSTRUCTION OR PLACEMENT OF BACK FILL OR SUB-BASE MATERIAL
- C. CONSTRUCT TEMPORARY CONSTRUCTION ZONE ALONG ACCESS DRIVE.
- D. THE SITE AREA WILL BE BROUGHT TO SUB-BASE COURSE ELEVATION AND THE ACCESS ROAD TO BASE COURSE FLEVATION PRIOR TO FORMING FOUNDATIONS
- E. APPLY SILT STERILIZER PRIOR TO PLACING BASE MATERIALS.
- F. JEREQUIRED, GRADE SEED, FERTILIZE AND MULICH DISTURBED AREAS IMMEDIATELY AFTER BRINGING THE SITE AND ACCESS ROAD TO BASE FLEVATION, WATER TO ENSURE GROWTH.
- G REMOVE EXCESS GRAVEL FROM TEMPORARY CONSTRUCTION ZONE
- H. AFTER APPLICATIONS OF FINAL SURFACES, APPLY SOIL STERILIZER TO THE STONE SURFACES. 1.06 SUBMITTALS

A BEFORE CONSTRUCTION

- 1. IF LANDSCAPING IS APPLICABLE TO THE CONTRACT, SUBMIT TWO COPIES OF THE LANDSCAPING PLAN UNDER NURSERY LETTERHEAD. IF A LANDSCAPE ALLOWANCE IS INCLUDED IN THE CONTRACT, PROVIDE AN ITEMIZED LISTING OF PROPOSED COSTS UNDER NURSERY LETTERHEAD (REFER TO SITE PLAN FOR LANDSCAPING REQUIREMENT).
- SUBMIT FOR APPROVAL, 1/2 CUBIC FOOT OF THE PROPOSED SURFACE COURSE MATERIAL.
- LANDSCAPING WARRANTY STATEMENT, IF REQUIRED

PART 2 PRODUCTS

2.01 MATERIALS

- A. ROAD AND SITE MATERIALS: FILL MATERIAL SHALL BE ACCEPTABLE. SELECT FILL AND SHALL BE IN ACCORDANCE WITH LOCAL DEPARTMENT OF HIGHWAY AND PUBLIC TRANSPORTATION STANDARD SPECIFICATIONS.
- B. SOIL STERILIZER SHALL BE EPA REGISTERED OF LIQUID COMPOSITION AND OF PRE-EMERGENCE DESIGN
- C. SOIL STABILIZER FABRIC SHALL BE MIRAFI OR EQUAL 500% AT ACCESS ROAD AND SOAK AT COMPOUND
- D. GRAVEL FILL: WELL GRADED, HARD, DURABLE, NATURAL SAND AND GRAVEL, FREE FROM ICE. AND SNOW, ROOTS, SOD RUBBISH, AND OTHER DELETERIOUS OR ORGANIC MATTER. MATERIAL SHALL CONFORM TO THE FOLLOWING GRADATION REQUIREMENTS:

U.S. SIEVE NO. PASSING BY WEIGHT

4"	100
1/2"	50-85
#4	40-75
#10	30-60
#40	10-30
#100	5-20
#200	0-5

GRAVEL FILL TO BE PLACED IN LIFTS OF 9" MAXIMUM THICKNESS AND COMPACTED TO

2.02 EQUIPMENT

- A. COMPACTION SHALL BE ACCOMPLISHED BY MECHANICAL MEANS. LARGER AREAS SHALL BE COMPACTED BY SHEEP'S FOOT, VIBRATORY OR RUBBER TIED ROLLERS WEIGHING AT LEAST 5 TONS. SMALLER AREAS SHALL BE COMPACTED BY POWER-DRIVER, HAND-HELD TAMPER.
- B. PRIOR TO OTHER EXCAVATION AND CONSTRUCTION EFFORTS, GRUB ORGANIC MATERIAL TO A MINIMUM OF 6" BELOW ORIGINAL GROUND LEVEL.
- C. UNLESS OTHERWISE INSTRUCTED BY AT&T, REMOVE TREES, BRUSH AND DEBRIS FROM THE PROPERTY TO AN AUTHORIZED DISPOSAL LOCATION.
- D. PRIOR TO PLACEMENT OF FILL OR BASE MATERIALS, ROLL THE SOIL
- E. WHERE UNSTABLE CONDITIONS ARE ENCOUNTERED. LINE THE RUBBED AREAS WITH STABILIZER MAT PRIOR TO PLACEMENT OF FILL OR BASE MATERIAL.

PART 3 EXECUTION

3.30 INSTALLATION

- A. THE SITE AND TURNAROUND SHALL BE AT THE SUB-BASE COURSE ELEVATION PRIOR TO FORMING FOUNDATIONS. GRADE OR FILL THE SITE AND ACCESS ROAD AS REQUIRED TO PRODUCE EVEN DISTRIBUTION OF SPOILS RESULTING FROM FOLINDATION EXCAVATIONS. THE RESULTING GRADE SHALL CORRESPOND WITH SAID SUB-BASE COURSE. ELEVATIONS ARE TO BE CALCULATED FROM FINISHED GRADES OR SLOPES INDICATED.
- B. CLEAR EXCESS SPOILS, IF ANY, FROM JOB SITE AND DO NOT SPREAD BEYOND THE LIMITS OF THE LEASE PROPERTY UNLESS AUTHORIZED BY PROJECT MANAGER.
- C. DO NOT CREATE DEPRESSIONS WHERE WATER MAY POND
- D. SEED, FERTILIZER AND STRAW COVER SHALL BE APPLIED TO ALL OTHER DISTURBED AREAS AND DITCHES, DRAINAGE SWALES, NOT OTHERWISE RIPRAPPED.
- E. IF A DITCH LIES WITH SLOPES GREATER THAN TEN PERCENT, MOUNT DIVERSIONARY HEADWALLS IN THE DITCH FOR 6'-0" ABOVE THE CULVERT ENTRANCE
- F. SEED AND FERTILIZER SHALL BE APPLIED TO SURFACE CONDITIONS WHICH WILL ENCOURAGE ROOTING RAKE AREAS TO BE SEEDED TO EVEN THE SURFACE AND TO LOOSEN THE SOIL
- G. SOW SEEDS IN TWO DIRECTIONS IN TWICE THE QUANTITY RECOMMENDED BY THE SEED
- H. IT IS THE CONTRACTOR'S RESPONSIBILITY TO ENSURE GROWTH OF SEEDED AND LANDSCAPED AREAS BY WATERING TO THE POINT OF RELEASE FROM THE CONTRACT. CONTINUE TO REWORK BARE AREAS UNTIL COMPLETE COVERAGE IS OBTAINED.

3.04 FIELD QUALITY CONTROL

A. COMPACTION SHALL BE 90% STANDARD PROCTOR DENSITY IN ACCORDANCE WITH ASTM D-1557 FOR SITE WORK AND 95% STANDARD PROCTOR DENSITY UNDER SLAB AREAS. AREAS OF SETTLEMENT WILL BE EXCAVATED AND REFILLED AT CONTRACTOR'S EXPENSE

3.05 PROTECTION

- A. PROTECT SEEDED AREAS FROM EROSION BY SPREADING STRAW TO A UNIFORM LOOSE DEPTH OF 1"-2", STAKE AND TIE DOWN AS REQUIRED. USE OF EROSION CONTROL MESH OR MULCH NET
- B. ALL EXPOSED AREAS SHALL BE PROTECTED AGAINST WASHOUTS AND SOIL EROSION, STRAW BALES SHALL BE PLACED AT THE INLET APPROACH TO ALL NEW OR EXISTING CULVERTS.

EROSION AND SEDIMENT CONTROL NOTES:

- 1. UNLESS OTHERWISE INDICATED, ALL VEGETATIVE AND STRUCTURAL EROSION AND SEDIMENT CONTROL PRACTICES WILL BE CONSTRUCTED AND MAINTAINED ACCORDING TO MINIMUM STANDARDS AND SPECIFICATIONS OF THE EPA "STORMWATER MANAGEMENT FOR CONSTRUCTION ACTIVITIES" MANUAL, (LATEST EDITION).
- ALL EROSION AND SEDIMENT CONTROL MEASURES ARE TO BE PLACED PRIOR TO OR AS THE FIRST STEP OF CLEARING, ADD MEASURES AS NECESSARY AS DISTURBANCES INCREASE AS PART OF THE PHASED CONSTRUCTION
- A COPY OF THE APPROVED EROSION AND SEDIMENT CONTROL PLAN, ALONG WITH THE APPROVED NOTICE OF INTENT AND STORMWATER POLLUTION PREVENTION PLAN SHALL BE MAINTAINED ON THE SITE AT ALL TIMES.
- PRIOR TO COMMENCING LAND DISTURBING ACTIVITIES IN AREAS OTHER THAN INDICATED ON THESE PLANS (INCLUDING BUT NOT LIMITED TO, OFF-SITE BORROW OR WASTE AREAS), THE CONTRACTOR SHALL SUBMIT A SUPPLEMENTARY EROSION CONTROL PLAN TO THE OWNER FOR REVIEW AND APPROVAL BY THE PLAN APPROVING AUTHORITY
- THE CONTRACTOR IS RESPONSIBLE FOR INSTALLATION OF ANY ADDITIONAL EROSION CONTROL MEASURES NECESSARY TO PREVENT EROSION AND SEDIMENTATION AS DETERMINED BY THE PLAN APPROVING AUTHORITY
- ALL DISTURBED AREAS ARE TO DRAIN TO APPROVED SEDIMENT CONTROL MEASURES FINAL STABILIZATION IS ACHIEVED
- DURING DEWATERING OPERATIONS, WATER WILL BE PUMPED INTO AN APPROVED FILTERING DEVICE
- CONSTRUCTION SHALL BE SEQUENCED TO MINIMIZE EXPOSURE TIME OF CLEARED SURFACE AREA EROSION AND SEDIMENT CONTROL MEASURES SHALL BE IN PLACE AND FUNCTIONAL PRIOR TO EARTH MOVING OPERATIONS. ALL CONTROL MEASURES SHALL BE CHECKED AND REPAIRED AS NECESSARY, AND AT MAXIMUM 14 CALENDAR DAYS IN DRY PERIODS AND WITHIN 24 HOURS AFTER ANY RAINFALL EXCEEDING 0.5 INCH WITHIN A 24 HOUR PERIOD.
- THE CONTRACTOR SHALL DESIGNATE IN WRITING THE NAME AND PHONE NUMBER OF THE INDIVIDUAL RESPONSIBLE FOR EROSION AND SEDIMENT CONTROLS.
- 10. PRE-CONSTRUCTION VEGETATIVE GROUND COVER SHALL NOT BE REMOVED MORE THAN 20 CALENDAR DAYS PRIOR TO GRADING. ALL GRADED AREAS EXPECTED TO REMAIN UNFINISHED FOR MORE THAN 30 CALENDAR DAYS SHALL BE COVERED WITH TEMPORARY GRASS, SOD. STRAW, MULCH OR FABRIC MATS. PERMANENT SOIL STABILIZATION SHALL BE INSTALLED WITHIN 15 CALENDAR DAYS OF FINAL GRADING.
- 11. THE CONTRACTOR SHALL MAINTAIN RECORDS OF EROSION CONTROL INSPECTIONS AND REPAIRS FOR A MINIMUM OF 3 YEARS AFTER CONSTRUCTION COMPLETION.
- 12. MULCHING SHALL CONSIST OF LOOSE HAY OR STRAW APPLIED AT THE RATE OF 2 TONS/ACRE.
- 13. THE CONTRACTOR SHALL REMOVE SEDIMENT FROM TRAPS, SILT FENCES, SEDIMENT PONDS, ETC. AS NECESSARY AND WHEN CAPACITY HAS BEEN REDUCED BY 50%
- 14. STOCKPILES SHALL BE STABILIZED AND PROTECTED FROM EROSION.



PREPARED FOR:





575 MOROSGO DRIVE

ATLANTA, GA 30324-3300



EN PERMIT: 3594

ZONING DRAWINGS

REV.	DATE	DESCRIPTION
A	11/02/23	PRELIM ISSUE
0	03/05/24	CONSTRUCTION
1	04/10/24	CONSTRUCTION

SITE NAME KALER MILL

SITE INFORMATION: 1950 STATE ROUTE 1684 BOAZ, KY 42027 **GRAVES COUNTY**

> FA NUMBER 16147975

> > USID: 329278

POD PROJECT NUMBER: DRAWN BY CHECKED BY DATE

23-157797 FW MEP 04/10/24

SHEET TITLE:

GENERAL NOTES & SPECIFICATIONS

SHEET NUMBER:

GN-1

SPECIAL CONSTRUCTION — ANTENNA INSTALLATION

PART 1 GENERAL

1.01 CODES REQUIREMENTS

- A. INSTALL ANTENNA, COAXIAL CABLES, TMA'S, GROUNDING SYSTEM, AND ALL OTHER EQUIPMENT SHOWN ON THESE DRAWINGS OR THE AT&T RF DESIGN IN ACCORDANCE WITH DRAWINGS AND SPECIFICATIONS IN EFFECT AT THE PROJECT LOCATION AND RECOMMENDATIONS OF STATE AND LOCAL BUILDING CODES HAVING JURISDICTION OVER SPECIFIC PORTIONS OF WORK. THESE CODES INCLUDE, BUT ARE NOT LIMITED TO THE FOLLOWING:
- EIA ELECTRONIC INDUSTRIES ASSOCIATION RS-22. STRUCTURAL STANDARDS FOR STEEL ANTENNA TOWERS AND ANTENNA SUPPORTING STRUCTURES.
- FAA FEDERAL AVIATION ADMINISTRATION ADVISORY CIRCULAR AC 70/7480—IH, CONSTRUCTION MARKING AND LIGHTING.
- FCC FEDERAL COMMUNICATION COMMISSION RULES AND REGULATIONS FORM 715, OBSTRUCTION MARKING AND LIGHTING SPECIFICATION FOR ANTENNA STRUCTURES.
- AISC AMERICAN INSTITUTE OF STEEL CONSTRUCTION FOR STRUCTURAL JOINTS USING ASTM 1325 OR A490 BOLTS.
- 5. NEC NATIONAL ELECTRIC CODE ON TOWER LIGHTING KITS.
- 6. UL UNDERWRITER'S LABORATORIES APPROVED ELECTRICAL PRODUCTS.
- IN ALL CASES, PART 77 OF THE FAA RULES AND PARTS 17 AND 22 OR THE FCC RULES ARE APPLICABLE AND IN THE EVENT OF CONFLICT, SUPERSEDE ANY OTHER STANDARDS OR SPECIFICATIONS
- 8. LIFE SAFETY CODE NFPA, LATEST EDITION.

1.02 WORK INCLUDED

- A. INSTALLATION OF GALVANIZED STEEL ANTENNA MOUNTS AS INDICATED ON DRAWINGS.
- B. INSTALLATION OF GALVANIZED STEEL CABLE LADDER AS INDICATED ON DRAWINGS.
- C. INSTALLATION OF ALL ANTENNAS, TMA'S, COAXIAL CABLES, AND OTHER EQUIPMENT AS SPECIFIED ON THE AT&T RF DESIGN.
- D. INSTALLATION OF PROPER GROUNDING FOR LINES, ANTENNAS AND OTHER NEW EQUIPMENT.
- E. TESTING OF ALL LINES, ANTENNAS, AND OTHER EQUIPMENT PER AT&T SPECIFICATIONS.
- F. DAILY CLEAN UP AND REMOVAL OF ALL DEBRIS, EXCESS MATERIALS, AND TRASH FROM THE SITE.

G. RELATED WORK

- FURNISH THE FOLLOWING WORK AS SPECIFIED IN CONSTRUCTION DOCUMENTS, BUT COORDINATE WITH OTHER TRADES PRIOR TO BID:
 - a. FLASHING OF OPENINGS INTO OUTSIDE WALLS
 - b. SEALING AND CAULKING ALL OPENINGS.
 - c. PAINTING.
 - d. CUTTING AND PATCHING.

1.03 GENERAL

- A. NO WORK SHALL BE PERFORMED ON THE SITE BY THE CONTRACTOR WITHOUT A FINAL RE CONFIGURATION SHEET.
- B. CONTRACTOR IS RESPONSIBLE TO REVIEW AND ADHERE TO RF EXPOSURE OCCUPATIONAL M.O.P. PROVIDED BY OWNER.

PART 2 PRODUCTS

2.01 EQUIPMENT

- A. UNLESS SPECIFIED OTHERWISE BY OWNER, ANTENNAS, COAXIAL CABLES, TMA'S, JUMPERS, CONNECTORS, GROUND KITS, AND ATTACHMENT HARDWARE ARE FURNISHED BY OTHERS UNDER SEPARATE CONTRACT.
- B. ALL WEATHERPROOFING TO BE SUPPLIED BY CONTRACTOR.

PART 3 EXECUTION

ROLINSTALLATION

- A. ANY EXISTING CONDITIONS THAT WOULD PREVENT THE INSTALLATION OF THE MOUNTS, COAXIAL CABLES, ANTENNAS, OR ANY OTHER EQUIPMENT TO BE INSTALLED ACCORDING TO THE SPECIFIED RE CONFIGURATION OR THAT WOULD CAUSE SHADOWING, SHALL BE BROUGHT TO THE ATTENTION OF THE CONSTRUCTION MANAGER IMMEDIATELY.
- B. THE CONTRACTOR SHOULD CHECK TO VERIFY THAT NO PART OF THE TOWER STRUCTURE OR OTHER OBSTRUCTIONS EXISTS WITHIN A 180 DEGREE VIEW OF THE ANTENNAS AND MOUNT.
- C. INSTALL ANTENNAS AS INDICATED ON DRAWINGS AND AT&T SPECIFICATIONS.
- D. INSTALL GALVANIZED STEEL ANTENNA MOUNTS
- E. INSTALL COAXIAL CABLES AND TERMINATIONS BETWEEN ANTENNAS AND EQUIPMENT PER MANUFACTURER'S RECOMMENDATIONS. WEATHERPROOF ALL CONNECTORS BETWEEN THE ANTENNA AND EQUIPMENT PER MANUFACTURER'S REQUIREMENTS. TERMINATE ALL COAXIAL CABLE THREE (3) FEET IN EXCESS OF ENTRY PORT LOCATION UNLESS OTHERWISE STATED.
- F. BENDS IN COAXIAL CABLES ARE TO BE KEPT TO A MINIMUM. UNDER NO CIRCUMSTANCES SHOULD COAXIAL CABLE BE BENT TO A RADIUS LESS THAN FOLLOWS:

CABLE SIZE	MINIMUM BENDING RADIUS
/2" SUPERFLEX	1.25"
1/2"	5"
3/8"	3.75"
5/8"	8"
7/8"	10"
1-1/4"	15"
1-5/8"	20"

- G. JUMPERS SHALL BE INSTALLED WITH MINIMUM BENDS. MINIMUM BENDING RADIUS FOR 1/2" JUMPER IS 5". JUMPERS SHALL NOT BE COILED.
- H. ANTENNA JUMPERS SHALL BE SUPPORTED AT MAXIMUM 3' SPACING WITH SUPPORT SUPPLIED WITHIN 18" OF EACH END OF THE JUMPER.
- CABLES THAT EXCEED THE MINIMUM BENDING RADIUS, ARE CRUSHED, OR ARE OTHERWISE DAMAGED SHALL BE DISCARDED AND REPLACED AT CONTRACTOR'S EXPENSE.
- J. DO NOT REMOVE DUST CAPS FROM CONNECTORS OF JUMPERS UNTIL CONNECTION IS READY TO BE MADE. USE CARE IN MAKING CONNECTIONS. VISUALLY INSPECT THE CENTER PIN.
- K. ANTENNAS SHALL BE INSTALLED WITH DOWNTILT BRACKETS AND HEAVY DUTY CLAMPS SUPPLIED BY THE MANUFACTURER

3.02 GROUNDING

- A. ANTENNA AND COAXIAL CABLE GROUNDING:
- GROUNDS SHALL BE INSTALLED ON THE COAXIAL CABLE APPROXIMATELY TWO FEET ABOVE THE VERTICAL TO HORIZONTAL TRANSITION.
- ALL EXTERIOR #6 GREEN GROUND WIRE DAISY CHAIN CONNECTIONS TO BE WEATHER SEALED WITH APPROVED WEATHERPROOFING KIT.
- ALL COAXIAL CABLE GROUNDING KITS ARE TO BE INSTALLED ON STRAIGHT RUNS OF COAXIAL CABLE (NOT WITHIN BENDS).
- 4. ALL COAX GROUNDS SHALL BE BONDED TO THE GROUND BAR UTILIZING TWO HOLE LUGS.
- ALL COAX GROUND LEADS ARE TO BE INSTALLED WITH 2" OF SLACK TO ACCOMMODATE MOVEMENT IN THE LINES.
- ALL COAX GROUNDS SHALL BE INSTALLED SUCH THAT THE LEADS FALL DOWNWARD TO THE CONNECTION TO THE GROUND BAR.
- B. ALL ANTENNA MOUNTING PIPES TO BE BONDED TO TOWER GROUND BAR.

3.03 COLOR CODING

- A. ALL JUMPERS, COAX RUNS, AND BIAS—T POWER CABLES TO HAVE COLOR CODE BANDS INSTALLED ON BOTH ENDS.
- B. COLOR CODE BANDS TO BE INSTALLED UTILIZING MINIMUM THREE WRAPS OF 3M-35 TAPE. COLOR CODE BANDS ON MAIN COAX CABLES AT TOP OF TOWER TO BE INSTALLED UTILIZING MINIMUM 3" WIDE BANDS WITH MINIMUM 3/4" SPACING BETWEEN BANDS. COLOR CODE BANDS NEAR GROUND LEVEL TO BE INSTALLED UTILIZING 3/4" WIDE BANDS.
- C. ON 'COMMON' ELEMENTS, THOSE CARRYING BOTH 850MHz AND 1900MHz SIGNALS, THE COLOR CODE IS TO MATCH THE 850MHz COLOR CODE (NO WHITE).

3.04 INSPECTION, TESTING, AND CLOSE OUT

- A. MOUNT ORIENTATION MUST BE LESS THAN 10 DEGREES FROM THE DESIRED AZIMUTH. MOUNTS MUST NOT OVERSHADOW OR IMPEDE ANTENNAS ON OTHER SECTORS.
- B. ALL ANTENNAS MUST BE WITHIN ±3 DEGREES FROM THE SPECIFIED RF CONFIGURATION. ALL ANTENNAS IN A SECTOR MUST BE WITHIN ±1 DEGREE FROM OTHER ANTENNAS IN THE SAME SECTOR
- C. EACH ANTENNA MUST HAVE THE DOWNTILT VERIFIED UTILIZING A DIGITAL LEVEL A PHOTOGRAPH OF THE ANTENNA WITH THE LEVEL IN PLACE MUST BE TAKEN FOR EACH ANTENNA. ALL PHOTOGRAPHS MUST CLEARLY IDENTIFY THE SECTOR AND ANTENNA BEING DISPLAYED.
- D. THE MODEL NUMBER OF ALL NEW AND EXISTING ANTENNAS SHALL BE PHOTOGRAPHED. THIS INFORMATION SHOULD BE RECORDED ON THE JOB CHECKLIST. ALL PHOTOGRAPHS MUST CLEARLY IDENTIFY THE SECTOR AND ANTENNA BEING DISPLAYED.
- E. THE CONTRACTOR SHALL CONDUCT SWEEP TEST FOR THE COMPLETED ANTENNA SYSTEM PER AT&T REQUIREMENTS.



PREPARED FOR:





ATTANTA GA 30324-3300



EN PERMIT: 3594

ZONING DRAWINGS

REV.	DATE	DESCRIPTION
A	11/02/23	PRELIM ISSUE
0	03/05/24	CONSTRUCTION
1	04/10/24	CONSTRUCTION

SITE NAME: KALER MILL

SITE INFORMATION: 1950 STATE ROUTE 1684 BOAZ, KY 42027 GRAVES COUNTY

FA NUMBER: 16147975

USID: 329278

POD PROJECT NUMBER: DRAWN BY: CHECKED BY: DATE:

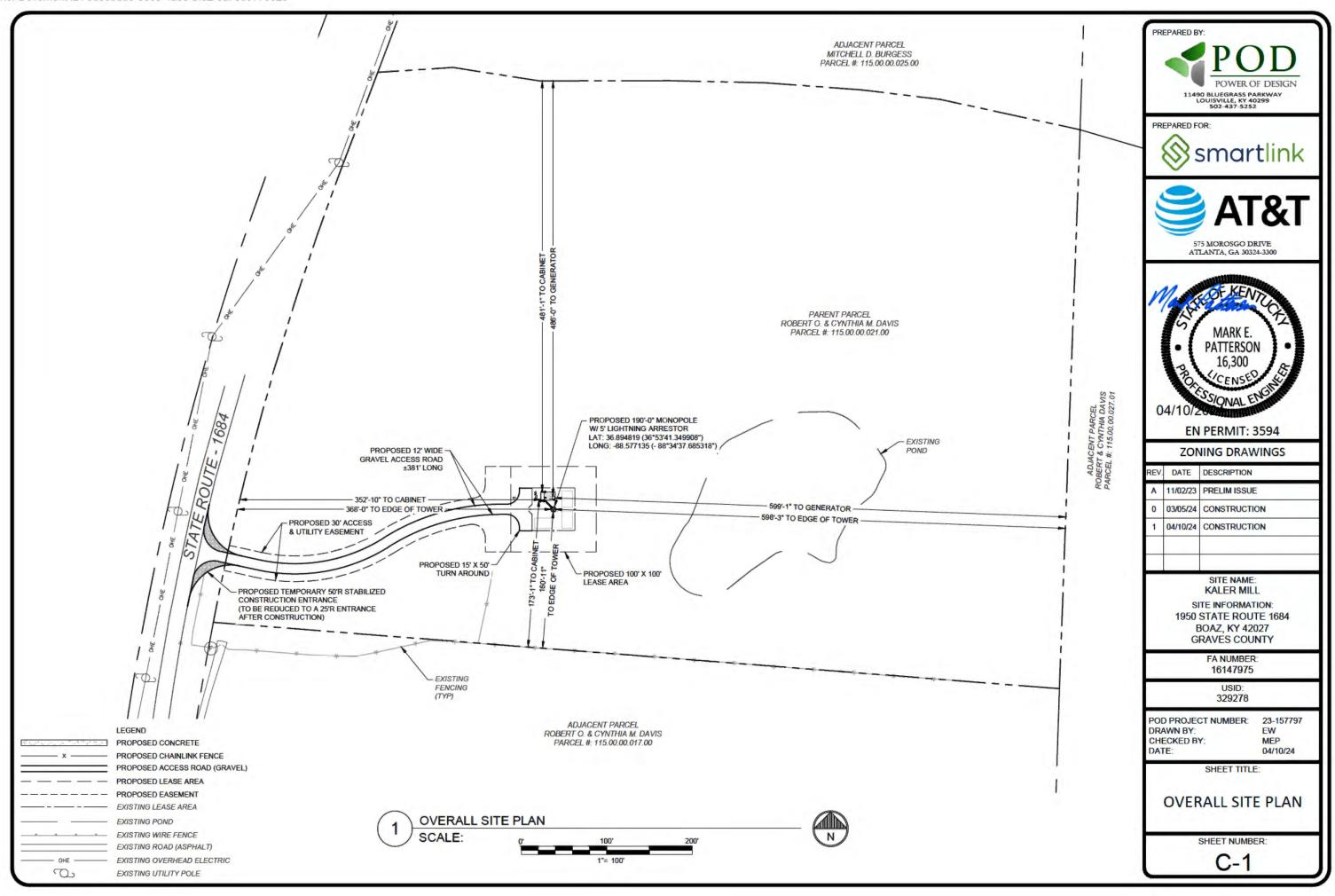
23-157797 EW MEP 04/10/24

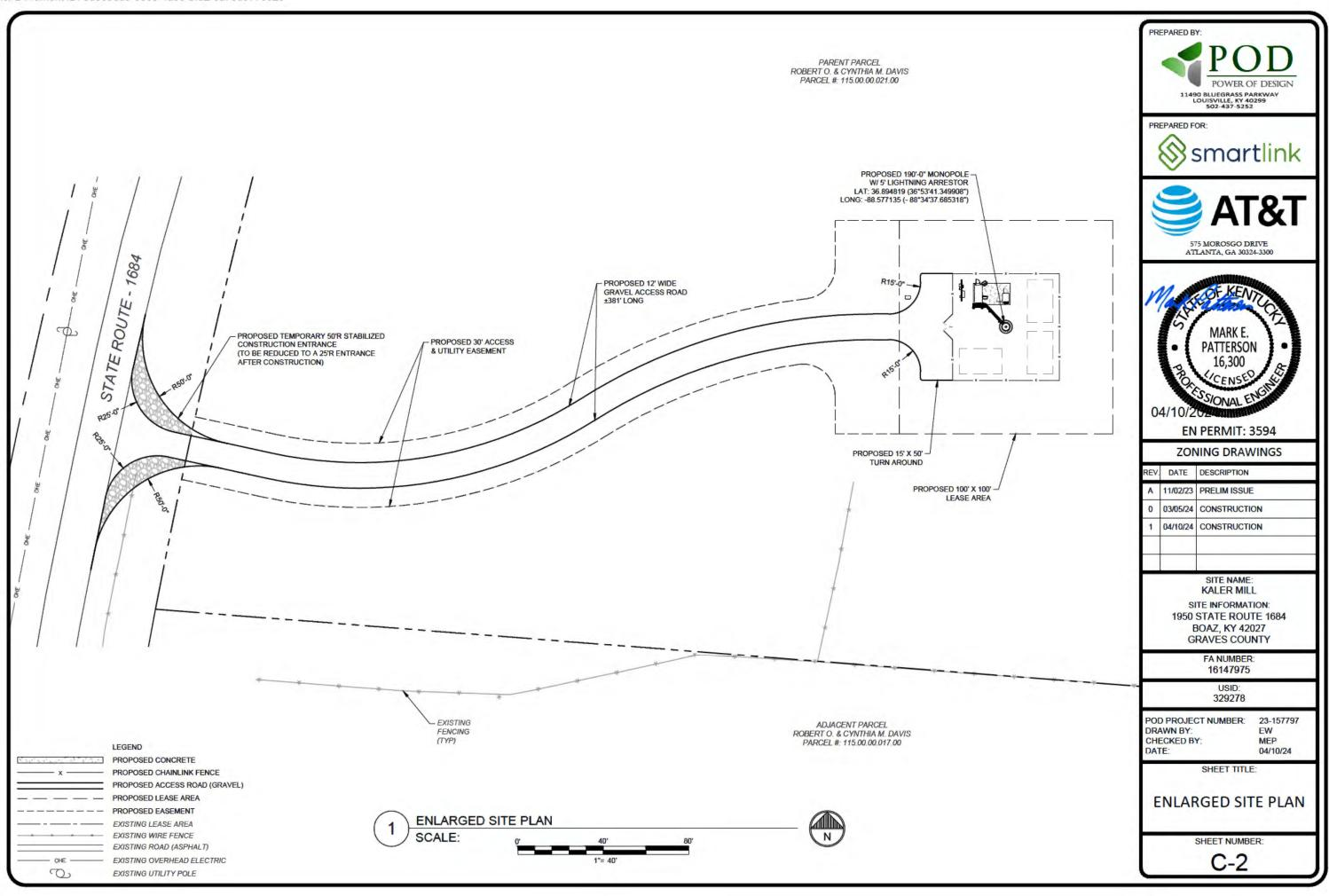
SHEET TITLE:

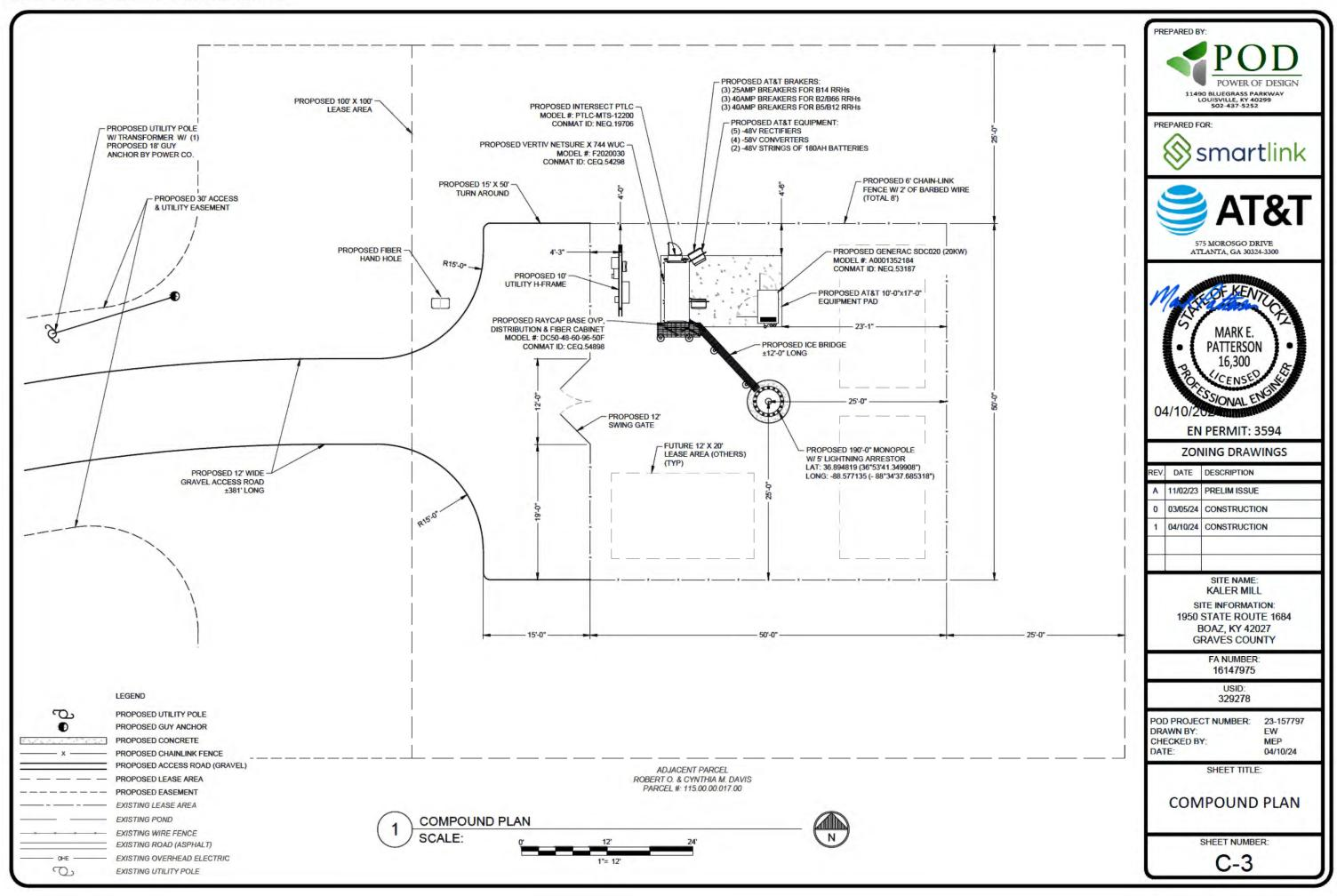
ANTENNA INSTALLATION NOTES

SHEET NUMBER

GN-2





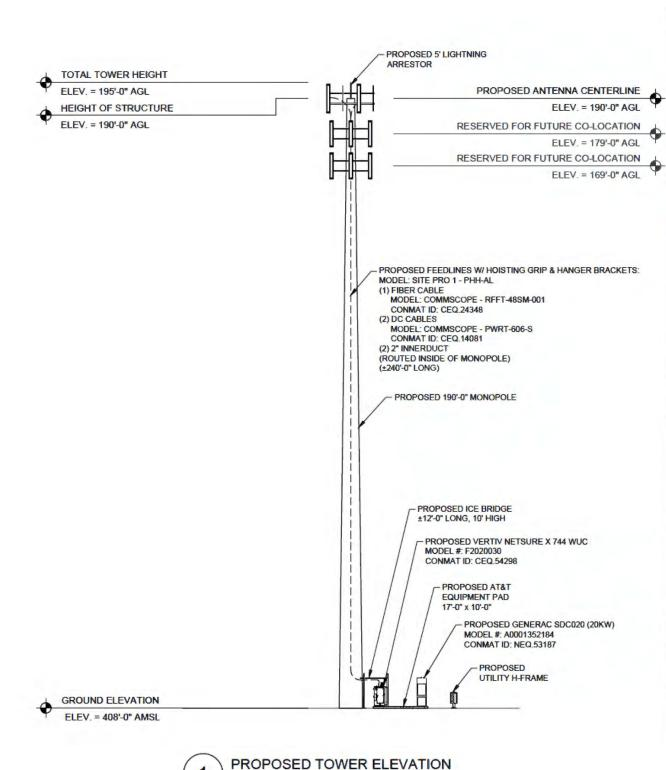


TOWER NOTES:

- 1. THE NEW TOWER, FOUNDATION, ANTENNA MOUNTS, AND ANTENNAS WERE DESIGNED BY OTHERS.
- 2 THE TOWER ELEVATION SHOWN IS FOR REFERENCE ONLY
- 3. TOWER AND FOUNDATION DESIGN WAS NOT PROVIDED TO POWER OF DESIGN GROUP, LLC.
- 4. CONTRACTOR TO FIELD VERIFY ANTENNA MOUNT CONFIGURATION WITH AT&T. ALL ANTENNAS AND MOUNTING HARDWARE SHALL CONFORM TO DESIGN REQUIREMENTS PER INTERNATIONAL BUILDING CODE (LATEST EDITION) AND EIA/TIA-222-G STRUCTURAL STANDARDS FOR STEEL ANTENNA TOWERS AND ANTENNA SUPPORTING STRUCTURES. BASIC WIND SPEED AS LISTED IN TOWER DRAWINGS.
- 5. SEE TOWER MANUFACTURER'S DRAWINGS FOR TOWER AND FOUNDATION DETAILS & SPECIFICATIONS.
- 6. MANUFACTURER'S DRAWINGS SUPERCEDE A&E DRAWINGS.
- CARRIER LOADING SHOWN IS FOR ILLUSTRATIVE PURPOSES ONLY AND MAY NOT REPRESENT ACTUAL
 FINAL LOADING. PLEASE REFER TO THE LATEST RFDS OR APPLICATION FOR CONFIRMATION.
- 8. ONLY ONE SECTOR SHOWN FOR CLARITY.
- THE TOWER WILL BE PAINTED A GRAY OR NEUTRAL COLOR OR WILL UTILIZE A GALVANIZED STEEL FINISH
- TOWER LIGHTING WILL ONLY BE UTILIZED IF STRICTLY REQUIRED BY THE FAA OR OTHER APPLICABLE REGULATORY ORGANIZATION.

GENERAL NOTES:

- ALL WORK PRESENTED ON THESE DRAWINGS MUST BE COMPLETED BY THE CONTRACTOR UNLESS NOTED OTHERWISE. THE CONTRACTOR MUST HAVE CONSIDERABLE EXPERIENCE IN PERFORMANCE OF WORK SIMILAR TO THAT DESCRIBED HEREIN. BY ACCEPTANCE OF THIS ASSIGNMENT: THE CONTRACTOR IS ATTESTING THAT HE DOES HAVE SUFFICIENT EXPERIENCE AND ABILITY, THAT HE IS KNOWLEDGEABLE OF THE WORK TO BE PERFORMED AND THAT HE IS PROPERLY LICENSED AND PROPERLY REGISTERED TO DO THIS WORK IN THE STATE AND/OR COUNTY IN WHICH IT IS TO BE PERFORMED.
- 2. ALL MATERIALS AND EQUIPMENT FURNISHED SHALL BE NEW AND OF GOOD QUALITY, FREE FROM FAULTS AND DEFECTS AND IN CONFORMANCE WITH THE CONTRACT DOCUMENTS. ANY AND ALL SUBSTITUTIONS MUST BE PROPERLY APPROVED AND AUTHORIZED IN WRITING BY THE OWNER AND ENGINEER PRIOR TO INSTALLATION. THE CONTRACTOR SHALL FURNISH SATISFACTORY EVIDENCE AS TO THE KIND AND QUALITY OF THE MATERIALS AND EQUIPMENT BEING SUBSTITUTED.
- THE CONTRACTOR SHALL BE RESPONSIBLE FOR INITIATING, MAINTAINING, AND SUPERVISING ALL SAFETY PRECAUTIONS AND PROGRAMS IN CONNECTION WITH THE WORK. THE CONTRACTOR IS RESPONSIBLE FOR INSURING THAT THIS PROJECT AND RELATED WORK COMPLIES WITH ALL APPLICABLE LOCAL, STATE, AND FEDERAL SAFETY CODES AND REGULATIONS GOVERNING THIS WORK
- ALL DIMENSIONS SHALL BE VERIFIED WITH THE PLANS (LATEST REVISION) PRIOR TO COMMENCING CONSTRUCTION. NOTIFY THE OWNER IMMEDIATELY IF DISCREPANCIES ARE DISCOVERED.
- ALL MATERIALS AND WORKMANSHIP SHALL BE WARRANTED FOR ONE (1) YEAR FROM THE DATE OF ACCEPTANCE



SCALE: NOT TO SCALE



smartlink



575 MOROSGO DRIVE ATLANTA, GA 30324-3300



ZONING DRAWINGS

ZONING DRAWINGS

REV. DATE DESCRIPTION

A 11/02/23 PRELIM ISSUE

0 03/05/24 CONSTRUCTION

1 04/10/24 CONSTRUCTION

SITE NAME: KALER MILL SITE INFORMATION: 1950 STATE ROUTE 1684 BOAZ, KY 42027 GRAVES COUNTY

FA NUMBER: 16147975

USID: 329278

POD PROJECT NUMBER: DRAWN BY: CHECKED BY: DATE:

SHEET TITLE:

23-157797

04/10/24

FW

MEP

TOWER ELEVATION

SHEET NUMBER:

C-4

READ ALL WARNINGS AND INSTRUCTIONS BEFORE INSTALLATION



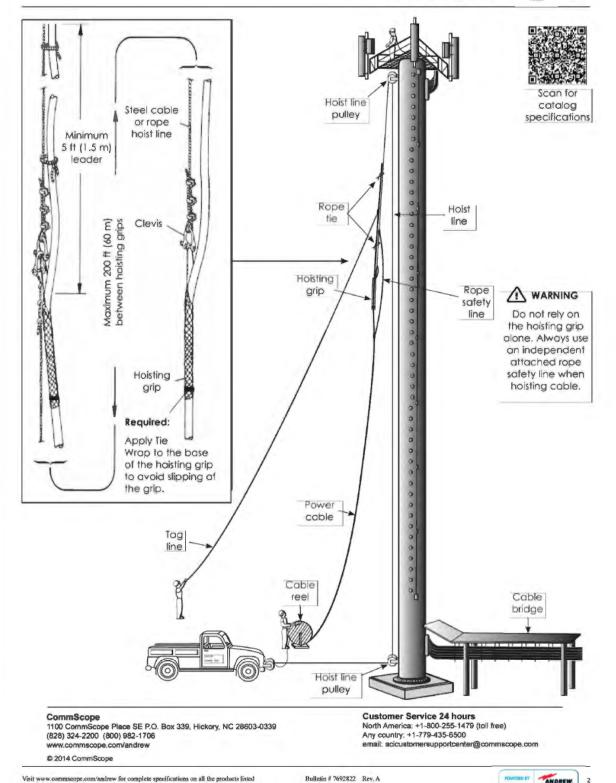
WARNING

The following warnings alert you to possible dangers in misusing these products. Failure to obey a warning may result in injury or death to you or to others.

Hoisting/Support Grips are meant to be a permanent part of the installation. They are the primary support for the cable weight and must be anchored to the support structure with tension applied. The anchor point should be approved by the engineer of record, and meet the structure owners guidelines Then the cable hangers whose primary function is to resist wind load are fastened to the support structure in 3 ft (0.9 m) intervals for typical climates. For Hanger Spacing Guidelines scan QR code on page 3 or Contact Technical Support, see bottom of page 3.

Technical Publication (Continued)







PREPARED FO





ATLANTA, GA 30324-3300



EN PERMIT: 3594

ZONING DRAWINGS

A			
7.7	11/02/23	PRELIM ISSUE	
0 (03/05/24	CONSTRUCTION	
1 (04/10/24	CONSTRUCTION	

SITE NAME: KALER MILL

SITE INFORMATION: 1950 STATE ROUTE 1684 BOAZ, KY 42027 GRAVES COUNTY

> FA NUMBER: 16147975

> > USID: 329278

POD PROJECT NUMBER: DRAWN BY: CHECKED BY:

Y: MEP 04/10/24

23-157797

SHEET TITLE:

POWER CABLE INSTALLATION DETAIL

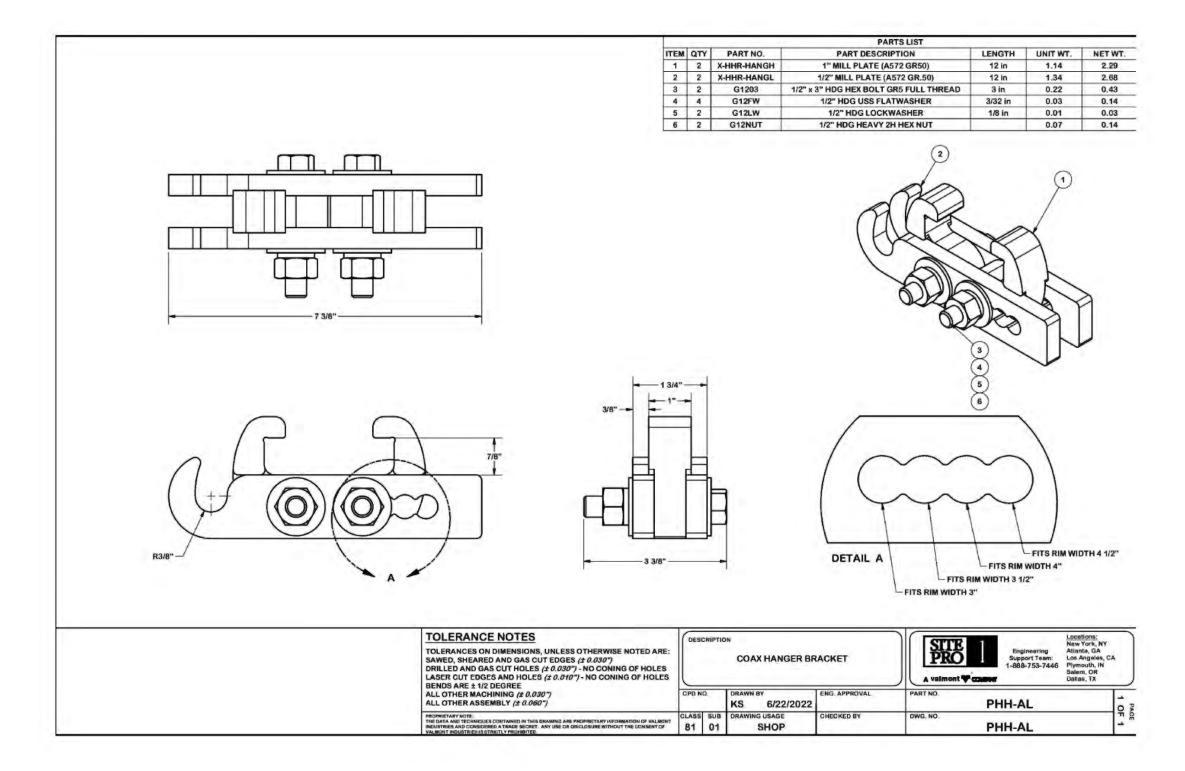
SHEET NUMBER

C-4.1

NOTE

POWER OF DESIGN GROUP, NOR OUR ENGINEER IS RESPONSIBLE FOR DESIGN OR MANUFACTURE OF THE SPECS SHOWN ON THIS SHEET. PLEASE CONTACT THE MANUFACTURE FOR ANY QUESTIONS OR CONCERNS

1 POWER CABLE INSTALLATION SCALE: NOT TO SCALE



NOTE:

POWER OF DESIGN GROUP, NOR OUR ENGINEER IS RESPONSIBLE FOR DESIGN OR MANUFACTURE OF THE SPECS SHOWN ON THIS SHEET. PLEASE CONTACT THE MANUFACTURE FOR ANY QUESTIONS OR CONCERNS

1 SITE PRO 1 - PHH-AL SCALE: NOT TO SCALE



PREPARED FOR:





575 MOROSGO DRIVE ATLANTA, GA 30324-3300



ZONING DRAWINGS

REV.	DATE	DESCRIPTION
Α	11/02/23	PRELIM ISSUE
0	03/05/24	CONSTRUCTION
1	04/10/24	CONSTRUCTION

SITE NAME: KALER MILL SITE INFORMATION: 1950 STATE ROUTE 1684 BOAZ, KY 42027 GRAVES COUNTY

FA NUMBER: 16147975

USID: 329278

POD PROJECT NUMBER: DRAWN BY: CHECKED BY: DATE:

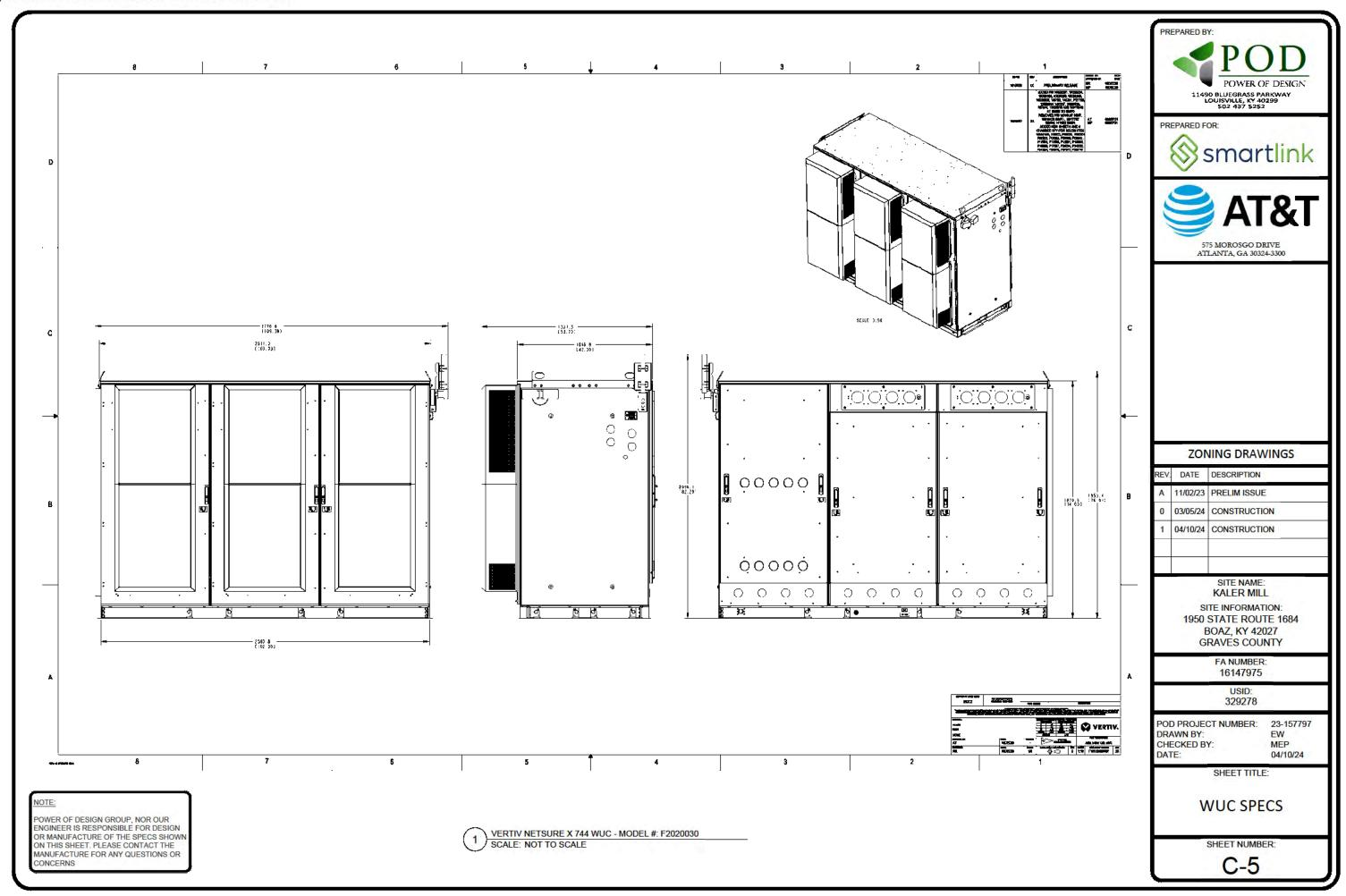
23-157797 EW MEP 04/10/24

SHEET TITLE:

HANGER SPECIFICATION

SHEET NUMBER:

C-4.2



Vertiv[™] eSure[™] Rectifier

VERTIV.

Benefits

- Optimize the amount of energy delivered and reduce power consumption with over 96% efficiency
- Increase space for revenue generating equipment with modules that pack more power in a small space with high power density.
- Facilitate easy maintenance, expansion and system changes with hot swappable capabilities.
- Enjoy increased reliability and active load sharing with Digital Signal Processing (DSP) which translates into fewer components and optimized operation.
- Appreciate the flexibility to utilize in a variety of applications with a wide input voltage range of 85 VAC to 300 VAC and full power output at temperatures from -40 °C to +65 °C.

In addition to reducing power consumption and lowering operating cost, eSure™ high-efficiency rectifiers offer superior performance and uncompromised reliability.

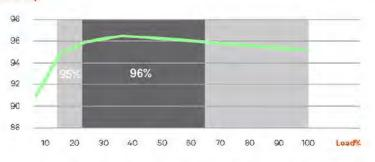
Description

The 2000 watt high-efficiency eSure rectifier (model R48-2000e3) converts standard AC supply voltages into stable nominal -48 VDC voltage that is adjustable to application needs. This constant power rectifier designed with the latest patented switch-mode technology, uses DSP (Digital Signal Processing) for efficient operation.

The R48-2000e3 can be connected in parallel with other rectifiers and converters to support a variety of telecom applications. Unified remote management and control of the power system is enabled when combined with a Vertiv™ controller.



% Efficiency



R48-2000e3 Efficiency Curve at 250 VAC Nominal

Vertiv™eSure™ Rectifier

VERTIV.

Technical Specifications

AC Input	R48-2000E3	
Voltage	85 VAC to 300 VAC (see figure 1), 187 VAC to 264 VAC (nominal)	
Frequency	45 Hz to 65 Hz	
Maximum Current	12 A	
Power Factor	>0.98 from 50 to 100% load	
Protection	High and low voltage protection, surge and lightning protection Adapts to poor quality grid (voltage dip, weak mains) Disconnection at 415 VAC Mains fuses in with libes	

DC Output

Voltage	-42 VDC to -58 VDC
Maximum Power	2000 W
Maximum Current	42 A @ -48 VDC, limit set point 0 to 42 A (see figure 2)
Peak Efficiency	982%
Protection	Fuse for reverse connection and back feeding protection High yoltage shutdown High temperature protection
Temperature Darating	Full output power up to +65°C at input voltage range 200 to 250 VAC

Control and Monitoring

Alarms and Signaling	Alarm and status reported via CAN bus to system controller	
Visual Indications	Green LED: Normal Operation Yellow LED: Alarm Red LED: Failure	

Operating Temperature	-40°C to 80°C / -40°F to +176°F (see figure 3)
Storage Temperature	-40°C to +70°C / -40°F to +158°F
Relative Humidity	0 to 95%
Altitude	Full output power up to +65°C at Input voltage range @200- 250 VAC

Standards Compliance	
Safety	EN 60950-1; IEC 60950-1; UL 60950-1
EMC	EN55022, CISPR22, ETSI EN300 286: 2005, FCC CFR 47 Part 15, Telcordia GR-1099-CORE Issue 6 (Class B conducted and radiated)
Environment	REACH, RoHS, WEEE
Mechanics	
Dimenalona (H x W x D)	41 x 84.5 x 252.5 mm / 1.61 x 3.33 x 9.94 inches
Weight	133 kg / 2.49 lbs

Ordering Information

Part Number	Description	
1R482000E3	«Sure™ rectifier, -48 VDC, 2000 W	

Vertiv.com | Vertiv Headquarters, 1050 Dearborn Drive, Columbus, OH, 43085, USA

2021 Varity Group Corp. All rights reserved. Verity" and the Varity logo are trademarks or registered tendemarks of Varity Group Corp. All other names and logour rathered to are trade manual substantial sources counterly and completeness here. Verity Group Corp. sessione ne responsibility, and disclaims all liability for claimages reguling from use of this information or for any servery or chostlens. Specifications exhaust and other promotions of the change of Verity's self-discrete on upon neises.

P48-2000E3 (R02/2021)

Figures




Figure 1: Output Power vs Input Voltage and Vo > 48 VDC at Tamb < 55°C




Figure 2: Output Voltage vs Output Current at Maximum Output Power 2000 W




Figure 3: Output Power vs. Temperature at Um > 200 VAC

ZONING DRAWINGS

11490 BLUEGRASS PARKWAY LOUISVILLE, KY 40299 502-437-5252

575 MOROSGO DRIVE ATLANTA, GA 30324-3300

smartlink

PREPARED FOR:

REV.	DATE	DESCRIPTION
Α	11/02/23	PRELIM ISSUE
0	03/05/24	CONSTRUCTION
1	04/10/24	CONSTRUCTION

SITE NAME: KALER MILL SITE INFORMATION: 1950 STATE ROUTE 1684 BOAZ, KY 42027

GRAVES COUNTY FA NUMBER: 16147975

> USID: 329278

POD PROJECT NUMBER: DRAWN BY: CHECKED BY:

DATE:

23-157797 EW MEP

04/10/24

SHEET TITLE:

RECTIFIER **SPECS**

SHEET NUMBER:

C-5.1

NOTE:

POWER OF DESIGN GROUP, NOR OUR ENGINEER IS RESPONSIBLE FOR DESIGN ON THIS SHEET. PLEASE CONTACT THE MANUFACTURE FOR ANY QUESTIONS OR CONCERNS

VERTIV -48V RECTIFIER - MODEL #: R48-2000E3 (NEQ.15930) SCALE: NOT TO SCALE

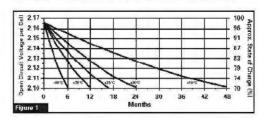
1. General Operating Instructions

1.1 Operating Temperature Range

The recommended operating temperature range for PowerSafe® SBS EON Technology™ batteries in hybrid applications is -40°C to +50°C. Optimum life and performance are attained at +20°C, however, with the correct controls in place, cyclic performance in hybrid applications is not impacted by elevated temperatures (providing that the maximum battery temperature is not allowed to exceed +50°C).

PowerSafe SBS EON Technology battery types have a shelf life of 2 year's when stored at 20°C. Higher temperatures increase the rate of self discharge and reduce storage life.

Figure 1 gives the relationship between storage time, open circuit voltage (QCV) and state of charge as a function of temperature



1.3 Freshening Charge

PowerSafe SBS EON Technology battery types must be given a freshing charge when the OCV approaches 2.10 Volts/cell or when maximum storage time is reached (whichever occurs first).

The freshening charge should be conducted using constant voltage in the range of 2.29 to 2.40 volts per cell for a period of 24 hours. The charge current should be limited to a value expressed numerically in Amps as 10% of the 10 hour capacity rating of the battery (ie. 19

The maximum storage times between refresh charge and recommended CCV audit frequency is given in the table below.

Temperature (°C / °F)	Storage Time (Months)	OCV Audit Interval (Months)
+10/+50	48	6
+15/+59	34	6
+20/+68	24	4
+25/+77	17	4
+30/+86	12	3
+35/+95	8.5	2
+4n / + 1n4	6	2

1.4 Commissioning
Prior to commencement of cyclic duty, the battery must be given a commissioning charge. This shall consist of 24 hours charge at a voltage equivalent to 2.40 Volts/cell with no load connected.

Fast charge techniques must be used for frequent discharge cyclic applications. In such applications the rediffer output voltage should be set at 2.40 Volts/cell (20°C).

1.6 Current Limit

Inherent low internal resistance allows PowerSafe SBS EON Technology battery types to accept in-rush currents up to 600% Cro amps (e.g. PowerSafe SBS 190F in-rush current up to 1140 Amps). For reliable cyclic performance and to achieve maximum cycle life potential, the acceptable recharge current limit range is 0.1 to 1010 Amps le.g. for PowerSafe SBS 190F the recharge current range is 19 Amps to 190 Amps per series string).

1.7 Disposal

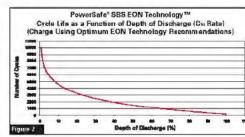
PowerSafe SBS EON Technology batteries are recyclable. End of life batteries must be packaged and transported according to prevailing transportation rules and regulations. End of life batteries must be disposed of in compliance with local and national laws by a licensed battery recycler.

2. Cyclic Operation Guidelines

2.1 Cyclic Performance

PowerSafe SBS EON Technology has been developed from proven SBS Thin Plate Pure Lead (TPPL) technology, to provide the added capability of delivering higher levels of cyclic performance as illustrated in figure 2.

In order to achieve the cycle life shown in figure 2 PowerSafe SBS EON Technology batteries must be returned to full state of charge using the charge regime options recommended by EnerSys* prior to commencement of the next discharge cycle. Operating at partial state of charge will significantly reduce cycle life.



Depth of discharge must be measured using an Ah counting device, with an accuracy ±1% of full range of expected discharge cycle currents. The classification of the shunt should be minimum of 0.2. A low voltage disconnect should be used to protect the battery from abusive deep discharge (typically 1.75 Volts/cell).

Optimum cycle life (figure 2) is achieved by controlling the amount of recharge back into the battery to a level where 103% of discharged Ah is returned. Controlled recharge can be achieved by Ah counting using a device capable of measuring float current equivalent to 100mA/100Ah of installed battery capacity.

Alternatively, where Ah counting during recharge is not available, it is possible to calculate the required recharge time based upon the following formula.

Rochargo timo (hrs) =

([discharged Ah*0.8] / recharge current limit)*2+1

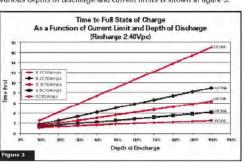
PowerSafe SBS 190F discharge to 80% depth of discharge removes 152Ah. With a current limit of 0.50% A (95 Amps), the time to

Time (hrs) = ((152*0.8) / 95)*2+1

- = (121.6/95)*2+1 - 126*2+1

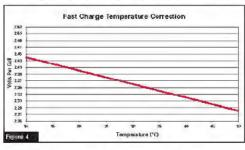
- 356hrs

Indication of time to full state of charge using the above formula for various depths of discharge and current limits is shown in figure 3.



The time to reach full state of charge is influenced by battery temperature and charge voltage during the recharge

- 1) Where Ah counting is used to control the recharge (i.e. 103% of discharged Ah is returned) the battery voltage can be maintained at a constant 2.40 Volts/cell provided that the battery temperature is controlled at or below +50°C discharged Ah returned.
- 2) Where time formula recharge is used, temperature compensation for charge voltage should be applied at the rates shown in figure 4.



Where rectifier voltage cannot be adjusted to values \$2.40 Volts/cell to compensate for temperatures below 20°C, the time to full state of charge will be increased, for additional information and guidance on this, please contact your EnerSys® representative.

At the end of controlled recharge the battery can re discharge mode, or where the battery is used to provide mains back up the voltage should be reduced to float voltage level of

2.4 Data Recording

- of routine regular data logging, the following data:
- 1) The number of cycles performed and the depth of discharge
- 3) Full details of the recharge voltage/current profile for the last 50
- recorded at regular intervals throughout battery operation and life.
- 5) The time and date of each "event" (an "event" is defined as the start /stop of the battery discharge, the start/stop of the battery

In hybrid applications it is important that the maximum temperature of the battery in operation does not exceed +50°C. Continuous charge at 2.40volts/cell will significantly reduce the


3. General Specifications

PowerSafun SBS Battery	Nominal		Nominal G	specify (Ah)			Homnef I	Imensions							
		to 1.00 pc to 1	10 hi rato to 1. JWpc	Les	B hr rate Exergite		Whiteh		Hought		Weight		Resistance	Internal Terminals	
lyje	Vollage (V)	3 Stud	₩ 12"1	mm	11	пип	11	mnı	10	kg	106	Current (A)	(ms2)		
SBS B14	12	62	62	200	11.0	97	3.8	264	10.4	19.1	42.0	1900	7.0	M0 F	
SBS B14F	12	62	62	303	11.9	97	38	264	10.4	19.1	42.0	1800	7.0	M6 M	
SBS C11	12	92	91	395	15.6	105	4.1	264	10.4	28.0	61.6	2300	5.5	M8 F	
SBS C11F	12	92	91	417	16.4	105	4.1	256	10.1	28.0	61.6	2300	5.5	M6 M	
\$BS 100	12	100	100	395	15.6	108	4.3	287	11.3	32.6	71.9	2210	5.6	M8 F	
SBS 100F	12	100	100	395	15.6	108	4.3	207	11.3	32.6	71.9	2210	5.6	M6 M	
SBS 170F	12	170	170	561	22.1	125	4.9	263	11,1	52.5	115.7	3400	4.0	M6 M	
SBS 190F	12	190	190	561	22.1	125	4.9	316	12,4	60.0	132.3	3800	3.3	M6 M	
SBS 410	2	410	410	200	7.9	200	8.2	239	9.4	23.2	51.1	4725	1.3	M8 M	

4. Connectors

PowerSafe* SBS Battery Type	Connector Part No.
SBS B14, C11	ZZ05-8919
SBS B14F, C11F	2205-8891
SBS 100	2205-8750
SBS 100F	2205-8749
SBS 170F & 190F	2205-8769
SBS 410	2205-9387 (A)
SBS 410	2205-8865 (B)






SBS B14F, C11F, 100F,



SBS 410



In order for the warranty to be valid, the user must provide, by means

- ("dod") of each cycle.
- 2) The duration of each discharge and charge cycle, and the Ah in
- 4) A full history of the ambient and battery surface temperatures.
- recharge, the start stop of any generator input power or other input power source, etcl.

ZONING DRAWINGS

POWER OF DESIGN

smartlink

11490 BLUEGRASS PARKWAY LOUISVILLE, KY 40299 502-437-5252

575 MOROSGO DRIVE ATLANTA, GA 30324-3300

PREPARED FOR:

REV.	DATE	DESCRIPTION
A	11/02/23	PRELIM ISSUE
0	03/05/24	CONSTRUCTION
1	04/10/24	CONSTRUCTION

SITE NAME: KALER MILL

SITE INFORMATION: 1950 STATE ROUTE 1684 BOAZ, KY 42027 **GRAVES COUNTY**

> FA NUMBER: 16147975

> > LISID: 329278

POD PROJECT NUMBER: DRAWN BY: CHECKED BY:

DATE:

04/10/24 SHEET TITLE:

23-157797

EW

MED

BATTERY SPECS

SHEET NUMBER:

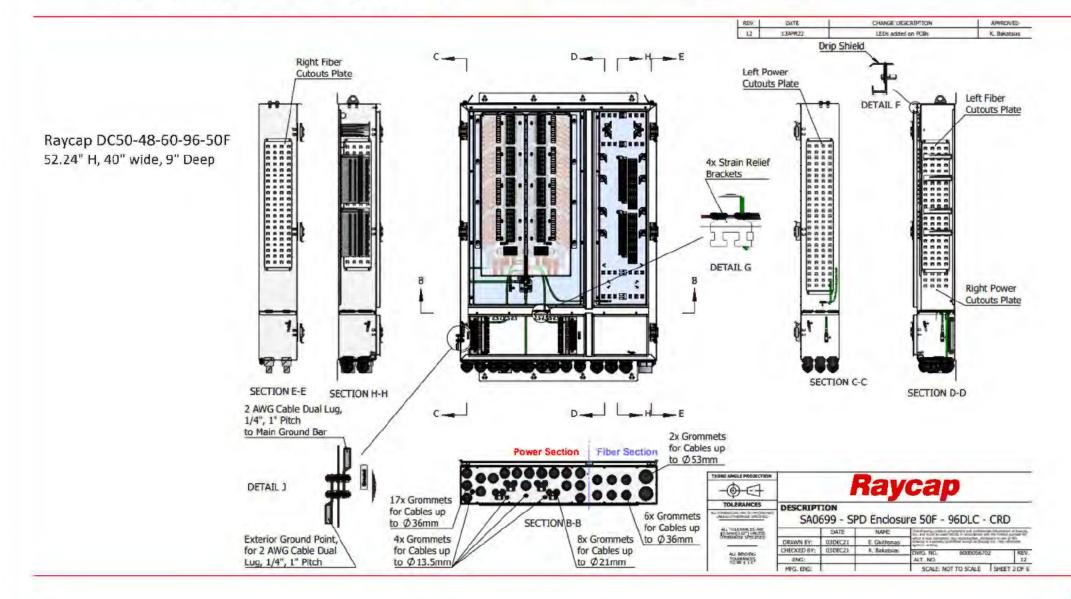
NOTE:

POWER OF DESIGN GROUP, NOR OUR ENGINEER IS RESPONSIBLE FOR DESIGN OR MANUFACTURE OF THE SPECS SHOWN ON THIS SHEET, PLEASE CONTACT THE MANUFACTURE FOR ANY QUESTIONS OR CONCERNS

ENERSYS 12V 190AH BATTERY - MODEL #: SBS-190F (NEQ. 19858) SCALE: NOT TO SCALE

DC50-48-60-96-50F

ATT Item Number: CEQ.54898



Raycap

NOTE

POWER OF DESIGN GROUP, NOR OUR ENGINEER IS RESPONSIBLE FOR DESIGN OR MANUFACTURE OF THE SPECS SHOWN ON THIS SHEET. PLEASE CONTACT THE MANUFACTURE FOR ANY QUESTIONS OR CONCERNS

RAYCAP OVP & FIBER CABINET - MODEL #: DC50-48-60-96-50F (CEQ.54898)
SCALE: NOT TO SCALE



PREPARED FOR:





575 MOROSGO DRIVE ATLANTA, GA 30324-3300

ZONING DRAWINGS

REV.	DATE	DESCRIPTION
Α	11/02/23	PRELIM ISSUE
0	03/05/24	CONSTRUCTION
1	04/10/24	CONSTRUCTION

SITE NAME: KALER MILL SITE INFORMATION: 1950 STATE ROUTE 1684 BOAZ, KY 42027 GRAVES COUNTY

> FA NUMBER: 16147975

> > USID: 329278

POD PROJECT NUMBER: 23-157797 DRAWN BY: EW

CHECKED BY: DATE: MEP 04/10/24

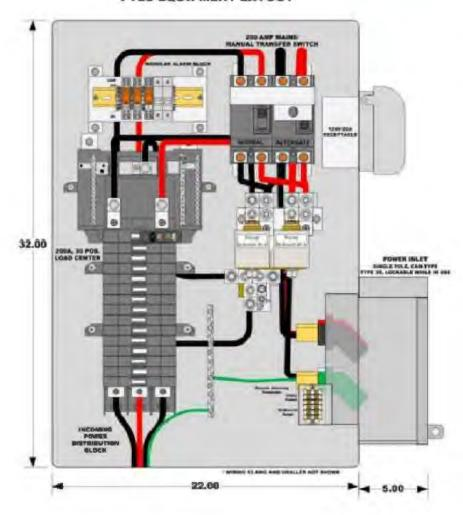
SHEET TITLE:

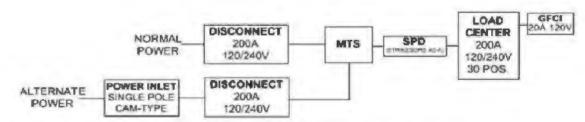
OVP & FIBER CABINET SPECS

SHEET NUMBER:

C-5.3

PTLC EQUIPMENT LAYOUT





PTLC ELECTRICAL 1-LINE

PTLC-MTS-12200-CL - NEQ19706

- UL 891 Listed, 32x22*x10 (*27 with CamLok Connector Panel), 240/120, 200A Power Transfer Load Center
- Mechanically interlocked "mains" enabling manual transfer between Utility and an Alternative Power Source connected via CamLok style connectors
- PTLC includes Strikesorb surge protection; 30position Square D QO panel board and alarm monitor for utility power loss.
- Exterior AC receptacle, NEMA 3R enclosure.







ZONING DRAWINGS

REV.	DATE	DESCRIPTION
Α	11/02/23	PRELIM ISSUE
0	03/05/24	CONSTRUCTION
1	04/10/24	CONSTRUCTION

SITE NAME: KALER MILL SITE INFORMATION: 1950 STATE ROUTE 1684 BOAZ, KY 42027 GRAVES COUNTY

FA NUMBER: 16147975

USID: 329278

 POD PROJECT NUMBER:
 23-157797

 DRAWN BY:
 EW

 CHECKED BY:
 MEP

 DATE:
 04/10/24

SHEET TITLE:

PTLC & MTS SPECS

SHEET NUMBER:

C-5.4

NOTE

POWER OF DESIGN GROUP, NOR OUR ENGINEER IS RESPONSIBLE FOR DESIGN OR MANUFACTURE OF THE SPECS SHOWN ON THIS SHEET. PLEASE CONTACT THE MANUFACTURE FOR ANY QUESTIONS OR CONCERNS

1 NTERSECT PTLC & MTS - MODEL #: PTLC-MTS-12200-CL (NEQ.19706)
SCALE: NOT TO SCALE

SDC020 | 2.2L | 20 kW

GENERAC INDUSTRIAL

EPA Certified Stationary Emergency

INDUSTRIAL DIESEL GENERATOR SET

Standby Power Rating 20 kW, 25 kVA, 60 Hz

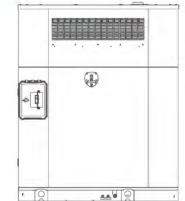


Image used for illustration purposes only



EPA Certified Prime retings are not available in the US or its Territories

Codes and Standards

Not all codes and standards apply to all configurations. Contact factory for details.





UL2200, UL6200, UL1236, UL489, UL142





CSA C22.2, ULC S601





BS5514 and DIN 6271



SAE J1349



NFPA 37, 70, 99, 110





NEC700, 701, 702, 708



ISO 3046, 7637, 8528, 9001



NEMA ICS10, MG1, 250, ICS6, AB1



ANSI C62.41

Powering Ahead

For over 60 years, Generac has provided innovative design and superior manufacturing.

Generac ensures superior quality by designing and manufacturing most of its generator components, including alternators, enclosures and base tanks, control systems and communications software.

Generac gensets utilize a wide variety of options, configurations and arrangements, allowing us to meet the standby power needs of practically every application.

Generac searched globally to ensure the most reliable engines power our generators. We choose only engines that have already been proven in heavy-duty industrial applications under adverse

Generac is committed to ensuring our customers' service support continues after their generator purchase.

SDC020 | 2.2L | 20 kW

INDUSTRIAL DIESEL GENERATOR SET

EPA Certified Stationary Emergency

APPLICATION AND ENGINEERING DATA

ENGINE SPECIFICATIONS

		ra	

Make	Perkins	
EPA Emissions Compliance	Stationary Emergency	
EPA Emissions Reference	See Emission Data Sheet	
Cylinder #	4	
Туре	In-Line	
Displacement - in3 (L)	135 (2.22)	
Bore - in (mm)	3.3 (84)	
Stroke - in (mm)	3.9 (100)	
Compression Ratio	23.3:1	
Intake Air Method	Naturally Aspirated	
Cylinder Head	Cast Iron	
Piston Type	Aluminum	
Crankshaft Type	Forged Steel	

Engine Governing

Governor	Electronic Isochronous
Frequency Regulation (Steady State)	±0.5%

Lubrication System

Oil Pump Type	Gear	
Oil Filter Type	Full-Flow Cartridge	Т
Crankcase Capacity - qt (L)	11.2 (10.6)	

Cooling System

Cooling System Type	Pressurized Closed
Water Pump Type	Pre-Lubed, Self Sealing
Fan Type	Puller
Fan Speed - RPM	3,000
Fan Diameter - In (mm)	11 (279)

Fuel System

Fuel Type	Ultra Low Sulfur Diesel Fuel
Fuel Specifications	ASTM
Fuel Filtering (Microns)	5
Fuel Inject Pump	Distribution Injection Pump
Fuel Pump Type	Cassette
Injector Type	Indirect, Pintie Nozzle
Fuel Supply Line - in (mm)	0.31 (7.94) ID
Fuel Return Line - in (mm)	0.31 (7.94) ID

Engine Electrical System

System Voltage	12 YDC	
Battery Charger Alternator	Standard	
Battery Size	See Battery Index 0161970SBY	
Battery Voltage	12 VDC	
Ground Polarity	Negative	

ALTERNATOR SPECIFICATIONS

Standard Model	K0035124Y26					
Poles	4					
Field Type	Revolving					
Insulation Class - Rotor	Н					
Insulation Class - Stator	Н					
Total Harmonic Distortion	<5% (3-Phase Only)					
Telephone Interference Factor (TIF)	<50					

Standard Excitation	Permanent Magnet Excitation
Bearings	Single Sealed
Coupling	Direct via Flexible Disc
Load Capacity - Standby	100%
Prototype Short Circuit Test	Yes
Voltage Regulator Type	Digital
Number of Sensed Phases	All
Regulation Accuracy (Steady State)	±0.25%

GENERAC INDUSTRIAL

PREPARED BY: 11490 BLUEGRASS PARKWAY LOUISVILLE, KY 40299 502-437-5252

PREPARED FOR:





575 MOROSGO DRIVE ATLANTA, GA 30324-3300

ZONING DRAWINGS

REV.	DATE	DESCRIPTION	
Α	11/02/23	PRELIM ISSUE	
0	03/05/24	CONSTRUCTION	
1	04/10/24	CONSTRUCTION	

SITE NAME: KALER MILL SITE INFORMATION: **1950 STATE ROUTE 1684** BOAZ, KY 42027 **GRAVES COUNTY**

> FA NUMBER: 16147975

> > USID: 329278

POD PROJECT NUMBER: DRAWN BY: CHECKED BY: DATE:

23-157797 EW MEP 04/10/24

SHEET TITLE:

GENERATOR SPECS

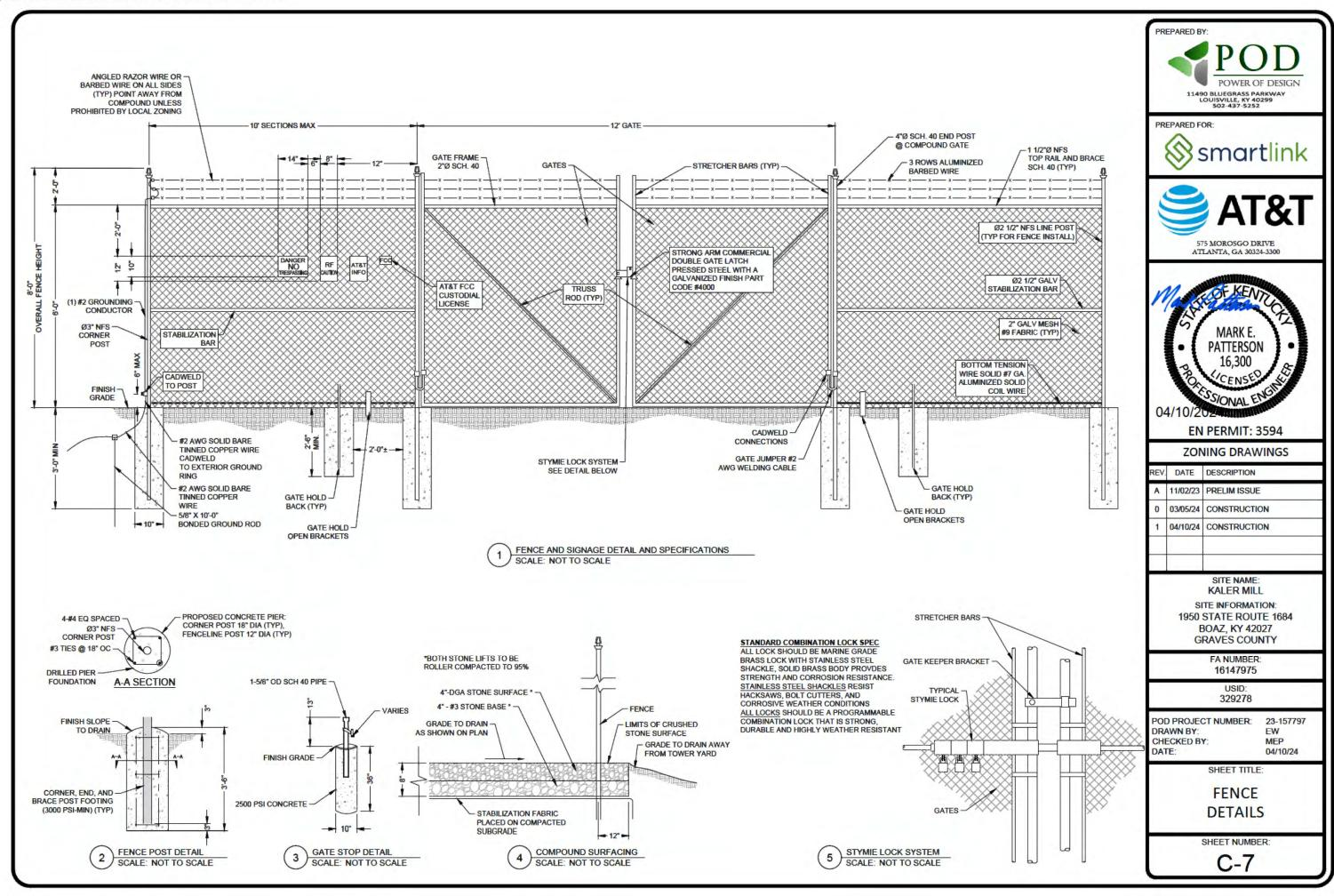
SHEET NUMBER:

C-6

NOTE:

POWER OF DESIGN GROUP, NOR OUR ENGINEER IS RESPONSIBLE FOR DESIGN OR MANUFACTURE OF THE SPECS SHOWN ON THIS SHEET, PLEASE CONTACT THE MANUFACTURE FOR ANY QUESTIONS OR CONCERNS

GENERAC SDC020 (20KW) - MODEL #: A0001352184 SCALE: NOT TO SCALE



INFORMATION

Federal Communications Commission Tower Registration Number

1234567

Posted in accordance with Federal Communications Commission rules on antenna tower registration 47 CFR 17.4(g)

> 12"x18" FCC REGISTRATION SIGN DETAIL SCALE: NOT TO SCALE





AT&T operates antennas at this site.

Beyond This Point you are entering an area where radio frequency (RF) fields may exceed the FCC General Population Exposure Limits.

Follow safety guidelines for working in an RF environment.

Contact AT&T at 800-638-2822, option 9 and 3, and follow their instructions prior to performing any maintenance or repairs above this point.

● NO-2-8TP-AL-128 This is AT&T Site





Beyond this point: Radio frequency fields at this site exceed the FCC rules for human exposure.

Failure to obey all posted signs and site guidelines for working in radio frequency environments could result in serious injury.

n accordance with Federal Communica requercy emissions 47 CFR 1.1307(b)

8"x12" WARNING SIGN DETAIL SCALE: NOT TO SCALE









ZONING DRAWINGS

001	DATE	DESCRIPTION
REV.	DATE	DESCRIPTION
A	11/02/23	PRELIM ISSUE
0	03/05/24	CONSTRUCTION
1	04/10/24	CONSTRUCTION

SITE NAME: KALER MILL SITE INFORMATION: 1950 STATE ROUTE 1684 BOAZ, KY 42027 **GRAVES COUNTY**

> FA NUMBER: 16147975

> > USID: 329278

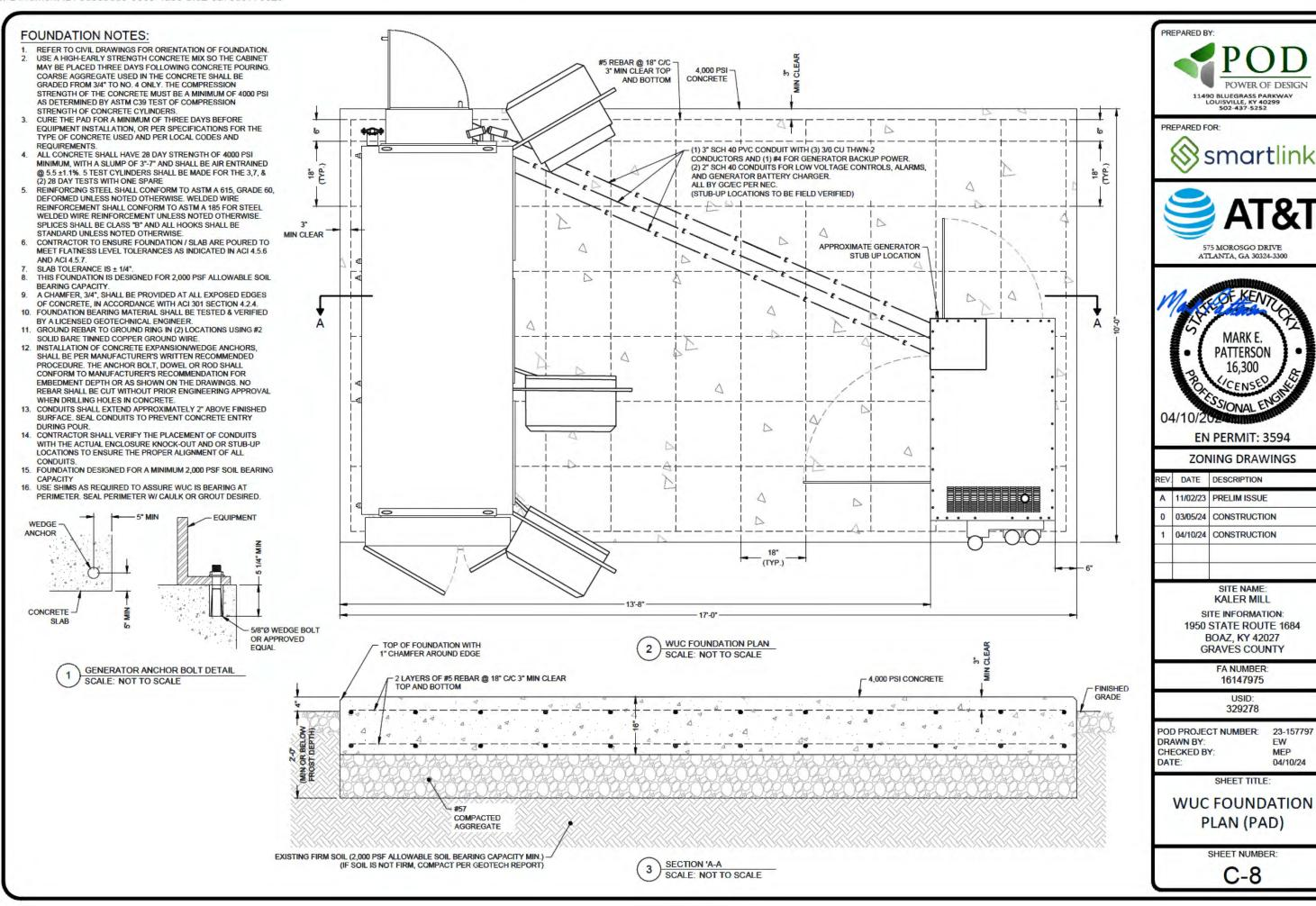
POD PROJECT NUMBER: 23-157797 DRAWN BY: CHECKED BY: MEP 04/10/24

SHEET TITLE:

AT&T SIGNAGE **DETAILS**

SHEET NUMBER:

C-7.1

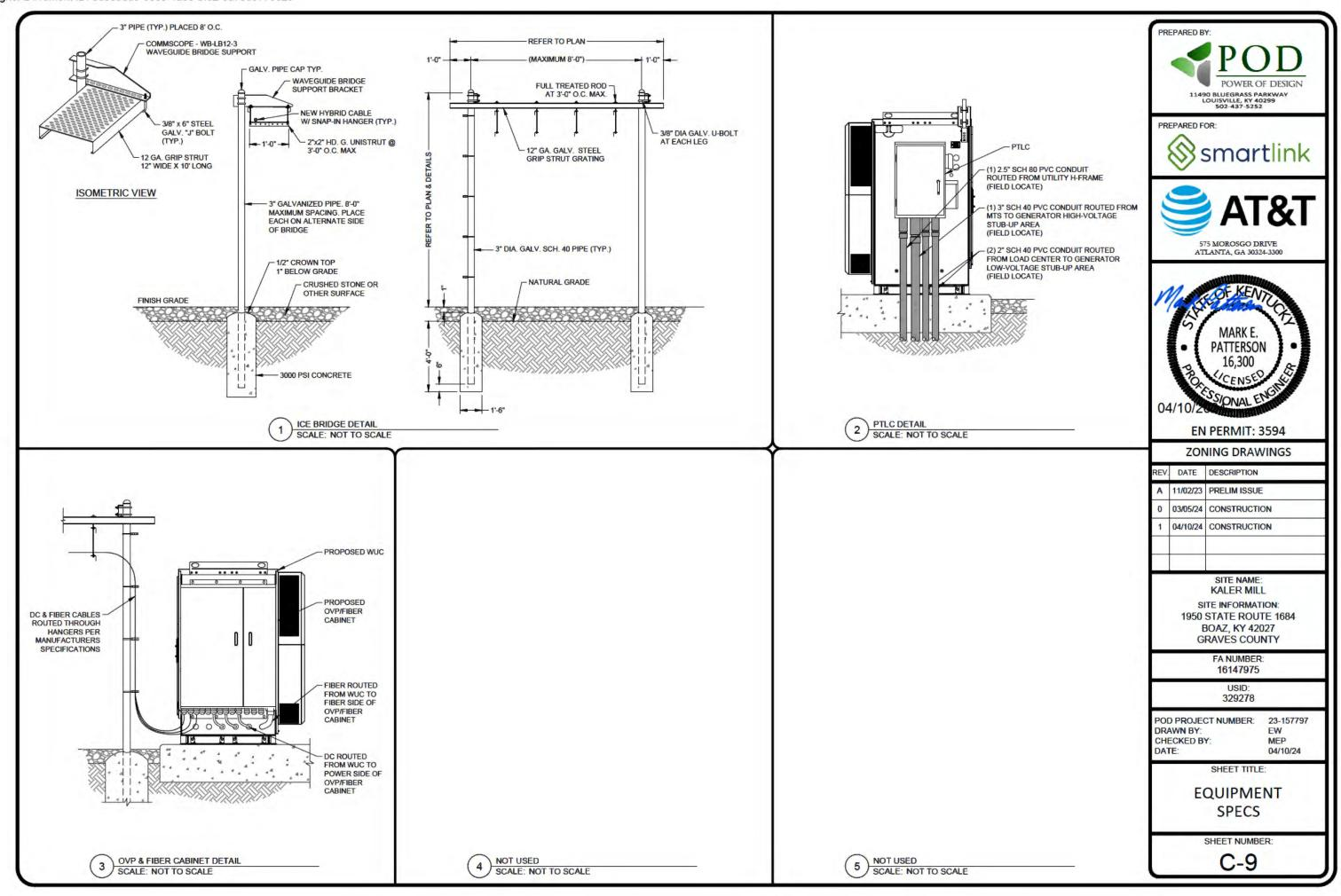


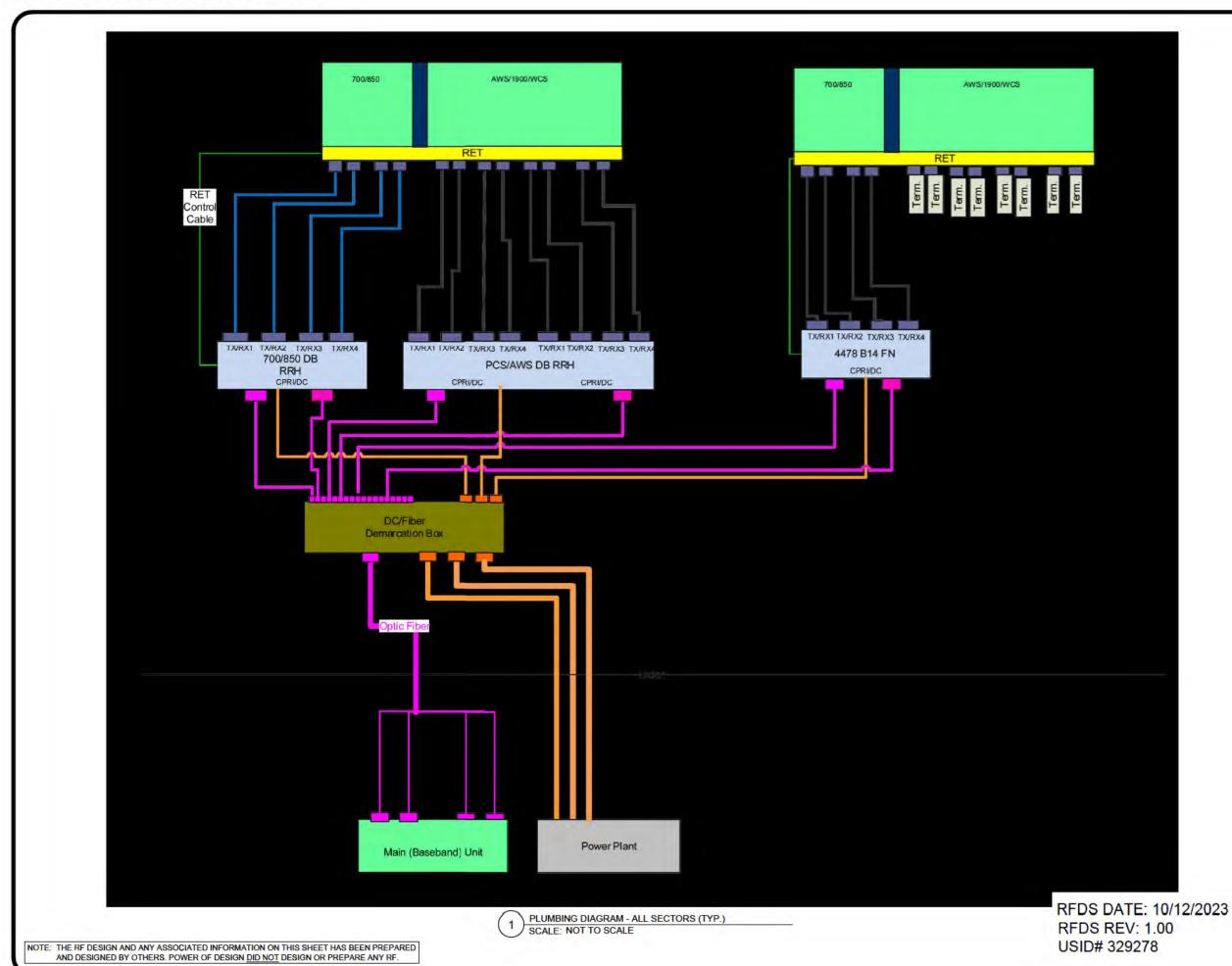
23-157797

04/10/24

FW

MEP





PREPARED BY:

POD

POWER OF DESIGN

11490 BLUEGRASS PARKWAY
LOUISVILLE, KY 40299
502-437-5252

PREPARED FOR:





ZONING DRAWINGS

REV.	DATE	DESCRIPTION
Α	11/02/23	PRELIM ISSUE
0	03/05/24	CONSTRUCTION
1	04/10/24	CONSTRUCTION

SITE NAME: KALER MILL SITE INFORMATION: 1950 STATE ROUTE 1684 BOAZ, KY 42027 GRAVES COUNTY

FA NUMBER: 16147975

USID: 329278

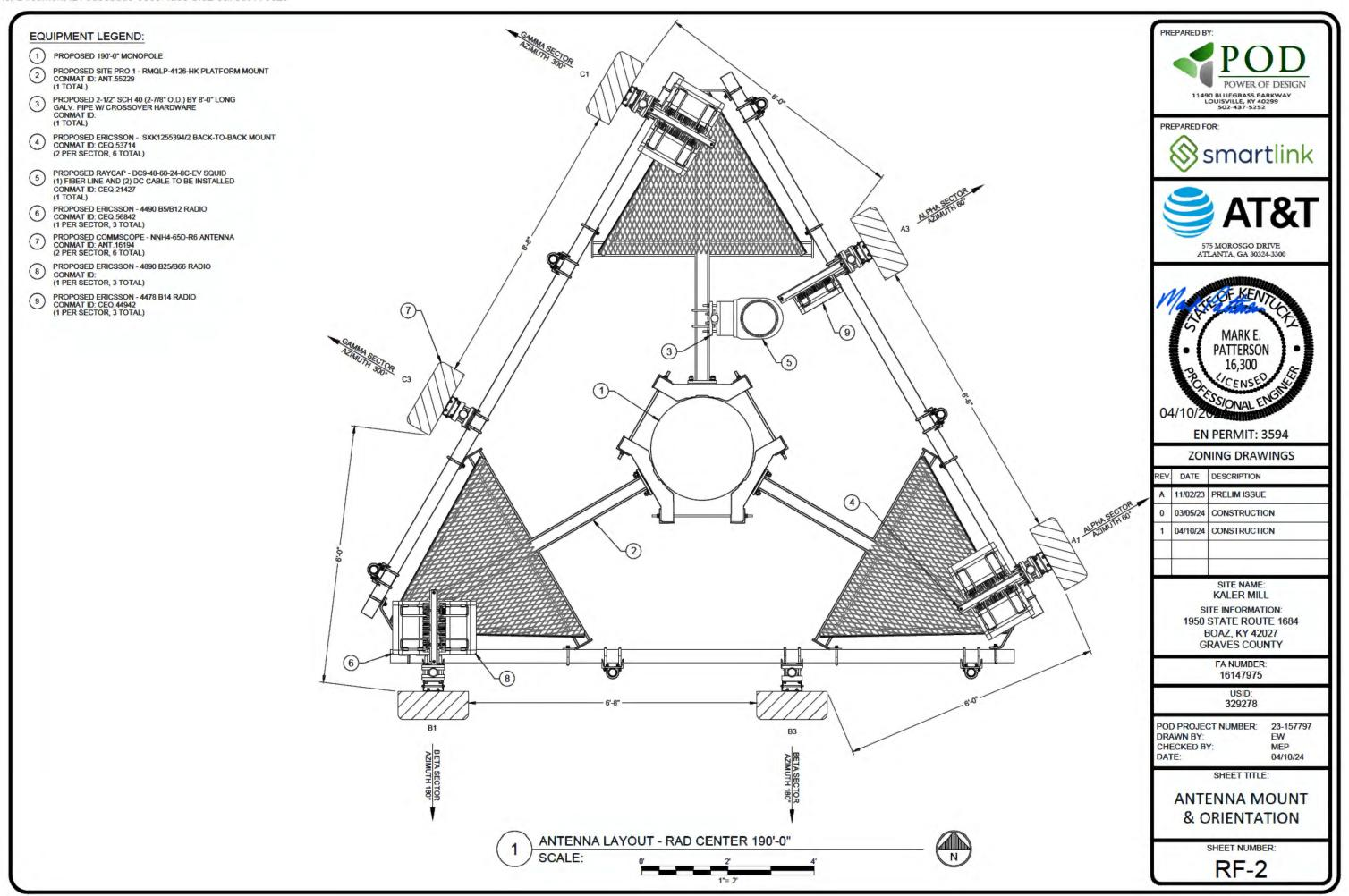
POD PROJECT NUMBER: 23-157797 DRAWN BY: EW CHECKED BY: MEP DATE: 04/10/24

SHEET TITLE:

PLUMBING DIAGRAM

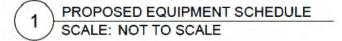
SHEET NUMBER:

RF-1



ALPHA						FINAL EQ (VERIFY V												
ALI IIA		ANTENNA				RADIO			DIPLEXER	1		TIMA		SURGE PROTECTION		CABL	ES	
POSITION	TECH.	STATUS/MANUFACTURER MODEL	AZIMUTH	RAD CENTER	QTY.	STATUS/MODEL	LOCATION	QTY.	STATUS	LOCATION	QTY.	STATUS	QTY.	STATUS/MODEL	QTY.	STATUS/TYPE	SIZE	LENGTH
	LTE				1	(P) ERICSSON - 4490 B5/B12	TOWER							(P) RAYCAP	1	(P) FIBER	3/8"	240'-0"
A1	5G	(P) COMMSCOPE - NNH4-65D-R6	60°	190'-0"	i	(P) ERICSSON - 4890 B25/B68	TOWER	-	-		-	\ \ \ \ \ \ \ \ \ \ \ \ \ \ \ \ \ \ \	1	DC9-48-60-24-8C-EV	2	(P) DC	7/8*	240'-0"
A2	-		-	-	-	-	-	-	-	-	,	-	-		-	-	-	-
A3	LTE	(P) COMMISCOPE - NNH4-85D-R6	60*	190'-0"	1	(P) ERICSSON - 4478 B14	TOWER			-								
A4				٠								•				٠		
A5	-		-	-	-	-	-	-	-	-	-	-	-		-	-	-	-
ETA																		
	LTE	(T) COMMANDODE ANALYSED DO		4000 00	1	(P) ERICSSON - 4490 B5/B12	TOWER											
B1	5G	(P) COMMSCOPE - NNH4-65D-R6	180*	190'-0"	1	(P) ERICSSON - 4890 B25/B66	TOWER		-	-	-	-		-	-	-	-	-
B2	-	-	-	-	-	-	-	-	-	-	-	-	-	-	-	-	-	-
В3	LTE	(P) COMMSCOPE - NNH4-85D-R6	180*	190'-0"	1	(P) ERICSSON - 4478 B14	TOWER	-	-	-	-		-		-	-	-	-
B4	-		-	-	-	-	-	-	1-	-	-	-	-	-	-	-	-	-
B5	-	-	-	-	-	-	-	-	-	-	-	-	-	-	-	-	-	-
3AMMA	1																	
	LTE	12.22.22.23.23	17.5		1	(P) ERICSSON - 4490 B5/B12	TOWER											
C1	5G	(P) COMMSCOPE - NNH4-65D-R6	300°	190'-0"	1	(P) ERICSSON - 4890 B25/B66	TOWER					•			-	-		
C2	-	-	-	-	-	-	-	-	-	-	-	-	-	-	-	-	-	-
СЗ	LTE	(P) COMMSCOPE - NNH4-85D-R6	300*	190'-0"	1	(P) ERICSSON - 4478 B14	TOWER		-	Е	-	-			-	•		
C4	-	,	-	-	-	-	-	-	-	-	-	-	-		-	-	-	-
C5	-	-	-			-	-	-	-	-			-	-	-	-	-	-

NOTE: (E) - EXISTING (R) - RELOCATED (P) - PROPOSED



RFDS DATE: 10/12/2023 RFDS REV: 1.00

USID# 329278



PREPARED FOR:

Smartlink





EN PERMIT: 3594

ZONING DRAWINGS REV. DATE DESCRIPTION

REV.	DATE	DESCRIPTION	
A	11/02/23	PRELIM ISSUE	
0	03/05/24	CONSTRUCTION	
1	04/10/24	CONSTRUCTION	

SITE NAME: KALER MILL SITE INFORMATION: 1950 STATE ROUTE 1684 BOAZ, KY 42027 GRAVES COUNTY

FA NUMBER: 16147975

USID: 329278

POD PROJECT NUMBER: 23-157797
DRAWN BY: EW
CHECKED BY: MEP
DATE: 04/10/24

SHEET TITLE:

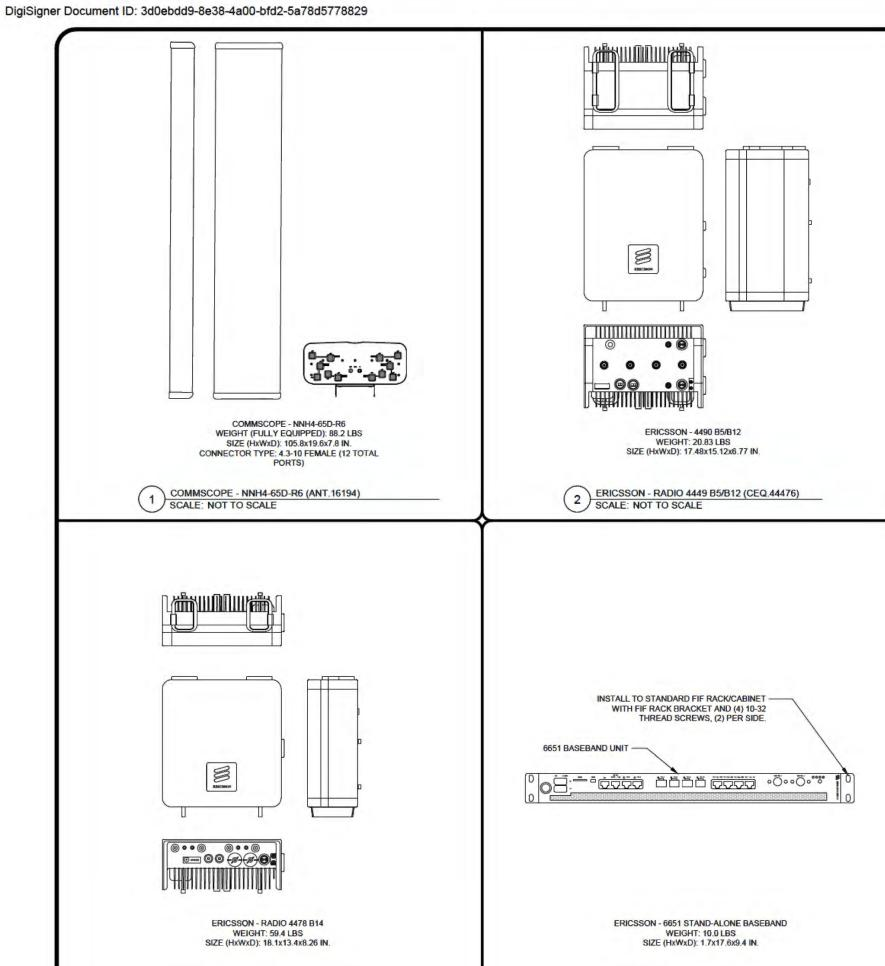
TOWER ELEVATION

SHEET NUMBER:

RF-3

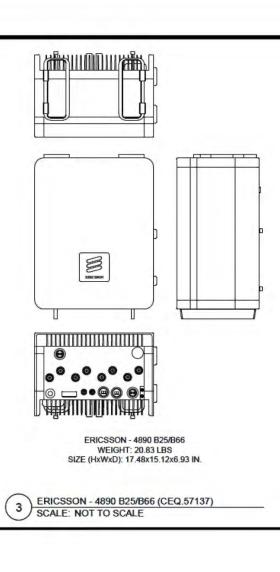
ERICSSON - RADIO 4478 B14 (CEQ.44942)

SCALE: NOT TO SCALE



ERICSSON - BB 6651

SCALE: NOT TO SCALE





575 MOROSGO DRIVE ATLANTA, GA 30324-3300



REV.	DATE	DESCRIPTION
A	11/02/23	PRELIM ISSUE
0	03/05/24	CONSTRUCTION
1	04/10/24	CONSTRUCTION

SITE NAME: **KALER MILL** SITE INFORMATION: 1950 STATE ROUTE 1684 BOAZ, KY 42027 **GRAVES COUNTY**

> FA NUMBER: 16147975

> > USID: 329278

POD PROJECT NUMBER: DRAWN BY: CHECKED BY:

DATE:

EW MEP 04/10/24

23-157797

SHEET TITLE:

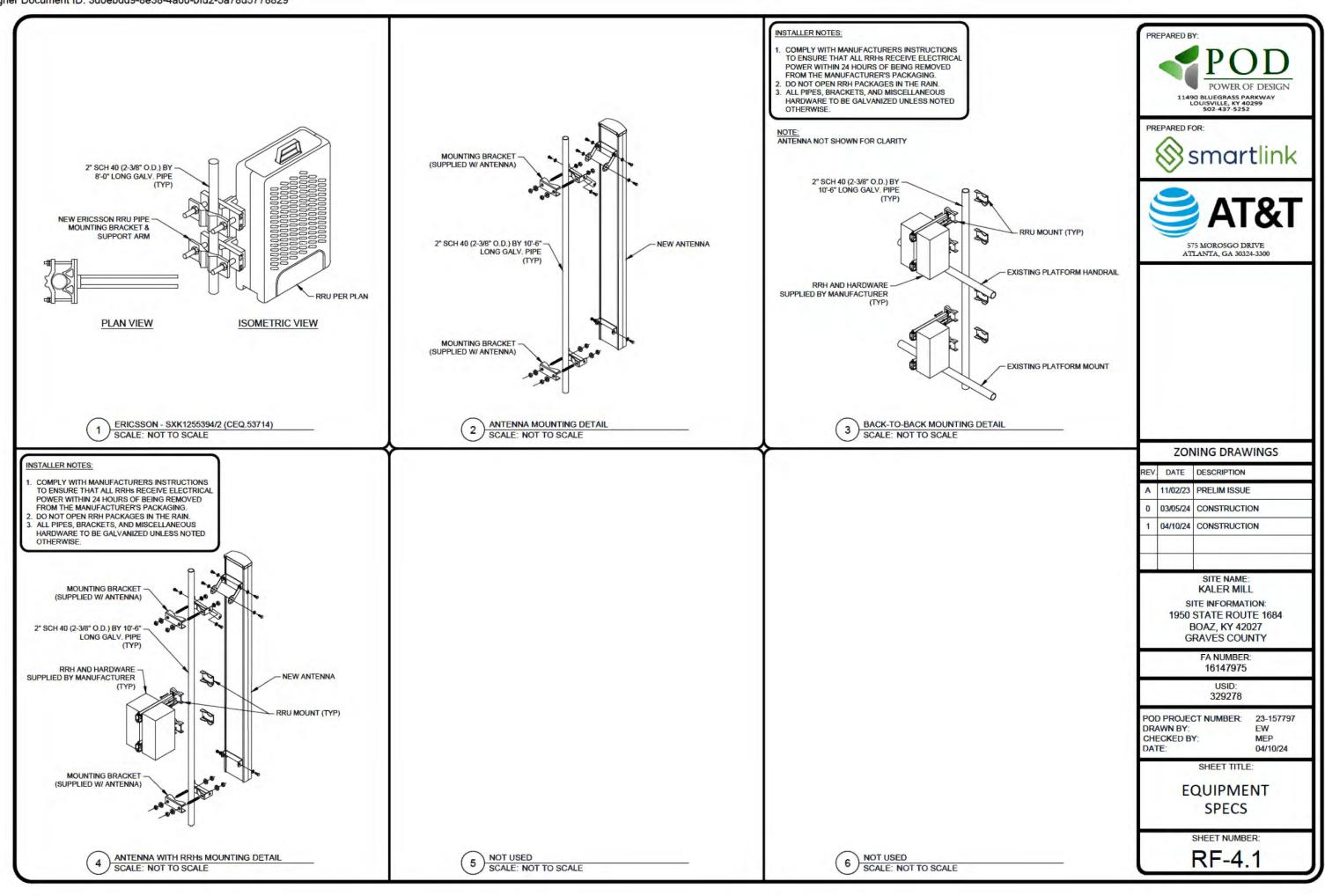
EQUIPMENT SPECS

SHEET NUMBER:

RF-4

RAYCAP - DC9-48-60-24-8C WEIGHT (WITHOUT MOUNTING HARDWARE): 26.2 LBS SIZE (HxWxD): 31.4x10.2x10.2 IN.

RAYCAP - DC9-48-60-24-8C-EV (CEQ.21427) (6) RAYCAP - DOS-40-00 2...
SCALE: NOT TO SCALE



ITEM	QTY	PART	PART DESCRIPTION	LENGTH	UNIT WT.	NET WT.
1	6	X-LWRM	RING MOUNT WELDMENT		68.81	412.85
2	66	G58LW	5/8" HOG LOCKWASHER		0.03	1.72
3	60	A58NUT	5/8" HOG A325 HEX NUT		0.13	7.79
4	18	G58R-24	5/8" x 24" THREADED ROD (HOG		2.09	37.63
4	18	G58R-48	5/8" x 48" THREADED ROD (HOG.)		4.18	75.27
5	24	A58234	5/8" x 2-3/4" HOG A325 HEX BOLT	2 3/4 in	0.36	8.54
6	24	A58FW	5/8" HOG A325 FLATWASHER		0.03	0.82
7	36	X-UB1306	1/2" X 3-5/8" X 6" X 3" U-BOLT (HOG.)		0.83	29.82
8	264	G12FW	1/2" HOG USS FLATWASHER	3/32 in	0.03	9
9	252	G12LW	1/2" HOG LOCKWASHER	1/8 in	0.01	3.5
10	252	G12NUT	1/2" HOG HEAVY 2H HEX NUT		0.07	18.05
11	12	P2126	2-3/8" X 126" (2" SCH. 40) GALVANIZED PIPE	126 in	40.75	489.03
12	84	X-UB1212	1/2" X 2-4/2" X 4-1/2" X 2" U-BOLT (HOG		0.63	52.51
13	3	P3174	3-1/2" X 74" SCH 40 GALVANIZED PIPE	174 in	109.97	329.9
14	3	X-SV196L	LONG PLATFORM WELDMENT		230.94	692.81
15	3	P2174	2-3/8" OD X 74" SCH 40 GALVANIZED PIPE	174 in	55.75	167.24
16	12	SCX1	CROSSOVER PLATE 2-3/8" X 2-3/8"	6 in	3.71	44.5
17	15	SCX4	CROSSOVER PLATE	8 1/2 in	6.02	90.32
18	6	G58NUT	5/8" HOG HEAVY 2H HEX NUT		0.13	0.78
19	6	X-254923	PLATFORM REINFORCEMENT KIT ANGLE	84 in	22.83	137
20	6	X-TBW	T-BRACKET WELDMENT		13.6	81.6
21	6	G5802	5/8" x 2" HOG HEX BOLT GR5		0.27	1.62
22	12	G12065	4/2" x 6-4/2" HOG HEX BOLT GR5 FULL THREAD	5 1/2 in	0.41	4.91
23	3	X-AHCP	ANGLE HANDRAIL CORNER PLATE		12.92	38.76
					TOTAL WT. #	2735.65







ZONING DRAWINGS

REV	DATE	DESCRIPTION	
Α	11/02/23	PRELIM ISSUE	
0	03/05/24	CONSTRUCTION	
1	04/10/24	CONSTRUCTION	

SITE NAME: KALER MILL SITE INFORMATION: 1950 STATE ROUTE 1684 BOAZ, KY 42027 GRAVES COUNTY

FA NUMBER: 16147975

USID: 329278

POD PROJECT NUMBER: 23-157797 DRAWN BY: EW CHECKED BY: MEP DATE:

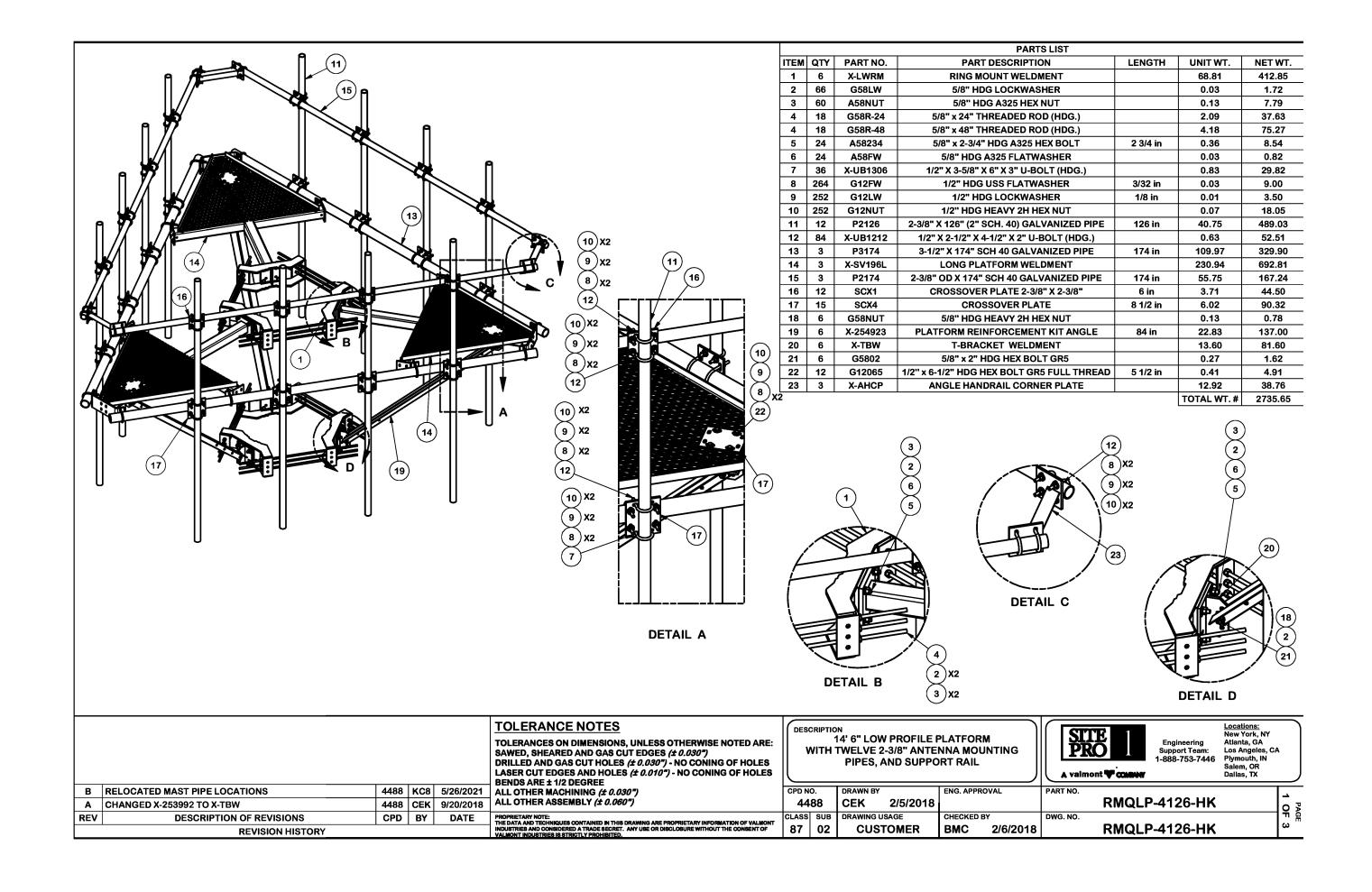
04/10/24

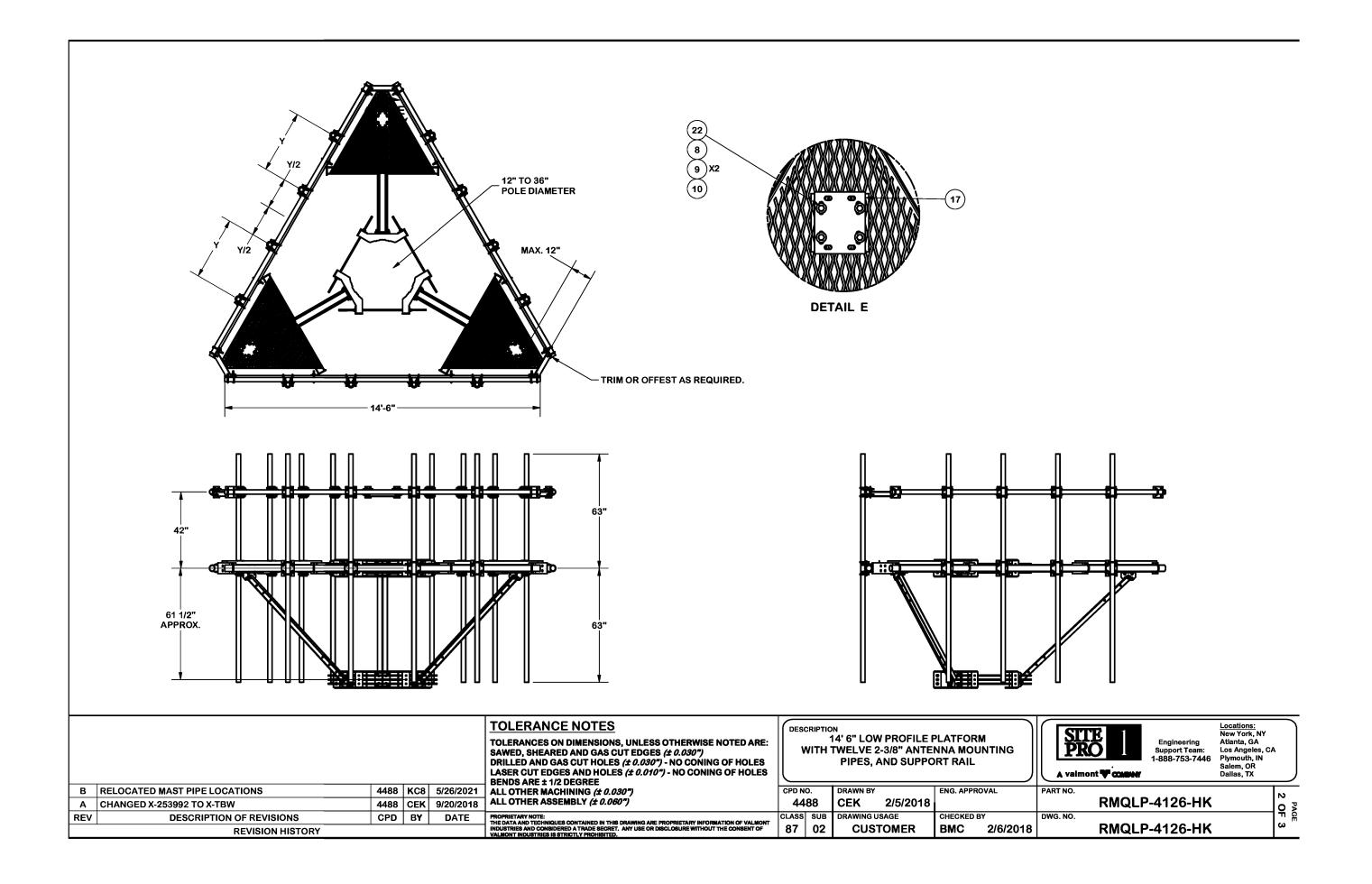
SHEET TITLE:

MOUNT PARTS LIST

SHEET NUMBER:

SITE PRO 1 - RMQLP-4126-HK PLATFORM MOUNT SCALE: NOT TO SCALE





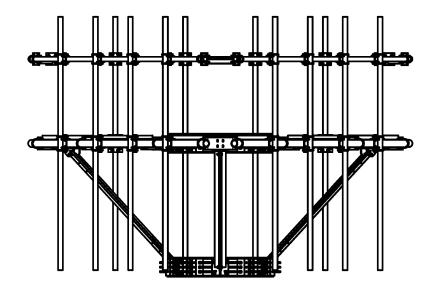
B RELOCATED MAST PIPE LOCATIONS

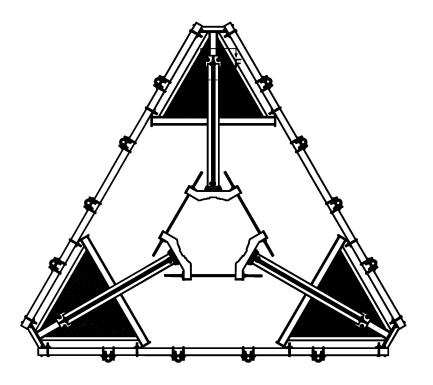
DESCRIPTION OF REVISIONS

REVISION HISTORY

A CHANGED X-253992 TO X-TBW

REV



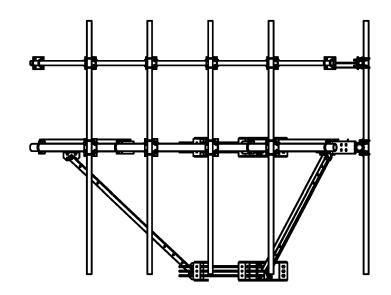


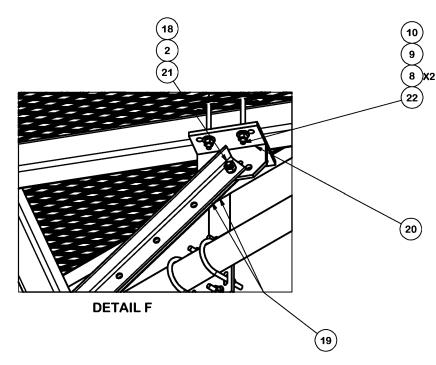
4488 KC8 5/26/2021

4488 CEK 9/20/2018

DATE

CPD BY





TOLERANCE NOTES

TOLERANCES ON DIMENSIONS, UNLESS OTHERWISE NOTED ARE: SAWED, SHEARED AND GAS CUT EDGES (± 0.030") - NO CONING OF HOLES LASER CUT EDGES AND HOLES (± 0.010") - NO CONING OF HOLES BENDS ARE ± 1/2 DEGREE ALL OTHER MACHINING (± 0.030")
ALL OTHER ASSEMBLY (± 0.060")

•				
PROPRIETARY NOTE:				
THE DATA AND TECHNIQUES CONTAIN	ED IN THIS DE	RAWING ARE PROPRIE	ETARY INFORMATION OF VALL	ON
INDUSTRIES AND CONSIDERED A TRAD				
VALMONT INDUSTRIES IS STRICTLY PR				

DESCRIPTION 14' 6" LOW PROFILE PLATFORM WITH TWELVE 2-3/8" ANTENNA MOUNTING

PIPES, AND SUPPORT RAIL



Locations:
New York, NY
Atlanta, GA
Los Angeles, CA
Plymouth, IN
Salem, OR
Dallas, TX

	CPD NO.		DF	DRAWN BY		ENG. APPRO	VAL	PART NO.	
4488		88	8 C	CEK 2/5/2018					RM
	CLASS	SUB	SUB DE	RAWING US	AGE	CHECKED BY	,	DWG. NO.	
	87	02	02	CUST	OMER	BMC	2/6/2018		RM

N BY		ENG. APPRO	VAL	PART NO.		ω	
(2/5/2018				RMQLP-4126-HK	ō :	PΑ
ING U	SAGE	CHECKED BY	•	DWG. NO.		П	e.
UST	OMER	BMC	2/6/2018		RMQLP-4126-HK	ω	
							_

EXHIBIT C TOWER AND FOUNDATION DESIGN



April 4, 2024

Kentucky Public Service Commission 211 Sower Boulevard Frankfort, KY 40602

RE: Site Name – Kaler Mill Proposed Cell Tower 36° 53'41.34" (36.894819°) -88° 34' 37.68" (-88.577135°)

Dear Kentucky Public Service Commission:

The Project / Construction Manager for the proposed new communications facility will be John Lounsbury. His contact information is (770) 865-2254 or jlounsbury@Tillmaninfrastructure.com

John has been in the industry completing civil construction and constructing towers since 1996. He has worked at Tillman Infrastructures since 2018 completing project and construction management on new site build projects.

Thank you,

Kendra Morehead

Kendra Moorhead

Director of Construction East Region - Tillman Infrastructure

770-714-9771

Kaler Mill – List of Qualified Professionals

Mark E. Patterson Professional Engineer, Kentucky License 16,300 Licensed Professional Land Surveyor, License No. 3136 Power of Design 11490 Bluegrass Parkway Louisville, KY 40299

Keith J. Tindall Kentucky License 20897 Saber Industries Inc. 8653 East Highway 67 Alvarado, TX 76009

John Lounsbury Construction Manager Tillman Infrastructure, LLC. 299 Market St, Suite 350 Saddle Brook, NJ 07663

Sherri Lewis RF Engineer 1025 Lenox Park Blvd. NE, 3rd Floor Atlanta, GA 30319



April 25, 2024

Ms. Chelsea Iglesias
Project Controls Coordinator Sr.
Tillman Infrastructure, LLC.
299 Market St, Suite 350
Saddle Brook, NJ 07663

RE: 190' Sabre Monopole for TI-OPP-32955, KY (Sabre #24-5058-TJH)

Dear Ms. Iglesias,

As shown in our Structural Design Report #24-5058-TJH dated April 18, 2024, the above referenced monopole has been designed for a Basic Wind Speed of 106 mph and 30 mph with 1.5" radial ice, Structure Class II, Exposure Category C, Topographic Category 1 in accordance with the Telecommunications Industry Association Standard ANSI/TIA-222-H, "Structural Standard for Antenna Supporting Structures, Antennas and Small Wind Turbine Support Structures".

When designed according to this standard, the wind pressures and steel strength capacities include several safety factors. Therefore, it is highly unlikely that the monopole will fail structurally in a wind event where the design wind speed is exceeded within the range of the built-in safety factors.

Should the wind speed increase beyond the capacity of the built-in safety factors, to the point of failure of one or more structural elements, the most likely location of the failure would be within the monopole shaft, above the base plate. Assuming that the wind pressure profile is similar to that used to design the monopole, the monopole will buckle at the location of the highest combined stress ratio within the monopole shaft. This is likely to result in the portion of the monopole above leaning over and remaining in a permanently deformed condition. Please note that this letter only applies to the above referenced monopole designed and manufactured by Sabre Industries. This would effectively result in a fall radius of 50 feet or less.

Sincerely,

Keith J. Tindall, P.E., S.E. Vice President, Telecom Engineering



Structural Design Report

190' Monopole

Site: TI-OPP-32955, KY Site Number: 16147975

Prepared for: TILLMAN INFRASTRUCTURE, LLC by: Sabre Industries TM

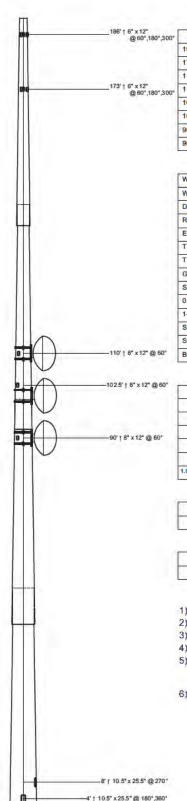
Job Number: 24-5058-TJH

April 18, 2024

Monopole Profile	1
Foundation Design Summary (Option 1)	2
Foundation Design Summary (Option 2)	3
Pole Calculations	4-23
Foundation Calculations	24-33



Length (ft)	53:-3*	/	53-6	/	53.6*	/	49-6
Number Of Sides				18			
Thickness (in)	7/16		3/8"		5/16"		1/4"
Lap Splice (ft)		8.9"		7 0.		5-0*	
Top Diameter (In)	60.04"		47.3"		33.91*		21*
Bottom Diameter (in)	76.09**		63.43*		50.04"		35.92*
Taper (in/ft)				0.3014			
Grade				A572-85			
Weight (lbs)	20261		12680		8064		4363
Overall Steel Height (ft)		4)		189			



Designed Appurtenance Loading

Elev	Description	Tx-Line
190	(1) 278 sq. ft. EPA 6000# (no loe)	(9) 1 5/8"
175	(1) 278 sq. ft. EPA 6000# (no loe)	(9) 1 5/8"
110	(1) Dish Mount (Monopole Only) - Pipe Mount (8-10' Dish)	
110	(1) 8' Solid Dish W/ Radome	(1) EW63
100	(1) Dish Mount (Monopole Only) - Pipe Mount (8'-10' Dish)	
100	(1) 8' Solid Dish W/ Radome	(1) EW63
90	(1) Dish Mount (Monopole Only) - Pipe Mount (8-10' Dish)	
90	(1) 8' Solid Dish W/ Radome	(1) EW63

Design Criteria - ANSI/TIA-222-H

Wind Speed (No Ice)	106 mph
Wind Speed (Ice)	30 mph
Design Ice Thickness	1.50 in
Risk Category	11
Exposure Category	C
Topographic Factor Procedure	Method 1 (Simplified)
Topographic Category	1
Ground Elevation	408 ft
Seismic Importance Factor, le	1.00
0.2-sec Spectral Response, Ss	0.996 g
1-sec Spectral Response, S1	0.327 g
Site Class	D (DEFAULT)
Seismic Design Category	D
Basic Seismic Force-Resisting System	Telecommunication Tower (Pole: Steel)

Limit State Load Combination Reactions

Load Combination	Axial (kips)	Shear (kips)	Moment (ft-k)	Deflection (ft)	Sway (deg)
1.2 D + 1.0 Wo	68.5	45.81	6539.93	11.72	8.04
0.9 D + 1.0 Wo	51.4	46.26	6498.47	11.56	7.89
1.2 D + 1.0 Di + 1.0 Wi	111.87	6.47	976.39	1.85	1.27
1.2 D + 1.0 Ev + 1.0 Eh	79.65	8.72	1463.05	2.84	1.95
0.9 D - 1.0 Ev + 1.0 Eh	43.39	8.89	1440.11	2.74	1.87
1.0 D + 1.0 Wo (Service @ 60 mph)	57.03	13.11	1861.9	3.38	2.3

Base Plate Dimensions

Shape	Diameter	Thickness	Bolt Circle	Bolt Qty	Bolt Diameter
Round	89.25"	2.25"	83.5*	20	2.25"

Anchor Bolt Dimensions

Length	Diameter	Hole Diameter	Weight	Туре	Finish
84*	2.25	2.625"	2422	A615-75	Galv

Notes

- 1) Antenna Feed Lines Run Inside Pole
- 2) All dimensions are above ground level, unless otherwise specified.
- 3) Weights shown are estimates. Final weights may vary.
- 4) Full Height Step Bolts
- This tower design and, if applicable, the foundation design(s) shown on the following page(s) also meet or exceed the requirements of the 2015 International Building Code.
- 6) Tower Rating: 84.2%



Sabre Industries 7101 Southbridge Drive P.O. Box 658 Sioux City, IA 51102-0658 Phone: (712) 258-6690 Fax: (712) 279-0814

rmetion contained herein is the sole property of Sabre Communications Corporation, constitutes a tede rel as defined by lowe Code Ch. 550 and shall not be reproduced, copied or used in whice or part for any rose whatsower willhould the prior willette consent of Sabre Communications. Oxporation.

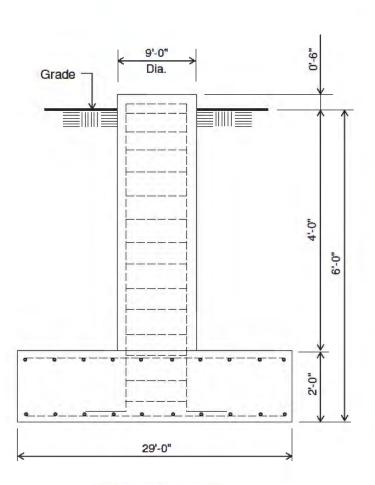
Job:	24-5058-TJH		
Customer	TILLMAN INFRAS	TRUCTURE, LLC	
Site Name:	TI-OPP-32955, KY	16147975	
Description:	190' Monopole		
Date:	4/18/2024	By: TTW	



No.: 24-5058-TJH Date: 04/18/24 By: TTW

<u>Customer: TILLMAN INFRASTRUCTURE, LLC</u> <u>Site: TI-OPP-32955, KY 16147975</u>

190' Monopole



ELEVATION VIEW

(72.90 Cu. Yds.) (1 REQUIRED; NQT TO SCALE)

Notes:

- Concrete shall have a minimum 28-day compressive strength of 4,500 psi, in accordance with ACI 318-14.
- Rebar to conform to ASTM specification A615 Grade 60.
- All rebar to have a minimum of 3" concrete cover.
- All exposed concrete corners to be chamfered 3/4".
- The foundation design is based on the geotechnical report by POD, Project No. 23-157981, dated April 11, 2024.
- See the geotechnical report for compaction requirements, if specified.
- 4 ft of soil cover is required over the entire area of the foundation slab.
- This foundation is designed for a max capacity ratio of 90%.
- The bottom anchor bolt template shall be positioned as closely as possible to the bottom of the anchor bolts.

	Rebar Schedule for Pad and Pier
Pier	(58) #9 vertical rebar w/ hooks at bottom w/ #5 ties, (2) within top 5" of pier, then 4" C/C
Pad	(42) #10 horizontal rebar evenly spaced each way top and bottom (168 total)

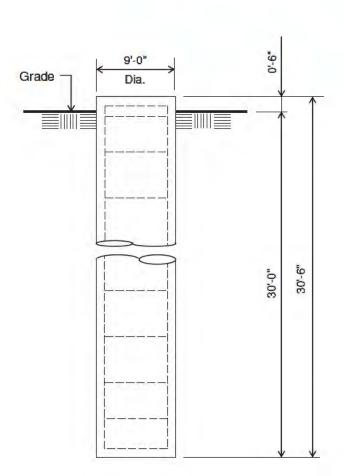
Information contained herein is the sole property of Sabre Industries, constitutes a trade secret as defined by Iowa Code Ch. 550 and shall not be reproduced, copied or used in whole or part for any purpose whatsoever without the prior written consent of Sabre Industries.



No.: 24-5058-TJH Date: 04/18/24 By: TTW

Customer: TILLMAN INFRASTRUCTURE, LLC Site: TI-OPP-32955, KY 16147975

190' Monopole



ELEVATION VIEW

(71.86 Cu. Yds.) (1 REQUIRED; NQT TO SCALE)

Notes:

- Concrete shall have a minimum 28-day compressive strength of 4,500 psi, in accordance with ACI 318-14.
- Rebar to conform to ASTM specification A615 Grade 60.
- All rebar to have a minimum of 3" concrete cover.
- All exposed concrete corners to be chamfered 3/4".
- The foundation design is based on the geotechnical report by POD, Project No. 23-157981, dated April 11, 2024.
- See the geotechnical report for drilled pier installation requirements, if specified.
- This foundation is designed for a max capacity ratio of 90%.
- The bottom anchor bolt template shall be positioned as closely as possible to the bottom of the anchor bolts.

	Rebar Schedule for Pier						
Pier	(58) #9 vertical rebar w/ #5 ties, (2) within top 5" of pier, then 6" C/C						
	of pier, then 6 C/C						

Information contained herein is the sole property of Sabre Industries, constitutes a trade secret as defined by Iowa Code Ch. 550 and shall not be reproduced, copied or used in whole or part for any purpose whatsoever without the prior written consent of Sabre Industries.

(USA 222-H) - Monopole Spatial Analysis (c) 2017 Guymast Inc.

Tel: (416) 736-7453 Fax: (416) 736-4372 Web: www.guymast.com

Processed under license at:

Sabre Towers and Poles on: 18 apr 2024 at: 11:25:43

190' Monopole / TI-OPP-32955, KY

* All pole diameters shown on the following pages are across corners. See profile drawing for widths across flats.

POLE GEOMETRY

ELEV ft	NAME		DIAM		•*Pn	• *Mn	TYPE	OVERLA LENGTH I		w/t
189.0						<u></u>				
	A	18	21.32	0.250	1223.3	3 520.0			1:	3.6
144 5			34.94	0.250		5 1274.0				
144.5			34.94	0.250		1274.0				
	A/B		35.97	0.312				5.00	1.69	
139.5	• • • • • • •			0.312	2480					
	В	18							18	8.9
98.0				0.312						
	B/C	18		0.312	3010.0	6 2951.7		7.00	1.70	
01 0	•		50.18	0.375				,,,,,		
91.0				0.375	3949.	 6 3985.3				
	С	18		0.375	4457.	7 5547.4			22	2.3
53.2										
	C/D			0.375			SLIP	8.75	1.67	
44.5			63.66 	0.438	5655.2	2 7247.1				
	D		63.66	0.438	5655.2	2 7247.1			24	4 4
			77.26	0.438					2.	4.4
0.0	• • • • • • •				• • • • • •					
	SSEMBLY									
SECTION		Ξ		BOLTS	AT BASI	E OF SEC	TION		CAL	
NAME	ELEV	/ NUN	MBER TY	PE			SHI	READS IN EAR PLANE		
	ft	=			in		ksi		ft	t
A	139.500)	0 A3	325	0.00	9	2.0		139.50	
B C	91.000 44.500)	0 A3 0 A3 0 A3	325 325	0.00	9	2.0		91.000 44.500	
D	0.000)	0 A3	325	0.00	9	2.0	0	0.00	0
	ECTIONS									
SECTION	No.of I	LENGTI	H OUTSIDE	.DIAMETE	R BEI	ND MA	T- FL	ANGE.ID	FLANGE.	WELD
NAME	SIDES		ВС	TO TO	P RAI	D ER	IAL BO	TOP	GROUP.:	ID
		ft	t i	.n i	.n :	in			DO1	101
A	18	49.5	50 36.4	7 21.3	2 0.0	625	1 0	0	0	0
B C	18 18	53.5	50 50.8	34.4	4 0.0	625 625	2 0	0 0 0	0	0
D	18	53.2	25 77.2	6 60.9	7 0.0	625	4 0	ŏ	ŏ	0

* - Diameter of circumscribed circle

MATERIAL TYPES ==========

TYPE OF SHAPE	TYPE NO	NO OF ELEM.	ORIENT HEIGHT		HEIGHT	WIDTH .THI		CKNESS. FLANGE			
			&	deg	in	in	in	in		deg	
PL	1	. 1		0.0	36.47	0.25	0.250	0.250	0.00	0.0	
PL	2	1		0.0	50.81	0.31	0.312	0.312	0.00	0.0	
PL	3	1		0.0	64.41	0.38	0.375	0.375	0.00	0.0	
PL	4	1		0.0	77.26	0.44	0.438	0.438	0.00	0.0	

& - With respect to vertical

MATERIAL PROPERTIES

MATERIAL	ELASTIC	UNIT	STRI	THERMAL		
TYPE NO.	MODULUS ksi	WEIGHT pcf	Fu ksi	Fy ksi	COEFFICIENT /deg	
1	29000.0	490.0	80.0	65.0	0.00001170	
2	29000.0	490.0	80.0	65.0	0.00001170	
3	29000.0	490.0	80.0	65.0	0.00001170	
4	29000.0	490.0	80.0	65.0	0.00001170	

- * Only 5 condition(s) shown in full
 * Some concentrated wind loads may have been derived from full-scale wind tunnel testing

LOADING CONDITION A ------

106 mph wind with no ice. Wind Azimuth: 0 • (1.2 D + 1.0 Wo)

LOADS ON POLE

==========

LOAD	ELEV	APPLYLOADAT		LOAD	LOADFORCES		MOMENTS		
TYPE		RADIUS	AZI	AZI	HORIZ	DOWN	VERTICAL	TORSNAL	
	ft	ft			kip	kip	ft-kip	ft-kip	
					_	_	_	_	
С	189.000	0.00	0.0	0.0	11.9285	7.2000	0.0000	0.0000	
С	187.000	0.00	0.0	0.0	0.0000	2.1004	0.0000	0.0000	
С	184.500	0.00	0.0	0.0	0.0280	0.0151	0.0000	0.0000	
С	175.000	0.00	0.0	0.0	0.0308	0.0168	0.0000	0.0000	
С	174.000	0.00	0.0	0.0	0.0000	1.9544	0.0000	0.0000	
С	174.000	0.00	0.0	0.0	11.7238	7.2000	0.0000	0.0000	
С	165.000	0.00	0.0	0.0	0.0304	0.0168	0.0000	0.0000	
С	155.000	0.00	0.0	0.0	0.0300	0.0168	0.0000	0.0000	
С	145.000	0.00	0.0	0.0	0.0296	0.0168	0.0000	0.0000	
С	135.000	0.00	0.0	0.0	0.0291	0.0168	0.0000	0.0000	
С	125.000	0.00	0.0	0.0	0.0287	0.0168	0.0000	0.0000	
С	115.000	0.00	0.0	0.0	0.0282	0.0168	0.0000	0.0000	
С	109.000	0.00	0.0	0.0	0.0000	0.0667	0.0000	0.0000	
С	105.000	0.00	0.0	0.0	0.0276	0.0168	0.0000	0.0000	
С	99.000	0.00	0.0	0.0	0.0000	0.0606	0.0000	0.0000	
С	95.000	0.00	0.0	0.0	0.0271	0.0168	0.0000	0.0000	
С	89.000	0.00	0.0	0.0	0.0000	0.0545	0.0000	0.0000	
С	85.000	0.00	0.0	0.0	0.0264	0.0168	0.0000	0.0000	
С	75.000	0.00	0.0	0.0	0.0258	0.0168	0.0000	0.0000	
С	65.000	0.00	0.0	0.0	0.0250	0.0168	0.0000	0.0000	
C C	55.000	0.00	0.0	0.0	0.0241	0.0168	0.0000	0.0000	
С	45.000	0.00	0.0	0.0	0.0231	0.0168	0.0000	0.0000	
С	35.000	0.00	0.0	0.0	0.0219	0.0168	0.0000	0.0000	
С	25.000	0.00	0.0	0.0	0.0204	0.0168	0.0000	0.0000	
С	15.000	0.00	0.0	0.0	0.0184	0.0168	0.0000	0.0000	
D	189.000	0.00	180.0	0.0	0.0502	0.0705	0.0000	0.0000	
D	144.500	0.00	180.0	0.0	0.0729	0.1075	0.0000	0.0000	
D	144.500	0.00	180.0	0.0	0.0758	0.2523	0.0000	0.0000	

D	139.500	0.00	180.0	0.0	0.0758	0.2523	0.0000	0.0000
D	139.500	0.00	180.0	0.0	0.0779	0.1460	0.0000	0.0000
D	98.000	0.00	180.0	0.0	0.0947	0.1891	0.0000	0.0000
D	98.000	0.00	180.0	0.0	0.0969	0.4304	0.0000	0.0000
D	91.000	0.00	180.0	0.0	0.0969	0.4304	0.0000	0.0000
D	91.000	0.00	180.0	0.0	0.0985	0.2425	0.0000	0.0000
D	53.250	0.00	180.0	0.0	0.1070	0.2895	0.0000	0.0000
D	53.250	0.00	180.0	0.0	0.1072	0.6455	0.0000	0.0000
D	44.500	0.00	180.0	0.0	0.1072	0.6455	0.0000	0.0000
D	44.500	0.00	180.0	0.0	0.1077	0.3579	0.0000	0.0000
D	11.125	0.00	180.0	0.0	0.0979	0.4051	0.0000	0.0000
D	11.125	0.00	180.0	0.0	0.0987	0.4145	0.0000	0.0000
D	0.000	0.00	180.0	0.0	0.1010	0.4240	0.0000	0.0000

ANTENNA LOADING

ANTENNA			ATTAC	HMENT		ANTE	NNA FORCE	S
TYPE	ELEV ft	AZI	RAD ft	AZI	AXIAL kip	SHEAR kip	GRAVITY kip	TORSION ft-kip
STD+R	89.0	0.0	2.8	0.0	1.59	0.00	0.40	0.00
STD+R	99.0	0.0	2.7	0.0	1.63	0.00	0.40	0.00
STD+R	109.0	0.0	2.6	0.0	1.66	0.00	0.40	0.00

106 mph wind with no ice. Wind Azimuth: 0 • (0.9 D + 1.0 Wo)

LOADS ON POLE

LOAD TYPE	ELEV ft	APPLYLC RADIUS ft	ADAT AZI	LOAD AZI	FORO HORIZ kip	CES DOWN kip	MOM VERTICAL ft-kip	ENTS TORSNAL ft-kip
	189.000 187.000 184.500 175.000 174.000 155.000 145.000 135.000 125.000 109.000 99.000 99.000 99.000 95.000 85.000 75.000 65.000 35.000	0.00 0.00 0.00 0.00 0.00 0.00 0.00 0.0	0.0 0.0 0.0 0.0 0.0 0.0 0.0 0.0 0.0 0.0	0.0 0.0 0.0 0.0 0.0 0.0 0.0 0.0 0.0 0.0	11.9285 0.0000 0.0280 0.0308 0.0000 11.7238 0.0304 0.0296 0.0291 0.0287 0.0282 0.0000 0.0276 0.0000 0.0271 0.0000 0.0271 0.0000 0.0258 0.0258 0.0258 0.0241 0.0231 0.0219	5.4000 1.5753 0.0113 0.0126 1.4658 5.4000 0.0126 0.0126 0.0126 0.0126 0.0126 0.0500 0.0126 0.0454 0.0454 0.0126 0.0126 0.0126 0.0126	0.0000 0.0000 0.0000 0.0000 0.0000 0.0000 0.0000 0.0000 0.0000 0.0000 0.0000 0.0000 0.0000 0.0000 0.0000 0.0000 0.0000 0.0000	0.0000 0.0000 0.0000 0.0000 0.0000 0.0000 0.0000 0.0000 0.0000 0.0000 0.0000 0.0000 0.0000 0.0000 0.0000 0.0000
C C	25.000 15.000	0.00 0.00	0.0	0.0 0.0	0.0204 0.0184	0.0126 0.0126	0.0000 0.0000	0.0000 0.0000
D D D D D D D D D D D D D D D D D D D	189.000 144.500 139.500 139.500 98.000 91.000 91.000 53.250 53.250 44.500 44.500 11.125	0.00 0.00 0.00 0.00 0.00 0.00 0.00 0.0	180.0 180.0 180.0 180.0 180.0 180.0 180.0 180.0 180.0 180.0 180.0 180.0 180.0	0.0 0.0 0.0 0.0 0.0 0.0 0.0 0.0 0.0 0.0	0.0502 0.0729 0.0758 0.0758 0.0758 0.0947 0.0969 0.0969 0.1070 0.1072 0.1072 0.1077 0.0979	0.0529 0.0806 0.1892 0.1892 0.1095 0.1418 0.3228 0.1818 0.2172 0.4842 0.2684 0.3038 0.3109	0.0000 0.0000 0.0000 0.0000 0.0000 0.0000 0.0000 0.0000 0.0000 0.0000 0.0000 0.0000 0.0000	0.0000 0.0000 0.0000 0.0000 0.0000 0.0000 0.0000 0.0000 0.0000 0.0000 0.0000 0.0000

D 0.000 0.00 180.0 0.0 0.1010 0.3180 0.0000 0.0000

ANTENNA LOADING

AN	TENNA		ATTA	CHMENT		ANTE	NNA FORCE	s
TYPE	ELEV ft	AZI	RAD ft	AZI	AXIAL kip	SHEAR kip	GRAVITY kip	TORSION ft-kip
STD+R	89.0	0.0	2.8	0.0	1.59	0.00	0.30	0.00
STD+R	99.0	0.0	2.7	0.0	1.63	0.00	0.30	0.00
STD+R	109.0	0.0	2.6	0.0	1.66	0.00	0.30	0.00

30 mph wind with 1.5 ice. Wind Azimuth: $0 \cdot (1.2 \text{ D} + 1.0 \text{ Di} + 1.0 \text{ Wi})$

LOADS ON POLE

LOAD	ELEV	APPLYLO	ADAT	LOAD	FOR	CES		ENTS
TYPE		RADIUS	AZI	AZI	HORIZ	DOWN	VERTICAL	TORSNAL
	ft	ft			kip	kip	ft-kip	ft-kip
С	189.000	0.00	0.0	0.0	1.6384	17.9218	0.0000	0.0000
č	187.000	0.00	0.0	0.0	0.0000	2.1004	0.0000	0.0000
Ċ	184.500	0.00	0.0	0.0	0.0180	0.0271	0.0000	0.0000
Č	175.000	0.00	0.0	0.0	0.0197	0.0288	0.0000	0.0000
C	174.000	0.00	0.0	0.0	0.0000	1.9544	0.0000	0.0000
С	174.000	0.00	0.0	0.0	1.6048	17.8340	0.0000	0.0000
С	165.000	0.00	0.0	0.0	0.0194	0.0288	0.0000	0.0000
С	155.000	0.00	0.0	0.0	0.0190	0.0288	0.0000	0.0000
С	145.000	0.00	0.0	0.0	0.0186	0.0288	0.0000	0.0000
C	135.000	0.00	0.0	0.0	0.0182	0.0288	0.0000	0.0000
C	125.000	0.00	0.0	0.0	0.0178	0.0288	0.0000	0.0000
C	115.000	0.00	0.0	0.0	0.0174	0.0288	0.0000	0.0000
C C	109.000 105.000	0.00	0.0	0.0	0.0000 0.0169	0.0667 0.0288	0.0000 0.0000	0.0000
C	99.000	0.00	0.0	0.0	0.0000	0.0606	0.0000	0.0000
C	95.000	0.00	0.0	0.0	0.0164	0.0288	0.0000	0.0000
Č	89.000	0.00	0.0	0.0	0.0000	0.0545	0.0000	0.0000
Ċ	85.000	0.00	0.0	0.0	0.0159	0.0288	0.0000	0.0000
C	75.000	0.00	0.0	0.0	0.0153	0.0288	0.0000	0.0000
С	65.000	0.00	0.0	0.0	0.0147	0.0288	0.0000	0.0000
С	55.000	0.00	0.0	0.0	0.0140	0.0288	0.0000	0.0000
С	45.000	0.00	0.0	0.0	0.0132	0.0288	0.0000	0.0000
С	35.000	0.00	0.0	0.0	0.0122	0.0288	0.0000	0.0000
C	25.000	0.00	0.0	0.0	0.0111	0.0288	0.0000	0.0000
С	15.000	0.00	0.0	0.0	0.0095	0.0288	0.0000	0.0000
D	189.000	0.00	180.0	0.0	0.0081	0.1230	0.0000	0.0000
D	182.643	0.00	180.0	0.0	0.0081	0.1230	0.0000	0.0000
D	182.643	0.00	180.0	0.0	0.0087	0.1332	0.0000	0.0000
D	176.286	0.00	180.0	0.0	0.0087	0.1332	0.0000	0.0000
D	176.286	0.00	180.0	0.0	0.0092	0.1433	0.0000	0.0000
D	169.929	0.00	180.0	0.0	0.0092	0.1433	0.0000	0.0000
D	169.929	0.00	180.0	0.0	0.0097	0.1535	0.0000	0.0000
D	163.571	0.00	180.0	0.0	0.0097	0.1535	0.0000	0.0000
D D	163.571 157.214	0.00	180.0	0.0	0.0102	0.1635	0.0000	0.0000
D D	157.214	0.00	180.0 180.0	0.0	0.0102 0.0107	0.1635 0.1736	0.0000	0.0000
D	144.500	0.00	180.0	0.0	0.0112	0.1736	0.0000	0.0000
D	144.500	0.00	180.0	0.0	0.0112	0.3318	0.0000	0.0000
D	139.500	0.00	180.0	0.0	0.0116	0.3318	0.0000	0.0000
D	139.500	0.00	180.0	0.0	0.0119	0.2277	0.0000	0.0000
D	98.000	0.00	180.0	0.0	0.0142	0.2907	0.0000	0.0000
D	98.000	0.00	180.0	0.0	0.0145	0.5351	0.0000	0.0000
D	91.000	0.00	180.0	0.0	0.0145	0.5351	0.0000	0.0000
D	91.000	0.00	180.0	0.0	0.0147	0.3493	0.0000	0.0000
D	53.250	0.00	180.0	0.0	0.0157	0.4108	0.0000	0.0000
D	53.250	0.00	180.0	0.0	0.0157	0.7690	0.0000	0.0000
D	44.500	0.00	180.0	0.0	0.0157	0.7690	0.0000	0.0000
D D	44.500 11.125	0.00	180.0 180.0	0.0	0.0158 0.0142	0.4830 0.5321	0.0000 0.0000	0.0000
D	11.125	0.00	180.0	0.0	0.0142	0.5321	0.0000	0.0000
D	0.000	0.00	180.0	0.0	0.0146	0.5385	0.0000	0.0000

ANTENNA LOADING

ANTENNA.		ATTAC	CHMENT	ANTENNA FORCES				
TYPE	ELEV	AZI	RAD	AZI	AXIAL	SHEAR	GRAVITY	TORSION
	ft		ft		kip	kip	kip	ft-kip
STD+R	89.0	0.0	2.8	0.0	0.14	0.00	1.45	0.00
STD+R	99.0	0.0	2.7	0.0	0.14	0.00	1.46	0.00
STD+R	109.0	0.0	2.6	0.0	0.14	0.00	1.47	0.00

LOADING CONDITION AK -----

Seismic - Azimuth: 0 • (1.2 D + 1.0 Ev + 1.0 Eh)

LOADS ON POLE

LOAD TYPE	ELEV ft	APPLYLO RADIUS ft	ADAT AZI	LOAD AZI	FORO HORIZ kip	CES DOWN kip	MOM VERTICAL ft-kip	ENTS TORSNAL ft-kip
00000000000000000000000000000000	189.000 187.000 184.500 175.000 174.000 165.000 164.250 155.000 145.000 125.000 117.750 115.000 109.000 109.000 99.000 99.000 99.000 89.000 89.000 85.000 75.000 75.000 55.000 45.000 55.000 55.000	0.00 0.00	0.0 0.0 0.0 0.0 0.0 0.0 0.0 0.0 0.0 0.0	0.0 0.0 0.0 0.0 0.0 0.0 0.0 0.0 0.0 0.0	2.3097 0.6596 0.0046 0.0046 0.5314 1.9576 0.0041 1.0934 0.0032 0.0027 0.0024 1.1212 0.0020 0.1146 0.0071 0.0017 0.0017 0.0014 0.0039 0.0014 0.0039 0.0014 0.0039 0.0014	8.1564 2.3794 0.0171 0.0190 2.2139 8.1564 0.0190 0.0190 0.0190 0.0190 10.2012 0.0190 1.2167 0.0617 0.0617 0.0617 0.0190 1.2167 0.0190 1.2167 0.0190 0.0190 0.0190 0.0190	0.0000 0.0000	0.0000 0.0000
C C	26.620 25.000 15.000	0.00 0.00 0.00	0.0 0.0 0.0	0.0 0.0 0.0	0.1296 0.0001 0.0000	23.0733 0.0190 0.0190	0.0000 0.0000 0.0000	0.0000 0.0000 0.0000
D D	189.000 0.000	0.00	180.0 180.0	180.0 180.0	0.0000	0.0000	0.0000	0.0000

ANTENNA LOADING

ANTENNA	ATTAC	CHMENT	ANTENNA FORCES					
TYPE	ELEV ft	AZI	RAD ft	AZI	AXIAL kip	SHEAR kip	GRAVITY kip	TORSION ft-kip
STD+R STD+R STD+R	89.0 99.0 109.0		2.8 2.7 2.6	0.0 0.0 0.0	0.00 0.00 0.00	0.00 0.00 0.00	0.00 0.00 0.00	0.00 0.00 0.00

LOADING CONDITION AL -----

Seismic - Azimuth: 0 • (0.9 D - 1.0 Ev + 1.0 Eh)

LOADS ON POLE

=====	======									
LOAD TYPE	ELEV ft	APPLYLO	ADAT AZI	LOAD AZI		FORCE	ES DOWN kip	MOME VERTICAL ft-kip	NTS TORSNAL ft-kip	
000000000000000000000000000000000000000	189.000 187.000 184.500 175.000 174.000 165.000 165.000 155.000 125.000 125.000 117.750 115.000 109.000 109.000 99.000 99.000 99.000 99.000 85.000 75.000 75.000 75.000 75.000 75.000 75.000 75.000 75.000 75.000 75.000 75.000 75.000 76.000 76.000 77.000	0.00 0.00	0.0 0.0 0.0 0.0 0.0 0.0 0.0 0.0 0.0 0.0	0.0 0.0 0.0 0.0 0.0 0.0 0.0 0.0 0.0 0.0	0. 0. 0. 1. 0. 0. 0. 0. 0. 0. 0. 0. 0. 0	kip 3097 6596 0046 0046 5314 9576 0041 0934 0032 0027 0024 1212 0020 1146 0071 0017 0945 0053 0014 0039 0011 0008 6502 0006 0005 00005	4.4436 1.2963 0.0093 0.0104 1.2061 4.4436 0.0104 0.0104 0.0104 0.0104 0.55576 0.0104 0.6628 0.0411 0.6628 0.0375 0.0104 0.6628 0.0337 0.0104 0.0104 0.0104 0.0104 0.0104 0.0104 0.0104	ft-kip 0.0000	0.0000 0.0000	
C C	25.000 15.000	0.00 0.00	0.0	0.0		0001 0000	0.0104 0.0104	0.0000 0.0000	0.0000 0.0000	
D D	189.000 0.000	0.00	180.0 180.0	180.0 180.0		0000 0000	0.0000 0.0000	0.0000 0.0000	0.0000 0.0000	
	A LOADING									
TYPE	. ANTENNA .	ELEV	AZI	ATTACH RAD ft	MENT AZI	AXIAI kir	SHEA		S TORSION ft-kip	
STD+R STD+R STD+R		89.0 99.0 109.0	0.0 0.0 0.0	2.8 2.7 2.6	0.0 0.0 0.0	0.00 0.00 0.00	0.0	0.00	0.00 0.00 0.00	
=====	:======= :========	=========		======	=====	======	.======		=======	
(USA 2		onopole Spa	atial A		1		(c) 20	======================================	mast Inc.	
-	•	license at		A. (410)	750-4	372		web.www.gu	ymase.com	
	Towers an							r 2024 at:		
190' Monopole / TI-OPP-32955, KY										
MAXIMUM POLE DEFORMATIONS CALCULATED(w.r.t. wind direction)										
MAST ELEV	MASTDEFLECTIONS (ft)ROTATIONS (deg) ELEVHORIZONTAL DOWNTILTTWIST ft ALONG ACROSS ALONG ACROSS									

189.0 11.72A -0.06V 1.10A 8.04A -0.02V 0.02E

.....

Page 9

182.6	10.85A	-0.06V	0.98A	7.97A	-0.02V	0.02E
176.3	9.99A	-0.06V	0.86A	7.80A	-0.02V	0.02E
169.9	9.16A	0.05P	0.75A	7.55A	-0.02V	0.02E
163.6	8.35A	0.05P	0.64A	7.21A	-0.02V	0.02E
157.2	7.58A	0.05P	0.55A	6.81A	-0.02V	0.02E
150.9	6.86A	0.04P	0.47A	6.37A	-0.02V	0.02E
144.5	6.19A	0.04P	0.39A	5.92A	-0.02V	0.02E
139.5	5.69A	0.04P	0.34A	5.63A	-0.02V	0.02E
133.6	5.13A	0.04P	0.29A	5.27A	-0.02V	0.02E
127.6	4.60A	0.03P	0.24A	4.92A	-0.02V	0.02E
121.7	4.12A	0.03P	0.20A	4.58A	-0.02V	0.02E
115.8	3.66A	0.03P	0.17A	4.24A	-0.02V	0.02E
109.9	3.24A	0.03P	0.14A	3.91A	-0.02V	0.02E
103.9	2.86A	0.02P	0.11A	3.59A	0.02P	0.01E
98.0	2.50A	0.02P	0.09A	3.28A	0.02P	0.01E
91.0	2.12A	0.02P	0.07A	2.99A	0.02P	0.01E
85.6	1.85A	0.02P	0.06A	2.76A	0.02P	0.01E
80.2	1.60A	0.02P	0.05A	2.53A	0.02P	0.01E
74.8	1.38A	0.01P	0.04A	2.31A	0.02P	0.01D
69.4	1.17A	0.01P	0.03A	2.10A	0.02P	0.01D
64.0	0.98A	0.01P	0.02A	1.89A	0.02P	0.01D
58.6	0.81A	0.01P	0.02A	1.69A	0.02P	0.01D
53.2	0.66A	0.01P	0.01A	1.49A	0.01P	0.00D
44.5	0.46A	0.00P	0.01A	1.22A	0.01P	0.00D
38.9	0.35A	0.00P	0.00A	1.05A	0.01P	0.00D
33.4	0.25A	0.00P	0.00A	0.89A	0.01P	0.00D
27.8	0.17A	0.00P	0.00A	0.73A	0.01P	0.00D
22.2	0.11A	0.00P	0.00A	0.58A	0.01P	0.00D
16.7	0.06A	0.00P	0.00A	0.43A	0.00P	0.00D
11.1	0.03A	0.00P	0.00 AE	0.28A	0.00P	0.00D
5.6	0.01A	0.00P	0.00AE	0.14A	0.00P	0.00D
0.0	0.00A	0.00A	0.00A	0.00A	0.00A	0.00A

MAXIMUM ANTENNA AND REFLECTOR ROTATIONS

.... BEAM DEFLECTIONS (deg)
ROLL YAW PITCH TOTAL ELEV ANT ANT AZI TYPE ft deg 109.0 0.0 STD+R -3.767 J 0.119 K 3.865 A 3.865 A 99.0 0.0 STD+R -3.240 J 0.089 K 3.335 A 3.335 A 89.0 0.0 STD+R -2.810 J 0.068 K 2.901 A 2.901 A

MAXIMUM POLE FORCES CALCULATED(w.r.t. to wind direction)

MAST ELEV ft	AXIAL	ALONG	ACROSS	MOMENT.w.r. ALONG ft-kip	ACROSS	
189.0				0.07 D		
			-0.01 C	-83.17 D		
182.6	20.83 AH		0.03 C	-83.21 H		0.04 W
176.3		12.66 R		-169.58 A		
170.5				-169.59 A		
169.9	42.41 AF	24.82 Q	0.03 T	-310.51 A	-0.38 T	0.18 W
	42.41 AH	24.83 T	0.07 T	-310.59 A	-0.35 T	0.18 W
163.6				-482.88 A		
				-482.88 A		
157.2				-657.82 A		
				-657.86 A -835.46 B		
150.9						
				-1015.85 B		
144.5				-1015.86 I		
	48.44 AH	27.04 U	-0.10 N	-1159.85 B	-2.18 W	0.82 W
139.5	48.44 Y		0.15 B	-1159.76 I	-2.23 W	0.82 W
122.6				-1333.51 B		
133.6		27.77 M		-1333.47 B		
127.6	51.27 AH	28.25 M	-0.21 C	-1509.73 I	-2.94 W	
127.0		28.26 M	-0.22 C	-1509.60 I		
121.7	52.78 AA		-0.22 C	-1689.14 B	3.68 0	1.17 W
	52.78 AH	28.78 M	-0.15 0	-1689.23 B	3.56 0	1.16 W
115.8				-1870.70 B		
	54.32 Y	29.27 M		-1870.81 B		
109.9				-2055.94 B		
				-2056.13 B -2251.37 B		1.41 W
103.9				-2251.57 B		
				-2452.96 B		
98.0				-2452.89 B		
				-2705.01 B		
91.0		34.88 M		-2704.82 B	7.88 AB	
05.5				-2907.43 A	11.64 AB	12.82 E
85.6		37.11 M		-2907.33 A	11.64 AB	12.82 E
80.2				-3117.43 A		
00.2						

	71.53 Y	37.75 M	0.75 P	-3117.46 A	12.62 V	12.90 E
74.0		38.33 M	0.75 P	-3330.00 A	16.70 V	12.93 E
74.8	73.57 Y	38.23 M		-3330.10 A	16.71 V	12.93 E
		38.79 M	0.75 P	-3545.57 A	20.80 V	12.96 E
69.4	75.61 Y	38.88 M		-3545.69 A	20.80 V	12.96 E
64.0			0.75 P	-3763.39 A	24.89 V	
64.0	77.74 Y	39.40 A		-3763.32 A	24.89 V	12.98 E
50.6			0.75 P	-3984.32 A		13.01 E
58.6	79.88 Y	40.03 M	0.75 P	-3984.30 A		13.00 E
53.2				-4206.91 A	-33.09 P	
55.2	82.10 Y	40.69 M	0.75 P	-4206.90 A	-33.09 P	13.03 E
44.5				-4574.02 A		13.06 E
44.5	88.86 Y	41.62 M	0.75 P	-4574.01 A	-39.75 P	13.06 E
38.9		42.22 M	0.75 P	-4811.09 A		13.07 E
36.9	91.57 Y		0.75 P	-4811.20 A		13.07 E
33.4	94.35 Y	42.83 M	0.75 P	-5050.50 A		13.09 E
33.4		42.85 M	0.75 P	-5050.43 A		13.09 E
27.8	97.16 Y	43.43 M	0.75 P	-5292.87 A	-52.42 P	13.11 D
27.0		43.42 M	0.75 P	-5292.91 A		13.11 D
22.2	100.03 Y	44.01 M	0.75 P	-5537.79 A	-56.63 P	13.13 D
22.2	100.03 Y	44.03 M	0.75 D	-5537.77 A	-56.63 P	13.13 D
16.7	102.92 Y	44.58 M		-5785.27 A	-60.84 P	13.14 D
20.7	102.92 Y			-5785.28 A	-60.84 P	13.14 D
11.1	105.89 Y	45.15 M		-6034.63 A	-65.03 P	13.15 D
11.1	105.89 Y			-6034.62 A		13.15 D
5.6	108.88 Y			-6286.25 A		
5.0				-6286.24 A		
	111.87 Y	46.26 M	0.75 D	-6539.93 A	-73.41 P	13.16 D
base reaction	111.87 Y	-46.26 M	-0.75 D	6539.93 A	73.41 P	-13.16 D

COMPLIANCE WITH 4.8.2 & 4.5.4

ELEV	AXIAL	BENDING	SHEAR + TORSIONAL	TOTAL	SATISFIED	D/t(w/t)	MAX ALLOWED
ft							
189.00	0.01Y	0.00D	0.02D	0.01Y	YES		45.2
100 64	0.02Y	0.13D	0.02D	0.14F	YES	14.93A	45.2
182.64	0.02AH	0.13н	0.02R	0.14H	YES	14.93A	45.2
176.29	0.02AH	0.23A	0.02R	0.24A	YES	16.28A	45.2
176.29	0.02AF	0.23A	0.02Q	0.24A	YES	16.28A	45.2
169.93	0.03AF	0.37A	0.030	0.39A	YES	17.63A	45.2
109.33							

	0.03AH	0.37A	0.03T	0.39A	YES	17.63A	45.2
163.57			0.03T			18.98A	45.2
103.37	0.03AH	0.52A	0.030	0.53A		18.98A	45.2
157 21						20.33A	45.2
157.21	0.03AH	0.63A	0.030	0.64A	YES	20.33A	45.2
150.06	0.03AH	0.72B	0.030			21.69A	45.2
150.86	0.03AH	0.721	0.038		YES	21.69A	45.2
144 50	0.03AH	0.80B	0.038	0.81B		23.04A	45.2
144.50	0.02AH	0.601	0.020	0.611	YES	18.36A	45.2
100 50		0.63B				19.21A	45.2
139.50	0.02Y	0.651		0.661		18.93A	45.2
	0.02Y	0.68B	0.02M	0.69в	YES	19.94A	45.2
133.57	0.02AH	0.68B	0.02M	0.69B	YES	19.94A	45.2
		0.721	0.02M			20.94A	45.2
127.64	0.02AA	0.721	0.02M		YES	20.94A	45.2
	0.02AA	0.74B	0.02M			21.95A	45.2
121.71		0.74B	0.02M		YES	21.95A	45.2
	0.02AH	0.77B	0.02M	0.78B	YES	22.96A	45.2
115.79	0.02Y	0.77B	0.020	0.78B	YES	22.96A	45.2
	0.02Y	0.79B	0.020	0.80B	YES	23.97A	45.2
109.86	0.02Y	0.79B		0.80B		23.97A	45.2
	0.02Y	0.81B	0.02M	0.82B	YES	24.98A	45.2
103.93	0.02Y	0.81B	0.02M	0.82B	YES	24.98A	45.2
	0.02Y	0.83B	0.02M	0.84B	YES	25.99A	45.2
98.00	0.02Y	0.65B	0.02M	0.66B	YES	21.60A	45.2
	0.02Y	0.66B	0.02M	0.67B	YES	22.59A	45.2
91.00	0.02Y	0.68B				22.29A	45.2
	0.02Y	0.69A	0.02M	0.70A	YES	23.06A	45.2
85.61	0.02Y	0.69B	0.02M	0.70A	YES	23.06A	45.2
						23.82A	
80.21	0.02Y	0.70A	0.02M	0.71A	YES	23.82A	45.2
	0.02Y	0.72A	0.02M	0.73A	YES	24.59A	45.2
74.82		0.72A	0.02M	0.73A	YES	24.59A	45.2
	0.02Y	0.73A	0.02M	0.74A	YES	25.35A	45.2
69.43	0.02Y	0.73A	0.02M	0.74A	YES	25.35A	45.2
	0.02Y	0.74A	0.02M			26.12A	
64.04						26.12A	
						26.88A	
58.64							
	0.02Y	0.76A	0.02M	0.77A	YES	27.64A	45.2
53.25							45.2

44.50		0.62A	0.01M	0.63A	YES	24.71A	45.2
44.50		0.63A	0.01M	0.64A	YES	24.41A	45.2
38.94						25.08A	
30.31	0.02Y	0.64A	0.01M	0.65A	YES	25.08A	45.2
33.37						25.76A	
33.37						25.76A	
27.81		0.65A	0.01M	0.66A	YES	26.43A	45.2
27.01		0.65A	0.01M	0.66A	YES	26.43A	45.2
22.25		0.65A		0.66A	YES	27.11A	45.2
22.25				0.66A	YES	27.11A	45.2
16.69						27.78A	
10.03		0.66A	0.01M	0.67A	YES	27.78A	45.2
11.12				0.67A		28.46A	45.2
11.12						28.46A	
5.56		0.66A	0.01X	0.68A	YES	29.14A	45.2
3.36		0.66A	0.01M	0.68A	YES	29.14A	45.2
0.00						29.81A	

MAXIMUM LOADS ONTO FOUNDATION(w.r.t. wind direction) ______

TORSION	t.WIND.DIR ACROSS	MOMENT.w.r.t	.WIND.DIR ACROSS	SHEAR.w.r.t	DOWN
ft-kip	ft-kip	ft-kip	kip	kip	kip
13.16	-73.41	-6539.93	0.75	46.26 M	111.87

_____ (USA 222-H) - Monopole Spatial Analysis (c) 2017 Guymast Inc. Fax: (416) 736-4372

Web:www.guymast.com

Processed under license at:

Tel: (416) 736-7453

Sabre Towers and Poles on: 18 apr 2024 at: 11:26:01 ______

190' Monopole / TI-OPP-32955, KY

LOADING CONDITION A _____

60 mph wind with no ice. Wind Azimuth: 0 • (1.0 D + 1.0 Wo)

LOADS ON POLE _____

^{*} Only 1 condition(s) shown in full

^{*} Some concentrated wind loads may have been derived from full-scale wind tunnel testing

LOAD TYPE	ELEV	APPLYLO	ADAT AZI	LOAD AZI		FORC	ES DOWN	MOME	NTS
	ft	ft				kip	kip	ft-kip	ft-kip
C C C	189.000 187.000 184.500	0.00 0.00 0.00	0.0 0.0 0.0	0.0 0.0 0.0	0	.4196 .0000 .0080	6.0000 1.7503 0.0126	0.0000 0.0000 0.0000	0.0000 0.0000 0.0000
C C	175.000 174.000	0.00	0.0	0.0		.0088 .0000	0.0140 1.6286	0.0000 0.0000	0.0000
C C	174.000	0.00	0.0	0.0	3	. 3609	6.0000	0.0000	0.0000
С	165.000 155.000	0.00 0.00	0.0 0.0	0.0 0.0		.0087 .0086	0.0140 0.0140	0.0000 0.0000	0.0000
C C	145.000 135.000	0.00	0.0	0.0		.0085 .0084	0.0140 0.0140	0.0000	0.0000
С	125.000	0.00	0.0	0.0	0	.0082	0.0140	0.0000	0.0000
C C	115.000 109.000	0.00 0.00	0.0 0.0	0.0		.0081 .0000	0.0140 0.0556	0.0000 0.0000	0.0000
C C	105.000 99.000	0.00	0.0	0.0		.0079 .0000	0.0140 0.0505	0.0000	0.0000
С	95.000	0.00	0.0	0.0	0	.0078	0.0140	0.0000	0.0000
C C	89.000 85.000	0.00	0.0	0.0		.0000 .0076	0.0454 0.0140	0.0000 0.0000	0.0000
C	75.000	0.00	0.0	0.0	0	.0074	0.0140	0.0000	0.0000
С	65.000 55.000	0.00 0.00	0.0 0.0	0.0	0	.0072 .0069	0.0140 0.0140	0.0000 0.0000	0.0000 0.0000
C C	45.000 35.000	0.00 0.00	0.0 0.0	0.0		. 0066 . 0063	0.0140 0.0140	0.0000 0.0000	0.0000
C C	25.000 15.000	0.00	0.0	0.0	0	.0059 .0053	0.0140 0.0140	0.0000	0.0000
D D	189.000 144.500	0.00 0.00	180.0 180.0	0.0 0.0	0	.0144 .0209	0.0588 0.0895	0.0000 0.0000	0.0000 0.0000
D D	144.500 139.500	0.00	180.0 180.0	0.0		.0217 .0217	0.2103 0.2103	0.0000 0.0000	0.0000
D D	139.500 98.000	0.00	180.0 180.0	0.0	0	.0223 .0271	0.1217 0.1576	0.0000	0.0000
D	98.000	0.00	180.0	0.0	0	. 0278	0.3586	0.0000	0.0000
D D	91.000 91.000	0.00	180.0 180.0	0.0		. 0278 . 0282	0.3586 0.2021	0.0000 0.0000	0.0000
D D	53.250 53.250	0.00	180.0 180.0	0.0	0	.0307	0.2413 0.5379	0.0000	0.0000
D	44.500	0.00	180.0	0.0	0	.0307	0.5379	0.0000	0.0000
D D	44.500 11.125	0.00 0.00	180.0 180.0	0.0		.0309 .0281	0.2982 0.3376	0.0000 0.0000	0.0000
D D	11.125 0.000	0.00	180.0 180.0	0.0	0	.0283 .0290	0.3454 0.3533	0.0000	0.0000
ANTENN	A LOADING	;					0.0000	0.000	
	. ANTENNA .			ATTACH	мемт		ΔΝη	TENNA FORCE	.c
TYPE		ELEV ft		RAD ft	AZI	AXIA:	L SHEAR	R GRAVITY	TORSION ft-kip
STD+R STD+R		89.0 99.0		2.8	0.0	0.4			0.00
STD+R								0.34	
======			======	======	====				.======
		FORMATIONS							
MAST		.DEFLECTIO	NS (ft)		· ·		ROTATIO	ONS (deg)	
ft	, . 24	LONG	ACROSS	DC	MIN		ALONG	ACROSS	TWIST
189.0		3.38L						-0.01E	
182.6		3.12L	0.01D					-0.01E	
176.3			0.01D					-0.01E	
169.9		 63L	0.01D					-0.01E	
163.6		.40L							
157.2			0.01D				1.95L	-0.01E	

150.9	1.96L	0.01D	0.04L	1.82L	-0.01E	0.00D
144.5	1.77L	0.01D	0.03L	1.69L	-0.01E	0.00D
139.5	1.63L	0.01D	0.031	1.61L	-0.01E	0.00D
133.6	1.46L	0.01D	0.03L	1.50L	-0.01E	0.00D
127.6	1.31L	0.01D	0.02L	1.40L	0.00E	0.00D
121.7	1.17L	0.01D	0.02L	1.30L	0.00E	0.00D
115.8	1.04L	0.01D	0.02L	1.21L	0.00D	0.00D
109.9	0.92L	0.01D	0.01L	1.11L	0.00D	0.00D
103.9	0.81L	0.01D	0.01L	1.02L	0.00D	0.00D
98.0	0.71L	0.01D	0.01L	0.93L	0.00D	0.00D
91.0	0.60L	0.00D	0.01L	0.85L	0.00D	0.00D
85.6	0.53L	0.00D	0.01L	0.78L	0.00D	0.00D
80.2	0.46L	0.00D	0.01L	0.72L	0.00D	0.00D
74.8	0.39L	0.00D	0.00L	0.66L	0.00D	0.00D
69.4	0.33L	0.00D	0.00L	0.60L	0.00D	0.00D
64.0	0.28L	0.00D	0.00L	0.54L	0.00D	0.00D
58.6	0.23L	0.00D	0.00L	0.48L	0.00D	0.00D
53.2	0.19L	0.00D	0.00L	0.42L	0.00D	0.00D
44.5	0.13L	0.00D	0.00L	0.35L	0.00D	0.00D
38.9	0.10L	0.00D	0.00L	0.30L	0.00D	0.00D
33.4	0.07L	0.00D	0.00L	0.25L	0.00D	0.00D
27.8	0.05L	0.00D	0.00L	0.21L	0.00D	0.00D
22.2	0.03L	0.00D	0.00L	0.16L	0.00D	0.00D
16.7	0.02L	0.00D	0.00L	0.12L	0.00D	0.00D
11.1	0.01L	0.00D	0.00L	0.08L	0.00D	0.00D
5.6	0.00L	0.00D	0.00B	0.04L	0.00D	0.00D
0.0	0.00A	0.00A	0.00A	0.00A	0.00A	0.00A

MAXIMUM ANTENNA AND REFLECTOR ROTATIONS

ELEV ft	ANT AZI deg	ANT TYPE	BEAM ROLL	DEFLECTION YAW	S (deg) PITCH	TOTAL
109.0	0.0	STD+R	-1.076 J	0.012 K	1.099 A	1.099 A
99.0	0.0	STD+R	-0.925 J	0.009 K	0.948 A	0.948 A
89.0	0.0	STD+R	-0.802 J	0.007 K	0.824 A	0.824 A

MAXIMUM POLE FORCES CALCULATED(w.r.t. to wind direction)

MAST	TOTAL	SHEAR.w.r.t	.WIND.DIR	MOMENT.w.r.t	.WIND.DIR	TORSION
ELEV	AXIAL	ALONG	ACROSS	ALONG	ACROSS	
ft	kip	kip	kip	ft-kip	ft-kip	ft-kip
189.0						
	6.00 I	3.42 C	0.00 F	0.01 L	-0.01 F	0.00 F

182.6				-23.91 L -23.90 C		
				-48.68 B		
176.3	8.58 E	3.64 C	-0.01 E	-48.69 B	0.05 F	0.00 J
	16.66 E	7.11 C	-0.01 E	-89.10 B	0.11 E	0.01 J
169.9	 16.66 E	7.10 B	-0.01 H	-89.10 B	0.12 E	0.01 J
				-138.51 B		
163.6				-138.49 L		
				-188.64 L		
157.2				-188.66 L		
				-239.46 L		
150.9	18.18 J	7.49 A	0.01 C	-239.44 L	0.24 E	0.02 F
	18.75 J	7.63 A	0.01 C	-291.02 L	0.28 E	0.03 F
144.5	18.76 J	7.64 A	0.02 B	-291.07 L	0.27 E	0.03 F
	19.81 J	7.75 A	0.02 B	-332.17 A	0.38 E	0.03 F
139.5	19.81 J	7.74 A	-0.03 C	-332.18 L	0.38 E	0.03 F
	20.56 J	7.89 A	-0.03 C	-381.67 A	0.46 E	0.03 F
133.6	20.56 J	7.89 B	-0.05 C	-381.67 A		0.03 F
	21.32 J	8.03 B	-0.05 C	-431.91 A	0.63 E	0.04 F
127.6	21.32 J	8.03 B	-0.05 C	-431.93 A	0.61 E	0.04 F
101 5	22.13 J	8.18 B	-0.05 C	-482.90 A	0.74 E	0.05 F
121.7	22.14 J	8.19 K	-0.06 C	-482.84 A	0.74 E	0.05 F
115 0	22.96 J	8.33 K	-0.06 C	-534.52 A	0.98 E	0.06 F
115.8	22.96 J	8.34 K	-0.06 C	-534.49 A	0.97 E	0.06 F
109.9	23.84 J	8.50 K	-0.06 C	-586.90 A	1.25 C	0.06 F
109.9	23.84 J	8.50 K	-0.08 C	-586.90 A	1.26 C	0.06 F
103.9		9.12 A	0.07 D	-642.39 G	2.16 C	1.20 D
103.9	25.13 J	9.11 L	-0.07 J	-642.45 G	2.15 C	1.20 D
98.0	26.44 J			-700.12 G		2.45 D
30.0	26.44 J		-0.15 J	-700.15 G	2.98 E	2.45 D
91.0	28.96 J	9.93 L	-0.15 J	-770.64 G	3.01 E	2.46 D
31.0	28.96 J	9.98 A	0.15 D	-770.66 G	3.02 E	2.46 D
85.6	30.45 J	10.59 A	0.22 D	-827.86 G	3.82 E	3.71 D
03.0	30.45 J	10.56 L	-0.21 J	-827.89 G	3.84 E	3.71 D
80.2	31.60 J	10.72 L	-0.21 J	-886.80 L	3.92 E	3.72 D
00.2	31.60 J	10.72 L	0.22 D	-886.81 L	3.91 E	3.72 D
74.8			0.22 D	-947.11 L		3.73 D
.4.0				-947.13 L		3.73 D
69.4	33.97 J	11.04 L	0.22 D	-1008.17 L	4.20 E	3.74 D
05.4	33.97 J	11.02 L	0.22 D	-1008.22 L	4.19 E	3.74 D

	35 21 .т	11 19 т.	0.22 D -1069.97 L	-5 09 D	3 75 D
64.0					
	35.21 J	11.21 L	0.22 D -1069.97 L	-5.09 D	3.75 D
	36.47 J	11.37 L	0.22 D -1132.60 L	-6.26 D	3.75 D
58.6			0.22 D -1132.60 L		
	37.77 J	11.56 L	0.22 D -1196.06 L	-7.44 D	3.76 D
53.2			0.22 D -1196.05 L		
	12 19 T	11 92 т.	0.22 D -1300.60 L	-9 34 D	3 76 D
44.5					
	42.49 J	11.81 L	0.22 D -1300.61 L	-9.34 D	3.76 D
38.9			0.22 D -1368.14 L		
36.9		12.00 L	0.22 D -1368.17 L	-10.55 D	
			0.22 D -1436.63 L		
33.4			0.22 D -1436.63 L		
			0.22 D -1505.72 L		
27.8			0.22 D -1505.72 L		
			0.22 D -1575.54 L		
22.2			0.22 D -1575.52 L		
			0.22 D -1646.19 L		
16.7			0.22 D -1646.19 L		
			0.22 D -1717.39 L		
11.1		12.79 L	0.22 D -1717.39 L	-16.58 D	
			0.22 D -1789.32 L		
5.6	55.07 J	12.95 L	0.22 D -1789.32 L	-17.78 D	
	57.03 J	13.11 L	0.22 D -1861.90 L	-18.98 D	3.78 D
base reaction	57.03 J	-13.11 L	-0.22 D 1861.90 L	18.98 D	-3.78 D

COMPLIANCE WITH 4.8.2 & 4.5.4

ELEV	AXIAL	BENDING	SHEAR + TORSIONAL	TOTAL	SATISFIED	D/t(w/t)	MAX ALLOWED
ft							
189.00	0.001	0.00L	0.01C	0.00L	YES	13.58A	45.2
182.64	0.011	0.04L	0.01C	0.04L	YES	14.93A	45.2
	0.01G	0.04C	0.01B	0.04C	YES	14.93A	45.2
176.29	0.01G	0.07B	0.01B	0.07B	YES	16.28A	45.2
	0.01E	0.07B	0.01C	0.07B	YES	16.28A	45.2
169.93	0.01E	0.11B	0.01C	0.12B	YES	17.63A	45.2
	0.01E	0.11B	0.01B	0.12B	YES	17.63A	45.2
163.57	0.01E	0.15B	0.01B	0.16B	YES	18.98A	45.2
103.37	0.01G	0.15L	0.01G	0.16L	YES	18.98A	45.2
157.21	0.01G	0.18L	0.01G	0.19L	YES	20.33A	45.2
	0.01B	0.18L	0.01A	0.19L	YES	20.33A	45.2

150 06	0.01B	0.21L	0.01A			21.69A	45.2
150.86	0.01J	0.21L	0.01A		YES	21.69A	45.2
144.50	0.01J	0.23L				23.04A	45.2
144.50	0.01J	0.17L	0.01A	0.18L	YES	18.36A	45.2
120 FO		0.18A				19.21A	
139.50	0.01J	0.19L	0.01A	0.19L	YES	18.93A	45.2
100 55	0.01J	0.20A				19.94A	45.2
133.57	0.01J	0.20A		0.20A		19.94A	45.2
127.64	0.01J	0.20A	0.01B			20.94A	45.2
127.64	0.01J	0.20A	0.01B	0.21A		20.94A	45.2
121.71						21.95A	
121.71						21.95A	
115.79		0.22A	0.01K	0.23A	YES	22.96A	45.2
115.79	0.01J	0.22A	0.01K	0.23A	YES	22.96A	45.2
100.06	0.01J	0.22A				23.97A	
109.86	0.01J	0.22A		0.23A		23.97A	
102.02	0.01J	0.23G				24.98A	45.2
103.93	0.01J	0.23G	0.01L	0.24G	YES	24.98A	45.2
00.00		0.24G	0.01L			25.99A	45.2
98.00	0.01J	0.18G	0.01L		YES	21.60A	45.2
01 00	0.01J	0.19G	0.00L			22.59A	45.2
91.00	0.01J	0.19G	0.01A		YES	22.29A	45.2
85.61	0.01J	0.20G	0.01A			23.06A	45.2
83.01	0.01J	0.20G	0.01L	0.20G	YES	23.06A	45.2
80.21	0.01J	0.201	0.01L			23.82A	45.2
80.21	0.01J	0.20L	0.01L	0.21L	YES	23.82A	45.2
74.82	0.01J	0.201				24.59A	45.2
74.02		0.20L		0.21L		24.59A	45.2
69.43				0.22L		25.35A	45.2
09.43	0.01J	0.21L	0.01L	0.22L	YES	25.35A	45.2
64.04						26.12A	
04.04		0.21L	0.01L	0.22L	YES	26.12A	45.2
58.64						26.88A	
30.04	0.01J	0.21L	0.01L	0.22L	YES	26.88A	45.2
53.25	0.01J	0.22L	0.01L			27.64A	45.2
33.23		0.17L				23.64A	45.2
44.50	0.01J					24.71A	45.2
-4.JU		0.18L	0.00L	0.19L	YES	24.41A	45.2
38.94						25.08A	
30.74	0.01J	0.18L	0.00L	0.19L	YES	25.08A	45.2
	0.01J	0.18L	0.00L	0.19L	YES	25.76A	45.2

33.37					
33.31		 0.00L		 	
27.81				26.43A	
27.01				26.43A	
22.25				27.11A	
22.23		0.00K			
16.69				27.78A	
10.05		0.00K			
11.12				28.46A	
11.12				28.46A	
5.56	0.01J			29.14A	
3.30		0.00K			
0.00				29.81A	
0.00		 	. .	 	

MAXIMUM LOADS ONTO FOUNDATION(w.r.t. wind direction)

TORSION	t.WIND.DIR	MOMENT.w.r.	WIND.DIR	SHEAR.w.r.t	DOWN
ft-kip	ACROSS ft-kip	ALONG ft-kip	ACROSS kip	ALONG kip	kip
3.78	-18.98	-1861.90	0.22	13.11	57.03
D	D	L	D	L	J

Seismic Load Effects
Equivalent Lateral Force Procedure
ANS/TIA-222-H

					Ve	Vertical Distribution of Seismic Forces	n of Seismic	Forces		
		Description	h _i (ff.)	w _i (kips)	W., (kips)	w,h,ke	F_{sz} or E_{h}	E _v (kips)	$1.2 D + 1.0 E_{V}$	$0.9 D - 1.0 E_{V}$
							(kips)		(kips)	(kips)
<u>Parameters</u>		Antenna Load	189.00	0000.9	0000.9	214,326.0000	2.3097	0.9564	8.1564	4.4436
Risk Category	=	Line Deadload	187.00	1.7503	0.0000	61,206.2407	0.6596	0.2790	2.3794	1.2963
Œ	1.500	Step Bolts Load	184.50	0.0126	0.0000	428.9072	0.0046	0.0020	0.0171	0.0093
Ss	966.0	Step Bolts Load	175.00	0.0140	0.0000	428.7500	0.0046	0.0022	0.0190	0.0104
S ₁	0.327	Antenna Load	174.00	0.0009	0000.9	181,656.0000	1.9576	0.9564	8.1564	4.4436
Site Class	D (default)	Line Deadload	174.00	1.6286	0.0000	49,307.4936	0.5314	0.2596	2.2139	1.2061
T _∟ (sec)	12.000	Step Bolts Load	165.00	0.0140	0.0000	381.1500	0.0041	0.0022	0.0190	0.0104
T _e	1.200	Structure - Section 1	164.25	3.7610	0.0000	101,464.4931	1.0934	0.5995	5.1127	2.7854
Ľ [^]	1.973	Step Bolts Load	155.00	0.0140	0.0000	336.3500	0.0036	0.0022	0.0190	0.0104
S _{MS}	1.195	Step Bolts Load	145.00	0.0140	0.0000	294.3500	0.0032	0.0022	0.0190	0.0104
S_{M1}	0.645	Step Bolts Load	135.00	0.0140	0.0000	255.1500	0.0027	0.0022	0.0190	0.0104
S _{DS}	0.797	Step Bolts Load	125.00	0.0140	0.0000	218.7500	0.0024	0.0022	0.0190	0.0104
S_{D1}	0.430	Structure - Section 2	117.75	7.5042	0.0000	104,046.2020	1.1212	1.1962	10.2012	5.5576
°L	0.540	Step Bolts Load	115.00	0.0140	0.0000	185.1500	0.0020	0.0022	0.0190	0.0104
	1.000	Line Deadload	109.00	0.0556	0.0000	660.5836	0.0071	0.0089	0.0756	0.0411
С	1.500	Mount/Antenna Load	109.00	0.8950	0.0000	10,633.4950	0.1146	0.1427	1.2167	0.6628
ပိ	0.150	Step Bolts Load	105.00	0.0140	0.0000	154.3500	0.0017	0.0022	0.0190	0.0104
E (ksi)	29,000	Line Deadload	99.00	0.0505	0.0000	494.9505	0.0053	0.0080	0.0686	0.0375
l_{top} (in ⁴)	868	Mount/Antenna Load	00.66	0.8950	0.0000	8,771.8950	0.0945	0.1427	1.2167	0.6628
$l_{\rm bot} \left(i n^4 \right)$	76,136	Step Bolts Load	95.00	0.0140	0.0000	126.3500	0.0014	0.0022	0.0190	0.0104
l _{avg} (in ⁴)	38,517	Line Deadload	89.00	0.0454	0.0000	359.6134	0.0039	0.0072	0.0617	0.0337
$g (in/s^2)$	386.4	Mount/Antenna Load	89.00	0.8950	0.0000	7,089.2950	0.0764	0.1427	1.2167	0.6628
W_t (kips)	58.589	Step Bolts Load	85.00	0.0140	0.0000	101.1500	0.0011	0.0022	0.0190	0.0104
W _u (kips)	12.000	Step Bolts Load	75.00	0.0140	0.0000	78.7500	0.0008	0.0022	0.0190	0.0104
W _L (kips)	46.589	Structure - Section 3	71.25	11.8849	0.0000	60,334.4377	0.6502	1.8945	16.1564	8.8019
L_{p} (in)	2268	Step Bolts Load	65.00	0.0140	0.0000	59.1500	0.0006	0.0022	0.0190	0.0104
f ₁ (Hertz)	0.350	Step Bolts Load	25.00	0.0140	0.0000	42.3500	0.0005	0.0022	0.0190	0.0104
T (sec)	2.860	Step Bolts Load	45.00	0.0140	0.0000	28.3500	0.0003	0.0022	0.0190	0.0104
∽	2.0000	Step Bolts Load	35.00	0.0140	0.0000	17.1500	0.0002	0.0022	0.0190	0.0104
$V_{\rm s}$ (kips)	8.788	Structure - Section 4	26.62	16.9732	0.0000	12,027.6237	0.1296	2.7055	23.0733	12.5704
Seismic Design Category	Ω	Step Bolts Load	25.00	0.0140	0.0000	8.7500	0.0001	0.0022	0.0190	0.0104
		Step Bolts Load	15.00	0.0140	0.0000	3.1500	0.0000	0.0022	0.0190	0.0104



SO#: 24-5058-TJH

Site Name: TI-OPP-32955, KY

Date: 4/18/2024

Round Flange Plate and Bolts per ANSI/TIA 222-H Elevation = 189 feet

Pole Data

Diameter: 21 in
Thickness: 0.25 in
Yield (Fy): 65 ksi
of Sides: 18 "0" IF Round
Strength (Fu): 80 ksi

Reactions

Moment, Mu:	520	ft-kips
Axial, Pu:	0	kips
Shear, Vu:	0	kips

Bolt Data

Flange Bolt Results

Quantity:	16		Allowable Φ*Rnt:	76.31 kips
Diameter:	1.25	in	Adjusted Φ*Rnt (due to shear):	76.31 kips
Bolt Material:	A325		Maximum Bolt Tension:	63.03 kips
Strength (Fu):	105	ksi	Bolt Interaction Ratio:	82.6% Pass
Yield (Fy):	81	ksi		
BC Diam. (in):	24.75	BC Override:		

Plate Data

Flange Plate Results

Diameter (in):	28	Dia. Override:	Compression Side Plate (Mu/Z):	30.8 ksi
Thickness:	1.5	in	Allowable Φ*Fy:	45.0 ksi
Center Hole Diam.:	15	in	Compr. Plate Interaction Ratio:	68.4% Pass
Yield (Fy):	50	ksi		
Single-Rod B-eff:	4.17	in		
Drain Hole:	1	in. diameter		
Drain Location:	9.5	in center of pole	e to center of drain hole	



SO#: <mark>24-5058-TJH</mark>

Site Name: TI-OPP-32955, KY

Date: 4/18/2024

Round Base Plate and Anchor Rods, per ANSI/TIA 222-H

Pole Data

Diameter: 76.090 in (flat to flat)

Thickness: 0.4375 in Yield (Fy): 65 ksi

of Sides: 18 "0" IF Round

Strength (Fu): 80 ksi

Reactions

Moment, Mu: 6539.93 ft-kips
Axial, Pu: 68.5 kips Ma

Shear, Vu: 45.81 kips

Anchor Rod Data

Quantity: 20
Diameter: 2.25 in
Rod Material: A615
Strength (Fu): 100 ksi
Yield (Fy): 75 ksi

BC Diam. (in): 83.5 BC Override:

Anchor Rod Results

(per 4.9.9)

 Maximum Put:
 185.41 Kips

 Φt*Rnt:
 243.75 Kips

 Vu:
 2.29 Kips

 Φv*Rnv:
 149.10 Kips

 Tension Interaction Ratio:
 0.58

 Maximum Puc:
 191.40 Kips

 Φc*Rnc:
 268.39 Kips

Φc*Rnc: 268.39 Kips Vu: 2.29 Kips

Φc*Rnvc: 120.77 Kips Compression Interaction Ratio: 0.71

Maximum Interaction Ratio: 71.4% Pass

Plate Data

Diameter (in): 89.25 Dia. Override:

Thickness: 2.25 in Base Plate (Mu/Z): 30.2 ksi

Yield (Fy): 50 ksi Allowable Φ*Fy: 45.0 ksi (per AISC)

Base Plate Results

Eff Width/Rod: 12.08 in Base Plate Interaction Ratio: 67.1% Pass

Drain Hole: 2.625 in. diameter

Drain Location: 36 in. center of pole to center of drain hole

Center Hole: 64 in. diameter

MAT FOUNDATION DESIGN BY SABRE INDUSTRIES

190' Monopole TILLMAN INFRASTRUCTURE, LLC TI-OPP-32955, KY (24-5058-TJH) 04/18/24 TTW

Overall Loads:			
Factored Moment (ft-kips)	7266.588889		
Factored Axial (kips)	76.11111111		
Factored Shear (kips)	50.9		
Bearing Design Strength (ksf)	5.25	Max. Net Bearing Press. (ksf)	4.96
Water Table Below Grade (ft)	999		
Width of Mat (ft)	29	Allowable Bearing Pressure (ksf)	3.50
Thickness of Mat (ft)	2	Safety Factor	2.00
Depth to Bottom of Slab (ft)	6	Ultimate Bearing Pressure (ksf)	7.00
Quantity of Bolts in Bolt Circle	20	Bearing Фs	0.75
Bolt Circle Diameter (in)	83.5		
Effective Anchor	00.5		
Bolt Embedment (in)	66.5	Minimum Diau Diamatau (ft)	0.00
Diameter of Pier (ft) Ht. of Pier Above Ground (ft)	9	Minimum Pier Diameter (ft)	9.00
Ht. of Pier Below Ground (ft)	0.5 4	Equivalent Square b (ft) Square Pier? (Y/N)	7.98 N
` ,		Square Fier: (1/14)	IN
Quantity of Bars in Mat	42		
Bar Diameter in Mat (in)	1.27		
Area of Bars in Mat (in²)	53.20		
Spacing of Bars in Mat (in)	8.31	Recommended Spacing (in)	5 to 12
Quantity of Bars Pier	58		
Bar Diameter in Pier (in)	1.128		
Tie Bar Diameter in Pier (in)	0.625		
Spacing of Ties (in)	4		
Area of Bars in Pier (in ²)	57.96	Minimum Pier A _s (in ²)	45.80
Spacing of Bars in Pier (in)	5.40	Recommended Spacing (in)	5 to 12
f'c (ksi)	4.5		
fy (ksi)	60		
Unit Wt. of Soil (kcf)	0.112		
Unit Wt. of Concrete (kcf)	0.15		
(1.6.)	5115		
Volume of Concrete (yd ³)	72.90		
Two-Way Shear Action:	72.50		
•	10.70		
Average d (in)	19.73	4.0	
φν _c (ksi)	0.187	v _u (ksi)	0.110
$\phi V_c = \phi (2 + 4/\beta_c) f'_c^{1/2}$	0.302		
$\phi v_c = \phi(\alpha_s d/b_o + 2) f'_c^{1/2}$	0.187	J (in³)	2.038E+07
$\phi V_c = \phi 4 f'_c^{1/2}$	0.201	c + d (in)	115.44
Shear perimeter, b _o (in)	461.77	0.40M _{sc} (ft-kips)	2998.3
,	1	or remark (it impo)	2000.0
β _c	ı		
One-Way Shear:			
φV _c (kips)	690.9	V _u (kips)	469.4
Stability:	000.0	1 · ((((((((((((((((((100.7
Overturning Design Strength (ft-k)	9225.5	Total Applied M (ft-k)	7597.4
C. Crianning Doorgin Circligan (It It)	0220.0	I star ripplied in (it it)	7 007.4

Pier-Slab Transfer by Flexure:

b _{slab} (ft)	15.00		
ØM _n (ft-kips)	4589.6	0.60M _{sc} (ft-kips)	4497.4

Pier Design:

φV _n (kips)	1539.2	V _u (kips)	50.9
$\phi V_c = \phi 2(1 + N_u/(2000A_g))f'_c^{1/2}b_wd$	942.8		
V _s (kips)	795.2	*** V_s max = 4 $f'_c^{1/2}b_w d$ (kips)	2503.8
Maximum Spacing (in)	6.78	(Only if Shear Ties are Required)	
Actual Hook Development (in)	18.46	Req'd Hook Development I_{dh} (in) - Tension	14.12
		Req'd Hook Development I_{dc} (in) - Compression	15.23

Flexure in Slab:

φM _n (ft-kips)	4436.7	M _u (ft-kips)	3692.9
a (in)	2.40		,
Steel Ratio	0.00775		
β_1	0.825		
Maximum Steel Ratio (ρ _t)	0.0197		
Minimum Steel Ratio	0.0018		
Rebar Development in Pad (in)	117.00	Required Development in Pad (in)	34.08

Condition	1 is OK, 0 Fails
Maximum Soil Bearing Pressure	1
Pier Area of Steel	1
Pier Shear	1
Interaction Diagram	1
Two-Way Shear Action	1
One-Way Shear Action	1
Overturning	1
Flexure	1
Steel Ratio	1
Length of Development in Pad	1
Hook Development	1
Anchor Bolt Pullout	1
Anchor Bolt Punching Shear	1

LPile for Windows, Version 2019-11.009

Analysis of Individual Piles and Drilled Shafts Subjected to Lateral Loading Using the p-y Method © 1985-2019 by Ensoft, Inc. All Rights Reserved

This copy of LPile is being used by:

TTW

Sioux City

Serial Number of Security Device: 227885655

This copy of LPile is licensed for exclusive use by:

Sabre Communications Corporation

Use of this program by any entity other than Sabre Communications Corporation is a violation of the software license agreement.

-

Files Used for Analysis

Path to file locations: \Program Files (x86)\Ensoft\Lpile2019\files\

Name of input data file: 24-5058-TJH.lp11d

Name of output report file: 24-5058-TJH.lp11o

Name of plot output file: 24-5058-TJH.lp11p

Name of runtime message file: 24-5058-TJH.lp11r

Date and Time of Analysis

Date: April 18, 2024 Time: 15:45:08

Problem Title

Site : TI-OPP-32955, KY

Tower : 190' Monopole

Prepared for : TILLMAN INFRASTRUCTURE, LLC

Job Number : 24-5058-TJH

Engineer : TTW

Day of the second of the secon

Program Options and Settings

Computational Options:

- Conventional Analysis

Engineering Units Used for Data Input and Computations:

- US Customary System Units (pounds, feet, inches)

Analysis Control Options:

- Maximum number of iterations allowed 999 1.0000E-05 in - Deflection tolerance for convergence - Maximum allowable deflection 100.0000 in - Number of pile increments 100

Loading Type and Number of Cycles of Loading:

- Static loading specified
- Use of p-y modification factors for p-y curves not selected
- Analysis uses layering correction (Method of Georgiadis)
 No distributed lateral loads are entered
- Loading by lateral soil movements acting on pile not selected
- Input of shear resistance at the pile tip not selected
- Input of moment resistance at the pile tip not selected
- Input of side resistance moment along pile not selected
- Computation of pile-head foundation stiffness matrix not selected
- Push-over analysis of pile not selected
- Buckling analysis of pile not selected

Output Options:

- Output files use decimal points to denote decimal symbols.
- Report only summary tables of pile-head deflection, maximum bending moment, and maximum shear force in output report file.
- No p-y curves to be computed and reported for user-specified depths
- Print using wide report formats

Pile Structural Properties and Geometry

Number of pile sections defined Total length of pile 30.500 ft Depth of ground surface below top of pile

Pile diameters used for p-y curve computations are defined using 2 points.

p-y curves are computed using pile diameter values interpolated with depth over the length of the pile. A summary of values of pile diameter vs. depth follows.

	Depth Below	Pile
Point	Pile Head	Diameter
No.	feet	inches
1	0.000	108.0000
2	30 500	108 0000

Input Structural Properties for Pile Sections:

Pile Section No. 1:

Section 1 is a round drilled shaft, bored pile, or CIDH pile Length of section 30.500000 ft 108.000000 in Shaft Diameter Shear capacity of section 0.0000 lbs

Ground Slope and Pile Batter Angles

Ground Slope Angle 0.000 degrees 0.000 radians Pile Batter Angle 0.000 degrees 0.000 radians

Soil and Rock Layering Information

The soil profile is modelled using 4 layers

Layer 1 is stiff clay without free water

Distance from top of pile to top of layer	=	0.500000 ft
Distance from top of pile to bottom of layer	=	3.500000 ft
Effective unit weight at top of layer	=	110.000000 pcf
Effective unit weight at bottom of layer	=	110.000000 pcf
Undrained cohesion at top of layer	=	500.000000 psf
Undrained cohesion at bottom of layer	=	500.000000 psf
Epsilon-50 at top of layer	=	0.020000
Epsilon-50 at bottom of layer	=	0.020000

Layer 2 is stiff clay without free water

Distance from top of pile to top of layer	=	3.500000 ft
Distance from top of pile to bottom of layer	=	23.500000 ft
Effective unit weight at top of layer	=	120.000000 pcf
Effective unit weight at bottom of layer	=	120.000000 pcf
Undrained cohesion at top of layer	=	2500. psf
Undrained cohesion at bottom of layer	=	2500. psf
Epsilon-50 at top of layer	=	0.005000
Epsilon-50 at bottom of layer	=	0.005000

Layer 3 is stiff clay without free water

Distance from top of pile to top of layer	=	23.500000 1	ft
Distance from top of pile to bottom of layer	=	33.500000 1	ft
Effective unit weight at top of layer	=	120.000000 p	pcf
Effective unit weight at bottom of layer	=	120.000000 I	pcf
Undrained cohesion at top of layer	=	1500. I	psf
Undrained cohesion at bottom of layer	=	1500. I	psf
Epsilon-50 at top of layer	=	0.007000	
Epsilon-50 at bottom of layer	=	0.007000	

Layer 4 is sand, p-y criteria by Reese et al., 1974

Distance from top of pile to top of layer	=	33.500000 ft
Distance from top of pile to bottom of layer	=	40.500000 ft
Effective unit weight at top of layer	=	90.000000 pcf
Effective unit weight at bottom of layer	=	90.000000 pcf
Friction angle at top of layer	=	32.000000 deg.
Friction angle at bottom of layer	=	32.000000 deg.
Subgrade k at top of layer	=	90.000000 pci
Subgrade k at bottom of layer	=	90.000000 pci

(Depth of the lowest soil layer extends 10.000 ft below the pile tip)

Common of Tanak Coil Basestics

Summary of Input Soil Properties								
Layer	Soil Type	Layer	Effective	Cohesion	Angle of	E50		
Num.	Name	Depth	Unit Wt.		Friction	or	kpy	
	(p-y Curve Type)	ft	pcf	psf	deg.	krm	pci	
1	Stiff Clay	0.5000	110.0000	500.0000		0.02000		
	w/o Free Water	3.5000	110.0000	500.0000		0.02000		
2	Stiff Clay	3.5000	120.0000	2500.		0.00500		
	w/o Free Water	23.5000	120.0000	2500.		0.00500		
3	Stiff Clay	23.5000	120.0000	1500.		0.00700		
	w/o Free Water	33.5000	120.0000	1500.		0.00700		
4	Sand	33.5000	90.0000		32.0000		90.0000	

40.5000 90.0000 32.0000 90.0000 (Reese, et al.) --

Static Loading Type

Static loading criteria were used when computing p-y curves for all analyses.

Pile-head Loading and Pile-head Fixity Conditions

Number of loads specified = 2

Load	Load	Condition		Condition		Axial Thrust	Compute Top y	Run
Analys	is							
No.	Type		1		2	Force, lbs	vs. Pile Length	
1	1	v =	67867. lbs	M =	116265422. in-lbs	101481.	No	
Yes								
2	1	v =	14567. lbs	M =	24825333. in-lbs	63367.	No	
Yes								

V = shear force applied normal to pile axis

M = bending moment applied to pile head y = lateral deflection normal to pile axis

S = pile slope relative to original pile batter angle

R = rotational stiffness applied to pile head

Values of top y vs. pile lengths can be computed only for load types with specified shear loading (Load Types 1, 2, and 3).

Thrust force is assumed to be acting axially for all pile batter angles.

Computations of Nominal Moment Capacity and Nonlinear Bending Stiffness

Axial thrust force values were determined from pile-head loading conditions

Number of Pile Sections Analyzed = 1

Pile Section No. 1:

Dimensions and Properties of Drilled Shaft (Bored Pile):

30.500000 ft Length of Section = 108.000000 in Shaft Diameter Shaft Diameter
Concrete Cover Thickness (to edge of long. rebar) 3.625000 in 60000. psi Number of Reinforcing Bars 58 bars Yield Stress of Reinforcing Bars 29000000. psi Modulus of Elasticity of Reinforcing Bars 9161. sq. in. 57.961027 sq. in. Gross Area of Shaft Total Area of Reinforcing Steel Area Ratio of Steel Reinforcement 0.63 percent 0.03 pe. 4.265426 in Edge-to-Edge Bar Spacing 0.750000 in Maximum Concrete Aggregate Size Ratio of Bar Spacing to Aggregate Size 5.69 0.0000 in Offset of Center of Rebar Cage from Center of Pile

Axial Structural Capacities:

Nom. Axial Structural Capacity = 0.85 Fc Ac + Fy As 38296.343 kips Tensile Load for Cracking of Concrete -4201.762 kips Nominal Axial Tensile Capacity -3477.662 kips

Reinforcing Bar Dimensions and Positions Used in Computations:

X inches Bar Area sq. in. Bar Bar Diam. inches inches Number

1	1.128000	0.999328	49.811000	0.00000
2	1.128000	0.999328	49.519006	5.385516
3	1.128000	0.999328	48.646447	10.707893
4	1.128000	0.999328	47.203552	15.904729
5	1.128000	0.999328	45.207239	20.915096
6	1.128000	0.999328	42.680913	25.680253
7	1.128000	0.999328	39.654192	30.144333
8	1.128000	0.999328	36.162561	34.254998
9	1.128000	0.999328	32.246958	37.964054
10	1.128000	0.999328	27.953289	41.228017
11	1.128000	0.999328	23.331893	44.008618
12	1.128000	0.999328	18.436952	46.273259
13	1.128000	0.999328	13.325854	47.995389
14	1.128000	0.999328	8.058523	49.154816
15	1.128000	0.999328	2.696713	49.737948
16	1.128000	0.999328	-2.696713	49.737948
17	1.128000	0.999328	-8.058523	49.154816
18	1.128000	0.999328	-13.325854	47.995389
19	1.128000	0.999328	-18.436952	46.273259
20	1.128000	0.999328	-23.331893	44.008618
21	1.128000	0.999328	-27.953289	41.228017
		0.999328	-32.246958	
22	1.128000			37.964054
23	1.128000	0.999328	-36.162561	34.254998
24	1.128000	0.999328	-39.654192	30.144333
25	1.128000	0.999328	-42.680913	25.680253
26	1.128000	0.999328	-45.207239	20.915096
27	1.128000	0.999328	-47.203552	15.904729
28	1.128000	0.999328	-48.646447	10.707893
29	1.128000	0.999328	-49.519006	5.385516
30	1.128000	0.999328	-49.811000	0.00000
31	1.128000	0.999328	-49.519006	-5.385516
32	1.128000	0.999328	-48.646447	-10.707893
33	1.128000	0.999328	-47.203552	-15.904729
34	1.128000	0.999328	-45.207239	-20.915096
35	1.128000	0.999328	-42.680913	-25.680253
36	1.128000	0.999328	-39.654192	-30.144333
37	1.128000	0.999328	-36.162561	-34.254998
38	1.128000	0.999328	-32.246958	-37.964054
39	1.128000	0.999328	-27.953289	-41.228017
40	1.128000	0.999328	-23.331893	-44.008618
41	1.128000	0.999328	-18.436952	-46.273259
42	1.128000	0.999328	-13.325854	-47.995389
43	1.128000	0.999328	-8.058523	-49.154816
44	1.128000	0.999328	-2.696713	-49.737948
45	1.128000	0.999328	2.696713	-49.737948
46	1.128000	0.999328	8.058523	-49.154816
47	1.128000	0.999328	13.325854	-47.995389
48	1.128000	0.999328	18.436952	-46.273259
49	1.128000	0.999328	23.331893	-44.008618
50	1.128000	0.999328	27.953289	-41.228017
51	1.128000	0.999328	32.246958	-37.964054
52	1.128000	0.999328	36.162561	-34.254998
53	1.128000	0.999328	39.654192	-30.144333
54	1.128000	0.999328	42.680913	-25.680253
55	1.128000	0.999328	45.207239	-20.915096
56	1.128000	0.999328	47.203552	-15.904729
57	1.128000	0.999328	48.646447	-10.707893
58	1.128000	0.999328	49.519006	-5.385516
	= - = = = = = = =		=0.0=000	2.22320

NOTE: The positions of the above rebars were computed by LPile

Minimum spacing between any two bars not equal to zero = 4.265 inches between bars 1 and 58.

Ratio of bar spacing to maximum aggregate size = 5.69

Concrete Properties:

Number of Axial Thrust Force Values Determined from Pile-head Loadings = 2

Number	Axial Thrust Force
	kips
1	63.367
2	101.481

Summary of Results for Nominal Moment Capacity for Section 1

Moment values interpolated at maximum compressive strain = 0.003 or maximum developed moment if pile fails at smaller strains.

Load	Axial Thrust	Nominal Mom. Cap.	Max. Comp.
No.	kips	in-kip	Strain
1	63.367	164716.598	0.00300000
2	101.481	166299.377	0.00300000

Note that the values of moment capacity in the table above are not factored by a strength reduction factor (phi-factor).

In ACI 318, the value of the strength reduction factor depends on whether the transverse reinforcing steel bars are tied hoops (0.65) or spirals (0.75).

The above values should be multiplied by the appropriate strength reduction factor to compute ultimate moment capacity according to ACI 318, or the value required by the design standard being followed.

The following table presents factored moment capacities and corresponding bending stiffnesses computed for common resistance factor values used for reinforced concrete sections.

Axial Load No.	Resist. Factor	Nominal Ax. Thrust kips	Nominal Moment Cap in-kips	Ult. (Fac) Ax. Thrust kips	Ult. (Fac) Moment Cap in-kips	Bend. Stiff. at Ult Mom kip-in^2
1 2	0.65 0.65	63.366667 101.481481	164717. 166299.	41.188333	107066. 108095.	4.4983E+09 4.5477E+09
2	0.65	101.401401	100233.	03.902903	108095.	4.5477ET09
1	0.75	63.366667	164717.	47.525000	123537.	4.3302E+09
2	0.75	101.481481	166299.	76.111111	124725.	4.3790E+09
1	0.90	63.366667	164717.	57.030000	148245.	2.7753E+09
2	0.90	101.481481	166299.	91.333333	149669.	2.8093E+09

Layering Correction Equivalent Depths of Soil & Rock Layers

Layer No.	Top of Layer Below Pile Head ft	Equivalent Top Depth Below Grnd Surf ft	Same Layer Type As Layer Above	Layer is Rock or is Below Rock Layer	F0 Integral for Layer lbs	F1 Integral for Layer lbs
1	0.5000	0.00	N.A.	No	0.00	46365.
2	3.5000	0.6792	Yes	No	46365.	1840461.
3	23.5000	28.4364	Yes	No	1886826.	690807.
4	33.5000	33.0000	No	No	2577633.	N.A.

Notes: The F0 integral of Layer n+1 equals the sum of the F0 and F1 integrals for Layer n. Layering correction equivalent depths are computed only for soil types with both shallow-depth and deep-depth expressions for peak lateral load transfer. These soil types are soft and stiff clays, non-liquefied sands, and cemented c-phi soil.

Summary of Pile-head Responses for Conventional Analyses

Definitions of Pile-head Loading Conditions:

Load Type 1: Load 1 = Shear, V, lbs, and Load 2 = Moment, M, in-lbs Load Type 2: Load 1 = Shear, V, lbs, and Load 2 = Slope, S, radians Load Type 3: Load 1 = Shear, V, lbs, and Load 2 = Rot. Stiffness, R, in-lbs/rad.

Load Type 4: Load 1 = Top Deflection, y, inches, and Load 2 = Moment, M, in-lbs Load Type 5: Load 1 = Top Deflection, y, inches, and Load 2 = Slope, S, radians

Load Load Case Type No. 1	Pile-head Load 1	Load Type 2	Pile-head Load 2	Axial Loading lbs	Pile-head Deflection inches	Pile-head Rotation radians	Max Shear in Pile lbs	Max Moment in Pile in-lbs
1 V, lb 2 V, lb		M, in-lb M, in-lb	1.16E+08 2.48E+07	101481. 63367.		-0.04847 -2.26E-04		1.19E+08 2.54E+07

The analysis ended normally.

IBC 1807.3.2.1

Moment (ft·k)	7,266.59	
Shear (k)	50.90	
Caisson diameter (ft)	9	
Caisson height above ground (ft)	0.5	
Caisson height below ground (ft)	30	
Lateral soil pressure (lb/ft ²)	300.00	
Ground to application of force, h (ft)	143.26	
Applied lateral force, P (lb)	50,900	
Lateral soil bearing pressure, S ₁ (lb/ft)	3,000.00	
Diameter, b (ft)	9	
Α	4.41	$= (2.34P)/(S_1b)$
Minimum depth of embedment, d (ft)	28.54	$= 0.5A[1 + (1 + (4.36h/A))^{1/2}]$

COMPETING UTILITIES,	EXHIBIT D CORPORATIONS,	OR PERSONS LIST

Navigation Reports

PSC Home

KY Public Service Commission

Master Utility Search

 Search for the utility of interest by using any single or combination of criteria.

 Enter Partial names to return the closest match for Utility Name and Address/City/Contact entries.

Utility ID	Utility Name	Address/City/Contact Utility Type	Status
			∨ Active ∨
			Search

	Utility ID	Utility Name	Utility Type	Class	City	State
View	4111300	2600Hz, Inc. dba ZSWITCH	Cellular	D	Henderson	NV
View	4115150	ACN Communication Services, LLC dba Flash Wireless dba Flash Mobile	Cellular	D	Concord	
View	4113600	AFNET, LLC	Cellular	D	Alpharetta	GA
View	4108300	Air Voice Wireless, LLC d/b/a AirTalk Wireless	Cellular	A	Houston	TX
View	4113150	ALLDATA COMMUNICATIONS CORP.	Cellular	D	Brooklyn	NY
View	4111900	ALLNETAIR, INC.	Cellular	D	West Palm Beach	FL
View	44451184	Alltel Corporation d/b/a Verizon Wireless	Cellular	А	Lisle	IL
View	4110850	AltaWorx, LLC	Cellular	D	Fairhope	AL
View	4107800	American Broadband and Telecommunications Company	Cellular	D	Toledo	ОН
View	4108650	AmeriMex Communications Corp.	Cellular	А	Safety Harbor	FL
View	4105100	AmeriVision Communications, Inc.	Cellular	D	Virginia Beach	VA

View	4114250	Approved Contact LLC	Cellular	C	Reno	NV
View	4115050	Aquarius Silver LLC	Cellular	С	Sheridan	WY
View	4105700	Assurance Wireless USA, L.P.	Cellular	D	Atlanta	GA
View	4114150	Atlantic Mobile US LLC d/b/a Angel Mobile	Cellular	D	Wilmington	DE
View	4113100	BARK TECHNOLOGIES, INC.	Cellular	D	Atlanta	GA
View	4108600	BCN Telecom, Inc.	Cellular	D	Morristown	NJ
View	4106000	Best Buy Health, Inc. d/b/a GreatCall d/b/a Jitterbug	Cellular	A	San Diego	CA
View	4111050	BlueBird Communications, LLC	Cellular	D	New York	NY
View	4107600	Boomerang Wireless, LLC	Cellular	Α	Dallas	TX
View	4100700	Cellco Partnership dba Verizon Wireless	Cellular	A	Basking Ridge	NJ
View	4106600	Cintex Wireless, LLC	Cellular	D	Houston	TX
View	4112900	Clear Mobile, LLC	Cellular	D	Tulsa	OK
View	4114550	Cliq Communications LLC d/b/a Cliq Mobile	Cellular	D	Coral Gables	FL
View	4111150	Comcast OTR1, LLC	Cellular	Α	Phoeniexville	PA
View	4113550	Comlink Total Solutions Corp	Cellular	D	Fort Myers	FL
View	4101900	Consumer Cellular, Incorporated	Cellular	Α	Portland	OR
View	4112700	Cox Wireless, LLC	Cellular	D	Atlanta	GA
View	4108850	Cricket Wireless, LLC	Cellular	Α	San Antonio	TX
View	4111500	CSC Wireless, LLC d/b/a Altice Wireless	Cellular	В	Long Island City	NY
View	4114000	Daywalker Mobile Inc.	Cellular	D	Bartlesville	ОК
View	4112000	DISH Wireless L.L.C.	Cellular	Α	Englewood	СО
View	4111200	Dynalink Communications, Inc.	Cellular	С	Brooklyn	NY
View	4111800	Earthlink, LLC	Cellular	В	Atlanta	GA
View	4101000	East Kentucky Network, LLC dba Appalachian Wireless	Cellular	A	Ivel	KY
View	4002300	Easy Telephone Service Company dba Easy Wireless	Cellular	D	Ocala	FL
View	4113250	Elevate Platforms, LLC	Cellular	D	Nashville	TN
View	4109500	Enhanced Communications Group, LLC	Cellular	D	Bartlesville	ок

View	4113800	EVOLVE WIRELESS LLC	Cellular	D	Maumee	ОН
View	4110450	Excellus Communications, LLC	Cellular	D	Harrisburg	SD
View	4112400	Excess Telecom Inc.	Cellular	D	Beverly Hills	CA
View	4104800	France Telecom Corporate Solutions L.L.C.	Cellular	D	Herndon	VA
View	4111750	Gabb Wireless, Inc.	Cellular	Α	Lehi	UT
View	4109350	Global Connection Inc. of America	Cellular	D	Newport	KY
View	4102200	Globalstar USA, LLC	Cellular	С	Covington	LA
View	4112850	GO TECHNOLOGY MANAGEMENT, LLC	Cellular	D	Atlanta	GA
View	4109600	Google North America Inc.	Cellular	Α	Mountain View	CA
View	4113500	GR8 CONNECT Corp.	Cellular	С	Brooklyn	NY
View	33350363	Granite Telecommunications, LLC	Cellular	D	Quincy	MA
View	4114300	Group F Consulting, LLC	Cellular	D		
View	4114050	Helix Wireless Inc.	Cellular	D	Monmouth Junction	NJ
View	4111350	HELLO MOBILE TELECOM LLC	Cellular	D	Dania Beach	FL
View	4112950	Hoop Wireless, LLC	Cellular	D	Lakewood	NJ
View	4103100	i-Wireless, LLC	Cellular	С	Newport	KY
View	4112550	IDT Domestic Telecom, Inc.	Cellular	D	Newark	NJ
View	4109800	IM Telecom, LLC d/b/a Infiniti Mobile	Cellular	D	Plano	TX
View	4112650	Insight Mobile, Inc.	Cellular	D	Los Angeles	CA
View	4111950	J Rhodes Enterprises LLC	Cellular	D	Gulf Breeze	FL
View	22215360	KDDI America, Inc.	Cellular	D	Staten Island	NY
View	10872	Kentucky RSA #1 Partnership	Cellular	A	Basking Ridge	ĽΝ
View	4112200	Lexvor Inc.	Cellular	D	Irvine	CA
View	4111250	Liberty Mobile Wireless, LLC	Cellular	В	Sunny Isles Beach	FL
View	4114900	Liberty Wireless, LLC	Cellular	С	Rockville	MD
View	4114750	Link Mobile, Inc.	Cellular	С	New York	NY
	4111400	Locus Telecommunications, LLC	Cellular		Fort Lee	ΝJ
View	4114500	Lux Mobile USA, Inc	Cellular	D	Baton Rouge	LA
View	4107300	Lycamobile USA, Inc.	Cellular	D	Newark	NJ
View	4112500	Marconi Wireless Holdings, LLC	Cellular		Westlake Village	CA

		Harry & Control of the American Control of the Cont				
View	4113850	MAXSIP TEL KENTUCKY LLC d/b/a Maxsip Telecom	Cellular	D	Woodmere	NY
View	4114800	Mediacom Wireless LLC	Cellular	С	Mediacom Park	NY
View	4108800	MetroPCS Michigan, LLC	Cellular	Α	Bellevue	WA
View	4111700	Mint Mobile, LLC	Cellular	Α	Costa Mesa	CA
View	4111850	Mobi, Inc.	Cellular	D	Honolulu	HI
View	4115100	Mobile 13, Inc	Cellular	С	South Jordan	UT
View	4114100	MVNO Connect LLC	Cellular	D	St. Petersburg	FL
View	4113350	NatWireless, LLC	Cellular	D	Houston	TX
View	4202400	New Cingular Wireless PCS, LLC dba AT&T Mobility, PCS	Cellular	A	San Antonio	тх
View	4110700	Norcell, LLC	Cellular	D	Clayton	WA
View	4113700	Nova Labs, Inc. dba Helium Mobile	Cellular	D	Las Vegas	NV
View	4110750	Onvoy Spectrum, LLC	Cellular	D	Chicago	IL
View	4114950	Panda Mobile LLC	Cellular	С	Sparks	NV
View	4109050	Patriot Mobile LLC	Cellular	В	Grapevine	TX
View	4110250	Plintron Technologies USA LLC	Cellular	D	Bellevue	WA
View	33351182	PNG Telecommunications, Inc. dba PowerNet Global Communications	Cellular	D	Cincinnati	ОН
View	4114850	POWER MOBILE LLC	Cellular	С	Rockville Centre	NY
View	4112800	Prepaid Wireless Group, LLC dba Prepaid Wireless Wholesale	Cellular	D	Rockville	MD
View	4114350	PRESTO WIRELESS Corp.	Cellular	D	Fair Lawn	NJ
View	4115000	Prosper Wireless LLC	Cellular	D	Sherman Oaks	CA
View	4107700	Puretalk Holdings, Inc.	Cellular	A	Covington	GΑ
View	4106700	Q Link Wireless, LLC	Cellular	Α	Dania	FL
View	4108700	Ready Wireless, LLC	Cellular	D	Cedar Rapids	IA
View	4113200	Red Pocket Inc.	Cellular	D	Thousand Oaks	CA
View	4114200	Roccstar Wireless LLC	Cellular	D	Bedford	TX
View	4114700	Rocket Mobile LLC	Cellular	С	West Palm Beach	FL
View	4106200	Rural Cellular Corporation	Cellular	A	Basking Ridge	NJ
View	4108550	Sage Telecom Communications, LLC	Cellular	Α	Los Angeles	CA

		dba TruConnect				
View	4113050	Sarver Corporation	Cellular	D	Rancho Cucamonga	CA
View	4109150	SelecTel, Inc. d/b/a SelecTel Wireless	Cellular	Α	Fremont	NE
View	4110150	Spectrotel of the South LLC dba Touch Base Communications	Cellular	D	Neptune	NJ
View	4111450	Spectrum Mobile, LLC	Cellular	A	St. Louis	MO
View	4114400	Splash Cellular Inc.	Cellular	С	Bountiful	UT
View	4200100	Sprint Spectrum, L.P.	Cellular	Α	Atlanta	GA
View	4200500	SprintCom, LLC	Cellular	Α	Atlanta	GA
View	4111600	STX Group LLC dba Twigby	Cellular	D	Murfreesboro	TN
View	4113450	Syntegra North America, LLC	Cellular	D	Denton	TX
View	4202200	T-Mobile Central, LLC dba T-Mobile	Cellular	Α	Bellevue	WA
View	4002500	TAG Mobile Bankruptcy Sale Entity, LLC	Cellular	D	Plano	TX
View	4107200	Telefonica Global Solutions USA, Inc.	Cellular	D	Miami	FL
View	4112100	Tello LLC	Cellular	Α	Atlanta	GA
View	4108900	Telrite Corporation	Cellular	D	Covington	GA
View	4108450	Tempo Telecom, LLC	Cellular	D	Dallas	TX
View	4113900	TERRACOM Inc. d/b/a Maxsip Tel	Cellular	С	Chattanooga	TN
View	4113950	THE LIGHT PHONE INC.	Cellular	D	Brooklyn	NY
View	4110400	Torch Wireless Corp.	Cellular	В	Bartlett	TN
View	4103300	Touchtone Communications, Inc.	Cellular	D	Cedar Knolls	NJ
View	4104200	TracFone Wireless, Inc.	Cellular	D	Miami	FL
View	4112250	TROOMI WIRELESS, Inc.	Cellular	D	Orem	UT
View	4114600	TruConnect Communications, Inc.	Cellular	С	Los Angeles	CA
View	4002000	Truphone, Inc.	Cellular	D	Durham	NC
View	4112600	Tube Incorporated dba Reach Mobile	Cellular	D	Atlanta	GA
View	4112750	Unity Wireless, Inc.	Cellular	D	Pembroke Pines	FL
View	4110300	UVNV, Inc. d/b/a Mint Mobile	Cellular	С	Costa Mesa	CA
View	10630	Verizon Americas LLC dba Verizon Wireless	Cellular	Α	Basking Ridge	NJ
View	4113300	Via Wireless, LLC	Cellular	D	Houston	TX
View	4110800	Visible Service LLC	Cellular	D	Basking Ridge	NJ

View	4113750	VOLT MOBILE Inc	Cellular	D	Delray Beach	FL
View	4114450	WeIncentivize LLC d/b/a ChosenWireless	Cellular	D	San Diego	CA
View	4113000	Whoop Connect Inc.	Cellular	D	Melbourne	FL
View	4106500	WiMacTel, Inc.	Cellular	D	Calgary, AB	CA
View	4110950	Wing Tel Inc.	Cellular	D	New York	NY
View	4113400	Wrazzle, Inc.	Cellular	D	New Milford	СТ
View	4113650	XCHANGE TELECOM LLC	Cellular	D	Brooklyn	NY
View	4112150	Zefcom, LLC	Cellular	С	Wichita Falls	TX

EXHIBIT E FAA

Federal Airways & Airspace **Summary Report: New Construction**

Antenna Tower

Airspace User: Not Identified

File: 16147975

Location: Boaz,KY

Latitude: 36°53'41.35"N(36.894819) Longitude: 88°34'37.69"W(-88.577135)

SITE ELEVATION AMSL.....408 ft. STRUCTURE HEIGHT......195 ft. OVERALL HEIGHT AMSL.....603 ft.

NOTICE CRITERIA

FAR 77.9(a): NNR (DNE 200 ft AGL) FAR 77.9(b): NNR (DNE Notice Slope) FAR 77.9(c): NNR (Not a Traverse Way)

FAR 77.9: NNR FAR 77.9 IFR Straight-In Notice Criteria FAR 77.9: NNR FAR 77.9 IFR Offset Notice Criteria FAR 77.9: NNR (DNE EMI Notice Screening Criteria) FAR 77.9(d): NNR (Off Airport Construction)

NR = Notice Required

NNR = Notice Not Required

PNR = Possible Notice Required (depends upon actual IFR procedure) For new construction review Air Navigation Facilities at bottom of this report.

Notice to the FAA is not required at the analyzed location and height for slope, height or Straight-In procedures. Please review the 'Air Navigation' section for notice requirements for offset IFR procedures and EMI. The maximum height to avoid notice is 608 ft AMSL.

OBSTRUCTION STANDARDS

FAR 77.17(a)(1): DNE 499 ft AGL

FAR 77.17(a)(2): DNE - Airport Surface

FAR 77.19(a): DNE - Horizontal Surface

FAR 77.19(b): DNE - Conical Surface

FAR 77.19(c): DNE - Primary Surface

FAR 77.19(d): DNE - Approach Surface

FAR 77.19(e): DNE - Transitional Surface

FAR 77.21(a)(1): DNE - Inner Horizontal Surface

FAR 77.21(a)(2): DNE - Conical Surface

FAR 77.21(a)(3): DNE - Outer Horizontal Surface

FAR 77.21(b)(1): DNE - Primary Surface

FAR 77.21(b)(2): DNE - Clear Zone Surface

FAR 77.21(b)(3): DNE - Approach Surface

FAR 77.21(b)(4): DNE - Transitional Surface

FAR 77.23(b): DNE - Approach Surface

VFR TRAFFIC PATTERN AIRSPACE FOR :M25: MAYFIELD GRAVES COUNTY

Type: A RD: 43132.87 RE: 522.3

FAR 77.17(a)(1): DNE 499 ft AGL

FAR 77.17(a)(2): DNE - Greater than 5.99 NM

VFR Horizontal Surface: DNE

VFR Conical Surface: DNE

VFR Primary Surface: DNE

VFR Approach Surface: DNE

FVFR Transitional Surface: DNE

VFR TRAFFIC PATTERN AIRSPACE FOR :PAH: BARKLEY RGNL

Type: A RD: 80246.18 RE: 409.4

FAR 77.17(a)(1): DNE 499 ft AGL

FAR 77.17(a)(2): DNE - Greater than 5.99 NM

VFR Horizontal Surface: DNE VFR Conical Surface: DNE VFR Primary Surface: DNE VFR Approach Surface: DNE FVFR Transitional Surface: DNE

AIR NAVIGATION ELECTRONIC FACILITIES

	FAC		ST			DIST	DELTA		GRND
APCH									
7.1 011									
	IDNT	TYPE	AT	FREQ	VECTOR	(ft)	ELEVA	ST	LOCATION ANGLE
								0.	
BEAR									
	PAH	co	-	A/G	316.24	82096	+202	KY	PADUCAH .14
	PAH	ATCT	I	A/G	316.25	82129	+93	KY	BARKLEY .06 REGIONAL
	PAH	LOCALIZER	I	108.5	319.28	83446	+222	KY	RWY 05 BARKLEY .15 RG
	KPAH	RADAR WXL	Y		318.04	85049	+97	KY	PADUCAH WXL .07
	CNG	VOR/DME	R	113.1	298.7	86471	+118	KY	CUNNINGHAM .08
	EUY	LOCALIZER	I	110.5	146.79	103416	+23	KY	RWY 23 KYLE01 OAKLE
	CIR	NDB	ı	39	287.98	198191	+287	IL	CAIRO .08
	UCY	LOCALIZER	I	109.7	212.96	218750	+297	TN	RWY 01 EVERETT08 ST

CFR Title 47, §1.30000-§1.30004 AM STUDY NOT REQUIRED: Structure is not near a FCC licensed AM station. Movement Method Proof specified in §73.151(c) is not required. Please review AM Station Report for details.

SECTION 2110 FAA EXTENSION, SAFETY AND SECURITY ACT - RURAL AREA ANALYSIS

Airspace® Summary Version 20.11.602

AIRSPACE® and TERPS® are registered ® trademarks of Federal Airways & Airspace® Copyright © 1989 - 2020 18/03/2024 02:46

EXHIBIT F KENTUCKY AIRPORT ZONING COMMISSION

KENTUCKY TRANSPORTATION CABINET

TC 55-2 Rev. 08/2023 Page 1 of 2

KENTUCKY AIRPORT ZONING COMMISSION

APPLICATION FOR PERMIT TO CONSTRUCT OR ALTER A STRUCTURE

JURISDICTION

602 KAR 50:030

- Section 1. The commission has zoning jurisdiction over that airspace over and around the public use and military airports within the Commonwealth which lies above the imaginary surface that extends outward and upward at one (1) of the following slopes:
 - (1) 100 to one (1) for a horizontal distance of 20,000 feet from the nearest point of the nearest runway of each public use airport and military airport with at least one (1) runway 3,200 feet or more in length; or
 - (2) fifty (50) to one (1) for a horizontal distance of 10,000 feet from the nearest point of the nearest runway of each public use and military airport with its longest runway less than 3,200 feet in length.
- Section 2. The commission has zoning jurisdiction over the use of land and structures within public use airports within the state.
- Section 3. The commission has jurisdiction from the ground upward within the limits of the primary and approach surfaces of each public use airport and military airport as depicted on airport zoning maps approved by the Kentucky Airport Zoning Commission.
- Section 4. The Commission has jurisdiction over the airspace of the Commonwealth that exceeds 200 feet in height above the ground.
- Section 5. The owner or person who has control over a structure which penetrates or will penetrate the airspace over which the Commission has Jurisdiction shall apply for a permit from the Commission in accordance with 602 KAR 50:090.

INSTRUCTIONS

- 1. "Alteration" means to increase or decrease the height of a structure or change the obstruction marking and lighting.
- 2. "Applicant" means the person who will own or have control over the completed structure.
- 3. "Certification by Applicant" shall be made by the individual who will own or control the completed structure; or a partner in a partnership; or the president or authorized officer of a corporation company, or association; or the authorized official of a body politic; or the legally designated representative of a trustee, receiver, or assignee.
- 4. Prepare the application and forward to the Kentucky Dept. of Aviation, ATTN: Airport Zoning Commission, 90 Airport Drive, Frankfort KY 40601. For questions, telephone 502-564-0151.
- 5. The statutes applicable to the Kentucky Airport Commission are KRS 183.861 to 183.990 and the administrative regulations are 602 KAR Chapter 50.
- 6. When applicable, attach the following appendices to the application:
- Appendix A. A 7.5 minute quadrangle topographical map prepared by the U.S. Geological Survey and the Kentucky Geological Survey with the exact location of the structure which is the subject of the application indicated thereon. (The 7.5 minute quadrangle map may be obtained from the Kentucky Geological Survey, Department of Mines and Minerals, Lexington, KY 40506.)
- Appendix B. For structures on or very near to property of a public use airport, a copy of the airport layout drawing (ALP) with the exact location of the structure which is the subject of this application indicated thereon. (*The ALP may be obtained from the Chairperson of the local airport board or the Kentucky Airport Zoning Commission.*)
- Appendix C. Copies of Federal Aviation Administration Applications (FFA Form 7460-1) or any orders issued by the manager, Air Traffic Division, FAA regional office.
- Appendix D. If the applicant has indicated in item number 7 of the application that the structure will not be marked or lighted in accordance with the regulations of the Commission, the applicant shall attach a written request for a determination by the commission that the marking and lighting are not necessary. The applicant shall specifically state the reasons that the absence of marking and lighting will not impair the safety of air navigation.
- Appendix E. The overall height in feet of the overhead transmission line or static wire above ground level or mean water level with span length 1,000 feet and over shall be depicted on a blueprint profile map.

PENALTIES

- Persons failing to comply with the Airport Zoning Commission statutes and regulations are liable for a fine or imprisonment as set forth in KRS 183.990(3).
- 2. Applicants are cautioned: Noncompliance with Federal Aviation Administration Regulations may provide for further penalties.



KENTUCKY TRANSPORTATION CABINET

TC 55-2 Rev. 08/2023 Page 2 of 2

KENTUCKY AIRPORT ZONING COMMISSION

APPLICATION FOR PERMIT TO CONSTRUCT OR ALTER A STRUCTURE

APPLICANT (name) AT&T-New Cellsite "K		IONE 19-760-7923			
ADDRESS (street) 1950 State Route 168		TY Daz		STATE KY	ZIP 42027
APPLICANT'S REPRESENT Tania Rogers		IONE 19-760-7923			
ADDRESS (street)	CI			STATE	ZIP
10 Church Street		napolis		MD	21401
APPLICATION FOR DURATION X Perma	New Construction	n Alteration ary (months	days)	WORK SCHEDULE Start End	10-5-24/4-1-2025
TYPE Crane			G/LIGHTING PREFE		10-3-24/4-1-2023
Antenna		Flag-Orange & W	4 11 49 4	lium intensity	
	her (describe)		lium intensity white		gh intensity white
Power Line		Other			
LATITUDE	LO	NGITUDE		DATUM NAD	83 NAD27
36 0 53 , 41.34		38 0 34,37		Other	
NEAREST KENTUCKY B	oaz N	ame and Phone # /A	of on-site POC		
SITE ELEVATION (AMSL, 408	feet) TO		HEIGHT (AGL, feet)	CURRENT (FAA aer	onautical study #)
OVERALL HEIGHT (site 6	elevation plus total	structure height, j	feet)	PREVIOUS (FAA oei N/A	ronautical study #)
DISTANCE (from neares 23 miles Barkley Regions		se or Military airp	ort to structure)		
DIRECTION (from neare	st Kentucky public u	ıse ar Military oir,	oart to structure)	Drive from KY-549 W, Us -45 N , Lovelaceville F	Florence Sta Rd W, Mayfield Rd and St Hwy 786 i
New tower with propo					0x17 pad.
DESCRIPTION OF PROPO Accessing site from state re	7777	a proposed 30' acces	ss and utility easemen <mark>t</mark> t	to the proposed 100x100	lease area.
FAA Form 7460-1 (Hos to No Yes, when?	-	truction ar Alterat	ion" been filed with	the Federal Aviation	Administration?)
CERTIFICATION (I hereb	y certify that all the	above entries, m	ade by me, are true,	complete, and corre	ect to the best of
my knowledge and belie	7. "				- 0
PENALTIES (Persons fail					
imprisonment as set for			with FAA regulation		ner penalties.)
NAME Tania Rogers	TITLE Project Manager	SIGNATURE Tania Ro	2012	DATE 3-14-24	
, ania regers	. Tojout Manager	, 2,,,,,,	7	V T 2 T	

EXHIBIT G GEOTECHNICAL REPORT

Date: April 11, 2024 POD Job Number: 23-157981

GEOTECHNICAL REPORT

KALER MILL

(16147975)

36° 53′ 41.35″ N 88° 34′ 37.69″ W

Kentucky Highway 1684 Boaz, Graves County, Kentucky

Prepared For:



Prepared By:





April 11, 2024

Ms. Michelle Ward AT&T Mobility, LLC 1120 20th Street Washington, DC 20036

Re: Geotechnical Report – PROPOSED MONOPOLE TOWER

Site Name: Kaler Mill

Site Address: Kentucky Highway 1684, Boaz, Graves County, Kentucky

Coordinates: N36° 53' 41.35" W88° 34' 37.69"

POD Project No. 23-157981

Dear Ms. Michelle Ward:

Attached is our geotechnical engineering report for the referenced project. This report contains our findings, an engineering interpretation of these findings with respect to the available project characteristics, and recommendations to aid design and construction of the tower and equipment support foundations.

We appreciate the opportunity to be of service to you on this project. If you have any questions regarding this report, please contact our office.

Cordially,

Mark Patterson, P.E. Geotechnical Engineer

Copies submitted: (3) Ms. Michelle Ward

Geotechnical Report

Kaler Mill April 11, 2024

LETTER OF TRANSMITTAL

TABLE OF CONTENTS

			Page
1.	PUR	POSE AND SCOPE	1
2.	PRO	JECT CHARACTERISTICS	1
3.	SUB	SURFACE CONDITIONS	1
4.	FOU	INDATION DESIGN RECOMMENDATIONS	2
	4.1.	Proposed Tower	2
	4.1.3	1. Drilled Piers	3
	4.1.2	2. Mat Foundation	4
	4.2.	EQUIPMENT PLATFORM	4
	4.3.	EQUIPMENT SLAB	4
	4.4.	EQUIPMENT BUILDING	4
	4.5.	Drainage and Groundwater Considerations	5
5.	GEN	IERAL CONSTRUCTION PROCEDURES AND RECOMMENDATIONS	5
	5.1	Drilled Piers	5
	5.2	FILL COMPACTION	6
	5.3	CONSTRUCTION DEWATERING	6
6	FIEL	D INVESTIGATION	7
	_		_
7	\Λ/ΔΙ	RRANTY AND LIMITATIONS OF STUDY	7

APPENDIX

BORING LOCATION PLAN BORING LOG SOIL SAMPLE CLASSIFICATION

Geotechnical Report

PROPOSED MONOPOLE TOWER

Site Name: Kaler Mill

Kentucky Highway 1684, Boaz, Graves County, Kentucky

N36° 53′ 41.35″ W88° 34′ 37.69″

1. PURPOSE AND SCOPE

The purpose of this study was to determine the general subsurface conditions at the site of the proposed tower by

drilling three borings and to evaluate this data with respect to foundation concept and design for the proposed

tower and shelter. Also included is an evaluation of the site with respect to potential construction problems and

recommendations dealing with quality control during construction.

2. PROJECT CHARACTERISTICS

Our client is proposing to construct a tower and either an equipment shelter, slab or platform at N36° 53'

41.35" W88° 34' 37.69", Kentucky Highway 1684, Boaz, Graves County, Kentucky. The site located in a farm field

on KY Hwy 1684 on the east of Boaz. The proposed lease area will be 10,000 square feet and will be accessed from

KY Hwy 1684 east to the proposed lease area. The elevation at the proposed tower location is about EL 408 and

there is about 4 feet change in elevation across the proposed lease area. The development will also include a small

equipment shelter near the base of the tower. The proposed tower location is shown on the Boring Location Plan

in the Appendix.

3. SUBSURFACE CONDITIONS

The subsurface conditions were explored by drilling three test borings near the base of the proposed tower. The

Geotechnical Soil Test Boring Logs, which are included in the Appendix, describes the materials and conditions

encountered. A sheet defining the terms and symbols used on the boring logs is also included in the Appendix. The

general subsurface conditions disclosed by the test borings are discussed in the following paragraphs.

According to the Kentucky Geological Survey, Kentucky Geologic Map Information Services, the site is underlain by

Continental Deposits of gravel, sand and clay with chert. There is no karst activity in this area.

The borings encountered between topsoil at the existing ground surface. Below the topsoil, the borings encountered

silty clay (CL-CH) of medium to high plasticity. The SPT N-values in the silty soil were between 6 to over 50 blows per

foot (bpf) generally indicating a medium stiff to hard consistency. Chert fragments in the soil may have artificially

increased the blows counts. Borings B-2 and B-3 were terminated in the silty clay at the scheduled depth of 20 feet.

1

Boring B-1 encountered fine sand (SP) that was medium dense to dense with SPT N-values ranging from 22 to 40 from

about 33.5 feet to the scheduled termination depth 40 feet.

Observations made at the completion of soil drilling operations indicated the boring to be dry. It must be noted,

however, that short-term water readings in test borings are not necessarily a reliable indication of the actual

groundwater level. Furthermore, it must be emphasized that the groundwater level is not stationary, but will fluctuate

seasonally.

Based on the limited subsurface conditions encountered at the site and using Table 1615.1.1 of the 2018 Kentucky

Building Code, the site class is considered "C". Seismic design requirements for telecommunication towers are given in

section 1622 of the code. A detailed seismic study was beyond the scope of this report.

4. FOUNDATION DESIGN RECOMMENDATIONS

The following design recommendations are based on the previously described project information, the subsurface

conditions encountered in our borings, the results of our laboratory testing, empirical correlations for the soil

types encountered, our analyses, and our experience. If there is any change in the project criteria or structure

location, you should retain us to review our recommendations so that we can determine if any modifications are

required. The findings of such a review can then be presented in a supplemental report or addendum.

We recommend that the geotechnical engineer be retained to review the near-final project plans and

specifications, pertaining to the geotechnical aspects of the project, prior to bidding and construction. We

recommend this review to check that our assumptions and evaluations are appropriate based on the current

project information provided to us, and to check that our foundation and earthwork recommendations were

properly interpreted and implemented.

4.1. Proposed Tower

Our findings indicate that the proposed tower can be supported on drilled piers or on a common mat foundation.

2

Geotechnical Report Kaler Mill

April 11, 2024

4.1.1. Drilled Piers

The following table summarizes the recommended values for use in analyzing lateral and frictional resistance for the various strata encountered at the test boring. It is important to note that these values are estimated based on the standard penetration test results and soil types, and were not directly measured. The all values provided are ultimate values and appropriate factors of safety should be used in conjunction with these values. If the piers will bear deeper than about 40 feet, a deeper boring should be drilled to determine the nature of the deeper material.

2Depth Below Ground Surface, feet	0-3	3 - 23	23 - 33	33 - 40
Ultimate Bearing Pressure (psf)		13,800	8,300	29,500
C Undrained Shear Strength, psf	500	2,500	1,500	0
Ø Angle of Internal Friction degrees	0	0	0	32°
Total Unit Weight, pcf	110	120	120	90
Soil Modulus Parameter k, pci	30	750	750	90
Passive Soil Pressure, psf/one foot of depth		1,675 + 40(D-3)	1,000 + 40(D-23)	360 (D²)
Side Friction, psf	100	500	300	2,500

Note: D = Depth below ground surface (in feet) to point at which the passive pressure is calculated.

It is important that the drilled piers be installed by an experienced, competent drilled pier contractor who will be responsible for properly installing the piers in accordance with industry standards nd generally accepted methods, without causing deterioration of the subgrade. The recommendations contained herein relate only to the soil-pier interaction and do not account for the structural design of the piers.

Geotechnical Report

April 11, 2024

Kaler Mill

4.1.2. Mat Foundation

A common mat foundation may be used for the tower. The foundation can be designed using a net ultimate bearing

pressure of 7,000 pounds per square foot. The foundation should bear at a minimum depth of 4 feet. A friction value

of 0.30 may be used between the concrete and the clay soil. The passive pressures given for the drilled pier foundation

may be used to resist lateral forces.

It is important that the mat be designed with an adequate factor of safety with regard to overturning under the

maximum design wind load.

4.2. Equipment Platform

An equipment platform may be supported on shallow piers bearing in the natural clay and designed for a net ultimate

soil pressure of 5,000 pounds per square foot. The piers should bear at a depth of at least 30 inches to minimize the

effects of frost action. All existing topsoil or soft natural soil should be removed beneath footings.

4.3. Equipment Slab

A concrete slab supporting the equipment must be supported on at least 6-inch layer of relatively clean granular

material such as gravel or crushed stone containing not more than 10 percent material that passes through a No. 4

sieve. This is to help distribute concentrated loads and equalize moisture conditions beneath the slab. Provided

that a minimum of 6 in. of granular material is placed below the slab, a modulus of subgrade reaction (k30) of 110

lbs/cu.in. can be used for design of the slab. All existing topsoil or soft natural soil should be removed beneath

crushed stone layer.

4.4. Equipment Building

If an equipment building support on a slab is chosen in place of the equipment platform, it may be supported on

shallow spread footings bearing in the natural clay soil and designed for a net ultimate soil pressure of 5,000 pounds

per square foot.

The footings should be at least ten inches wide. If the footings bear on soil they should bear at a depth of at least 30

inches to minimize the effects of frost action. All existing topsoil or soft natural soil should be removed beneath

4

footings.

The floor slab for the new equipment building can be supported on firm natural soils or on new compacted structural fill. Floor slabs must be supported on at least 4-inch layer of relatively clean granular material such as gravel or crushed stone containing not more than 10 percent material that passes through a No. 4 sieve. This is to help distribute concentrated loads and equalize moisture conditions beneath the slab. Provided that a minimum of 4 in. of granular material is placed below the slab, a modulus of subgrade reaction (k30) of 110 lbs/cu.in. can be used for design of the floor slabs.

4.5. Drainage and Groundwater Considerations

Good site drainage must be provided. Surface run-off water should be drained away from the tower and platform and not allowed to pond. It is recommended that all foundation concrete be placed the same day the excavation is made.

At the time of this investigation, groundwater was not encountered and no special provisions regarding groundwater control are considered necessary for shallow foundations. Any seepage should be able to be pumped with sumps.

5. GENERAL CONSTRUCTION PROCEDURES AND RECOMMENDATIONS

It is possible that variations in subsurface conditions will be encountered during construction. Although only minor variations that can be readily evaluated and adjusted for during construction are anticipated, it is recommended the geotechnical engineer, or a qualified representative be retained to perform continuous inspection and review during construction of the soils-related phases of the work. This will permit correlation between the test boring data and the actual soil conditions encountered during construction.

5.1 Drilled Piers

The following recommendations are recommended for drilled pier construction:

- All piers must be poured the same day drilling is completed so that any shale is not allowed to swell. Clean the foundation bearing area so it is nearly level or suitably benched and is free of ponded water or loose material.
- Make provisions for ground water removal from the drilled shaft excavation. While the borings were dry at completion and significant seepage is not anticipated, the drilled pier contractor should have pumps on hand to remove water in the event seepage into the drilled pier is encountered.
- Specify concrete slumps ranging from 4 to 7 inches for the drilled shaft construction. These slumps are recommended to fill irregularities along the sides and bottom of the drilled hole, displace water as it is placed, and permit placement of reinforcing cages into the fluid concrete.

Retain the geotechnical engineer to observe foundation excavations after the bottom of the hole is leveled, cleaned of any mud or extraneous material, and dewatered.

- Install a temporary protective steel casing to prevent side wall collapse, prevent excessive mud and water intrusion in the drilled shaft.
- The protective steel casing may be extracted as the concrete is placed provided a sufficient head of concrete is maintained inside the steel casing to prevent soil or water intrusion into the newly placed concrete.
- Direct the concrete placement into the drilled hole through a centering chute to reduce side flow or segregation.

5.2 Fill Compaction

All engineered fill placed adjacent to and above the tower foundation should be compacted to a dry density of at least 95 percent of the standard Proctor maximum dry density (ASTM D-698). This minimum compaction requirement should be increased to 98 percent for any fill placed below the tower foundation bearing elevation. Any fill placed beneath the tower foundation should be limited to well-graded sand and gravel or crushed stone. The compaction should be accomplished by placing the fill in about 8 inch (or less) loose lifts and mechanically compacting each lift to at least the specified minimum dry density. Field density tests should be performed on each lift as necessary to ensure that adequate moisture conditioning and compaction is being achieved.

Compaction by flooding is not considered acceptable. This method will generally not achieve the desired compaction and the large quantities of water will tend to soften the foundation soils.

5.3 Construction Dewatering

If groundwater is encountered in the shallow foundations, it should be minor and can be handled by conventional dewatering methods such as pumping from sumps.

If groundwater is encountered in the drilled pier excavations, it may be more difficult since pumping directly from the excavations could cause a deterioration of the bottom of the excavation. If the pier excavations are not dewatered, concrete should be placed by the tremie method. If groundwater sits on the bottom of the foundation for longer than an hour, the bottom should be cleaned again before the pier is poured.

6 FIELD INVESTIGATION

Three soil test boring was drilled near the base of the existing tower. Split-spoon samples were obtained by the Standard Penetration Test (SPT) procedure (ASTM D1586) in all test borings. The borings were terminated at the scheduled depths of 20 and 40 feet. The split-spoon samples were inspected and visually classified by a geotechnical

engineer. Representative portions of the soil samples were sealed in glass jars and returned to our laboratory.

The boring log is included in the Appendix along with a sheet defining the terms and symbols used on the logs and an explanation of the Standard Penetration Test (SPT) procedure. The log presents visual descriptions of the soil strata encountered, Unified System soil classifications, groundwater observations, sampling information, laboratory test

results, and other pertinent field data and observations.

7 WARRANTY AND LIMITATIONS OF STUDY

Our professional services have been performed, our findings obtained, and our recommendations prepared in accordance with generally accepted geotechnical engineering principles and practices. This warranty is in lieu of all other warranties, either express or implied. POD Group is not responsible for the independent conclusions, opinions or

recommendations made by others based on the field exploration and laboratory test data presented in this report.

A geotechnical study is inherently limited since the engineering recommendations are developed from information obtained from test borings, which depict subsurface conditions only at the specific locations, times and depths shown on the log. Soil conditions at other locations may differ from those encountered in the test borings, and the passage of

time may cause the soil conditions to change from those described in this report.

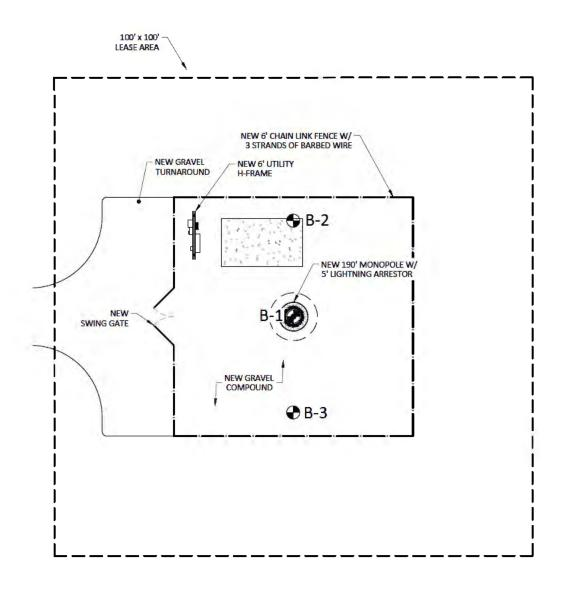
The nature and extent of variation and change in the subsurface conditions at the site may not become evident until the course of construction. Construction monitoring by the geotechnical engineer or a representative is therefore considered necessary to verify the subsurface conditions and to check that the soils connected construction phases are properly completed. If significant variations or changes are in evidence, it may then be necessary to reevaluate the recommendations of this report. Furthermore, if the project characteristics are altered significantly from those discussed in this report, if the project information contained in this report is incorrect, or if additional information becomes available, a review must be made by this office to determine if any modification in the recommendations will be required.

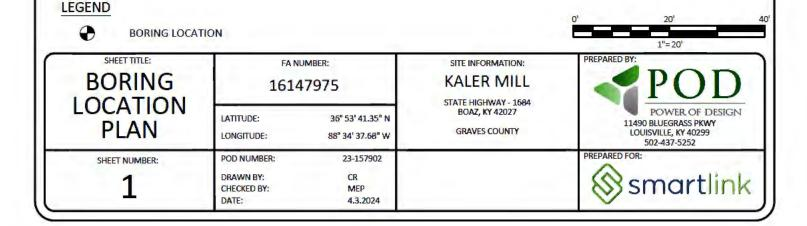
7

APPENDIX

BORING LOCATION PLAN
BORING LOG
SOIL SAMPLE CLASSIFICATION









Boring Log

Boring: B-1

Page 1 of 1

Project: Kaler Mill City, State Boaz, KY

Method: S.F.A. Boring Date: 30-Mar-24 Location: Proposed Tower

Inside Diameter: Drill Rig Type: D-25 Truck Hammer Type: Auto

Groundwater: DRY Weather:

From (ft)	To (ft)	Material Description	Sample Depth (ft)	Sample Type	0	6-inch	increment	Recovery (in)	SPT-N value	Rock Quality (RQD,%)	Atterberg Limits	Moisture Content (%)	% Fines (clay & silt)	Unconfined
0.0	33.5	SILTY CLAY (CL-CH) - medium stiff. brown	1-2.5	SS		3,	5		8,			22%	7-2"	
	3.5	 very stiff to hard, dry, brown and light gray mottled 	3.5 - 5	SS	6,	14,	18	Ÿ	32,			15%		
			6 - 7.5					6 (7	33,		CL	13%		
			8.5 - <mark>10</mark>	SS	13,	13,	18		31,			12%		
	13.5	- trace fine sand	13.5-15	SS	16,	15,	17		32,			10%		
	18.5	- hard with chert fragments	1 <mark>8.</mark> 5-20	SS	16,	10,	10		20,			12%		
	23.5	- medium stiff	23.5-25	SS	5,	4,	6		10,		CL	23%		
	28.5	- stiff	28.5-30	SS	5,	6,	9		15,		1	17%		
33.5	40.0	SAND (SP) - medium dense, orange brown with trace clay	33.5-35	SS	11,	10,	12		22,			15%		
	38.5	- tan fine sand Boring Terminated at 40 feet	38.5-40	SS	11,	20,	20		40,			8%		



Boring Log

Boring: B-2

Page 1 of 1

City, State Kaler Mill Project: Boaz, KY

Boring Date: S.F.A. Method: 30-Mar-24 Location: Proposed Tower

	hod:		S.F.A.	Boring Date:		30-Ma	AF-Z	4			Locat	10n:	Prop	osed 1	ower		
	de Dia			Drill Rig Type:		D-	25	Tr	ıck		Ham	mer	Type	: Aut	0		
	undw										Weat						
Dril	ler: (Corne	rstone Geo	tach Servi Note:	To	psoil w	еге	enc	ount	ered	at the	e gro	und su	rface			
	From (ft)	To (ft)	Mater	ial Description		Sample Depth (ft)	Sample Type	i	6-inch	increment	Recovery (in)	SPT-N value	Rock Quality (RQD,%)	Atterberg Limits	Moisture Content (%)	% Fines (clay & sit)	Unconfined Compressive Strength, (ksf)
	0.0	20.0		L-CH) - stiff. Brown-light													
			gı	ray moltiled		1-2.5	SS		4,	7		11,					
		3.5	- very stiff			3.5 - 5	SS	6,	9,	11		20,					
	0 0	6.0	- dry			6 - 7.5	SS	7,	11,	14		25,					
		8.5	- hard			8.5 - <mark>1</mark> 0	SS	θ,	23,	28		51,					
		13.5	- trace chert fraç	gments		13.5-15	SS	7,	19,	34		53,					
		18.5	- trace fine sand	rminated at 20 feet		18.5-20	SS	10,	8,	21		29,					



Boring Log

Boring: B-3

Page 1 of 1

Project: Kaler Mill City, State Boaz, KY

S.F.A. Boring Date: Method: 30-Маг-24 Location: Proposed Tower

Hammer Type: Auto Inside Diameter: Drill Rig Type: D-25 Truck

oundwate	r: DRY nerstone Geotach Servi Note:	Topsoil	were	enc	ount	ered	Weat at th			rface			
From To		Sample Death (#)	Q		G-inch		Recovery (in)	SPT-N value	Rock Quality (RQD,%)	Atterberg Limits	Moisture Content (%)	% Fines (clay & silt)	Unconfined Compressive Strength, (ksf)
0.0 18			. 0)		4		-	0)	н)	7	20	6	200
	Brown-light gray mottled	1-2.5	SS	2,	3,	3		6,					
3.	5 - very stiff, moist	3.5 -	5 SS	5,	7,	15		22,					
6.	- dry, trace chert fragments	6-7.	5 SS	9,	13,	19		32,					
8.	5 - hard	8.5 - 1	ss	8,	14,	23		37,					
		13.5-1	15 SS	9,	34,	26		60,					
18.5 20	SAND (SP) - medium dense, fine, trace clay and chert fragments		20 SS	6,	5,	9		14,					

	FINE AND COARSE GRAINED SOIL INFORMATION								
	COARSE GRAINED SOILS (SANDS & GRAVELS)		NE GRAINED SO (SILTS & CLAYS		PARTICLE SIZE				
<u>N</u>	Relative Density	<u>N</u>	Consistency	Qu, KSF Estimated	Boulders	Greater than 300 mm (12 in)			
0-4	Very Loose	0-1	Very Soft	0-0.5	Cobbles	75 mm to 300 mm (3 to 12 in)			
5-10	Loose	2-4	Soft	0.5-1	Gravel	4.74 mm to 75 mm (3/16 to 3 in)			
11-20	Firm	5-8	Firm	1-2	Coarse Sand	2 mm to 4.75 mm			
21-30	Very Firm	9-15	Stiff	2-4	Medium Sand	0.425 mm to 2 mm			
31-50	Dense	16-30	Very Stiff	4-8	Fine Sand	0.075 mm to 0.425 mm			
Over 50	Very Dense	Over 31	Hard	8+	Silts & Clays	Less than 0.075 mm			

The **STANDARD PENETRATION TEST** as defined by ASTM D 1586 is a method to obtain a disturbed soil sample for examination and testing and to obtain relative density and consistency information. A standard 1.4-inch I.D./2-inch O.D. split-barrel sampler is driven three 6-inch increments with a 140 lb. hammer falling 30 inches. The hammer can either be of a trip, free-fall design, or actuated by a rope and cathead. The blow counts required to drive the sampler the final two increments are added together and designate the N-value defined in the above tables.

ROCK PROPERTIES

ROCK QUAL	LITY DESIGNATION (RQD)		ROCK HARDNESS
Percent RQD	Quality	Very Hard:	Rock can be broken by heavy hammer blows.
0-25	Very Poor	Hard:	Rock cannot be broken by thumb pressure, but can be broken by moderate hammer blows.
25-50	Poor	Moderately	Small pieces can be broken off along sharp edges by considerable
50-75	Fair	Hard:	hard thumb pressure; can be broken with light hammer blows.
75-90	Good	Soft:	Rock is coherent but breaks very easily with thumb pressure at sharp edges and crumbles with firm hand pressure.
90-100	Excellent	Very Soft:	Rock disintegrates or easily compresses when touched; can be hard to very hard soil.

Recovery =	Length of Rock Core Recovered Length of Core Run	X100	63 REC NO	<u>Core Diameter</u> BQ NQ	1-7/16 1-7/8
POD -	Sum of 4 in. and longer Rock Pieces Recovered	V100	43 RQD	HQ	2-1/2

SYMBOLS

KEY TO MATERIAL TYPES

Length of Core Run

	SOILS
Group Symbols	Typical Names
GW	Well graded gravel - sand mixture, little or no fines
GP	Poorly graded gravels or gravel - sand mixture, little or no fines
GM	Silty gravels, gravel - sand silt mixtures
GC	Clayey gravels, gravel - sand - clay mixtures
sw	Well graded sands, gravelly sands, little or no fines
SP	Poorly graded sands or gravelly sands, little or no fines
SM	Silty sands, sand - silt mixtures
SC	Clayey sands, sand - clay mixtures
ML	Inorganic silts and very fine sands, rock flour, silty or clayey fine sands, or clayey silts
OL	Organic silts and organic silty clays of low plasticity
CL	Inorganic clays of low range plasticity, gravelly clays, sandy clays, silty clays, lean clays
мн	Inorganic silts, micaceous or diatomaceous fine sandy or silty soils, elastic silts
СН	Inorganic clays of high range plasticity, fat clays

	ROCKS
Symbols	Typical Names
	Limestone or Dolomite
	Shale
	Sandstone

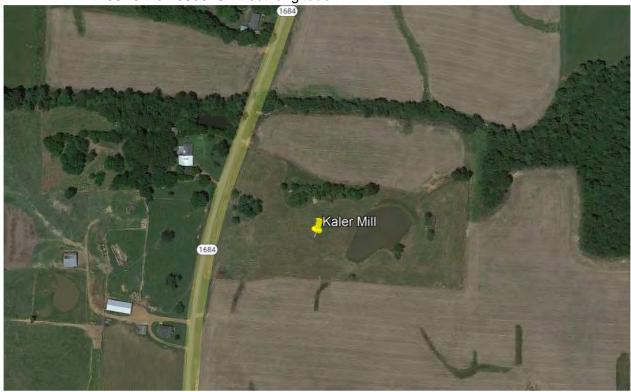
N:	SOIL PROPERTY SYMBOLS Standard Penetration, BPF	
M:	Moisture Content, %	
LL:	Liquid Limit, %	
PI:	Plasticity Index, %	
Qp:	Pocket Penetrometer Value, TSF	
Qu:	Unconfined Compressive Strength Estimated Qu, TSF	
γ _D :	Dry Unit Weight, PCF	
F:	Fines Content	
SAMPLING SYMBOLS		
	SS	Split Spoon Sample
	9	Relatively Undisturbed Sample
	Core 1	Rock Core Sample

EXHIBIT H DIRECTIONS TO WCF SITE

Driving Directions to Proposed Tower Site

- 1. Beginning at 1102 Paris Road, Mayfield, KY 42066, turn left onto Barton Drive then travel approximately 0.1 miles.
- 2. Turn right onto S. Commonwealth Drive and travel approximately 384 feet.
- 3. Turn left and travel approximately 413 feet.
- 4. Turn left onto KY-121 Bypass S and travel approximately 1.6 miles.
- 5. Turn right onto KY-58 E and travel approximately 1.7 miles.
- 6. Turn left onto KY-131 N and travel approximately 7.9 miles.
- 7. Turn left onto KY-1684 N and travel approximately 2.0 miles.
- 8. The access road to the site is located on the right. The site address is 1950 State Route 1684, Boaz, KY 42027.
- 9. The site coordinates are:

36° 53' 41.349908" North latitude -88° 34' 37.685318" West longitude



Prepared by: Chris Shouse Pike Legal Group 1578 Highway 44 East, Suite 6 P.O. Box 396 Shepherdsville, KY 40165-3069

Telephone: 502-955-4400 or 800-516-4293

EXHIBIT I COPY OF REAL ESTATE AGREEMENT

Murket: KY/TN
Cell Site Number: SIKY010174
Cell Site Name: Kaler Mill
Fixed Asset Number: 16147975

OPTION AND LAND LEASE AGREEMENT

THIS OPTION AND LAND LEASE AGREEMENT ("Agreement"), dated as of the latter of the signature dates below (the "Effective Date"), is entered into by Robert O. Davis and wife, Cynthia M. Davis, having a mailing address of 5972 State Route 849 E Boaz, KY 42027 ("Landlord") and New Cingular Wireless PCS, LLC, a Delaware limited liability company, having a mailing address of 1025 Lenox Park Blvd NE, 3rd Floor, Atlanta, GA 30319 ("Tenant").

BACKGROUND

Landlord owns or controls that certain plot, parcel or tract of land, as described on Exhibit 1, together with all rights and privileges arising in connection therewith, located at Parcel ID#115.00.00.021.00, in the County of Graves, State of Kentucky (collectively, the "Property"). Landlord desires to grant to Tenant the right to use a portion of the Property in accordance with this Agreement.

The parties agree as follows:

1. OPTION TO LEASE.

- (a) Landlord grants to Tenant an exclusive option (the "Option") to lease a certain portion of the Property containing approximately 10,000 square feet including the air space above such ground space, as described on attached Exhibit 1, (the "Premises"), for the placement of a Communication Facility in accordance with the terms of this Agreement.
- (b) During the Option Term, and during the Term, Tenant and its agents, engineers, surveyors and other representatives will have the right to enter upon the Property to inspect, examine, conduct soil borings, drainage testing, material sampling, radio frequency testing and other geological or engineering tests or studies of the Property (collectively, the "Tests"), to apply for and obtain licenses, permits, approvals, or other relief required of or deemed necessary or appropriate at Tenant's sole discretion for its use of the Premises and include, without limitation, applications for zoning variances, zoning ordinances, amendments, special use permits, and construction permits (collectively, the "Government Approvals"), initiate the ordering and/or scheduling of necessary utilities, and otherwise to do those things on or off the Property that, in the opinion of Tenant, are necessary in Tenant's sole discretion to determine the physical condition of the Property, the environmental history of the Property, Landlord's title to the Property and the feasibility or suitability of the Property for Tenant's Permitted Use, all at Tenant's expense. Tenant will not be liable to Landlord or any third party on account of any pre-existing defect or condition on or with respect to the Property, whether or not such defect or condition is disclosed by Tenant's inspection. Tenant will restore the Property to its condition as it existed at the commencement of the Option Term, reasonable wear and tear and loss by casualty or other causes beyond Tenant's control excepted.
- (c) In consideration of Landlord granting Tenant the Option, Tenant agrees to pay Landlord the sum of within ninety (90) business days after the Effective Date. The Option may be exercised during an initial term of one (1) year commencing on the Effective Date (the "Initial Option Term") which term may be renewed by Tenant for an additional one (1) year (the "Renewal Option Term") upon written notification to Landlord and the payment of an additional no later than five (5) days prior to the expiration date of the Initial Option Term. The Initial

Option Term and any Renewal Option Term are collectively referred to as the "Option Term."

(d) The Option may be sold, assigned or transferred at any time by Tenant without the written consent of Landlord. Upon notification to Landlord of such sale, assignment or transfer, Tenant shall immediately

be released from any and all liability under this Agreement, including the payment of any rental or other sums due, without any further action.

- (e) During the Option Term, Tenant may exercise the Option by notifying Landlord in writing. If Tenant exercises the Option, then Landlord leases the Premises to Tenant subject to the terms and conditions of this Agreement. If Tenant does not exercise the Option during the Initial Option Term or any extension thereof, then this Agreement will terminate, and the parties will have no further liability to each other.
- (f) If during the Option Term, or during the Term if the Option is exercised, Landlord decides to subdivide, sell, or change the status of the zoning of the Premises, the Property or any of Landlord's contiguous, adjoining or surrounding property (the "Surrounding Property"), or in the event of a threatened foreclosure on any of the foregoing, Landlord shall immediately notify Tenant in writing. Landlord agrees that during the Option Term, or during the Term if the Option is exercised, Landlord shall not initiate or consent to any change in the zoning of the Premises, the Property or the Surrounding Property or impose or consent to any other use or restriction that would prevent or limit Tenant from using the Premises for the Permitted Use. Any and all terms and conditions of this Agreement that by their sense and context are intended to be applicable during the Option Term shall be so applicable.
- 2. PERMITTED USE. Tenant may use the Premises for the transmission and reception of communications signals and the installation, construction, maintenance, operation, repair, replacement and upgrade of communications fixtures and related equipment, cables, accessories and improvements, which may include a suitable support structure ("Structure"), associated antennas, equipment shelters or cabinets and fencing and any other items necessary to the successful and secure use of the Premises (the "Communication Facility"), as well as the right to test, survey and review title on the Property; Tenant further has the right but not the obligation to add, modify and/or replace equipment in order to be in compliance with any current or future federal, state or local mandated application, including, but not limited to, emergency 911 communication services, (collectively, the "Permitted Use"). Landlord and Tenant agree that any portion of the Communication Facility that may be conceptually described on Exhibit 1 will not be deemed to limit Tenant's Permitted Use. If Exhibit 1 includes drawings of the initial installation of the Communication Facility, Landlord's execution of this Agreement will signify Landlord's approval of Exhibit 1. For a period of ninety (90) days following the start of construction, Landlord grants Tenant, its subtenants, licensees and sublicensees, the right to use Landlord's contiguous, adjoining or surrounding property (the "Surrounding Property") as may reasonably be required during construction and installation of the Communication Facility. Tenant has the right to install and operate transmission cables from the equipment shelter or cabinet to the antennas, electric lines from the main feed to the equipment shelter or cabinet and communication lines from the Property's main entry point to the equipment shelter or cabinet, install a generator and to make other improvements, alterations, upgrades or additions appropriate for Tenant's Permitted Use, including the right to construct a fence around the Premises or equipment, install warning signs to make individuals aware of risks, install protective barriers, install any other control measures reasonably required by Tenant's safety procedures or applicable law, and undertake any other appropriate means to secure the Premises or equipment at Tenant's expense. Tenant has the right to modify, supplement, replace, upgrade, expand the Communication Facility (including, for example, increasing the number of antennas or adding microwave dishes) or relocate the Communication Facility within the Premises at any time during the Term. Tenant will be allowed to make such alterations to the Property in order to ensure that the Communication Facility complies with all applicable federal, state or local laws, rules or regulations. In the event Tenant desires to modify or upgrade the Communication Facility, in a manner that requires an additional portion of the Property (the "Additional Premises") for such modification or upgrade, Landlord agrees to lease to Tenant the Additional Premises, upon the same terms and conditions set forth herein, except that the Rent shall increase, in conjunction with the lease of the Additional Premises by the amount equivalent to the then-current per square foot rental rate charged by Landlord to Tenant times the square footage of the Additional Premises. Landlord agrees to take such actions and enter into and deliver to Tenant such documents as Tenant reasonably requests in order to effect and memorialize the lease of the Additional Premises to Tenant.

3. TERM.

- (a) The initial lease term will be five (5) years (the "Initial Term"), commencing on the effective date of written notification by Tenant to Landlord of Tenant's exercise of the Option (the "Term Commencement Date"). The Initial Term will terminate on the fifth (5th) anniversary of the Term Commencement Date.
- (b) This Agreement will automatically renew for seventeen (17) additional five (5) year term(s) (each additional five (5) year term shall be defined as an "Extension Term"), upon the same terms and conditions set forth herein unless Tenant notifies Landlord in writing of Tenant's intention not to renew this Agreement at least sixty (60) days prior to the expiration of the Initial Term or the then-existing Extension Term.
- (e) Unless (i) Landlord or Tenant notifies the other in writing of its intention to terminate this Agreement at least six (6) months prior to the expiration of the final Extension Term, or (ii) the Agreement is terminated as otherwise permitted by this Agreement prior to the end of the final Extension Term, this Agreement shall continue in force upon the same covenants, terms and conditions for a further term of one (1) year, and for annual terms thereafter ("Annual Term") until terminated by either party hereto by giving to the other party hereto written notice of its intention to so terminate at least six (6) months prior to the end of any such Annual Term. Monthly rent during such Annual Terms shall he

If Tenant remains in possession of the Premises after the termination of this Agreement, then Tenant will be deemed to be occupying the Premises on a month-to-month basis (the "Holdover Term"), subject to the terms and conditions of this Agreement.

(d) The Initial Term, any Extension Terms, any Annual Terms and any Holdover Term are collectively referred to as the "Ferm."

RENT.

- (a) Commencing on the first day of the month following the date that Tenant commences construction (the "Rent Commencement Date"), Tenant will pay Landlord on or before the fifth (5th) day of each calendar month in advance, the "Rent"), at the address set forth above. In any partial month occurring after the Rent Commencement Date, the Rent will be prorated. The initial Rent payment will be forwarded by Tenant to Landlord within ninety (90) days after the Rent Commencement Date.
 - (b) Upon the commencement of each Extension Term, the monthly Rent will increase by over the Rent paid during the previous five (5) year term.
- All charges payable under this Agreement such as utilities and taxes shall be billed by Landlord within one (1) year from the end of the calendar year in which the charges were incurred; any charges beyond such period shall not be billed by Landlord, and shall not be payable by Tenant. The foregoing shall not apply to menthly Rent which is due and payable without a requirement that it be billed by Landlord. The provisions of this subsection shall survive the termination or expiration of this Agreement.

APPROVALS.

- (a) Landlord agrees that Tenant's ability to use the Premises is contingent upon the suitability of the Premises and Property for the Permitted Use and Tenant's ability to obtain and maintain all Government Approvals. Landlord authorizes Tenant to prepare, execute and file all required applications to obtain Government Approvals for the Permitted Use and agrees to reasonably assist Tenant with such applications and with obtaining and maintaining the Government Approvals.
- (b) Tenant has the right to obtain a title report or commitment for a leasehold title policy from a title insurance company of its choice and to have the Property surveyed by a surveyor of its choice.
- (c) Tenant may also perform and obtain, at Tenant's sole cost and expense, soil borings, percolation tests, engineering procedures, environmental investigation or other tests or reports on, over, and under the Property, necessary to determine if Tenant's use of the Premises will be compatible with Tenant's engineering specifications, system, design, operations or Government Approvals.
- 6. <u>TERMINATION</u>. This Agreement may be terminated, without penalty or further liability, as follows:

 (a) by either party on thirty (30) days prior written notice, if the other party remains in default under Section 15 of this Agreement after the applicable cure periods;



- (b) by Tenant upon written notice to Landlord, if Tenant is unable to obtain, or maintain, any required approval(s) or the issuance of a license or permit by any agency, board, court or other governmental authority necessary for the construction or operation of the Communication Facility as now or hereafter intended by Tenant; or if Tenant determines, in its sole discretion that the cost of or delay in obtaining or retaining the same is commercially unreasonable;
- (c) by Tenant, upon written notice to Landlord, if Tenant determines, in its sole discretion, due to the title report results or survey results, that the condition of the Premises is unsatisfactory for its intended uses;
- (d) by Tenant upon written notice to Landlord for any reason or no reason, at any time prior to commencement of construction by Tenant; or
- (e) by Tenant upon sixty (60) days' prior written notice to Landlord for any reason or no reason, so long as Tenant pays Landlord a termination fee equal to provided, however, that no such termination fee will be payable on account of the termination of this Agreement by Tenant under any termination provision contained in any other Section of this Agreement, including the following: Section 5 Approvals, Section 6(a) Termination, Section 6(b) Termination, Section 6(c) Termination, Section 6(d) Termination, Section 11(d) Environmental, Section 08 Condemnation or Section 19 Casualty.

7. INSURANCE. During the Option Term and throughout the Term, Tenant will purchase and maintain
in full force and effect such general liability policy as Tenant may deem necessary. Said policy of general
liability insurance will at a minimum provide a combined single limit of
. Notwithstanding the foregoing, Tenant shall have the right to self-insure such general liability
coverage.

8. INTERFERENCE.

- (a) Prior to or concurrent with the execution of this Agreement, Landlord has provided or will provide Tenant with a list of radio frequency user(s) and frequencies used on the Property as of the Effective Date. Tenant warrants that its use of the Premises will not interfere with those existing radio frequency uses on the Property, as long as the existing radio frequency user(s) operate and continue to operate within their respective frequencies and in accordance with all applicable laws and regulations.
- (b) Landlord will not grant, after the Effective Date, a lease, license or any other right to any third party, if the exercise of such grant may in any way adversely affect or interfere with the Communication Facility, the operations of Tenant or the rights of Tenant under this Agreement. Landlord will notify Tenant in writing prior to granting any third party the right to install and operate communications equipment on the Property.
- (e) Landlord will not, nor will Landlord permit its employees, tenants, licensees, invitees, agents or independent contractors to interfere in any way with the Communication Facility, the operations of Tenant or the rights of Tenant under this Agreement. Landlord will cause such interference to cease within twenty-four (24) hours after receipt of notice of interference from Tenant. In the event any such interference does not cease within the aforementioned cure period, Landlord shall cease all operations which are suspected of causing interference (except for intermittent testing to determine the cause of such interference) until the interference has been corrected.
- (d) For the purposes of this Agreement, "interference" may include, but is not limited to, any use on the Property or Surrounding Property that causes electronic or physical obstruction with, or degradation of, the communications signals from the Communication Facility.

9. INDEMNIFICATION.

- (a) Tenant agrees to indemnify, defend and hold Landlord harmless from and against any and all injury, loss, damage or liability, costs or expenses in connection with a third party claim (including reasonable attorneys' fees and court costs) arising directly from the installation, use, maintenance, repair or removal of the Communication Facility or Tenant's breach of any provision of this Agreement, except to the extent attributable to the negligent or intentional act or omission of Landlord, its employees, invitees, agents or independent contractors.
- (b) Landlord agrees to indemnify, defend and hold Tenant harmless from and against any and all injury, loss, damage or liability, costs or expenses in connection with a third party claim (including reasonable

attorneys' fees and court costs) arising directly from the actions or failure to act of Landlord, its employees, invitees, agents or independent contractors, or Landlord's breach of any provision of this Agreement, except to the extent attributable to the negligent or intentional act or omission of Tenant, its employees, agents or independent contractors.

(c) The indemnified party: (i) shall promptly provide the indemnifying party with written notice of any claim, demand, lawsuit, or the like for which it seeks indemnification pursuant to this Section 9 and provide the indemnifying party with copies of any demands, notices, summonses, or legal papers received in connection with such claim, demand, lawsuit, or the like; (ii) shall not settle any such claim, demand, lawsuit, or the like without the prior written consent of the indemnifying party; and (iii) shall fully cooperate with the indemnifying party in the defense of the claim, demand, lawsuit, or the like. A delay in notice shall not relieve the indemnifying party of its indemnity obligation, except (1) to the extent the indemnifying party can show it was prejudiced by the delay; and (2) the indemnifying party shall not be liable for any settlement or litigation expenses incurred before the time when notice is given.

10. WARRANTIES.

- (a) Each of Tenant and Landlord (to the extent not a natural person) each acknowledge and represent that it is duly organized, validly existing and in good standing and has the right, power, and authority or capacity, as applicable, to enter into this Agreement and bind itself hereto through the party or individual set forth as signatory for the party below.
- (b) Landlord represents, warrants and agrees that: (i) Landlord solely owns the Property as a legal lot in fee simple, or controls the Property by lease or license; (ii) the Property is not and will not be encumbered by any liens, restrictions, mortgages, covenants, conditions, easements, leases, or any other agreements of record or not of record, which would adversely affect Tenant's Permitted Usc and enjoyment of the Premises under this Agreement; (iii) then Landlord grants to Tenant sole, actual, quiet and peaceful use, enjoyment and possession of the Premises in accordance with the terms of this Agreement without hindrance or ejection by any persons lawfully claiming under Landlord; (iv) Landlord's execution and performance of this Agreement will not violate any laws, ordinances, covenants or the provisions of any mortgage, lease or other agreement binding on Landlord; and (v) if the Property is or becomes encumbered by a deed to secure a debt, mortgage or other security interest, then Landlord will provide promptly to Tenant a mutually agreeable subordination, non-disturbance and attornment agreement executed by Landlord and the holder of such security interest in the form attached hereto as Exhibit 10(b).

11. ENVIRONMENTAL.

- (a) Landlord represents and warrants, except as may be identified in Exhibit 11 attached to this Agreement, (i) the Property, as of the Effective Date, is free of hazardous substances, including asbestos-containing materials and lead paint, and (ii) the Property has never been subject to any contamination or hazardous conditions resulting in any environmental investigation, inquiry or remediation. Landlord and Tenant agree that each will be responsible for compliance with any and all applicable governmental laws, rules, statutes, regulations, codes, ordinances, or principles of common law regulating or imposing standards of liability or standards of conduct with regard to protection of the environment or worker health and safety, as may now or at any time hereafter be in effect, to the extent such apply to that party's activity conducted in or on the Property.
- (b) Landlord and Tenant agree to hold harmless and indemnify the other from, and to assume all duties, responsibilities and liabilities at the sole cost and expense of the indemnifying party for, payment of penalties, sanctions, forfeitures, losses, costs or damages, and for responding to any action, notice, claim, order, summons, citation, directive, litigation, investigation or proceeding ("Claims"), to the extent arising from that party's breach of its obligations or representations under Section 11(a). Landlord agrees to hold harmless and indemnify Tenant from, and to assume all duties, responsibilities and liabilities at the sole cost and expense of Landlord for, payment of penalties, sanctions, forfeitures, losses, costs or damages, and for responding to any Claims, to the extent arising from subsurface or other contamination of the Property with hazardous substances prior to the Effective Date or from such contamination caused by the acts or omissions of Landlord during the Term. Tenant agrees to hold harmless and indemnify Landlord from, and to assume all duties, responsibilities

and liabilities at the sole cost and expense of Tenant for, payment of penalties, sanctions, forfeitures, losses, costs or damages, and for responding to any Claims, to the extent arising from hazardous substances brought onto the Property by Tenant.

- (c) The indemnification provisions contained in this Section 11 specifically include reasonable costs, expenses and fees incurred in connection with any investigation of Property conditions or any clean-up, remediation, removal or restoration work required by any governmental authority. The provisions of this Section 01 will survive the expiration or termination of this Agreement.
- (d) In the event Tenant becomes aware of any hazardous materials on the Property, or any environmental, health or safety condition or matter relating to the Property, that, in Tenant's sole determination, renders the condition of the Premises or Property unsuitable for Tenant's use, or if Tenant believes that the leasing or continued leasing of the Premises would expose Tenant to undue risks of liability to a government agency or other third party, then Tenant will have the right, in addition to any other rights it may have at law or in equity, to terminate this Agreement upon written notice to Landlord.
- 12. ACCESS. At all times throughout the Term of this Agreement, Tenant, Tenant and its employees, agents, and subcontractors, will have twenty-four (24) hour per day, seven (7) day per week pedestrian and vehicular access ("Access") to and over the Property, from an open and improved public road to the Premises, for the installation, maintenance and operation of the Communication Facility and any utilities serving the Premises. As may be described more fully in Exhibit 1, Landlord grants to Tenant an easement for such Access and Landlord agrees to provide to Tenant such codes, keys and other instruments necessary for such Access to Tenant. Upon Tenant's request, Landlord will execute a separate recordable easement evidencing this right. Landlord shall execute a letter granting Tenant Access to the Property substantially in the form attached as Exhibit 12; upon Tenant's request, Landlord shall execute additional letters during the Term. If Tenant elects to utilize an Unmanned Aircraft System ("UAS") in connection with its installation, construction, monitoring, site audits, inspections, maintenance, repair, modification, or alteration activities at a Property, Landlord hereby grants Tenant, or any UAS operator acting on Tenant's behalf, express permission to fly over the applicable Property and Premises, and consents to the use of audio and video navigation and recording in connection with the use of the UAS. Landlord acknowledges that in the event Tenant cannot obtain Access to the Premises, Tenant shall incur significant damage. If Landlord fails to provide the Access granted by this Section 12, such failure shall be a default under this Agreement. In connection with such default, in addition to any other rights or remedies available to Tenant under this Agreement or at law or equity, Landlord shall pay Tenant, as liquidated damages and not as a penalty. per day in consideration of Tenant's damages until Landlord cures such default. Landlord and Tenant agree that Tenant's damages in the event of a denial of Access are difficult, if not impossible, to ascertain, and the liquidated damages set forth above are a reasonable approximation of such damages.
- 13. <u>REMOVAL/RESTORATION.</u> All portions of the Communication Facility brought onto the Property by Tenant will be and remain Tenant's personal property and, at Tenant's option, may be removed by Tenant at any time during the Term. Landlord covenants and agrees that no part of the Communication Facility constructed, erected or placed on the Premises by Tenant will become, or he considered as being affixed to or a part of, the Property, it being the specific intention of the Landlord that all improvements of every kind and nature constructed, erected or placed by Tenant on the Premises will be and remain the property of the Tenant and may be removed by Tenant at any time during the Term. Within one hundred twenty (120) days after the termination of this Agreement, Tenant will, to the extent reasonable, restore the Premises to its condition at the commencement of the Agreement, reasonable wear and tear and loss by casualty or other causes beyond Tenant's control excepted. To the extent required by law, Tenant will remove above-ground facilities. Notwithstanding the foregoing, Tenant will not be responsible for the replacement of any trees, shrubs, or other vegetation, nor will Tenant be required to remove from the Premises or the Property any underground utilities.

14. MAINTENANCE/UTILITIES.

(a) Tenant will keep and maintain the Premises in good condition, reasonable wear and tear and damage from the elements excepted. Landlord will maintain and repair the Property and access thereto and all

areas of the Premises where Tenant does not have exclusive control, in good and tenantable condition, subject to reasonable wear and tear and damage from the elements. Landlord will be responsible for maintenance of landscaping on the Property, including any landscaping installed by Tenant as a condition of this Agreement or any required permit.

- (b) Tenant will be responsible for paying on a monthly or quarterly basis all utilities charges for electricity, telephone service or any other utility used or consumed by Tenant on the Premises. In the event Tenant cannot secure its own metered electrical supply, Tenant will have the right, at its own cost and expense, to sub-meter from Landlord. When sub-metering is required under this Agreement, Landlord will read the meter and provide Tenant with an invoice and usage data on a monthly basis. Tenant shall reimburse Landlord for such utility usage at the same rate charged to Landlord by the utility service provider. Landlord further agrees to provide the usage data and invoice on forms provided by Tenant and to send such forms to such address and/or agent designated by Tenant. Tenant will remit payment within sixty (60) days of receipt of the usage data and required forms. Landlord shall maintain accurate and detailed records of all utility expenses, invoices and payments applicable to Tenant's reimbursement obligations hereunder. Within fifteen (15) days after a request from Tenant, Landlord shall provide copies of such utility billing records to the Tenant in the form of copies of invoices, contracts and cancelled checks. If the utility billing records reflect an overpayment by Tenant, Tenant shall have the right to deduct the amount of such overpayment from any monies due to Landlord from Tenant.
- (c) As noted in Section 0(c) above, any utility fee recovery by Landlord is limited to a twelve (12) month period. If Tenant submeters electricity from Landlord, Landlord agrees to give Tenant at least twenty-four (24) hours advance notice of any planned interruptions of said electricity. Landlord acknowledges that Tenant provides a communication service which requires electrical power to operate and must operate twenty-four (24) hours per day, seven (7) days per week. If the interruption is for an extended period of time, in Tenant's reasonable determination, Landlord agrees to allow Tenant the right to bring in a temporary source of power for the duration of the interruption. Landlord will not be responsible for interference with, interruption of or failure, beyond the reasonable control of Landlord, of such services to be furnished or supplied by Landlord.
- (d) Tenant will have the right to install utilities, at Tenant's expense, and to improve present utilities on the Property and the Premises. Landlord hereby grants to any service company providing utility or similar services, including electric power and telecommunications, to Tenant an easement over the Property, from an open and improved public road to the Premises, and upon the Premises, for the purpose of constructing, operating and maintaining such lines, wires, circuits, and conduits, associated equipment cabinets and such appurtenances thereto, as such service companies may from time to time require in order to provide such services to the Premises. Upon Tenant's or service company's request, Landlord will execute a separate recordable easement evidencing this grant, at no cost to Tenant or the service company.

15. DEFAULT AND RIGHT TO CURE.

- (a) The following will be deemed a default by Tenant and a breach of this Agreement: (i) non-payment of Rent if such Rent remains unpaid for more than thirty (30) days after written notice from Landlord of such failure to pay; or (ii) Tenant's failure to perform any other term or condition under this Agreement within forty-five (45) days after written notice from Landlord specifying the failure. No such failure, however, will be deemed to exist if Tenant has commenced to cure such default within such period and provided that such efforts are prosecuted to completion with reasonable diligence. Delay in curing a default will be excused if due to causes beyond the reasonable control of Tenant. If Tenant remains in default beyond any applicable cure period, then Landlord will have the right to exercise any and all rights and remedies available to it under law and equity.
- (b) The following will be deemed a default by Landlord and a breach of this Agreement: (i) Landlord's failure to provide Access to the Premises as required by Section 12 within twenty-four (24) hours after written notice of such failure; (ii) Landlord's failure to cure an interference problem as required by Section 8 within twenty-four (24) hours after written notice of such failure; or (iii) Landlord's failure to perform any term, condition or breach of any warranty or covenant under this Agreement within forty-five (45) days after written notice from Tenant specifying the failure. No such failure, however, will be deemed to exist if Landlord has commenced to cure the default within such period and provided such efforts are prosecuted to completion with reasonable diligence. Delay in curing a default will be excused if due to causes beyond the reasonable control of Landlord. If Landlord remains in default beyond any applicable cure period, Tenant will have: (i) the

right to cure Landlord's default and to deduct the costs of such cure from any monies due to Landlord from Tenant, and (ii) any and all other rights available to it under law and equity.

- 16. <u>ASSIGNMENT/SUBLEASE</u>. Tenant will have the right to assign this Agreement or sublease the Premises and its rights herein, in whole or in part, without Landlord's consent. Upon notification to Landlord of such assignment, Tenant will be relieved of all future performance, liabilities and obligations under this Agreement to the extent of such assignment.
- 17. NOTICES. All notices, requests and demands hereunder will be given by first class certified or registered mail, return receipt requested, or by a nationally recognized overnight courier, postage prepaid, to be effective when properly sent and received, refused or returned undelivered. Notices will be addressed to the parties hereto as follows:

If to Tenant:

New Cingular Wireless PCS, LLC

Attn: Tower Asset Group - Lease Administration

Re: Cell Site #: SiKY010174; Cell Site Name: Kaler Mill (KY)

Fixed Asset #: 16147975

1025 Lenox Park Blvd NE 3rd Floor

Atlanta, Georgia 30319

With a copy to:

New Cingular Wireless PCS, LLC

Attn.: Legal Dept - Network Operations

Re: Cell Site #: SIKY010174; Cell Site Name: Kaler Mill (KY)

Fixed Asset #: 16147975 208 S. Akard Street Dallas, TX 75202-4206

ほのわ!

The copy sent to the Legal Department is an administrative step which alone does not constitute legal notice.

If to Landlord:

Robert O. Davis and wife, Cynthia M. Davis 5972 State Route 849 E Boaz KY 42027

Either party hereto may change the place for the giving of notice to it by thirty (30) days' prior written notice to the other party hereto as provided herein.

- CONDEMNATION. In the event Landlord receives notification of any condemnation proceedings affecting the Property, Landlord will provide notice of the proceeding to Tenant within twenty-four (24) hours. If a condemning authority takes all of the Property, or a portion sufficient, in Tenant's sole determination, to render the Premises unsuitable for Tenant, this Agreement will terminate as of the date the title vests in the condemning authority. The parties will each be entitled to pursue their own separate awards in the condemnation proceeds, which for Tenant will include, where applicable, the value of its Communication Facility, moving expenses, prepaid Rent, and business dislocation expenses. Tenant will be entitled to reimbursement for any prepaid Rent on a pro rata basis.
- 19. <u>CASUALTY</u>. Landlord will provide notice to Tenant of any casualty or other harm affecting the Property within twenty-four (24) hours of the casualty or other harm. If any part of the Communication Facility or the Property is damaged by casualty or other harm as to render the Premises unsuitable, in Tenant's sole determination, then Tenant may terminate this Agreement by providing written notice to Landlord, which termination will be effective as of the date of such casualty or other harm. Upon such termination, Tenant will be entitled to collect all insurance proceeds payable to Tenant on account thereof and to be reimbursed for any prepaid Rent on a pro rata basis. Landlord agrees to permit Tenant to place temporary transmission and reception facilities on the Property, but only until such time as Tenant is able to activate a replacement transmission facility at another location; notwithstanding the termination of this Agreement, such temporary facilities will be governed

١.

by all of the terms and conditions of this Agreement, including Rent. If Landlord or Tenant undertakes to rebuild or restore the Premises and/or the Communication Facility, as applicable, Landlord agrees to permit Tenant to place temporary transmission and reception facilities on the Property until the reconstruction of the Premises and/or the Communication Facility is completed. If Landlord determines not to rebuild or restore the Property, Landlord will notify Tenant of such determination within thirty (30) days after the casualty or other harm. If Landlord does not so notify Tenant and Tenant decides not to terminate under this Section 19, then Landlord will promptly rebuild or restore any portion of the Property interfering with or required for Tenant's Permitted Use of the Premises to substantially the same condition as existed before the casualty or other harm. Landlord agrees that the Rent shall be abated until the Property and/or the Premises are rebuilt or restored, unless Tenant places temporary transmission and reception facilities on the Property.

20. WAIVER OF LANDLORD'S LIENS. Landlord waives any and all lien rights it may have, statutory or otherwise, concerning the Communication Facility or any portion thereof. The Communication Facility shall be deemed personal property for purposes of this Agreement, regardless of whether any portion is deemed real or personal property under applicable law; Landlord consents to Tenant's right to remove all or any portion of the Communication Facility from time to time in Tenant's sole discretion and without Landlord's consent.

21. <u>TAXES.</u>

- (a) Landlord shall be responsible for (i) all taxes and assessments levicd upon the lands, improvements and other property of Landlord including any such taxes that may be calculated by a taxing authority using any method, including the income method, (ii) all sales, use, license, value added, documentary, stamp, gross receipts, registration, real estate transfer, conveyance, excise, recording, and other similar taxes and fees imposed in connection with this Agreement, and (iii) all sales, use, license, value added, documentary, stamp, gross receipts, registration, real estate transfer, conveyance, excise, recording, and other similar taxes and fees imposed in connection with a sale of the Property or assignment of Rent payments by Landlord. Tenant shall be responsible for (y) any taxes and assessments attributable to and levied upon Tenant's leasehold improvements on the Premises if and as set forth in this Section 21 and (z) all sales, use, license, value added, documentary, stamp, gross receipts, registration, real estate transfer, conveyance, exeise, recording, and other similar taxes and fees imposed in connection with an assignment of this Agreement or sublease by Tenant. Nothing herein shall require Tenant to pay any inheritance, franchise, income, payroll, excise, privilege, rent, capital stock, stamp, documentary, estate or profit tax, or any tax of similar nature, that is or may be imposed upon Landlord.
- (b) In the event Landlord receives a notice of assessment with respect to which taxes or assessments are imposed on Tenant's leasehold improvements on the Premises, Landlord shall provide Tenant with copies of each such notice immediately upon receipt, but in no event later than thirty (30) days after the date of such notice of assessment. If Landlord does not provide such notice or notices to Tenant in a timely manner and Tenant's rights with respect to such taxes are prejudiced by the delay, Landlord shall reimburse Tenant for any increased costs directly resulting from the delay and Landlord shall be responsible for payment of the tax or assessment set forth in the notice, and Landlord shall not have the right to reimbursement of such amount from Tenant. If Landlord provides a notice of assessment to Tenant within such time period and requests reimbursement from Tenant as set forth below, then Tenant shall reimburse Landlord for the tax or assessments identified on the notice of assessment on Tenant's leasehold improvements, which has been paid by Landlord. If Landlord seeks reimbursement from Tenant, Landlord shall, no later than thirty (30) days after Landlord's payment of the taxes or assessments for the assessed tax year, provide Tenant with written notice including evidence that Landlord has timely paid same, and Landlord shall provide to Tenant any other documentation reasonably requested by Tenant to allow Tenant to evaluate the payment and to reimburse Landlord.
- (c) For any tax amount for which Tenant is responsible under this Agreement, Tenant shall have the right to contest, in good faith, the validity or the amount thereof using such administrative, appellate or other proceedings as may be appropriate in the jurisdiction, and may defer payment of such obligations, pay same under protest, or take such other steps as permitted by law. This right shall include the ability to institute any legal, regulatory or informal action in the name of Landlord, Tenant, or both, with respect to the valuation of the Premises. Landlord shall cooperate with respect to the commencement and prosecution of any such proceedings and will execute any documents required therefor. The expense of any such proceedings shall be borne by Tenant

and any refunds or rebates secured as a result of Tenant's action shall belong to Tenant, to the extent the amounts were originally paid by Tenant. In the event Tenant notifies Landlord by the due date for assessment of Tenant's intent to contest the assessment, Landlord shall not pay the assessment pending conclusion of the contest, unless required by applicable law.

- (d) Landlord shall not split or cause the tax parcel on which the Premises are located to be split, bifurcated, separated or divided without the prior written consent of Tenant.
- (e) Tenant shall have the right but not the obligation to pay any taxes due by Landlord hereunder if Landlord fails to timely do so, in addition to any other rights or remedies of Tenant. In the event that Tenant exercises its rights under this Section 21(e) due to such Landlord default, Tenant shall have the right to deduct such tax amounts paid from any monies due to Landlord from Tenant as provided in Section 15(b), provided that Tenant may exercise such right without having provided to Landlord notice and the opportunity to cure per Section 15(b).
- (f) Any tax-related notices shall be sent to Tenant in the manner set forth in Section 17. Promptly after the Effective Date, Landlord shall provide the following address to the taxing authority for the authority's use in the event the authority needs to communicate with Tenant. In the event that Tenant's tax address changes by notice to Landlord, Landlord shall be required to provide Tenant's new tax address to the taxing authority or authorities.
- (g) Notwithstanding anything to the contrary contained in this Section 21, Tenant shall have no obligation to reimburse any tax or assessment for which the Landlord is reimbursed or rebated by a third party.

22. SALE OF PROPERTY.

- (a) Landlord may sell the Property or a portion thereof to a third party, provided: (i) the sale is made subject to the terms of this Agreement; and (ii) if the sale does not include the assignment of Landlord's full interest in this Agreement, the purchaser must agree to perform, without requiring compensation from Tenant or any subtenant, any obligation of Landlord under this Agreement, including Landlord's obligation to cooperate with Tenant as provided hereunder.
- (b) If Landlord, at any time during the Term of this Agreement, decides to rezone or sell, subdivide or otherwise transfer all or any part of the Premises, or all or any part of the Property or the Surrounding Property, to a purchaser other than Tenant, Landlord shall promptly notify Tenant in writing, and such rezoning, sale, subdivision or transfer shall be subject to this Agreement and Tenant's rights hereunder. In the event of a change in ownership, transfer or sale of the Property, within ten (10) days of such transfer, Landlord or its successor shall send the documents listed below in this Section 2222(b) to Tenant. Until Tenant receives all such documents, Tenant's failure to make payments under this Agreement shall not be an event of default and Tenant reserves the right to hold payments due under this Agreement.
 - i. Old deed to Property
 - ii. New deed to Property
 - iii. Bill of Sale or Transfer
 - iv. Copy of current Tax Bill
 - v. New IRS Form W-9
 - vi. Completed and Signed Tenant Payment Direction Form
 - vii. Full contact information for new Landlord including phone number(s)
- (c) Landlord agrees not to sell, lease or use any areas of the Property or the Surrounding Property for the installation, operation or maintenance of other wireless communication facilities if such installation, operation or maintenance would interfere with Tenant's Permitted Use or communications equipment as determined by radio propagation tests performed by Tenant in its sole discretion. Landlord or Landlord's prospective purchaser shall reimburse Tenant for any costs and expenses of such testing. If the radio frequency propagation tests demonstrate levels of interference unacceptable to Tenant, Landlord shall be prohibited from selling, leasing or using any areas of the Property or the Surrounding Property for purposes of any installation, operation or maintenance of any other wireless communication facility or equipment.

- (d) The provisions of this Section 22 shall in no way limit or impair the obligations of Landlord under this Agreement, including interference and access obligations.
- RIGHT OF FIRST REFUSAL. Notwithstanding the provisions contained in Section 22, if at any time 23. after the Effective Date, Landlord receives a bona fide written offer from a third party seeking any sale, conveyance, assignment or transfer, whether in whole or in part, of any property interest in or related to the Premises, including without limitation any offer seeking an assignment or transfer of the Rent payments associated with this Agreement or an offer to purchase an easement with respect to the Premises ("Offer"), Landlord shall immediately furnish Tenant with a copy of the Offer. Tenant shall have the right within ninety (90) days after it receives such copy to match the financial terms of the Offer and agree in writing to match such terms of the Offer. Such writing shall be in the form of a contract substantially similar to the Offer but Tenant may assign its rights to a third party. If Tenant chooses not to exercise this right or fails to provide written notice to Landlord within the ninety (90) day period, Landlord may sell, convey, assign or transfer such property interest in or related to the Premises pursuant to the Offer, subject to the terms of this Agreement. If Landlord attempts to sell, convey, assign or transfer such property interest in or related to the Premises without complying with this Section 23, the sale, conveyance, assignment or transfer shall be void. Tenant shall not be responsible for any failure to make payments under this Agreement and reserves the right to hold payments due under this Agreement until Landlord complies with this Section 23. Tenant's failure to exercise the right of first refusal shall not be deemed a waiver of the rights contained in this Section 23 with respect to any future proposed conveyances as described herein.

24. MISCELLANEOUS.

- (a) Amendment/Waiver. This Agreement cannot be amended, modified or revised unless done in writing and signed by Landlord and Tenant. No provision may be waived except in a writing signed by both parties. The failure by a party to enforce any provision of this Agreement or to require performance by the other party will not be construed to be a waiver, or in any way affect the right of either party to enforce such provision thereafter.
- (b) Memorandum of Lease. Contemporaneously with the execution of this Agreement, the parties will execute a recordable Memorandum of Lease substantially in the form attached as Exhibit 24(b). Either party may record this Memorandum of Lease at any time during the Term, in its absolute discretion. Thereafter during the Term, either party will, at any time upon fifteen (15) business days' prior written notice from the other, execute, acknowledge and deliver to the other a recordable Memorandum of Lease.
- (e) Limitation of Liability. Except for the indemnity obligations set forth in this Agreement, and otherwise notwithstanding anything to the contrary in this Agreement, Tenant and Landlord each waives any claims that each may have against the other with respect to consequential, incidental or special damages, however caused, based on any theory of liability.
- (d) Compliance with Law. Tenant agrees to comply with all federal, state and local laws, orders, rules and regulations ("Laws") applicable to Tenant's use of the Communication Facility on the Property. Landlord agrees to comply with all Laws relating to Landlord's ownership and use of the Property and any improvements on the Property.
- (c) Bind and Benefit. The terms and conditions contained in this Agreement will run with the Property and hind and inure to the benefit of the parties, their respective heirs, executors, administrators, successors and assigns.
- (f) Entire Agreement. This Agreement and the exhibits attached hereto, all being a part hereof, constitute the entire agreement of the parties hereto and will supersede all prior offers, negotiations and agreements with respect to the subject matter of this Agreement. Exhibits are numbered to correspond to the Section wherein they are first referenced. Except as otherwise stated in this Agreement, each party shall bear its own fees and expenses (including the fees and expenses of its agents, brokers, representatives, attorneys, and accountants) incurred in connection with the negotiation, drafting, execution and performance of this Agreement and the transactions it contemplates.
- (g) Governing Law. This Agreement will be governed by the laws of the state in which the Premises are located, without regard to conflicts of law.

- (h) Interpretation. Unless otherwise specified, the following rules of construction and interpretation apply: (i) captions are for convenience and reference only and in no way define or limit the construction of the terms and conditions hereof; (ii) use of the term "including" will be interpreted to mean "including but not limited to"; (iii) whenever a party's consent is required under this Agreement, except as otherwise stated in the Agreement or as same may be duplicative, such consent will not be unreasonably withheld, conditioned or delayed; (iv) exhibits are an integral part of this Agreement and are incorporated by reference into this Agreement; (v) use of the terms "termination" or "expiration" are interchangeable; (vi) reference to a default will take into consideration any applicable notice, grace and cure periods; (vii) to the extent there is any issue with respect to any alleged, perceived or actual ambiguity in this Agreement, the ambiguity shall not be resolved on the basis of who drafted the Agreement; (viii) the singular use of words includes the plural where appropriate; and (ix) if any provision of this Agreement is held invalid, illegal or unenforceable, the remaining provisions of this Agreement shall remain in full force if the overall purpose of the Agreement is not rendered impossible and the original purpose, intent or consideration is not materially impaired.
- (i) Affiliates. All references to "Tenant" shall be deemed to include any Affiliate of New Cingular Wireless PCS, LLC using the Premises for any Permitted Use or otherwise exercising the rights of Tenant pursuant to this Agreement. "Affiliate" means with respect to a party to this Agreement, any person or entity that (directly or indirectly) controls, is controlled by, or under common control with, that party. "Control" of a person or entity means the power (directly or indirectly) to direct the management or policies of that person or entity, whether through the ownership of voting securities, by contract, by agency or otherwise.
- (j) Survival. Any provisions of this Agreement relating to indemnification shall survive the termination or expiration hereof. In addition, any terms and conditions contained in this Agreement that by their sense and context are intended to survive the termination or expiration of this Agreement shall so survive.
- (k) W-9. As a condition precedent to payment, Landlord agrees to provide Tenant with a completed IRS Form W-9, or its equivalent, upon execution of this Agreement and at such other times as may be reasonably requested by Tenant, including any change in Landlord's name or address.
- (I) Execution/No Option. The submission of this Agreement to any party for examination or consideration does not constitute an offer, reservation of or option for the Premises based on the terms set forth herein. This Agreement will become effective as a binding Agreement only upon the handwritten legal execution, acknowledgment and delivery hereof by Landlord and Tenant. This Agreement may be executed in two (2) or more counterparts, all of which shall be considered one and the same agreement and shall become effective when one or more counterparts have been signed by each of the parties. All parties need not sign the same counterpart.
- (m) Attorneys' Fees. In the event that any dispute between the parties related to this Agreement should result in litigation, the prevailing party in such litigation shall be entitled to recover from the other party all reasonable fees and expenses of enforcing any right of the prevailing party, including reasonable attorneys' fees and expenses. Prevailing party means the party determined by the court to have most nearly prevailed even if such party did not prevail in all matters. This provision will not be construed to entitle any party other than Landlord, Tenant and their respective Affiliates to recover their fees and expenses.
- (n) WAIVER OF JURY TRIAL. EACH PARTY, TO THE EXTENT PERMITTED BY LAW, KNOWINGLY, VOLUNTARILY AND INTENTIONALLY WAIVES ITS RIGHT TO A TRIAL BY JURY IN ANY ACTION OR PROCEEDING UNDER ANY THEORY OF LIABILITY ARISING OUT OF OR IN ANY WAY CONNECTED WITH THIS AGREEMENT OR THE TRANSACTIONS IT CONTEMPLATES.
- (o) No Additional Fees/Incidental Fees. Unless otherwise specified in this Agreement, all rights and obligations set forth in the Agreement shall be provided by Landlord and/or Tenant, as the case may be, at no additional cost. No unilateral fees or additional costs or expenses are to be applied by either party to the other party, for any task or service including, but not limited to, review of plans, structural analyses, consents, provision of documents or other communications between the parties.
- (p) Further Acts. Upon request, Landlord will cause to be promptly and duly taken, executed, acknowledged and delivered all such further acts, documents, and assurances as Tenent may request from time to time in order to effectuate, carry out and perform all of the terms, provisions and conditions of this Agreement and all transactions and permitted use contemplated by this Agreement.

[SIGNATURES APPEAR ON NEXT PAGE]

IN WITNESS WHEREOF, the parties have caused this Agreement to be effective as of the Effective Date.

"LANDLORD"

Robert O. Davis and wife, Cynthia M. Davis

By: Robas O. Dat

Print Name: Robert O. Davis

Date: 4.25.23

By: Cynthia M. Davis

Date: 9.25.23

"TENANT"

New Cingular Wireless PCS, LLC, a Delaware limited liability company

By: AT&T Mobility Corporation

Its: Manager

By: _

Print Name:

Date: _

[ACKNOWLEDGMENTS APPEAR ON NEXT PAGE]

STATE OF Kenducky State of Kenducky Ss: COUNTY OF Jefferson On the 3rd day of Ordnber 2023, before me personally appeared Chris than and acknowledged under oath that he/she is the Hone Manager of AT&T Mobility Corporation, the Manager of New Cingular Wireless PCS, LLC, the Tenant named in the attached instrument, and as such was authorized to execute this instrument on behalf of the Tenant.
KIMBERLY MICHELLE MACKEY Notary Public Commonwealth of Kentucky Commission Number KYNP67599 My Commission Expires Mar 18, 2027 My Commission Expires Mar 18, 2027
LANDLORD ACKNOWLEDGMENT
STATE OF 14 MILLU SS: COUNTY OF STATE OF SS: On the 15 day of 17 MILLU , 20 Defore me, personally appeared Robert O. Davis and wife, Cynthin M. Davis, who acknowledged under oath, that they are the individuals named in the within instrument, and that they executed the same in their stated capacity as the voluntary act and deed of the Landlord for the purposes therein contained.
WARD ON THE WAY Public: WYN Plo 8948 Notary Public: WYN Plo 8948 My Commission Expires: 3 111 71

EXHIBIT 1

DESCRIPTION OF PROPERTY AND PREMISES

Page 1 of 2

to the Option and Land Lease Agreement dated <u>October 3</u>, 2023, by and between Robert O. Davis and wife, Cynthia M. Davis, as Landlord, and New Cingular Wireless PCS, LLC, a Delaware limited liability company, as Tenant.

The Property is legally described as follows:

ALL THAT FARCE OF LAMPRITHE COLUMN OF GEARLS AND COLUMNICALITIES SUBTRICE AS HOME FLUX DESCRIPTION DELCT AS HOME AND PARCE OF THE COLUMN DESCRIPTION AND RESERVED AS

PARCE NO. E NEW SEASON OF OF THE MATERIAL OF A SEASON, MORE ONLY MORE ONLY CONTROLLED THAT CONFIT OF MEANING MADE AND MONEY, MATERIAL DESCRIPTION OF THE MORE AND A SEASON OF THE ART OF MADE AND A SEASON OF THE ART OF THE AR

PARTING TRANSPORTATION OF THE REPORT OF THE REPORT OF THE PARTING THE PARTING

тил тили. В выя в соронить межет больт стать тостьельны ассем постоон тил тих обнасываються соложение об постоон постоон тили тих обнасываються соложения в постоон по

CONTRIBUTE OF THE PROPERTY OF

OUDID DEFOUND THE MODES OF THE ORIGINATION STEED FOR THE TOWN REPORT TO MENTER OF THE ORIGINATION OF THE TOWN OF T

PARTINES AS PRINCES OF THACK PROVED DESCRIPTION OF SECURAL PROVED SECURAL SECU

THE LIGHT MOTHER THAT HAVE CHART HAVE CHART AND MICHIGHT IN THE MORE CONCENTED AND THAT HE IS NOT THE BOYD THE BOYD THE BOYD AND THE SECOND HIGH DECK FOR THAT HE BOYD THE BOYD HE BOYD AND THE SECOND HIGH DECK FOR THE SECO

IS ACAS OF NOT ALONG DECEMBENING MORNING SECOND OF DES SECOND OF DES SECOND OF DES SECOND OF DESSENDING MADERIAL DESCENDANCE OF DESCENDENCE AND DESCENDENCE OF DESCENDENCE

ION NOTIFICATION OF THE UNION OF THE UNION OF THE SERVED HE SERVED HE SERVED HOST OF THE SERVED HE SERVED

CELTRICALES SELECTED DI OF THE 45 ACM FINCE DESCRIBE AND SEA FANTE COLOR COLOR TO THE BOTO AND WILL HAVE TO NOW ALTERNOON MADER 25, 1994, IN COLOR DESCRIPTION 1-12, 1994, IN DEED HOOK 157, 1942 HE 3, GENERAL COLOR TO ANTICOLOR SEAT COLOR S

*MEDICAL THAT OF LUND IN CONTINUE WITH AND WITH AND SOUTH AND SOUT

SIGNARY AT ALTHOUGH THE RECOVERY OF A LET CONFITTE LE LOOK MADE BY OF THE ATTEMPORATE WHITE THE BOTH THE CONTROL MADE AND THE ATTEMPORATE WHITE AND ADDRESS OF THE ATTEMPORATE WHITE AND ADDRESS OF THE ATTEMPORATE AND A

NOW A PARKE OF LATO THAT LET INMEDIATELY BESTOOK A PARKE COMMITTO TO LOOK KEEDS INCIDE BOOK 192, PARK 442, CONFISCIONTI COURT OF URS FOR JOHN FOR JUNE FARKE DEPARTMENT OF LATO A PARKE FOR JOHN FOR JOHN

MONOMENTALITY CONTROL CONTROL DESCRIPTION OF THE PROPERTY SOUTHERS OF THE PROPERTY CONTROL CON

NOTE WO STITUTE LODGE RESIDENCE CONDUCTORS OF INCIDENCE INCIDENCE

FAMILIANS. WE RECORDED ATA STATE ON HOL CARRELLA CAST LINE WHICH CHE HINDE OF THE WELL OF SIZE, 1975 E. 3.1.5, THORE HIS WHITH SALE WHITH SALE OF DRIVEN PARK OF NOTES TO A STATE OF THE CONTROL OF A DELECTION OF SALE MODELL'S SOLUTIONS, THORE SHOW CONTROL OF THE WITH THE WALLACE MAS OF SALE WHITE SHOW FALL OF THE WALL SHOW CONTROL OF THE WALL SHOW SHOW CONTROL OF T

NEW DAY SHALLICH CONTROLOG NOWNESS WON RESSURE, THOMAS A REASON COURT CONTROLOGY CANDER CONTROLOGY, WALL SHOW, ON DEPARTMENT LIST, AND RECORD COMMON 29, 17% WOOD DESCRIPE, CHARLIC CONTROLOGY CONTROLOGY CONTROLOGY.

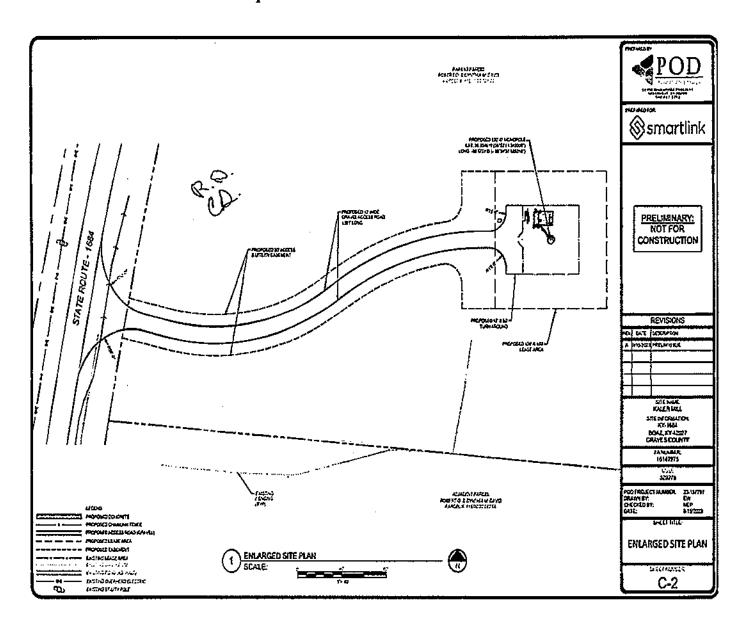
FINAL MENTING MAKENG MAKEN, DISTRICA CHING CHING

BLAGTAS SAME BLALITATI COMPTOD TO OLDINA GOYDONNOS EL OLDE ROLLONIO HOTOLAND ANTE, HAZIL BOYO, DATTO ANDE S., 1992, AND BLCONDO OCTOBER 12, 1992 NO ELO BOOK 152, 1942 S.71, CANYLS ED ANTE

PARTITION OF THE OWNERS OF THE

at fit send otto lich troubler dads and each color or sender a state of including recording the estate of including a limit factor of the color of the estate of including the sender of the color of the estate of

The Premises are described and/or depicted as follows:



Notes:

- THIS EXHIBIT MAY BE REPLACED BY A LAND SURVEY AND/OR CONSTRUCTION DRAWINGS OF THE PREMISES ONCE RECEIVED BY TENANT
- ANY SETBACK OF THE PREMISES FROM THE PROPERTY'S BOUNDARIES SHALL BE THE DISTANCE REQUIRED BY THE APPLICABLE GOVERNMENTAL AUTHORITIES.
- WIDTH OF ACCESS ROAD SHALL BE THE WIDTH REQUIRED BY THE APPLICABLE GOVERNMENTAL AUTHORITIES, INCLUDING POLICE AND FIRE DEPARTMENTS.
- 4. THE TYPE, NUMBER AND MOUNTING POSITIONS AND LOCATIONS OF ANTENNAS AND TRANSMISSION LINES ARE ILLUSTRATIVE ONLY. ACTUAL TYPES, NUMBERS AND MOUNTING POSITIONS MAY VARY FROM WHAT IS SHOWN ABOVE.

EXHIBIT J
NOTIFICATION LIST
PVA RECORDS
PROOF OF NOTICE

Kaler Mill - Notice List

DAVIS ROBERT O & CYNTHIA 5972 STATE ROUTE 849 EAST BOAZ, KY 42027

DAVIS ROBERT 5972 ST RT 849 BOAZ, KY 42027

HOLSHOUSER JEFFERY DALE & CANDI 1540 STATE RT 1684 BOAZ, KY 42027

GARRETT MATTHEW LLOYD 2113 ST RT 1684 BOAZ, KY 42027

BONEE DAVID & RITA 2019 STATE RT 1684 BOAZ, KY 42027

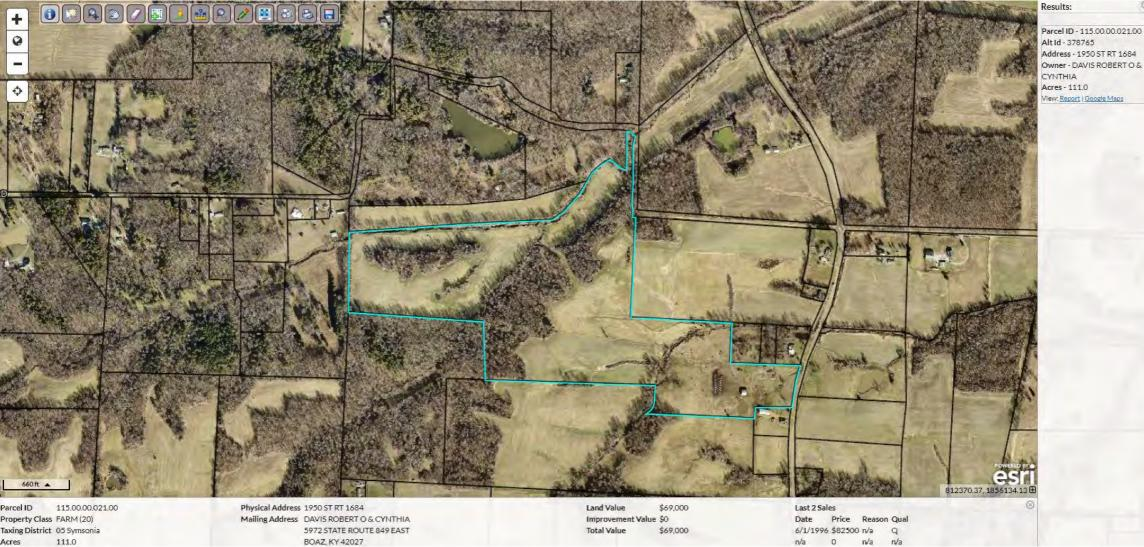
BURGESS MITCHELL D 314 WATKINS RD HICKORY, KY 42051

ROSE NATHANIEL HOUSTON & HALEY BROOKE 1883 STATE RT 1684 BOAZ, KY 42027

GIBSON DAVID B & SHIRLEY 2413 STATE RT 1684 BOAZ, KY 42027

WILKS DAVID & CHRISTOPHER 230 LES LEE RD PADUCAH, KY 42001

LEE RICHARD & JANET FAY & LEE RICHARD T 831 DUFFY RD BOAZ, KY 42027 HARTMAN JEFF & RONDA 491 JT RIVES RD BOAZ, KY 42027







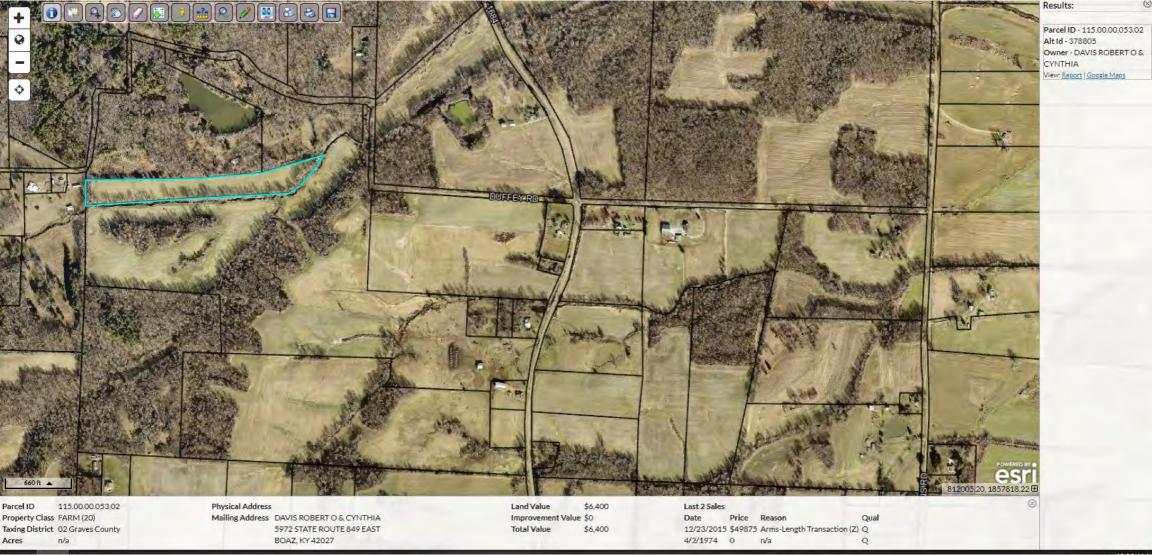








View: Report | Google Maps











Parcel ID - 115.00.00.018.00

Address - 2019 ST RT 1684 Owner - BONEE DAVID & View: Report | Google Maps

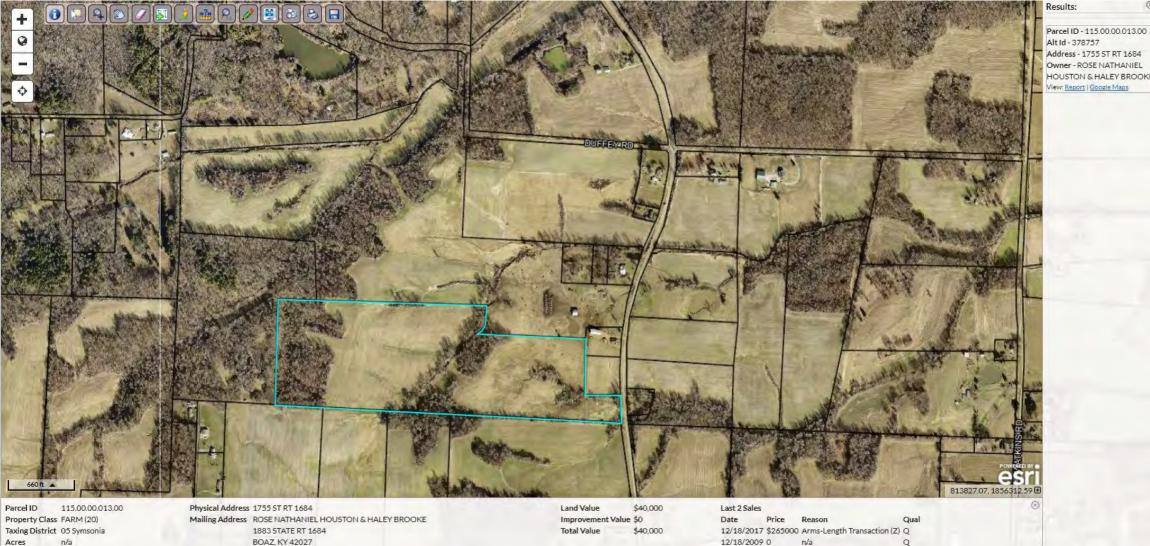




Parcel ID Acres

HICKORY, KY 42051

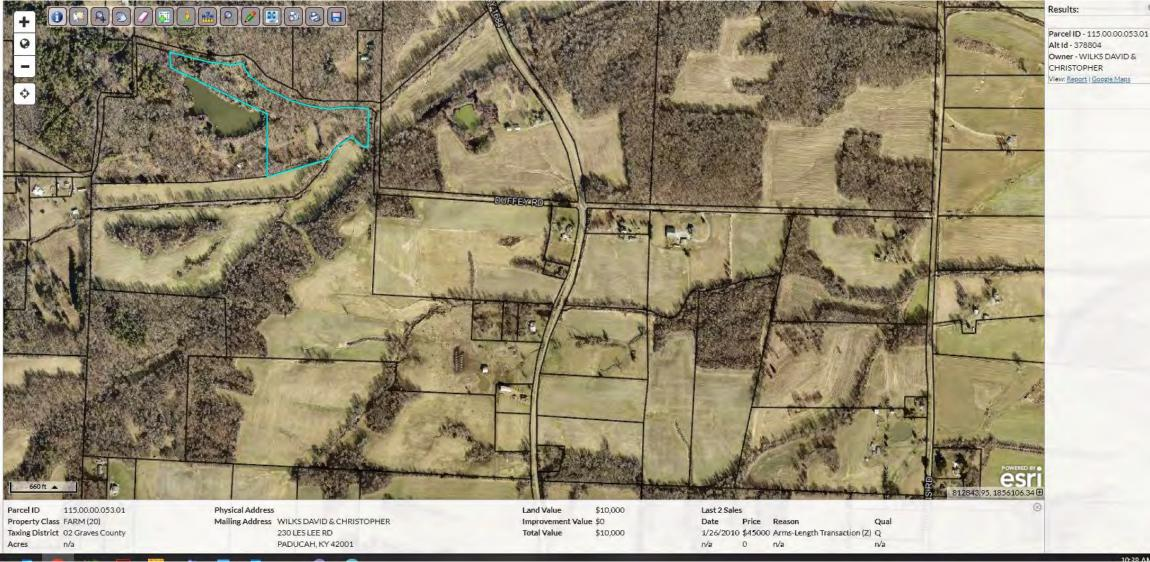
12/1/1995 \$100000 Multiple Properties (K) Q



Address - 1755 ST RT 1684

Owner - ROSE NATHANIEL HOUSTON & HALEY BROOKE View: Report | Google Maps





















SENDER: COMPLETE THIS SECTION	COMPLETE THIS SECTION ON	DELIVERY
 Complete items 1, 2, and 3. Print your name and address on the reverse so that we can return the card to you. Attach this card to the back of the mailpiece, or on the front if space permits. 	A. Signature X. Math Stath B. Received by (Printed Name) Neith Carrett	Agent D Addressee C. Date of Delivery 4/20/24
GARRETT MATTHEW LLOYD 2113 ST RT 1684 BOAZ, KY 42027	D. Is delivery address different from item 17 Yes If YES, enter delivery address below:	
9590 9402 7548 2098 3123 40 2. Article Number (Transfer from service label) 7017 0190 0000 9587 9421	3. Service Type Adult Signature Adult Signature Restricted Delivery Certified Mail Restricted Delivery Collect on Delivery Collect on Delivery red Mail red Mail Restricted Delivery rest Mail	□ Priority Mail Express® □ Registered Mail™ □ Registered Mail Restricted Delivery □ Signature Confirmation™ □ Signature Confirmation Restricted Delivery
PS Form 3811, July 2020 PSN 7530-02-000-9053		Domestic Return Receipt
SENDER: COMPLETE THIS SECTION	COMPLETE THIS SECTION ON L	DELIVERY
Print your name and address on the reverse so that we can return the card to you.	A. Signature	☐ Agent ☐ Addressee
Attach this card to the back of the mailpiece, or on the front if space permits.	B. Received by (Printed Name)	G. Date of Delivery
Article Addressed to:	D. Is delivery address different from	Hom 10 17 Von

WILKS DAVID & CHRISTOPHER 230 LES LEE RD PADUCAH, KY 42001



9590 9402 7548 2098 3242 51

2 Article Number (Transfer from service label) 7021 1970 0000 8657 0953

PS Form 3811, July 2020 PSN 7530-02-000-9053

D. Is delivery address different from item 1? Yes If YES, enter delivery address below:

- 3. Service Type

 Adult Signature Restricted Delivery

 Certified Mail®
 Collect on Delivery
 Collect on Delivery Restricted Delivery
 Insured Mail
 Insured Mail Restricted Delivery
 (over \$500)
- □ Priority Mail Express®
 □ Registered Mail™
 □ Registered Mail Restricted Delivery
 □ Signature Confirmation™

☐ No

- ☐ Signature Confirmation Restricted Delivery

Domestic Return Receipt

1	
SENDER: COMPLETE THIS SECTION	COMPLETE THIS SECTION ON DELIVERY
Complete items 1, 2, and 3. Print your name and address on the reverse so that we can return the card to you. Attach this card to the back of the mailpiece, or on the front if space permits.	A. Signature X
BONEE DAVID & RITA 2019 STATE RT 1684 BOAZ, KY 42027	If YES, enter delivery address below:
9590 9402 7548 2098 3123 57	3. Service Type ☐ Adult Signature ☐ Adult Signature Restricted Delivery ☐ Certified Mail® ☐ Certified Mail Restricted Delivery ☐ Collect on Delivery ☐ Collect on Delivery Restricted Delivery ☐ Collect on Delivery Restricted Delivery ☐ Registered Mail Restricted Delivery ☐ Signature Confirmation ☐ Signature Confirmation ☐ Restricted Delivery
2. Article Number (Transfer from service label) 7017 0190 0000 9587 9414	red Mail
PS Form 3811, July 2020 PSN 7530-02-000-9053	Domestic Return Receipt
ENDER: COMPLETE THIS SECTION	COMPLETE THIS SECTION ON DELIVERY
Complete items 1, 2, and 3. Print your name and address on the reverse	A. Signature
so that we can return the card to you. Attach this card to the back of the mailpiece,	B. Received by (Printed Name) C. Date of Delivery
or on the front if space permits.	D, Is delivery address different from item 1? Yes
DAVIS ROBERT 5972 ST RT 849 BOAZ, KY 42027	If YES, enter delivery address below: ☐ No
DONZ, NT 42027	
9590 9402 7548 2098 3123 71	3. Service Type
Article Number (Transfer from service label) 7017 0190 0000 9587 9445	Collect on Delivery Restricted Delivery Restricted Delivery ured Mail ured Mail Restricted Delivery
S Form 3811, July 2020 PSN 7530-02-000-9053	er \$500) Domestic Return Receipt
SENDER: COMPLETE THIS SECTION	COMPLETE THIS SECTION ON DELIVERY
Complete items 1, 2, and 3.	A. Signature A. Agent Addresse
Print your name and address on the reverse so that we can return the card to you.	B. Received by Printed Name C. Date of Deliver
Attach this card to the back of the mailpiece, or on the front if space permits.	102 Ft 106 hum 4/20/24
Article Addressed to: HOLSHOUSER JEFFERY DAL	If VES enter delivery address below:
& CANDI	
1540 STATE RT 1684	
BOAZ, KY 42027	
9590 9402 7548 2098 3123 64	3. Service Type
2. Article Number (Transfer from service label) 7017 0190 0000 9587 94	ad Mail ad Mail Restricted Delivery \$500)
1021	South Pomestic Return Reco

SENDER: COMPLETE THIS SECTION	COMPLETE THIS SECTION ON DELIVERY
 Complete items 1, 2, and 3. Print your name and address on the reverse so that we can return the card to you. Attach this card to the back of the mailplece, or on the front if space permits. 	A. Signature X Jim Le Agent Addressee B. Rucelved by (Printed Name) C. Date of Delivery
LEE RICHARD & JANET FAY & LEE RICHARD T 831 DUFFY RD BO. 7, KY 42027	D. Is delivery address different from item 1? Yes If YES, enter delivery address below: No
9590 9402 7548 2098 3242 82	3. Service Type □ Adult Signature □ Adult Signature Restricted Delivery □ Certifled Mail® □ Certified Mail Restricted Delivery □ Collect on Delivery □ Collect on Delivery □ Collect on Delivery Restricted Delivery □ Collect on Delivery Restricted Delivery □ Collect on Delivery Restricted Delivery □ Restricted Delivery □ Restricted Delivery
7021 1970 0000 8657 0939	ad Mail ad Mail Restricted Delivery
PS Form 3811, July 2020 PSN 7530-02-000-9053	Domestic Return Receipt
SENDER: COMPLETE THIS SECTION	COMPLETE THIS SECTION ON DELIVERY
Complete items 1, 2, and 3. Print your name and address on the reverse so that we can return the card to you.	A. Signature X Agent Addressee
Attach this card to the back of the mailpiece, or on the front if space permits.	B. Received by (Printed Name) / C. Date of Delivery
GIBSON DAVID B & SHIRLEY 2413 STATE RT 1684 BOAZ, KY 42027	D, /s delivery address different from item 1? Yes If YES, enter delivery address below: No
9590 9402 7548 2098 3242 68	3. Service Type □ Adult Signature □ Adult Signature Restricted Delivery □ Certified Mail® □ Collect on Delivery □ Collect on Delivery
7021 1970 0000 8657 0946	Collect on Delivery Restricted Delivery Mail Mail Restricted Delivery Toron we00) Restricted Delivery
PS Form 3811, July 2020 PSN 7530-02-000-9053	Domestic Return Rece
SENDER: COMPLETE THIS SECTION	COMPLETE THIS SECTION ON DELIVERY
 Complete items 1, 2, and 3. Print your name and address on the reverse so that we can return the card to you. Attach this card to the back of the mailpiece, 	A. Signature X
or on the front if space permits. 1. Article Addressed to:	D. Is delivery address different from item 1? Yes
DAVIS ROBERT O & CYNTHIA 5972 STATE ROUTE 849 EAST BOAZ, KY 42027	If YES, enter delivery address below:
9590 9402 7548 2098 3123 88	3. Service Type Adult Signature Adult Signature Restricted Delivery Certified Mail Restricted Delivery Certified Mail Restricted Delivery Collect on Delivery Collect on Delivery Signature Confirmation
2. Article Number (Transfer from service label) 7017 0190 0000 9587 945	Collect on Delivery Restricted Delivery Restricted Delivery

COMPLETE THIS SECTION ON DELIVERY SENDER: COMPLETE THIS SECTION A. Signature Complete items 1, 2, and 3. ☐ Agent Print your name and address on the reverse Addressee so that we can return the card to you. C. Date of Delivery B. Received by (Printed Name) Attach this card to the back of the mailpiece, 4-31-24 Rose Notherical or on the front if space permits. Is delivery address different from item 1? Yes 10 NO 1. Article Addressed to: If YES, enter delivery address below: ROSE NATHANIEL HOUSTON & HALEY BROOKE 1883 STATE RT 1684 BOAZ, IX 42027 ☐ Priority Mail Express® ☐ Registered Mail[™] ☐ Registered Mail Restricter Delivery ☐ Signature Confirmation[™] 3. Service Type Adult Signature Adult Signature Restricted Delivery Certified Mail® Certified Mail® 9590 9402 7548 2098 3242 37 Signature Confirmation Restricted Delivery ☐ Collect on Delivery ☐ Collect on Delivery Restricted Delivery

ured Mail ured Mail Restricted Delivery

er \$500)

7021 1970 0000 8657 0960 PS Form 3811, July 2020 PSN 7530-02-000-9053

2 Article Number (Transfer from service label)

Domestic Return Receipt

SENDER: COMPLETE THIS SECTION	COMPLETE THIS SECTION ON	DCLIVERY
Complete items 1, 2, and 3. Print your name and address on the reverse so that we can return the carb to you. Attach this card to the back of the mailpiece, or on the front if space permits. Article Addressed to: BURGESS MITCHELL D 314 WATKINS RD HICKORY, KY 42051	A. Signature Received by (Primed Name) C. Date of Sollwery D. Is delivery address different from item 1? If YES, enter delivery address below:	
9590 9402 7548 2098 3242 44 2 Addid Number (Transfer from service lahel) 7021 1970 0000 8657 0977	3. Service Type Adult Signature Certified Mail® Certified Mail® Certified Mail® Collect on Delivery Collect on Delivery Honding Mail Lerd Mail	☐ Priority Mail Express®☐ Registered Mail Restricter ☐ Registered Mail Restricter ☐ Delivery☐ Signature Confirmation™☐ Signature Confirmation ☐ Restricted Delivery

USPS Tracking®

FAQs >

Tracking Number:

Remove X

70211970000086570915

Copy Schedule a Redelivery (https://tools.usps.com/redelivery.htm)

Latest Update

This is a reminder to arrange for redelivery of your item before May 3, 2024 or your item will be returned on May 4, 2024. You may arrange redelivery by using the Schedule a Redelivery feature on this page or may pick up the item at the Post Office indicated on the notice.

Get More Out of USPS Tracking:

USPS Tracking Plus®

Delivery Attempt: Action Needed

Reminder to Schedule Redelivery of your item before May 3, 2024

April 24, 2024

Notice Left (No Authorized Recipient Available)

BOAZ, KY 42027 April 19, 2024, 3:19 pm

See All Tracking History

What Do USPS Tracking Statuses Mean? (https://faq.usps.com/s/article/Where-is-my-package)

Text & Email Updates	~
Schedule Redelivery	~
USPS Tracking Plus®	~

Product Information



See Less 🔨

Track Another Peckage

Enter tracking or barcode numbers

Need More Help?

Contact USPS Tracking support for further assistance.

FAQs

EXHIBIT K COPY OF PROPERTY OWNER NOTIFICATION



PIKE LEGAL GROUP PLLC

1578 Highway 44 East, Unit 6 PO Box 369 Shepherdsville, KY 40165-0369

5nepnerasville, KY 40165-0369 Phone: 502-955-4400

Fax: 502-543-4410

VIA CERTIFIED MAIL

Notice of Proposed Construction of Wireless Communications Facility Site Name: Kaler Mill

Dear Landowner:

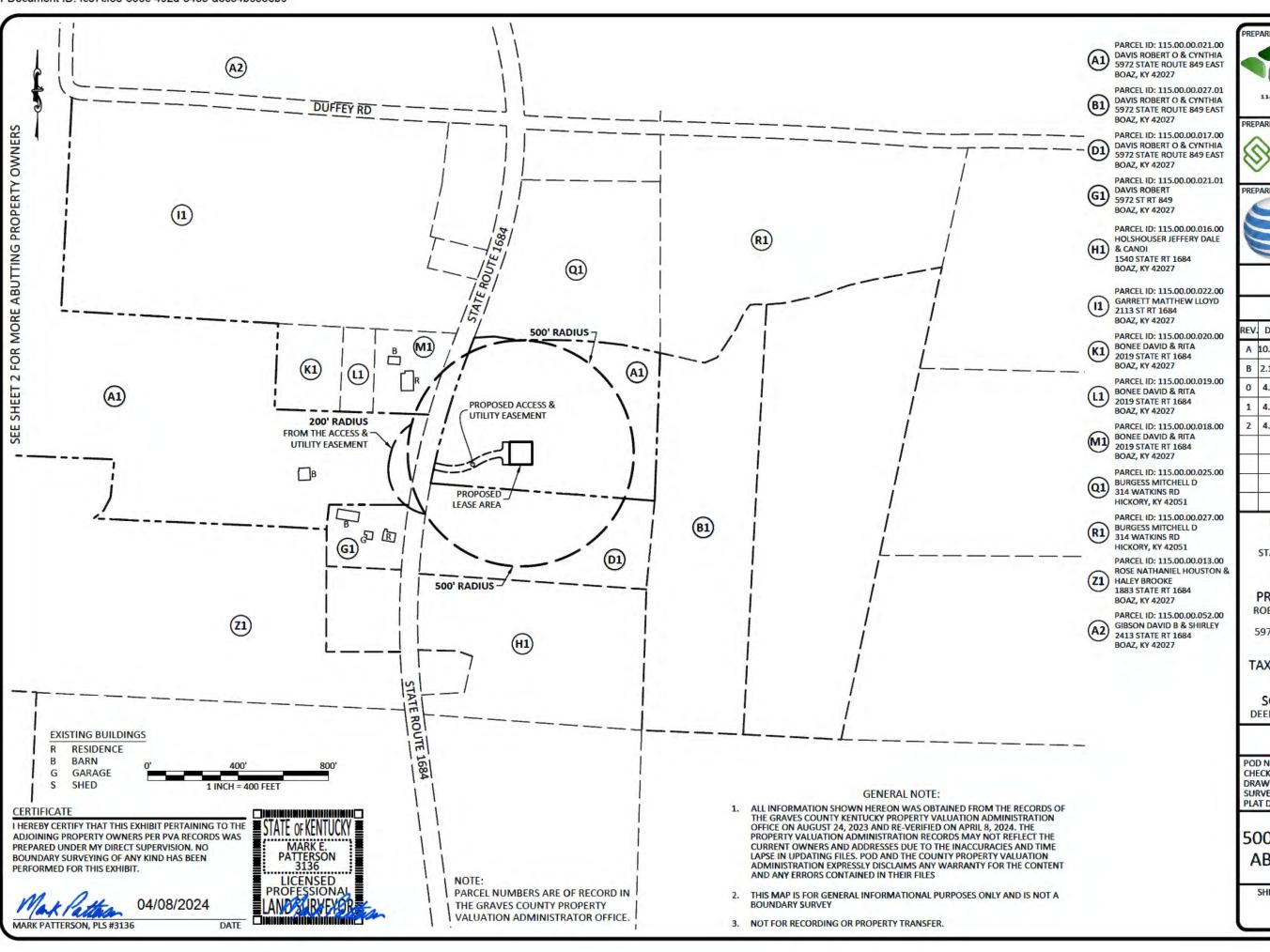
New Cingular Wireless PCS, LLC, a Delaware limited liability company, d/b/a AT&T Mobility is filing an application with the Kentucky Public Service Commission ("PSC") to construct a new wireless communications facility on a site located at 1950 State Route 1684, Boaz, KY 42027 (36° 53' 41.349908" North latitude, 88° 34' 37.685318" West longitude). The proposed facility will include a 190-foot tall tower with a 5-foot tall lightning arrestor attached at the top for a total height of 195 feet, plus related ground facilities. This facility is needed to provide improved service for wireless communications in the area.

This notice is being sent to you because the County Property Valuation Administrator's records indicate that you may own property that is within a 500' radius of the proposed tower site <u>or</u> contiguous to the property on which the tower is to be constructed. You have a right to submit testimony to the PSC, either in writing or to request intervention in the PSC's proceedings on the application. You may contact the PSC for additional information concerning this matter at: Kentucky Public Service Commission, Executive Director, 211 Sower Boulevard, P.O. Box 615, Frankfort, Kentucky 40602. Please refer to docket number 2024-00111 in any correspondence sent in connection with this matter.

We have attached a map showing the site location for the proposed tower. AT&T Mobility's radio frequency engineers assisted in selecting the proposed site for the facility, and they have determined it is the proper location and elevation needed to provide quality service to wireless customers in the area. Please feel free to contact us toll free at (800) 516-4293 if you have any comments or questions about this proposal.

Sincerely, David A. Pike Attorney for Applicant

enclosures



PREPARED BY:

POD

POWER OF DESIGN

11490 BLUEGRASS PARKWAY
LOUISVILLE, KY 40299
502-437-5252

PREPARED FOR:



PREPARED FOR:



REVISIONS

REV.	DATE	DESCRIPTION	
Α	10.30.23	ISSUED FOR REVIEW	
В	2.19.24	OLC COMMENTS	
0	4.3.24	ISSUED FINAL	
1	4.5.24	OLC COMMENTS	
2	4.8.24	OLC COMMENTS	

SITE INFORMATION:

KALER MILL

STATE HIGHWAY - 1684 BOAZ, KY 42027 GRAVES COUNTY

PROPERTY OWNER:

ROBERT O. & CYNTHIA M. DAVIS 5972 STATE ROUTE 849 E BOAZ, KY 42027

TAX PARCEL NUMBER: 115.00.00.021.00

SOURCE OF TITLE: DEED BOOK 361, PAGE 675

> FA NUMBER: 16147975

POD NUMBER: 23-162122
CHECKED BY: MEP
DRAWN BY: DAP
SURVEY DATE: 8.24.23
PLAT DATE: 10.30.23

SHEET TITLE:

500' RADIUS AND ABUTTERS MAP

SHEET NUMBER: (2 pages)

B-2

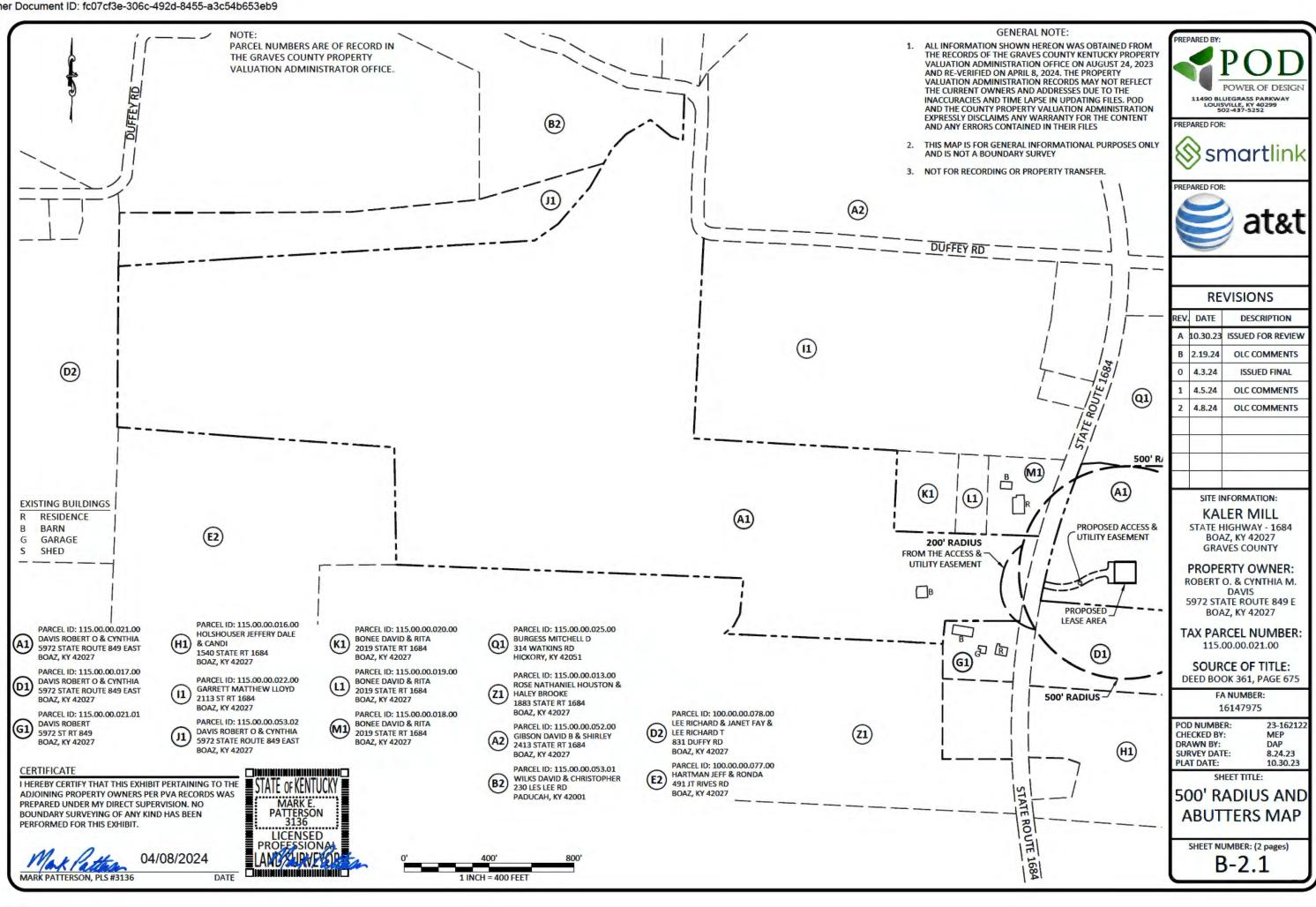


EXHIBIT L COPY OF COUNTY JUDGE/EXECUTIVE NOTICE



PIKE LEGAL GROUP PLLC

1578 Highway 44 East, Unit 6 PO Box 369 Shepherdsville, KY 40165-0369

Phone: 502-955-4400

Fax: 502-543-4410

VIA CERTIFIED MAIL

Jesse Perry County Judge Executive 1102 Paris Road Suite 2 Mayfield, KY 42066

RE: Notice of Proposal to Construct Wireless Communications Facility

Kentucky Public Service Commission Docket No. 2024-00111

Site Name: Kaler Mill


Dear Judge/Executive:

New Cingular Wireless PCS, LLC, a Delaware limited liability company, d/b/a AT&T Mobility is filing an application with the Kentucky Public Service Commission ("PSC") to construct a new wireless communications facility on a site located at 1950 State Route 1684, Boaz, KY 42027 (36° 53' 41.349908" North latitude, 88° 34' 37.685318" West longitude). The proposed facility will include a 190-foot tall tower with a 5-foot tall lightning arrestor attached at the top for a total height of 195 feet, plus related ground facilities. This facility is needed to provide improved service for wireless communications in the area.

You have a right to submit comments to the PSC or to request intervention in the PSC's proceedings on the application. You may contact the PSC at: Executive Director, Public Service Commission, 211 Sower Boulevard, P.O. Box 615, Frankfort, Kentucky 40602. Please refer to docket number 2024-00111 in any correspondence sent in connection with this matter.

We have attached a map showing the site location for the proposed tower. AT&T Mobility's radio frequency engineers assisted in selecting the proposed site for the facility, and they have determined it is the proper location and elevation needed to provide quality service to wireless customers in the area. Please feel free to contact us toll free at (800) 516-4293 if you have any comments or questions about this proposal.

Sincerely, David A. Pike Attorney for Applicant enclosures



PREPARED BY:

POD

POWER OF DESIGN

11490 BLUEGRASS PARKWAY
LOUISVILLE, KY 40299
502-437-5252

PREPARED FOR:



PREPARED FOR:



REVISIONS

REV.	DATE	DESCRIPTION	
Α	10.30.23	ISSUED FOR REVIEW	
В	2.19.24	OLC COMMENTS	
0	4.3.24	ISSUED FINAL	
1	4.5.24	OLC COMMENTS	
2	4.8.24	OLC COMMENTS	

SITE INFORMATION:

KALER MILL

STATE HIGHWAY - 1684 BOAZ, KY 42027 GRAVES COUNTY

PROPERTY OWNER:

ROBERT O. & CYNTHIA M. DAVIS 5972 STATE ROUTE 849 E BOAZ, KY 42027

TAX PARCEL NUMBER: 115.00.00.021.00

SOURCE OF TITLE: DEED BOOK 361, PAGE 675

> FA NUMBER: 16147975

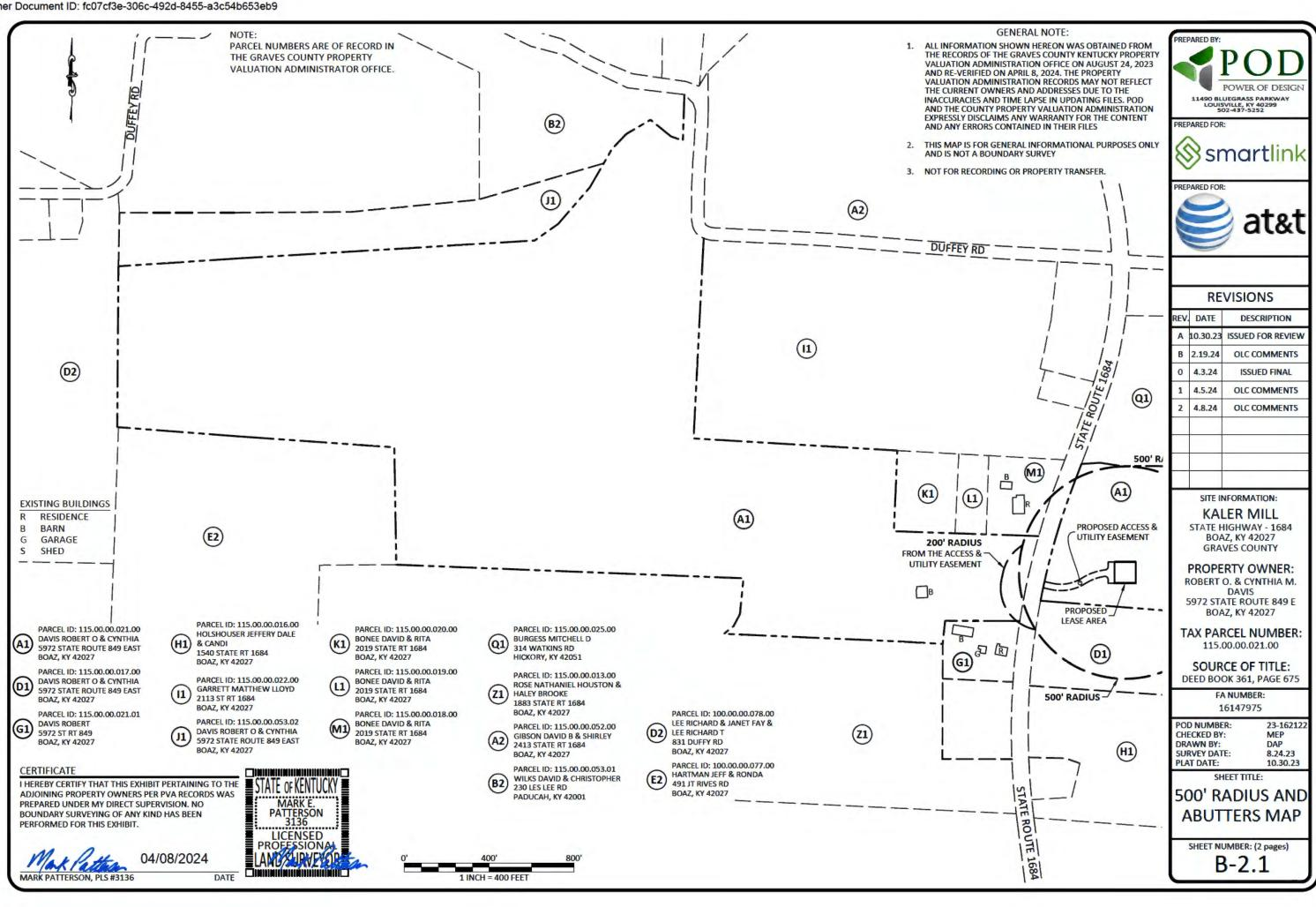
POD NUMBER: 23-162122
CHECKED BY: MEP
DRAWN BY: DAP
SURVEY DATE: 8.24.23
PLAT DATE: 10.30.23

SHEET TITLE:

500' RADIUS AND ABUTTERS MAP

SHEET NUMBER: (2 pages)

B-2



U.S. Postal Service CERTIFIED MAIL® RECEIPT Domestic Mail Only 1 Certified Mail Fee S Extra Services & Fees (check box, add fee as appropriate Return Receipt (electronic) Certified Mail Restricted Delivery Adult Signature Required Adult Signature Restricted Delivery \$ 1 Postage Jesse Perry 7 County Judge Executive Total Po Sent To 101 East South Street 7017 Street at Mayfield, KY 42066 City, Sta. PS Form 3800, April 2015 PSN 7530-02-000-9047 See Reverse for Instructions



1578 Highway 44 East, Suite 6 P.O. Box 369 Shepherdsville, KY 40165-0369

CERTIFIED MAIL®



7017 0190 0000 9587 9469



Jesse Perry County Judge Executive 101 East South Street Mayfield, KY 42066



4/34

WIXIE 402 FE & 6064/22/24

RETURN TO SERVER
BOT DELIVERMENT AS ASDRESSED

TE BE! ABJESBERGED

48165B38989 *8578-91989-17-85 hillinghimmillinghimmillinghimmil

ITT

4206665259346 900

U.S. Postal Service™ CERTIFIED MAIL® RECEIPT

Domestic Mail Only 20.0 For delivery information, visit our website at www.usps.com*. ~ 958 Certified Mail Fee ENE HERDSVILLE Extra Services & Fees (check box.

Return Receipt (hardcopy) 0000 Return Receipt (electronic) Certified Mail Restricted Deliv
Adult Signature Required 0190 Tot Jesse Perry County Judge Executive 7017 1102 Paris Road Suite 2 40165 Mayfield, KY 42066 City. PS Form 3800, April 2015 PSN 7530-02-000-0047, See Reverse for Instructions

USPS Tracking[®]

FAQs >

Remove X

Tracking Number:

70170190000095877526

Copy Add to Informed Delivery (https://informeddelivery.usps.com/)

Latest Update

Your item was delivered to an individual at the address at 12:51 pm on April 29, 2024 in MAYFIELD, KY 42066.

Get More Out of USPS Tracking:

USPS Tracking Plus®

Delivered

Delivered, Left with Individual

MAYFIELD, KY 42066 April 29, 2024, 12:51 pm

See All Tracking History

What Do USPS Tracking Statuses Mean? (https://faq.usps.com/s/article/Where-is-my-package)

Text & Email Updates	~
USPS Tracking Plus®	~
Product Information	~

See Less ^

Track Another Package

Enter tracking or barcode numbers

Need More Help?

Contact USPS Tracking support for further assistance.

FAQs

EXHIBIT M COPY OF POSTED NOTICES AND NEWSPAPER NOTICE ADVERTISEMENT

SITE NAME: KALER MILL NOTICE SIGNS

The signs are at least (2) feet by four (4) feet in size, of durable material, with the text printed in black letters at least one (1) inch in height against a white background, except for the word "**tower**," which is at least four (4) inches in height.

New Cingular Wireless PCS, LLC, a Delaware limited liability company, d/b/a AT&T Mobility proposes to construct a telecommunications **tower** on this site. If you have questions, please contact Pike Legal Group, PLLC, P.O. Box 369, Shepherdsville, KY 40165; telephone: (800) 516-4293, or the Executive Director, Public Service Commission, 211 Sower Boulevard, PO Box 615, Frankfort, Kentucky 40602. Please refer to docket number 2024-00111 in your correspondence.

New Cingular Wireless PCS, LLC, a Delaware limited liability company, d/b/a AT&T Mobility proposes to construct a telecommunications **tower** near this site. If you have questions, please contact Pike Legal Group, PLLC, P.O. Box 369, Shepherdsville, KY 40165; telephone: (800) 516-4293, or the Executive Director, Public Service Commission, 211 Sower Boulevard, PO Box 615, Frankfort, Kentucky 40602. Please refer to docket number 2024-00111 in your correspondence.



PIKE LEGAL GROUP PLLC

1578 Highway 44 East, Unit 6
PO Box 369

Shepherdsville, KY 40165-0369

Phone: 502-955-4400 Fax: 502-543-4410

Telephone: (270) 442-7389

Email: sbrennan@timesleader.net

Mayfield Graves Guardian c/o Kentucky Publishing Inc. 1540 McCracken Blvd. Paducah, KY 42001

RE: Legal Notice Advertisement

Site Name: Kaler Mill

Dear Advertising Department:

Please publish the following legal notice advertisement in the next edition of *Mayfield Graves Guardian*:

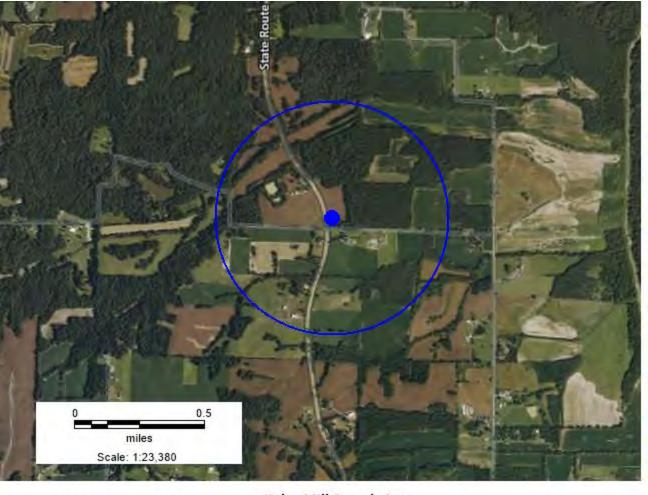
NOTICE

New Cingular Wireless PCS, LLC, a Delaware limited liability company, d/b/a AT&T Mobility has filed an application with the Kentucky Public Service Commission ("PSC") to construct a new wireless communications facility on a site located at 1950 State Route 1684, Boaz, KY 42027 (36° 53' 41.349908" North latitude, 88° 34' 37.685318" West longitude). You may contact the PSC for additional information concerning this matter at: Kentucky Public Service Commission, Executive Director, 211 Sower Boulevard, P.O. Box 615, Frankfort, Kentucky 40602. Please refer to docket number 2024-00111 in any correspondence sent in connection with this matter.

After this advertisement has been published, please forward a tearsheet copy, affidavit of publication, and invoice to Pike Legal Group, PLLC, P. O. Box 369, Shepherdsville, KY 40165. Please call me at (800) 516-4293 if you have any questions. Thank you for your assistance.

Sincerely, Chris Shouse Pike Legal Group, PLLC

EXHIBIT N COPY OF RADIO FREQUENCY DESIGN SEARCH AREA



Lat: 36.899446 Long: -88.577071 Radius: .45 miles

Kaler Mill Search Area