

VERIFICATION

STATE OF OHIO)
) SS:
COUNTY OF HAMILTON)

The undersigned, John Hurd, Director of Stakeholder Engagement, being duly sworn, deposes and says that he has personal knowledge of the matters set forth in the foregoing data responses and that are true and correct to the best of his knowledge, information and belief.



John Hurd Affiant

Subscribed and sworn to before me by John Hurd on this 17th day of April,
2023.



NOTARY PUBLIC

My Commission Expires: July 8, 2027



EMILIE SUNDERMAN
Notary Public
State of Ohio
My Comm. Expires
July 8, 2027

KyPSC Case No. 2022-00364
TABLE OF CONTENTS

<u>DATA REQUEST</u>	<u>WITNESS</u>	<u>TAB NO.</u>
STAFF-DR-01-001	John Hurd	1
STAFF-DR-01-002	John Hurd	2

**Duke Energy Kentucky
2022-00364
STAFF First Set of Data Requests
Date Received: April 6, 2023**

STAFF-DR-01-001

REQUEST:

Provide a detailed map, including parcel numbers, of the proposed transmission line route, including 100 feet from the centerline on both sides.

RESPONSE:

Please see STAFF-DR-01-001 Attachment for a detailed map of the proposed transmission line route along the new line and rebuild sections, which includes 100 feet from the centerline on both sides, and parcels with unique IDs that correspond to the Duke ID(s) column found in STAFF-DR-01-002 Attachments 1 and 2.

PERSON RESPONSIBLE: John K. Hurd



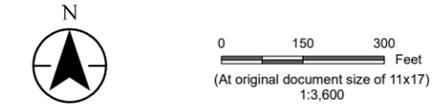
Figure No.
1

Title
Hebron to Oakbrook New Line Preferred Route

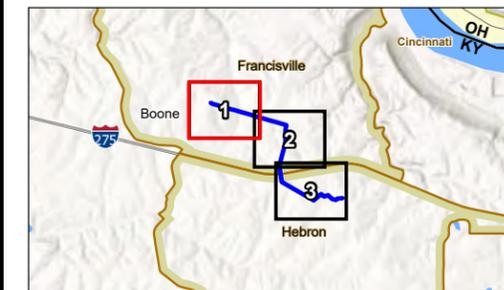
Client/Project
 Duke Energy Kentucky 193708666
 Hebron to Oakbrook 138 kV Transmission Line Project

Project Location
 Boone Co., Kentucky

Prepared by PM on 2023-04-13
 TR by BT on 2021-11-09
 IR by TR on 2022-09-08



- Legend
- Duke-owned Existing Substation
 - Duke-owned Existing 69 kV Transmission Line
 - Duke-owned Existing 138 kV Transmission Line
 - Foreign Owned Existing Transmission Line
 - Hebron to Oakbrook Preferred Route Centerline
 - Proposed ROW
 - Preferred Route Centerline 100ft Buffer
 - Parcels within 100 feet of Centerline
 - Parcels Included on CPCN Mailing List
 - Parcel Boundary



Notes

1. Coordinate System: NAD 1983 StatePlane Kentucky North FIPS 1601 Feet
2. Data Sources: Stantec, Duke, USGS, NADS, PennWell, OSM, USFWS
3. Background: Esri World Imagery



V:\1937\Active\193708666\03_data\gis_cad\gis\mxd\CPCN\193708666_Hebron_to_Oakbrook_CPCN.aprx - Revised: 2023-04-13 By: jmm/klk
 Disclaimer: This document has been prepared based on information provided by others as cited in the Notes section. Stantec has not verified the accuracy and/or completeness of this information and shall not be responsible for any errors or omissions which may be incorporated herein as a result. Stantec assumes no responsibility for data supplied in electronic format, and the recipient accepts full responsibility for verifying the accuracy and completeness of the data.

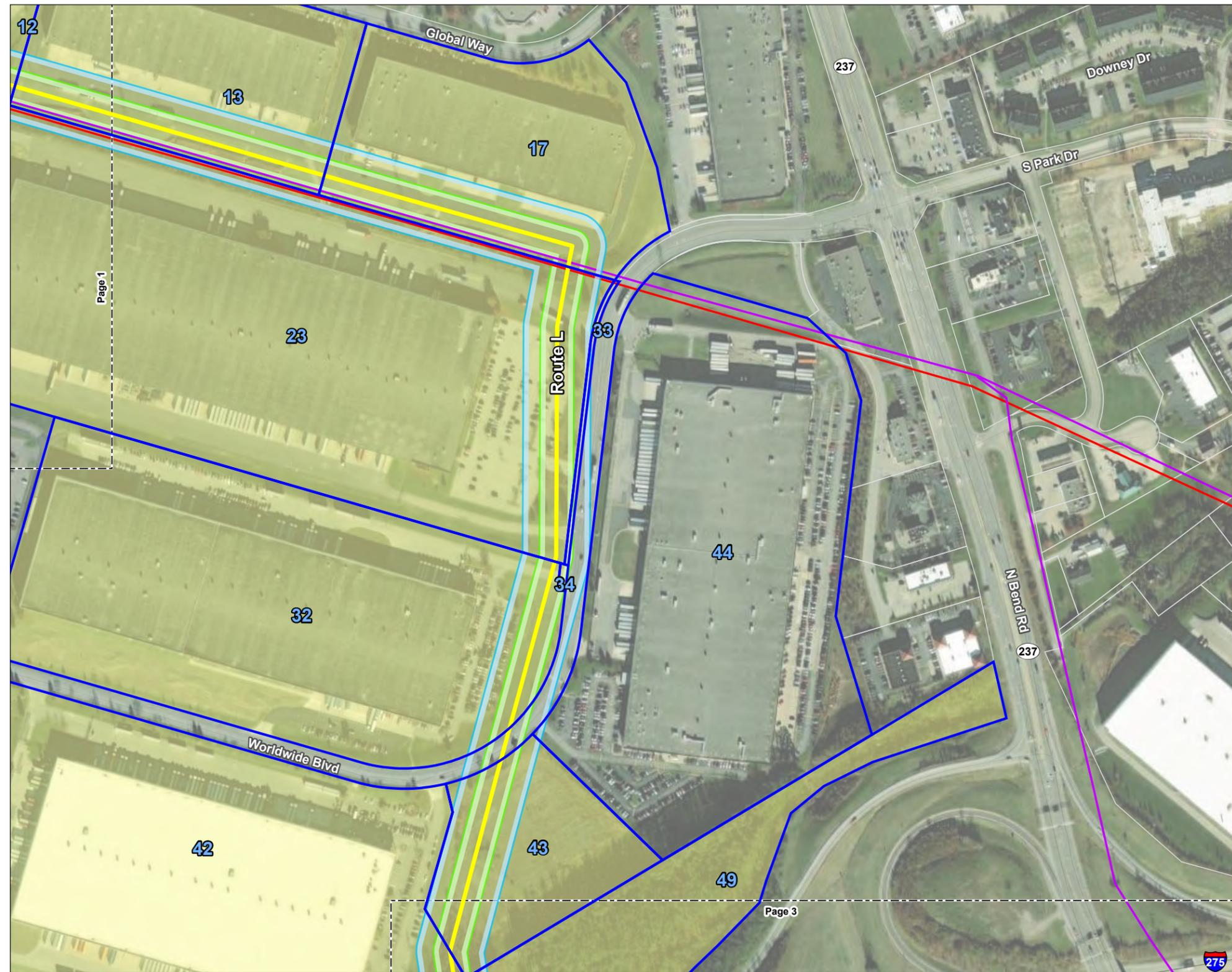
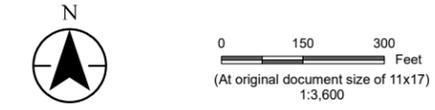


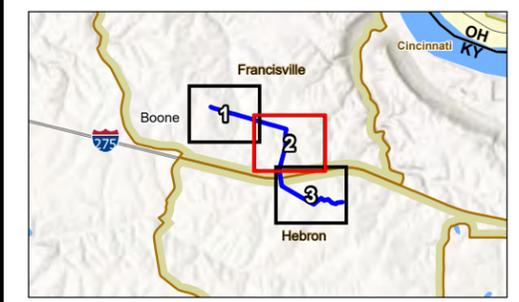
Figure No.
1
 Title
Hebron to Oakbrook New Line Preferred Route

Client/Project
 Duke Energy Kentucky 193708666
 Hebron to Oakbrook 138 kV Transmission Line Project

Project Location
 Boone Co., Kentucky
 Prepared by PM on 2023-04-13
 TR by BT on 2021-11-09
 IR by TR on 2022-09-08



- Legend
- Duke-owned Existing Substation
 - Duke-owned Existing 69 kV Transmission Line
 - Duke-owned Existing 138 kV Transmission Line
 - Foreign Owned Existing Transmission Line
 - Hebron to Oakbrook Preferred Route Centerline
 - Proposed ROW
 - Preferred Route Centerline 100ft Buffer
 - Parcels within 100 feet of Centerline
 - Parcels Included on CPCN Mailing List
 - Parcel Boundary



Notes
 1. Coordinate System: NAD 1983 StatePlane Kentucky North FIPS 1601 Feet
 2. Data Sources: Stantec, Duke, USGS, NADS, PennWell, OSM, USFWS
 3. Background: Esri World Imagery



V:\1937\Active\193708666\03_data\gis_cad\gis\mxd\CPCN\193708666_Hebron_to_Oakbrook_CPCN.aprx - Revised: 2023-04-13 By: jmmake
 V:\1937\Active\193708666\03_data\gis_cad\gis\mxd\CPCN\193708666_Hebron_to_Oakbrook_CPCN.aprx - Revised: 2023-04-13 By: jmmake

Disclaimer: This document has been prepared based on information provided by others as cited in the Notes section. Stantec has not verified the accuracy and/or completeness of this information and shall not be responsible for any errors or omissions which may be incorporated herein as a result. Stantec assumes no responsibility for data supplied in electronic format, and the recipient accepts full responsibility for verifying the accuracy and completeness of the data.

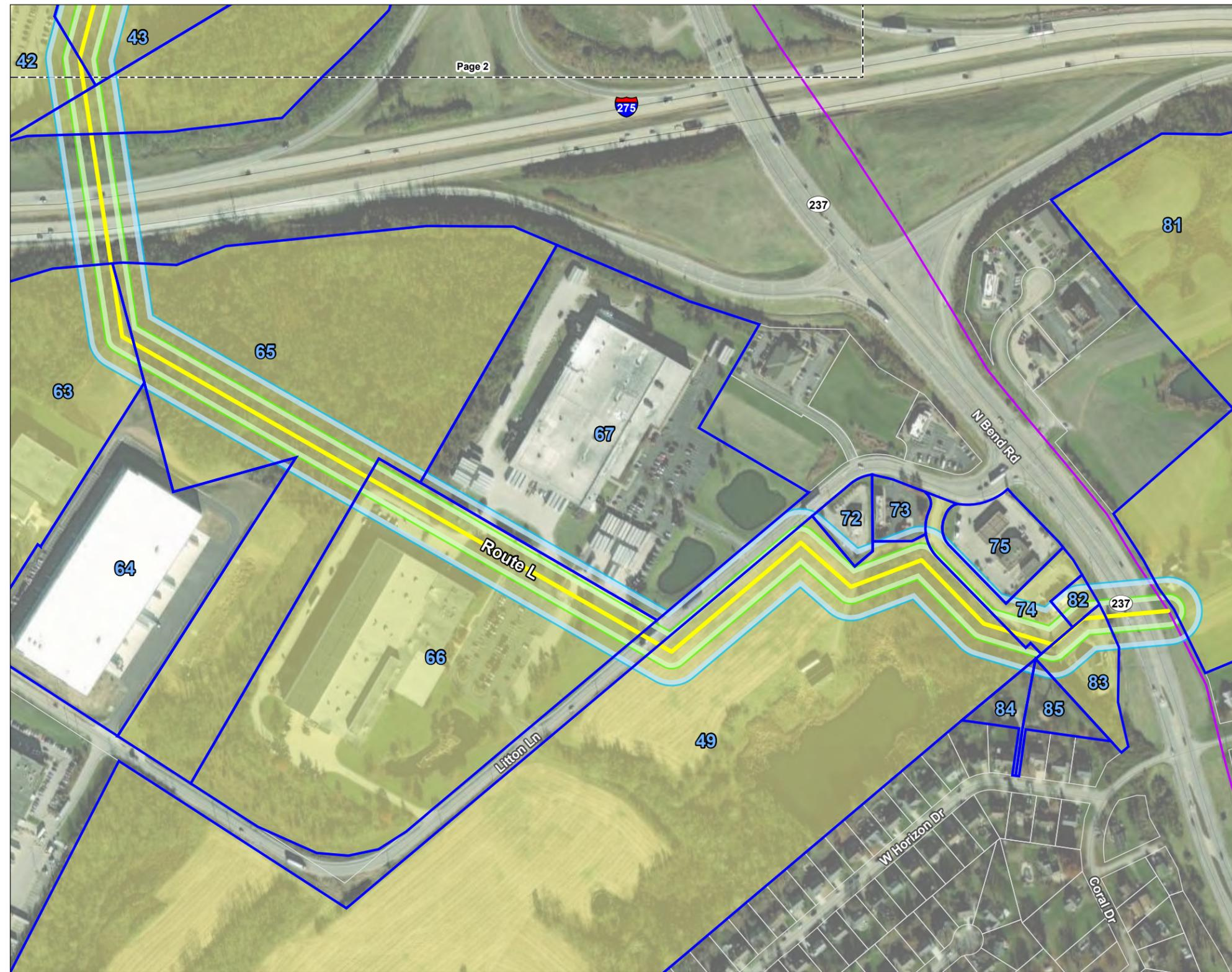


Figure No.
1

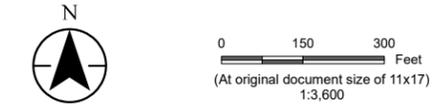
Title
Hebron to Oakbrook New Line Preferred Route

Client/Project
 Duke Energy Kentucky
 Hebron to Oakbrook 138 kV Transmission Line Project

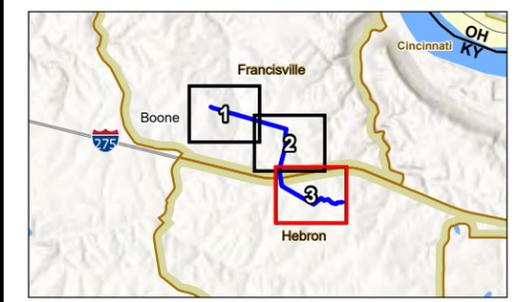
Project Location
 Boone Co., Kentucky

193708666

Prepared by PM on 2023-04-13
 TR by BT on 2021-11-09
 IR by TR on 2022-09-08



- Legend
- Duke-owned Existing Substation
 - Duke-owned Existing 69 kV Transmission Line
 - Duke-owned Existing 138 kV Transmission Line
 - Foreign Owned Existing Transmission Line
 - Hebron to Oakbrook Preferred Route Centerline
 - Proposed ROW
 - Preferred Route Centerline 100ft Buffer
 - Parcels within 100 feet of Centerline
 - Parcels Included on CPCN Mailing List
 - Parcel Boundary



Notes

1. Coordinate System: NAD 1983 StatePlane Kentucky North FIPS 1601 Feet
2. Data Sources: Stantec, Duke, USGS, NADS, PennWell, OSM, USFWS
3. Background: Esri World Imagery



V:\11837\Active\193708666\03_data\gis_cad\gis\mxd\CPCN\193708666_Hebron_to_Oakbrook_CPCN.aprx - Revised: 2023-04-13 By: jmm/klk

Disclaimer: This document has been prepared based on information provided by others as cited in the Notes section. Stantec has not verified the accuracy and/or completeness of this information and shall not be responsible for any errors or omissions which may be incorporated herein as a result. Stantec assumes no responsibility for data supplied in electronic format, and the recipient accepts full responsibility for verifying the accuracy and completeness of the data.

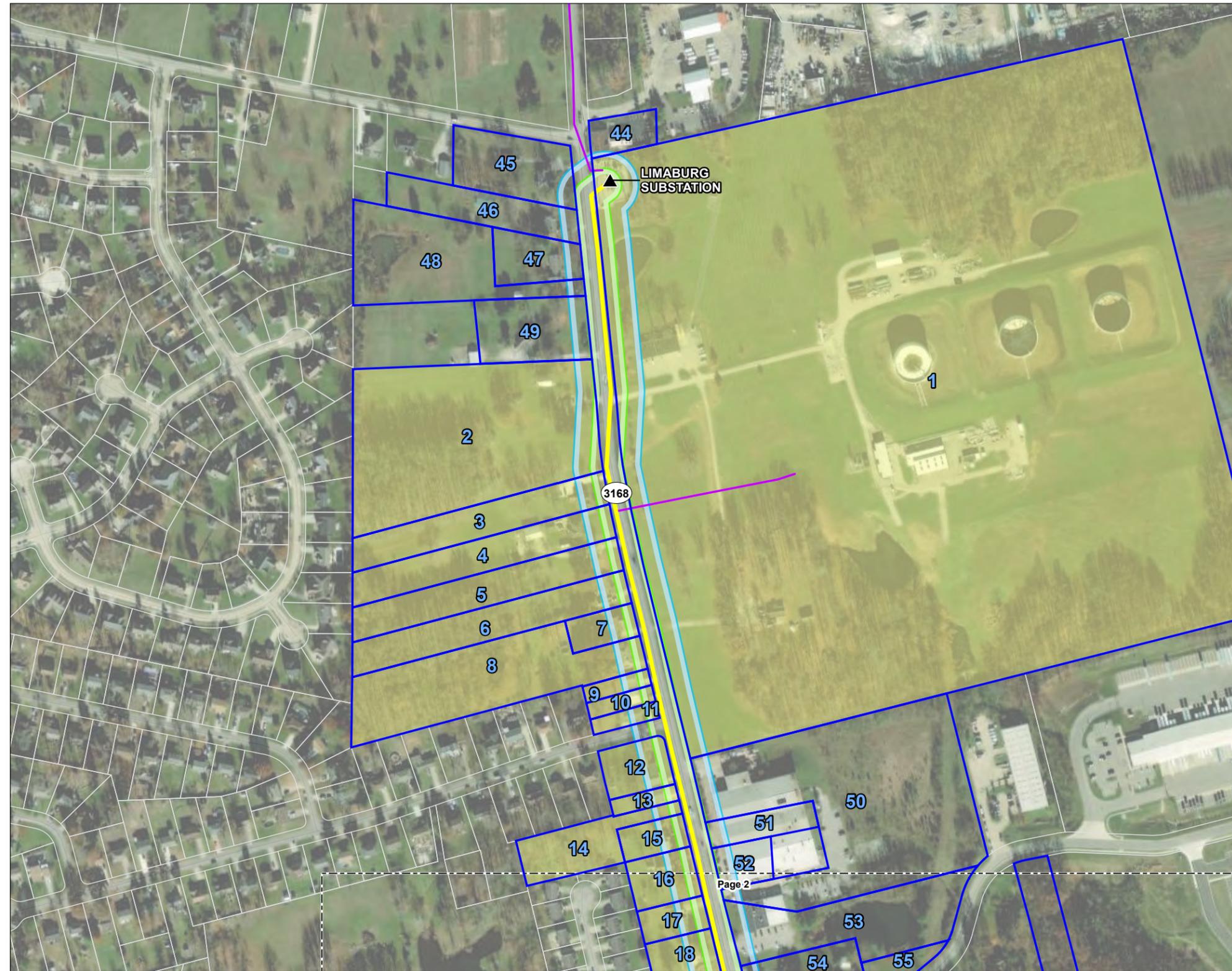


Figure No.

2

Title

Hebron to Oakbrook Rebuild Section

Client/Project
 Duke Energy Kentucky
 Hebron to Oakbrook 138 kV Transmission Line Project

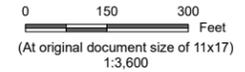
193708666

Project Location
 Boone Co., Kentucky

Prepared by PM on 2023-04-13

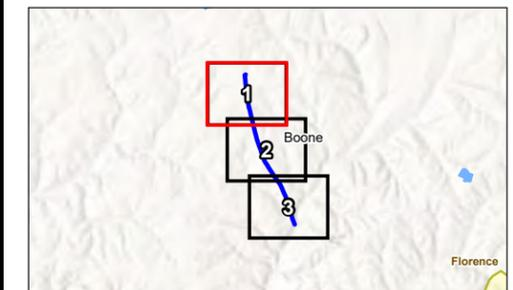
TR by BT on 2021-11-09

IR by TR on 2022-09-08



Legend

- Duke-owned Existing Substation
- Duke-owned Existing 69 kV Transmission Line
- Duke-owned Existing 138 kV Transmission Line
- Rebuild Section Centerline
- 100-foot ROW
- Rebuild Section Centerline 100ft Buffer
- Parcels within 100 feet of Rebuild Centerline
- Parcels Included on CPCN Mailing List
- Parcel Boundary



Notes

1. Coordinate System: NAD 1983 StatePlane Kentucky North FIPS 1601 Feet
2. Data Sources: Stantec, Duke, USGS, NADS, PennWell, OSM, EKPC
3. Background: Esri World Imagery



V:\11837\Active\193708666\03_data\gis_cad\gis\mxd\CPCN\193708666_Hebron_to_Oakbrook_CPCN.aprx - Revised: 2023-04-13 By: jmm/klk
 Disclaimer: This document has been prepared based on information provided by others as cited in the Notes section. Stantec has not verified the accuracy and/or completeness of this information and shall not be responsible for any errors or omissions which may be incorporated herein as a result. Stantec assumes no responsibility for data supplied in electronic format, and the recipient accepts full responsibility for verifying the accuracy and completeness of the data.

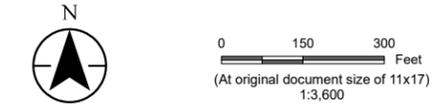


Figure No.
2
 Title
Hebron to Oakbrook Rebuild Section

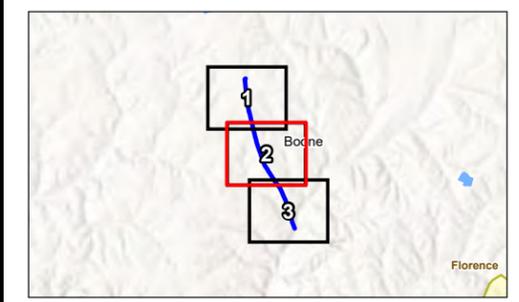
Client/Project
 Duke Energy Kentucky 193708666
 Hebron to Oakbrook 138 kV Transmission Line Project

Project Location
 Boone Co., Kentucky

Prepared by PM on 2023-04-13
 TR by BT on 2021-11-09
 IR by TR on 2022-09-08



- Legend
- Duke-owned Existing Substation
 - Duke-owned Existing 69 kV Transmission Line
 - Duke-owned Existing 138 kV Transmission Line
 - Rebuild Section Centerline
 - 100-foot ROW
 - Rebuild Section Centerline 100ft Buffer
 - Parcels within 100 feet of Rebuild Centerline
 - Parcels Included on CPCN Mailing List
 - Parcel Boundary



- Notes
1. Coordinate System: NAD 1983 StatePlane Kentucky North FIPS 1601 Feet
 2. Data Sources: Stantec, Duke, USGS, NADS, PennWell, OSM, EKPC
 3. Background: Esri World Imagery



V:\1937\Active\193708666\03_data\gis_cad\gis\mxd\CPCN\193708666_Hebron_to_Oakbrook_CPCN.aprx - Revised: 2023-04-13 By: jmm/klk
 Disclaimer: This document has been prepared based on information provided by others as cited in the Notes section. Stantec has not verified the accuracy and/or completeness of this information and shall not be responsible for any errors or omissions which may be incorporated herein as a result. Stantec assumes no responsibility for data supplied in electronic format, and the recipient accepts full responsibility for verifying the accuracy and completeness of the data.



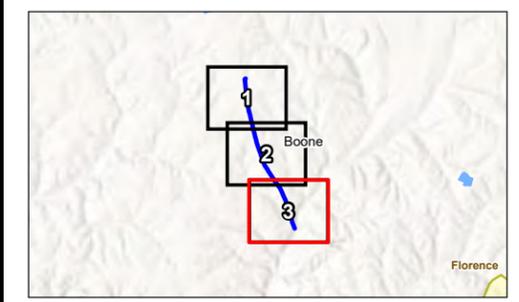
Figure No.
2
 Title
Hebron to Oakbrook Rebuild Section

Client/Project
 Duke Energy Kentucky
 Hebron to Oakbrook 138 kV Transmission Line Project

Project Location
 Boone Co., Kentucky

Prepared by PM on 2023-04-13
 TR by BT on 2021-11-09
 IR by TR on 2022-09-08

- Legend
- ▲ Duke-owned Existing Substation
 - Duke-owned Existing 69 kV Transmission Line
 - Duke-owned Existing 138 kV Transmission Line
 - Rebuild Section Centerline
 - 100-foot ROW
 - Rebuild Section Centerline 100ft Buffer
 - Parcels within 100 feet of Rebuild Centerline
 - Parcels Included on CPCN Mailing List
 - Parcel Boundary



Notes

1. Coordinate System: NAD 1983 StatePlane Kentucky North FIPS 1601 Feet
2. Data Sources: Stantec, Duke, USGS, NADS, PennWell, OSM, EKPC
3. Background: Esri World Imagery



V:\11837\Active\193708666\03_data\gis_cad\gis\mxd\CPCN\193708666_Hebron_to_Oakbrook_CPCN.aprx - Revised: 2023-04-13 By: jmm/klk

Disclaimer: This document has been prepared based on information provided by others as cited in the Notes section. Stantec has not verified the accuracy and/or completeness of this information and shall not be responsible for any errors or omissions which may be incorporated herein as a result. Stantec assumes no responsibility for data supplied in electronic format, and the recipient accepts full responsibility for verifying the accuracy and completeness of the data.

Duke Energy Kentucky
2022-00364
STAFF First Set of Data Requests
Date Received: April 6, 2023

STAFF-DR-01-002

REQUEST:

Provide a table corresponding to the map provided in response to Item 1, that includes the property owners' names and the corresponding parcel numbers, include a notation as to whether the property owner was served with notice of the project.

RESPONSE:

Please see STAFF-DR-01-002 Attachments 1 and 2 for detailed tables of parcels within 100 feet of the proposed transmission line route along the new line and rebuild sections, which includes parcel IDs, unique IDs, and Duke ID(s) that correspond to the parcel labels in STAFF-DR-01-001 Attachment's maps and a column marking which parcels were served with a notice of the project.

PERSON RESPONSIBLE: John K. Hurd

List of Parcels within 100 ft. of Centerline for New Line Preferred Route

Parcel PIN(s)	Parcel Address(es)	Mailing Owner	Mail Address	Mail City	Mail State	Mail Zip	Duke ID(s)	CPCN Notified
035.00-00-051.00	2123 GRAVES RD	FARM MEMORIES LLC	2093 GRAVES RD	HEBRON	KY	41048	1	X
035.00-00-051.04	2131 GRAVES RD	EAST KENTUCKY POWER COOPERATIVE INC	4775 LEXINGTON RD	WINCHESTER	KY	40391	4	X
035.00-00-051.02	2139 GRAVES RD	DUKE ENERGY KENTUCKY INC	400 S TRYON ST	CHARLOTTE	NC	28285	5	X
035.00-00-052.00	2807 GRAVES RD	SUGAR CAMP PARTNERSHIP	2272 WILLIAMS RD	HEBRON	KY	41048	8	X
035.00-10-007.00	2305-2335 GLOBAL WAY	DCT PARK WEST LLC IDI SERVICES GROUP	1800 WAZEE ST	DENVER	CO	80202	12	X
035.00-10-012.01	1770-1800 WORLDWIDE BLVD	I&G DIRECT REAL ESTATE 33D LP	270 PARK AVE	NEW YORK	NY	10017	21	X
035.00-10-012.02	1596-1600 WORLDWIDE BLVD	DCT/SPF PARK WEST LLC	1800 WAZEE ST	DENVER	CO	80202	22	X
035.00-10-009.00	1100 WORLDWIDE BLVD	I&G DIRECT REAL ESTATE 34 LP	270 PARK AVE	NEW YORK	NY	10017	23	X
035.00-10-009.01		TRANSPORTATION CABINET DEPT OF HIGH	200 MERO ST	FRANKFORT	KY	40622	33	X
035.00-10-010.01		COMMONWEALTH OF KENTUCKY TRANSPORTAT	200 MERO ST	FRANKFORT	KY	40622	34	X
036.00-00-057.00		MCGLASSON MELVIN R LIVING TRUST	1856 PERRY LN	BURLINGTON	KY	41005	49	X
036.00-09-001.02	2300 LITTON LN	ACW PARTNERS LLC	3814 WEST ST STE 100	CINCINNATI	OH	45227	63	X
036.00-09-001.03	2270 LITTON LN	BCI IV HEBRON LC LLC	518 17TH ST 17TH FLOOR STE 750	DENVER	CO	80202	64	
036.00-09-004.00	2100 LITTON LN	SOUTHERN HEARTH REAL ESTATE LLC	4760 PADDOCK RD	CINCINNATI	OH	45229	67	
036.00-00-057.11	2095 LITTON LN	BOOM INC	5623 FAIRFIELD RD	COLUMBIA	SC	29203	72	
036.00-00-057.04	2085 LITTON LN	WAFFLE HOUSE INC	PO BOX 6450	NORCROSS	GA	30091	73	
036.00-00-057.03	2075-2077 LITTON LN	SPEEDWAY LLC	539 S MAIN ST	FINDLAY	OH	45840	75	
047.00-00-005.00	2538 NORTH BEND RD	MCGLASSON MELVIN	2580 NORTH BEND RD	HEBRON	KY	41048	81	X
036.00-00-058.00	2575 NORTH BEND RD	HEBRON LAND COMPANY LLC	45 FAIRFIELD AVE SUITE 200	BELLEVUE	WA	41073	83	X
036.00-05-005.00	2032 WEST HORIZON DR	FOOTE LENORA T	2032 W HORIZON DR	HEBRON	KY	41048	84	
036.00-05-004.00	2030 WEST HORIZON DR	HESS CHRISTOPHER W & AMANDA L	2030 W HORIZON DR	HEBRON	KY	41048	85	
035.00-10-004.00	2205-2255 GLOBAL WAY						13	X
035.00-10-003.00	2055-2095 GLOBAL WAY						17	X
035.00-10-010.00	1200 WORLDWIDE BLVD						32	X
035.00-10-014.00	1405 WORLDWIDE BLVD	TREEVIEW INDUSTRIAL LLC	1600 JOHN F KENNEDY BLVD SUITE 1010	PHILADELPHIA	PA	19103	42	X
035.00-10-008.00	1151-1155 WORLDWIDE BLVD						44	
035.00-00-044.02		IPT PARK WEST DC LLC	1800 WAZEE ST SUITE 500	DENVER	CO	80202	43	X
036.00-09-002.00	2250 LITTON LN						65	X
036.00-09-003.00	2200 LITTON LN	CINCINNATI MACHINE LLC	2200 LITTON LN	HEBRON	KY	41048	66	X
036.00-00-057.02							74	X
036.00-00-057.01	2549 NORTH BEND RD	YACOB NIDAL K	PO BOX 6969	SYRACUSE	NY	13217	82	X

List of Parcels within 100 ft. of Centerline for Rebuild Section

Parcel PIN(s)	Parcel Address(es)	Mailing Owner	Mail Address	Mail City	Mail State	Duke ID(s)	CPCN Notified
048.00-00-092.00	4826 LIMABURG RD	MID VALLEY PIPELINE	1900 DALROCK RD	ROWLETT	TX	1	X
048.00-00-091.01		DRDD FAMILY TRUST	2179 WILLIAMS RD	HEBRON	KY	2	X
048.00-00-095.00	4965 LIMABURG RD	MCGRATH DAWN M	4965 LIMABURG RD	BURLINGTON	KY	3	X
048.00-00-096.00	5019 LIMABURG RD	FUGATE EMMA J	5019 LIMABURG RD	BURLINGTON	KY	6	X
048.00-00-097.00	5039 LIMABURG RD	SMITH JUANITA	5039 LIMABURG RD	BURLINGTON	KY	7	X
048.00-00-098.00	5057 LIMABURG RD	REEVES GILBERT & RUBY	5057 LIMABURG RD	BURLINGTON	KY	8	X
049.00-01-001.00	5065 LIMABURG RD	GOETZ PHILIP G	5065 LIMABURG RD	BURLINGTON	KY	9	X
049.00-01-002.00	5071 LIMABURG RD	WILLOUGHBY TRACIE M	1813 PEARL ST APT 1	COVINGTON	KY	10	X
049.00-01-003.00	5077 LIMABURG RD	ROBERTSON DONNA J	5077 LIMABURG RD	BURLINGTON	KY	11	X
049.00-01-006.00		WILLOUGHBY CARL RAY SR & MARY E	5115 LIMABURG RD	BURLINGTON	KY	12	X
049.00-01-007.00	5127 LIMABURG RD	PIERSON GREGORY W	5127 LIMABURG RD	BURLINGTON	KY	13	X
049.00-03-027.00		HICKS FLOYD AND MAXINE TRUSTEES OF T	1729 PIONEER BLVD	BURLINGTON	KY	14	X
049.00-03-025.00		HUNT CRAIG D & SALLY J	5147 LIMABURG RD	BURLINGTON	KY	15	X
049.00-03-022.00		THIEL DREW B	5159 LIMABURG RD	BURLINGTON	KY	16	X
049.00-03-020.00	5183 LIMABURG RD	GROSS TODD E	7645 PLOW SHARE CT	FLORENCE	KY	17	X
049.00-03-016.00	5207 LIMABURG RD	FELTNER VERONIKA	713 BLACKMOORE GATE LN	ST AUGUSTINE	FL	18	X
049.00-03-015.00	1710 HARVEST CT	FINKENSTEDT DAVID F	1710 HARVEST CT	BURLINGTON	KY	19	X
049.00-18-001.00	1724 TIMBER LN	VALENTINE DON C & CAROLE R	1724 TIMBER LN	BURLINGTON	KY	20	X
049.00-18-041.00		BLACKBURN GAYLE L AND BEVERLY	1723 TIMBER LN	BURLINGTON	KY	21	X
049.00-00-009.10	5320 LIMABURG RD	CRAWFORD MARK D	5320 LIMABURG RD	BURLINGTON	KY	22	X
049.00-00-010.00	5340 LIMABURG RD	SCHWARTZ BRIAN S & KEMPER ALICIA B	5340 LIMABURG RD	BURLINGTON	KY	23	X
049.00-00-011.00	5360 LIMABURG RD	WOLFE CHARLES S & CHERIE	5360 LIMABURG RD	BURLINGTON	KY	24	X
049.00-00-012.00	5372 LIMABURG RD	HOGAN PATRICIA A TRUST HOGAN PATRICI	5372 LIMABURG RD	BURLINGTON	KY	25	X
049.00-00-013.00	5390 LIMABURG RD	SKAS PROPERTIES LLC	961 WHIRLAWAY DR	UNION	KY	26	X
049.00-00-014.00		STAHL DARRELL & BETHANY	4376 BELLEVIEW RD	PETERSBURG	KY	27	X
049.00-00-016.00	5468 LIMABURG RD	JACOBS JOAN M REVOCABLE TRUST	3536 GARBER LN	BURLINGTON	KY	28	X
049.00-16-000.00		VAL COURT TOWNHOMES HOMEOWNERS C/O A	PO BOX 36305	CINCINNATI	OH	29	X
049.00-00-017.00	5519 LIMABURG RD	HAYFIELD PARK APTS #232100 EPIRIAN P	40 WALL ST 60TH FLOOR	NEW YORK	NY	30	X
049.00-00-017.02	5559 LIMABURG RD	K AND T DEVELOPMENT LLC	2533 RITCHIE AVE	CRESCENT SPRINGS	KY	31	X
049.00-20-001.00	1735 TANGLEWOOD CT	SKY HARBOR LLC	PO BOX 961009	FT WORTH	TX	32	X
049.00-00-018.00	5613 LIMABURG RD	RYLE ELDON W & CLARA M TRUST	5613 LIMABURG RD	BURLINGTON	KY	33	X
049.00-00-019.00	5637 LIMABURG RD	YARD DESIGNS, LLC	5637 LIMABURG RD	BURLINGTON	KY	34	X
049.00-00-024.00	5853 LIMABURG RD	MCCARTHY PAUL T & BELINDA G	5853 LIMABURG RD	BURLINGTON	KY	39	X
049.00-00-021.01	1675 PRODUCTION DR	A M S TIRE REALTY LTD	4175 MUHLHAUSER RD	FAIRFIELD	OH	40	X
049.00-00-023.01	5941 LIMABURG RD	CRESSCO LLC	7159 PLEASANT VALLEY RD	FLORENCE	KY	43	X
048.00-06-001.00	4796 LIMABURG RD	FAITHFUL FRIENDS PET CREMATORY LLC	4796 LIMABURG RD	BURLINGTON	KY	44	
048.00-00-079.00		HILLMAN KEVIN B & LISA S	4827 LIMABURG RD	BURLINGTON	KY	45	
048.00-00-089.00	4847 LIMABURG RD	DE MOISEY VIRGINIA D	4847 LIMABURG RD	BURLINGTON	KY	46	
048.00-00-091.02	4907 LIMABURG RD	DELPH DANNY S	4907 LIMABURG RD	BURLINGTON	KY	49	
049.00-18-042.00	5327 LIMABURG RD	GOLDMAN USA INC	22 HILCREST RD	GREAT NECK	NY	56	
049.00-18-044.00	5353 LIMABURG RD	CATANZARO THOMAS	5353 LIMABURG RD	BURLINGTON	KY	58	
049.00-00-008.00	1911 GOLF CLUB DR	NORSELAND LLC	317 COUNTRY CLUB DR	BUTLER	KY	60	
049.00-00-015.00	5459 LIMABURG RD	EHLINGER ROBERT J & TERESA A	5459 LIMABURG RD	BURLINGTON	KY	61	

049.00-16-002.02	1677 VAL CT	KUNKA FAMILY LIVING TRUST	1677 VAL COURT DR	BURLINGTON	KY	64	
049.00-16-002.03	1679 VAL CT	RHODES IVY	1679 VAL COURT DR	BURLINGTON	KY	65	
049.00-16-002.04	1681 VAL CT	SCHATTSCHEIDER BRANDIAN	1681 VAL COURT DR	BURLINGTON	KY	66	
049.00-10-001.00	5578 LIMABURG RD	WOLFE WOLFE PROPERTIES LLC	5578 LIMABURG RD	BURLINGTON	KY	67	
049.00-10-017.00		ROBERTSON JOHN	PO BOX 837	BURLINGTON	KY	68	
049.00-00-025.00	5826 LIMABURG RD	CASTEEL GEORGE	2610 SECOND CREEK	PETERSBURG	KY	72	
049.00-00-027.01	5856 LIMABURG RD	ELLIOTT GARY L	1383 GARDEN RD	WESTON	FL	73	
049.00-00-027.00	5926 LIMABURG RD	JHNKB PROPERTY MANAGEMENT LLC	2608 LEGACY RDG	FLORENCE	KY	74	
049.00-00-026.00	5940 LIMABURG RD	BY THE BROOK FLORIST INC	8477 PHEASANT DR	FLORENCE	KY	75	
049.00-00-028.00	5950 LIMABURG RD	PATEL BHAVIN V	9159 ARMISTEAD CT	UNION	KY	76	
049.00-00-023.05		BOONE COUNTY FISCAL COURT	PO BOX 900	BURLINGTON	KY	77	
049.00-31-002.00	1720 WILDCAT BLVD S	GM GROUP LLC	1720 WILDCAT BLVD S SUITE 110B	BURLINGTON	KY	78	
049.00-00-020.00	5659 LIMABURG RD					35	X
049.00-00-048.11	5719 LIMABURG RD					37	X
049.00-00-023.00	5719 LIMABURG RD	LIMABURG PROPERTIES LLC	5719 LIMABURG RD	BURLINGTON	KY	38	X
049.00-10-014.00						36	X
049.00-10-011.01		PRECISION CONSTRUCTION CORP	14 ROGER LN	FLORENCE	KY	69	
048.00-00-095.02						4	X
048.00-00-095.01	4999 LIMABURG RD	KLOENTRUP JEREMY	6322 REMINGTON COVE	BURLINGTON	KY	5	X
049.00-00-023.04						41	X
049.00-00-023.03	5923 LIMABURG RD	MAXWELL WAYNE C	5923 LIMABURG RD	BURLINGTON	KY	42	X
048.00-00-091.00						48	
048.00-00-090.00	4865 LIMABURG RD	O HEAREN TIMOTHY P	4865 LIMABURG RD	BURLINGTON	KY	47	
049.00-00-007.00						50	
049.00-00-005.00						51	
049.00-00-006.01						52	
049.00-00-007.01	5184 LIMABURG RD	SKILCRAFT ACQUISITION LLC	5184 LIMABURG RD	BURLINGTON	KY	53	
049.00-00-009.02	5226 LIMABURG RD					54	
049.00-00-009.04		ANDERSON RONALD G & JANET	5226 LIMABURG RD	BURLINGTON	KY	55	
049.00-18-043.00						57	
049.00-00-008.05		CATANZARO THOMAS M & SANDRA M	5353 LIMABURG RD	BURLINGTON	KY	59	
049.00-15-000.02						63	
049.00-15-000.01		VAL COURT TOWNHOMES HOMEOWNERS C/O A	P O BOX 36305	CINCINNATI	OH	62	
049.00-10-011.00	5736 LIMABURG RD					70	
049.00-10-008.00	5750 LIMABURG RD	DAL PROPERTIES LLC	1880 STAHL RD	HEBRON	KY	71	