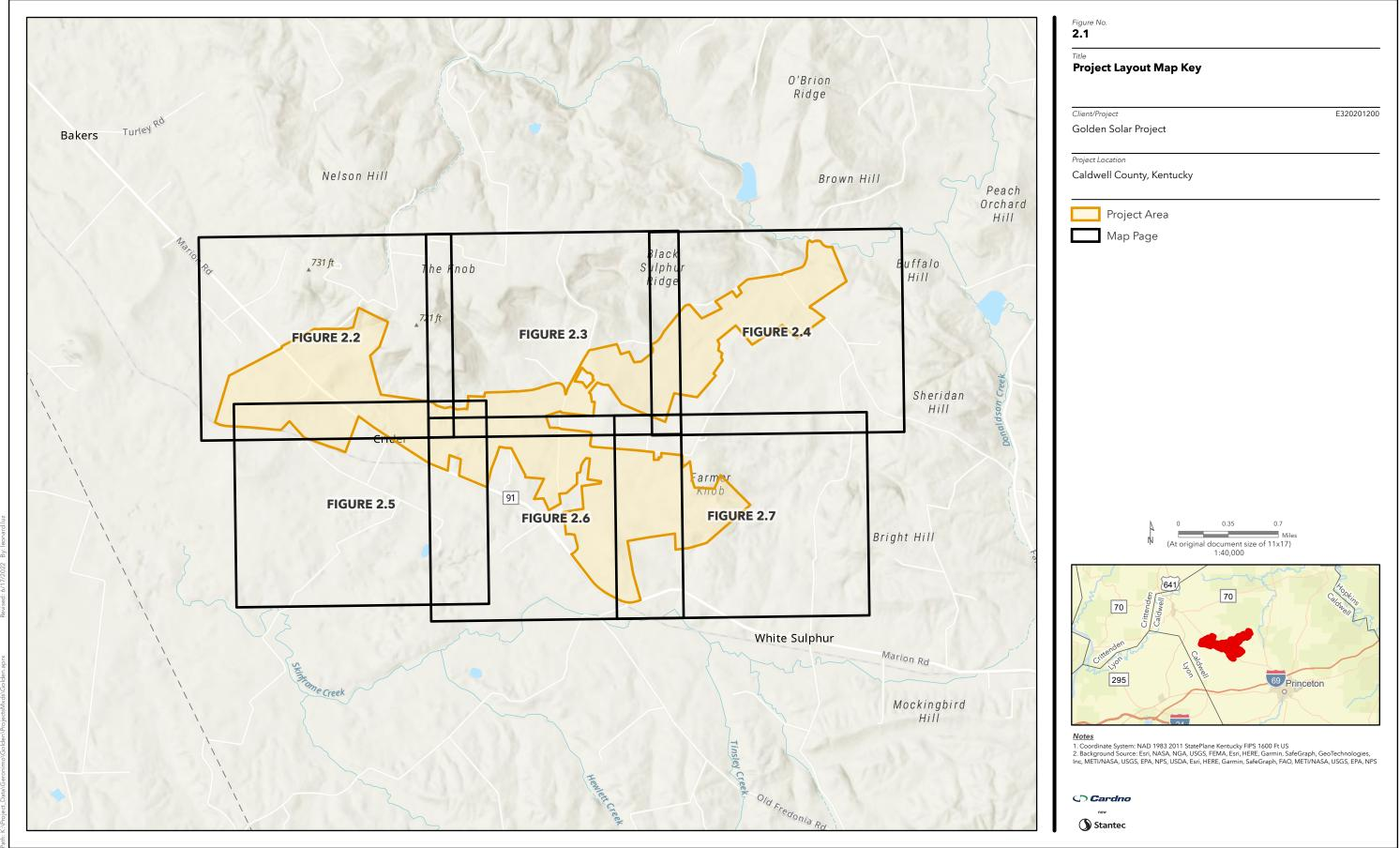


Disclaimer: This map and all data contained within are supplied as is with no warranty. Cardno Inc. expressly disclaims responsibility for damages or liability from any claims that may arise out of the user of determine if the data on this map was not created as survey data, nor should it be used as such. It is the user's responsibility for damages or liability from any claims that may arise out of the user of determine if the data on this map was not created as survey data, nor should it be used as such. It is the user's responsibility for damages or liability from any claims that may arise out of the user of this map was not created as survey data, nor should it be used as survey data, nor should it be used as such. It is the user's responsibility for damages or liability from any claims that may arise out of the user of this map was not created as survey data, nor should it be used as such. It is the user's responsibility for damages or liability from any claims that may arise out of the user of this map was not created as survey data, nor should it be used as such. It is the user's responsibility for damages or liability from any claims that may arise out of the user of this map was not created as survey data, nor should it be used as such. It is the user's responsibility for damages or liability from any claims that may arise out of the user of the user of the user of the user's needs. This map was not created as survey data, nor should it be used as such as a survey of the user's needs. This map was not created as survey data, nor should it be used as survey data, nor should it be used as survey data, nor should it be used as survey data.



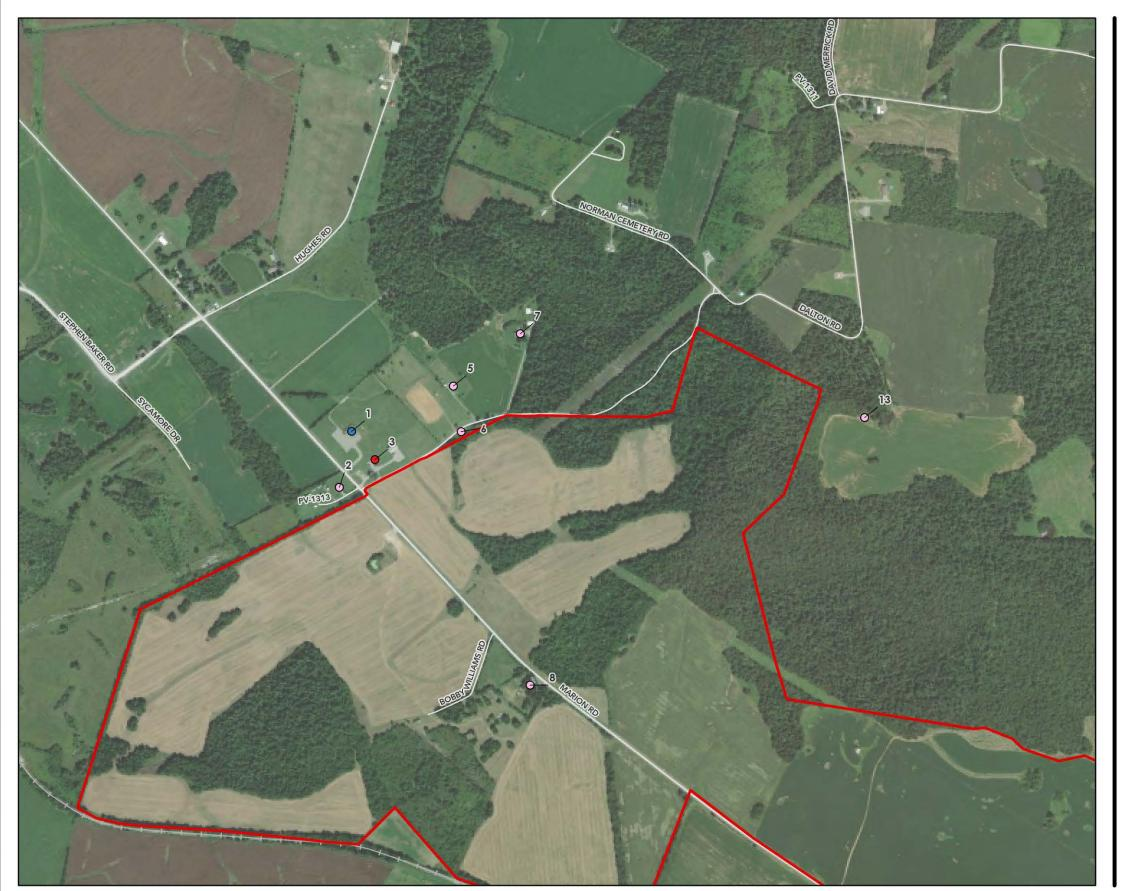


Figure 1 **2.2**

Tiel

Project Layout Map

Client/Project

Golden Solar Project

Project Location

Caldwell County, Kentucky

Project Area

Residence

Business

Church

--- Railroad





Notes

Coordinate System: NAD 1983 2011 StatePlane Kentucky FIPS 1600 Ft US
Background Source: Esri, HERE, Garmin, SafeGraph, FAO, METI/NASA, USGS, EPA, NPS, Maxar

Cardno

Stantec



2.3

Project Layout Map

Client/Project

Golden Solar Project

Project Location

Caldwell County, Kentucky

Project Area

Residence

Church

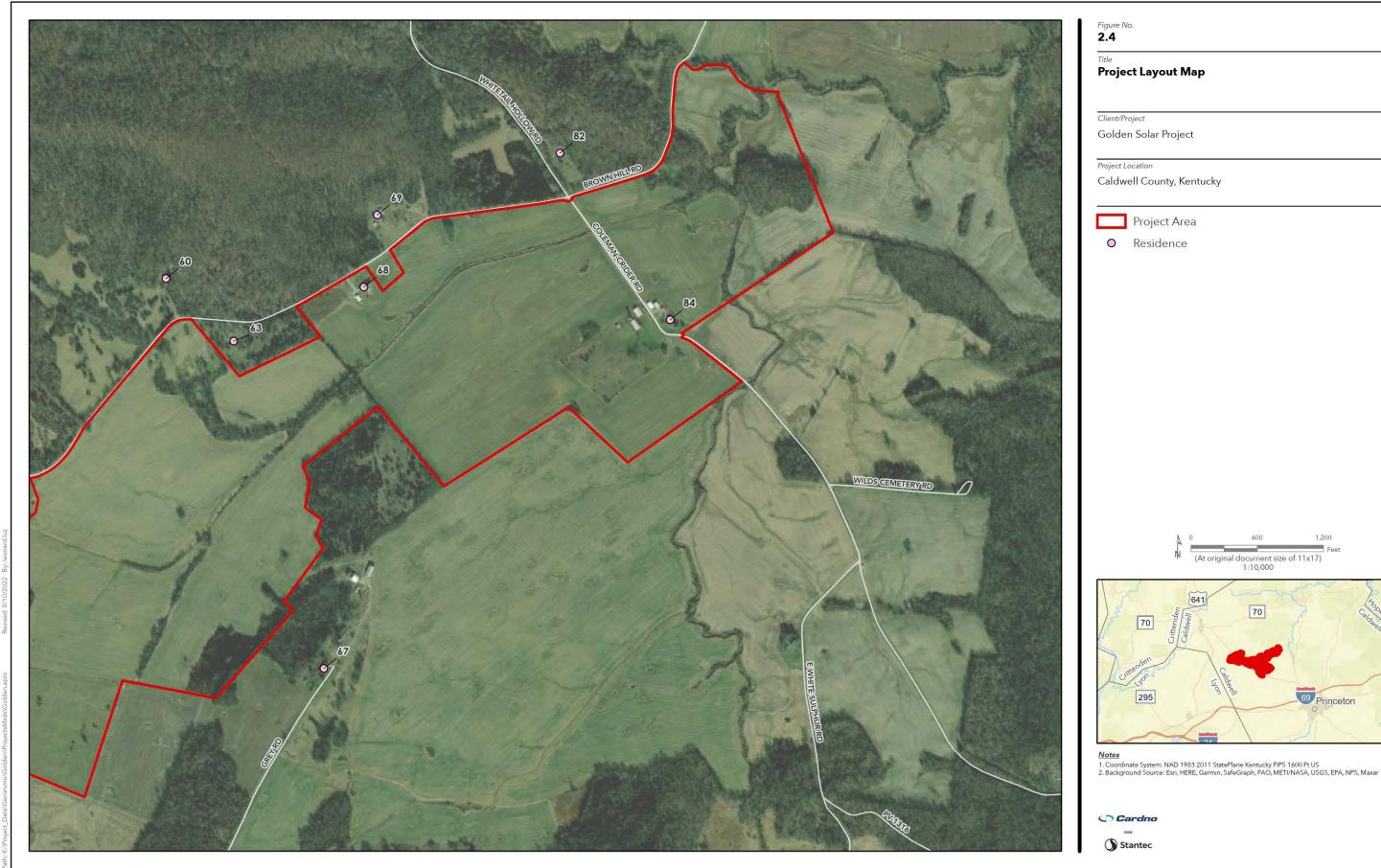




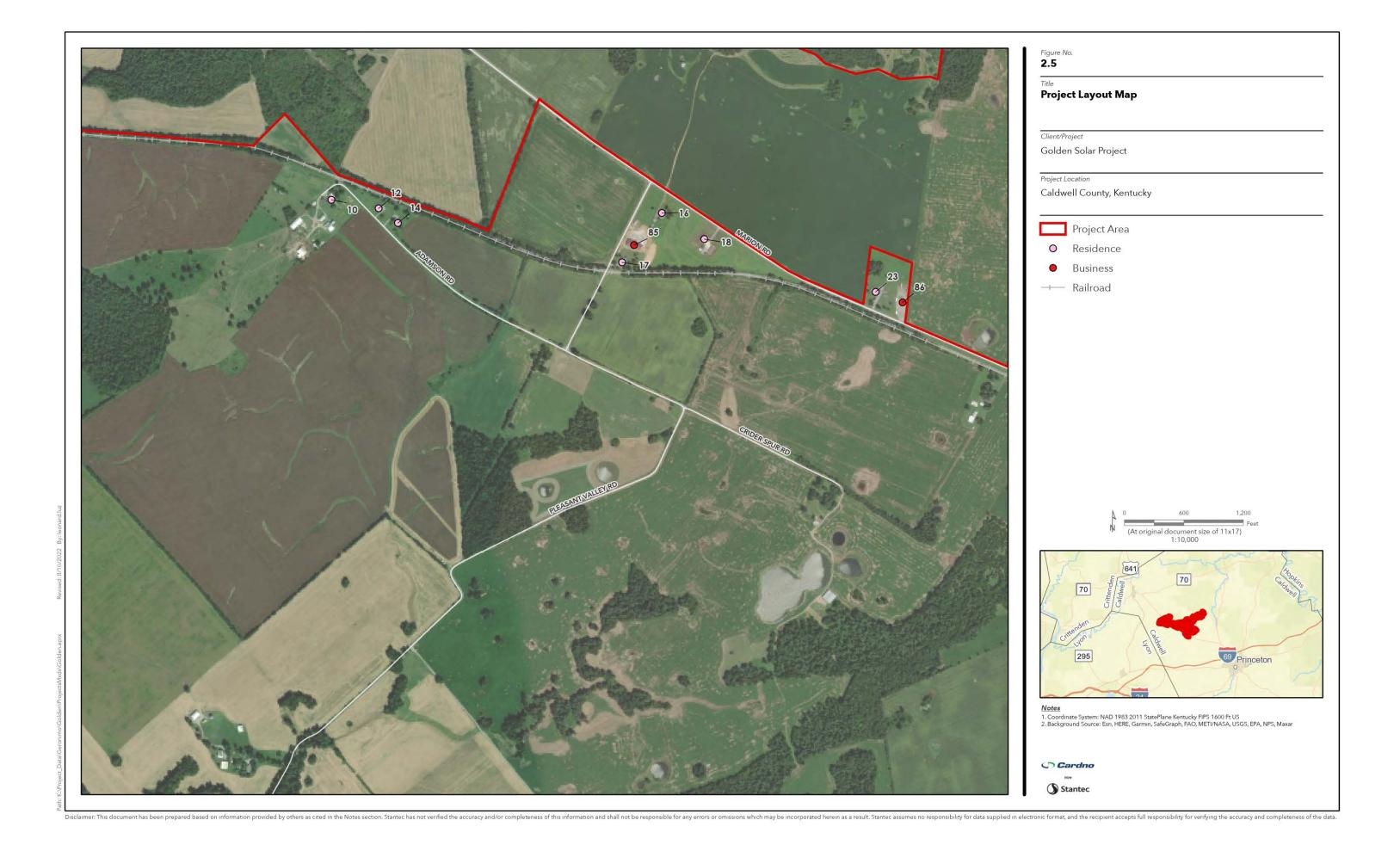
Coordinate System: NAD 1983 2011 StatePlane Kentucky FIPS 1600 Ft US
Background Source: Esr., HERE, Garmin, SafeGraph, FAO, METI/NASA, USGS, EPA, NPS, Maxar

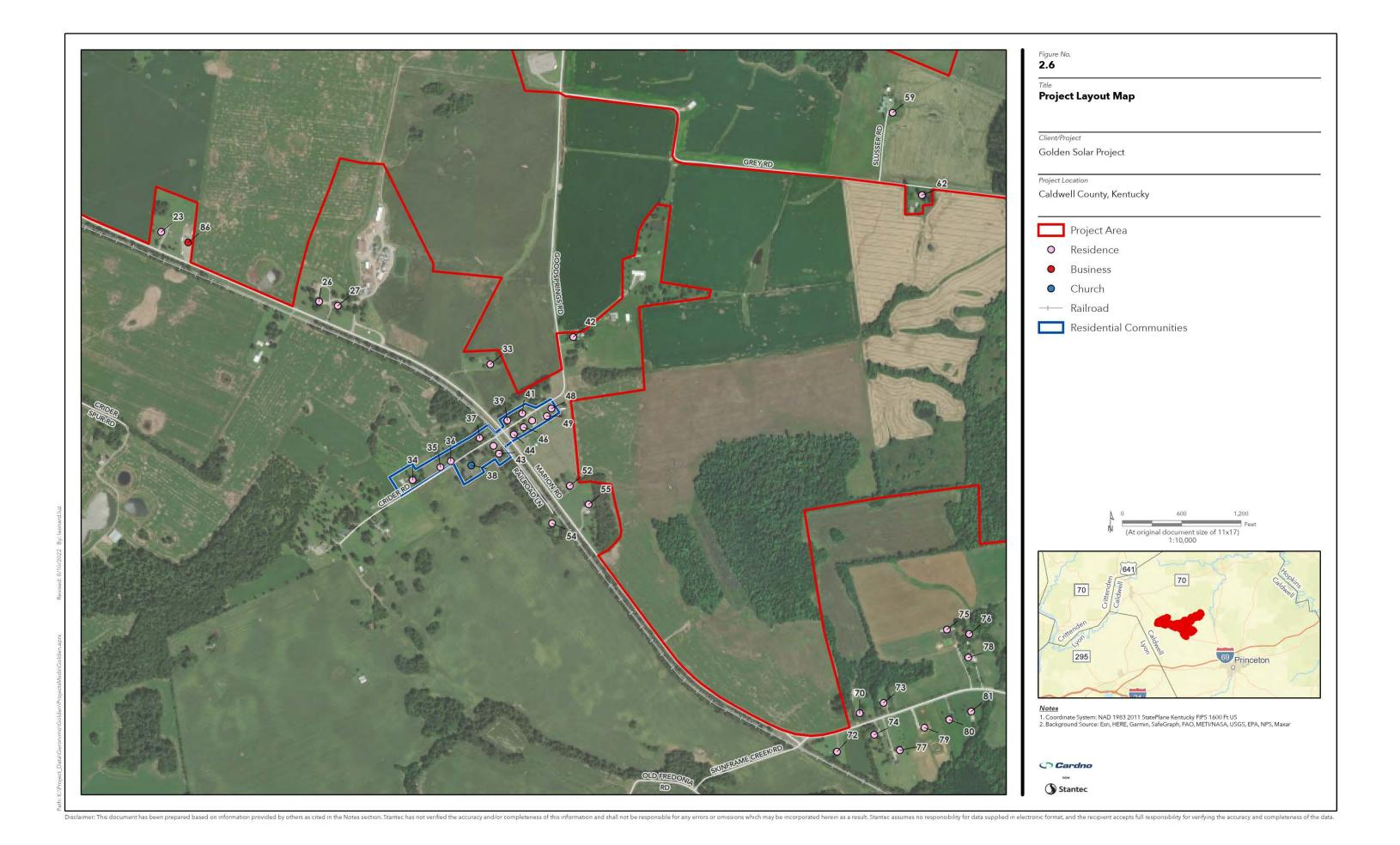
Cardno

Stantec



Disclaimer: This document has been prepared based on information provided by others as cited in the Notes section. Stantec has not verified the accuracy and/or completeness of this information and shall not be responsibility for data supplied in electronic format, and the recipient accepts full responsibility for verifying the accuracy and completeness of the data.





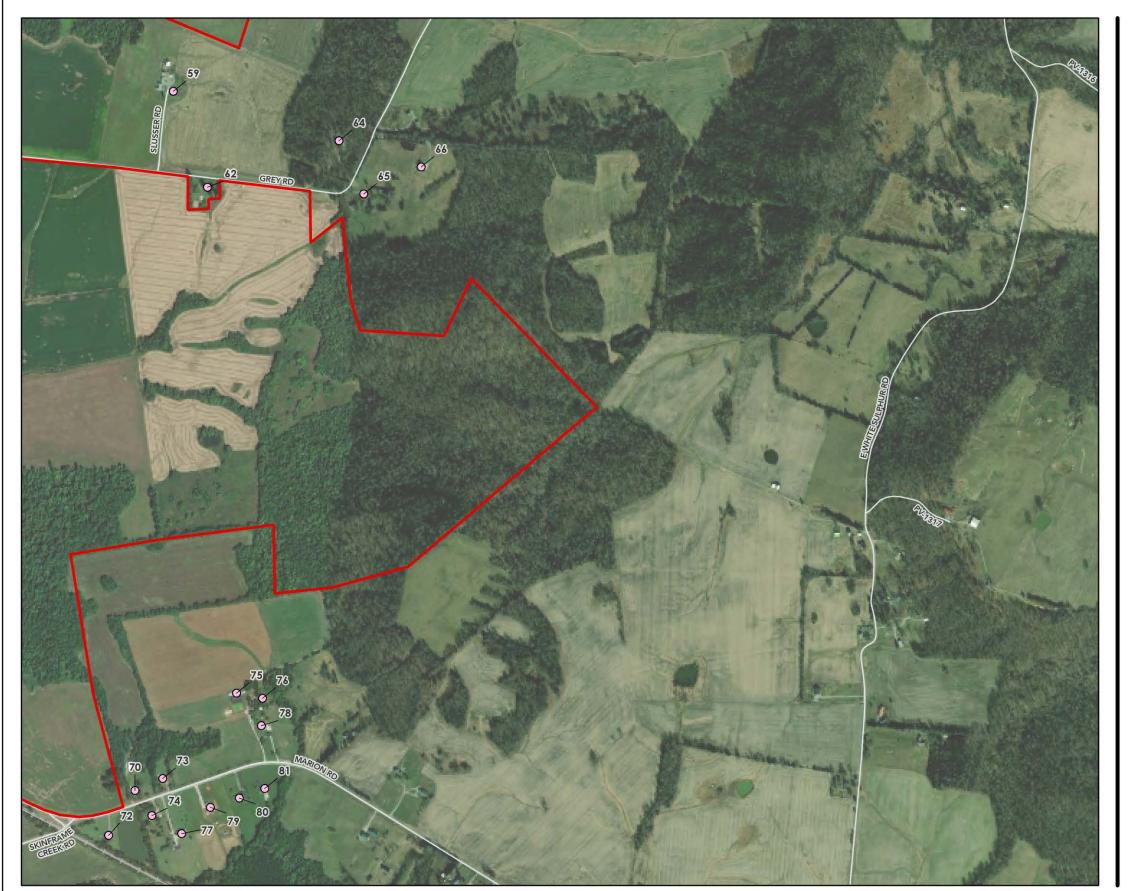


Figure No. **2.7**

Project Layout Map

Client/Project

Golden Solar Project

Project Location

Caldwell County, Kentucky

Project Area

Residence

--- Railroad

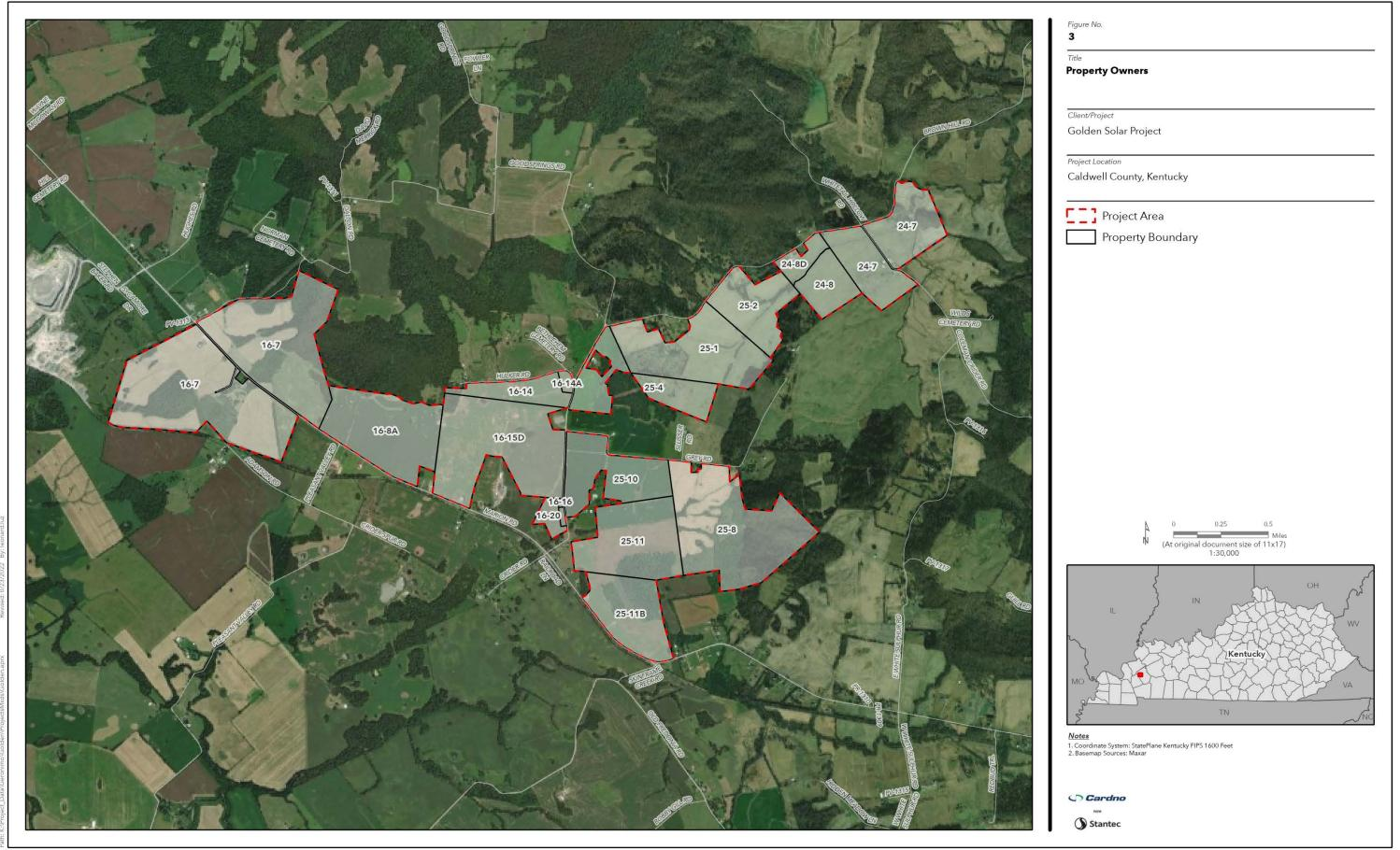




Coordinate System: NAD 1983 2011 StatePlane Kentucky FIPS 1600 Ft US
Background Source: Esr., HERE, Garmin, SafeGraph, FAO, METI/NASA, USGS, EPA, NPS, Maxar

Cardno

Stantec



Disclaimer: This map and all data contained within are supplied as is with no warranty. Cardno Inc. expressly disclaims responsibility for damages or liability from any claims that may arise out of the user of determine if the data on this map was not created as survey data, nor should it be used as such. It is the user's responsibility for damages or liability from any claims that may arise out of the user of determine if the data on this map was not created as survey data, nor should it be used as such. It is the user's responsibility for damages or liability from any claims that may arise out of the user of this map was not created as survey data, nor should it be used as survey data, nor should it be used as such. It is the user's responsibility for damages or liability from any claims that may arise out of the user of this map was not created as survey data, nor should it be used as such. It is the user's responsibility for damages or liability from any claims that may arise out of the user of this map was not created as survey data, nor should it be used as such. It is the user's responsibility for damages or liability from any claims that may arise out of the user of this map was not created as survey data, nor should it be used as such. It is the user's responsibility for damages or liability from any claims that may arise out of the user of the user of the user of the user's needs. This map was not created as survey data, nor should it be used as such as a survey of the user's needs. This map was not created as survey data, nor should it be used as survey data, nor should it be used as survey data, nor should it be used as survey data.