RECEIVED

## COMMONWEALTH OF KENTUCKY BEFORE THE PUBLIC SERVICE COMMISSION

JUL 18 2007

In	the	M	atter	of:
			atto:	<b>.</b>

PUBLIC SERVICE COMMISSION

THE APPLICATION OF	)
CELLCO PARTNERSHIP, D/B/A VERIZON WIRELESS	)
FOR ISSUANCE OF A CERTIFICATE OF PUBLIC	) CASE NO.: 2007-00309
CONVENIENCE AND NECESSITY TO CONSTRUCT	)
A WIRELESS COMMUNICATIONS FACILITY AT	)
8215 SAVAGE BRANCH, CATLETTSBURG, KENTUCKY	)
IN THE WIRELESS COMMUNICATIONS LICENSE AREA	)
IN THE COMMONWEALTH OF KENTUCKY	)
IN THE COUNTY OF BOYD	)
	•

SITE NAME: SAVAGE BRANCH

\* \* \* \* \* \* \*

## APPLICATION FOR CERTIFICATE OF PUBLIC CONVENIENCE AND NECESSITY FOR CONSTRUCTION OF A WIRELESS COMMUNICATIONS FACILITY

Cellco Partnership, a Delaware General Partnership d/b/a, d/b/a Verizon Wireless ("Applicant"), by counsel, pursuant to (i) KRS §§ 278.020, 278.040, 278.650, 278.665 and the rules and regulations applicable thereto, and (ii) the Telecommunications Act of 1996, respectfully submits this Application requesting issuance of a Certificate of Public Convenience and Necessity ("CPCN") from the Kentucky Public Service Commission ("PSC") to construct, maintain, and operate a Wireless Communications Facility ("WCF") to serve the customers of the Applicant with wireless telecommunications services.

In support of this Application, Applicant respectfully provides and states the following information:

1. The complete name and address of the Applicant:

Cellco Partnership, d/b/a Verizon Wireless

180 Washington Valley Road Bedminster, New Jersey, 07921

- 2. Applicant proposes construction of an antenna tower for cellular telecommunications services or personal communications services which is to be located in an area outside the jurisdiction of a planning commission, and Applicant submits this application to the Commission for a certificate of public convenience and necessity pursuant to KRS §§ 278.020(1), 278.650, and 278.665.
- 3. Applicant entity is not a corporation and, therefore, the requirements of 807 KAR 5:001(8) and 807 KAR 5:001(9) that applicant submit a certified copy of articles of incorporation is inapplicable.
- 4. The proposed WCF will serve an area completely within the Applicant's Federal Communications Commission ("FCC") licensed service area in the Commonwealth of Kentucky. A copy of the Applicant's FCC license to provide wireless services is attached to this Application or described as part of **Exhibit A**.
- 5. The public convenience and necessity require the construction of the proposed WCF. The construction of the WCF will bring or improve the Applicant's services to an area currently not served or not adequately served by the Applicant by increasing coverage or capacity and thereby enhancing the public's access to innovative and competitive wireless telecommunications services. The WCF will provide a necessary link in the Applicant's telecommunications network that is designed to meet the increasing demands for wireless services in Kentucky's wireless communications licensed area. The WCF is an integral link in the Applicant's network design that must be in place to provide adequate coverage to the service area.

- 6. To address the above-described service needs, Applicant proposes to construct a WCF at 8215 Savage Branch, Catlettsburg, Kentucky 41129 (38-20-45.25 North latitude, 82-36-42.77 West longitude), in an area located entirely within the county referenced in the caption of this application. The property on which the WCF will be located is owned by Harold L. Stone, Jr. and Harweda Stone, husband and wife, pursuant to a Deed recorded at Deed Book 473, Page 60 in the office of the Boyd County Clerk. The proposed WCF will consist of a 305-foot tall tower, with an approximately 4-foot tall lightning arrestor attached at the top, for a total height of 309-feet. The WCF will also include concrete foundations to accommodate the placement of the Applicant's proprietary radio electronics equipment. The equipment will be housed in a prefabricated cabinet or shelter that will contain: (i) the transmitting and receiving equipment required to connect the WCF with the Applicant's users in Kentucky, (ii) telephone lines that will link the WCF with the Applicant's other facilities, (iii) battery back-up that will allow the Applicant to operate even after a loss of outside power, and (iv) all other necessary appurtenances. The Applicant's equipment cabinet or shelter will be approved for use in the Commonwealth of Kentucky by the relevant building inspector. The WCF compound will be fenced and all access gate(s) will be secured. A description of the manner in which the proposed WCF will be constructed is attached as Exhibit B and Exhibit C. Periodic inspections will be performed on the WCF in accordance with the applicable regulations or requirements of the PSC.
- 7. A list of competing utilities, corporations, or persons is attached as **Exhibit D**, along with three (3) maps of suitable scale showing the location of the proposed new

construction as well as the location of any like facilities located anywhere within the map area, along with a map key showing the owner of such other facilities.

- 8. The site development plan and a vertical profile sketch of the WCF signed and sealed by a professional engineer registered in Kentucky depicting the tower height, as well as a proposed configuration for the antennas of the Applicant and future antenna mounts, has also been included as part of **Exhibit B**. Foundation design plans and a description of the standards according to which the tower was designed, and which have been signed and sealed by a professional engineer registered in Kentucky, are included as part of **Exhibit C**.
- 9. The process that was used by the Applicant's radio frequency engineers in selecting the site for the proposed WCF was consistent with the general process used for selecting all other existing and proposed WCF facilities within the proposed network design area. Applicant's radio frequency engineers have conducted studies and tests in order to develop a highly efficient network that is designed to serve the Federal Communications Commission licensed service area. The engineers determined an optimum area for the placement of the proposed facility in terms of elevation and location to provide the best quality service to customers in the service area. A radio frequency design search area prepared in reference to these radio frequency studies was considered by the Applicant when searching for sites for its antennas that would provide the coverage deemed necessary by the Applicant. Before beginning the site acquisition process, Applicant carefully evaluated locations within the search area for co-location opportunities on existing structures, and no suitable towers or other existing tall structures were found in the

immediate area that would meet the technical requirements for the element of the telecommunications network to be provided by the proposed facility. A map of the area in which the tower is proposed to be located which is drawn to scale and clearly depicts the necessary search area within which the site should be located pursuant to radio frequency requirements is attached as **Exhibit E**. Applicant has considered the likely effects of the installation of the proposed WCF on nearby land uses and values and has concluded that there is no more suitable location reasonably available from which adequate services can be provided, and that there are no reasonably available opportunities to co-locate Applicant's antennas on an existing structure. Applicant has attempted to co-locate on suitable existing structures such as telecommunications towers or other suitable structures capable of supporting Applicant's facilities, and no other suitable or available co-location site was found to be located in the vicinity of the site.

- 10. FAA notice is required for the proposed construction; and lighting or marking requirements may be applicable to this facility. A copy of the Determination of No Hazard to Air Navigation from the FAA is attached as **Exhibit F**.
- 11. A copy of the Kentucky Airport Zoning Commission ("KAZC") Conditional Approval for the proposed WCF is attached as **Exhibit G**.
- 12. The WCF will be registered with the FCC pursuant to applicable federal requirements. Appropriate required FCC signage will be posted on the site upon receipt of the tower registration number.
- 13. A geotechnical engineering firm has performed soil boring(s) and subsequent geotechnical engineering studies at the WCF site. A copy of the geotechnical engineering

report and evaluation, signed and sealed by a professional engineer registered in the Commonwealth of Kentucky, is attached as **Exhibit H**. The name and address of the geotechnical engineering firm and the professional engineer registered in the Commonwealth of Kentucky who supervised the examination of this WCF site are included as part of this exhibit.

- 14. Clear directions to the proposed WCF site from the County seat are attached as Exhibit I. The name and telephone number of the preparer of Exhibit I is included as part of this exhibit.
- 15. Applicant, pursuant to a written agreement, has acquired the right to use the WCF site and associated property rights. A copy of the agreement or an abbreviated agreement recorded with the County Clerk is attached as **Exhibit J**. Also included as part of **Exhibit J** is the portion of the full agreement demonstrating that in the case of abandonment a method is provided to dismantle and remove the cellular antenna tower, including a timetable for removal.
- 16. Personnel directly responsible for the design and construction of the proposed WCF are well qualified and experienced. Valmont ("Tower Manufacturer") performed the tower and foundation design. The tower and foundation drawings for the proposed tower submitted as part of **Exhibit C** bear the signature and stamp of William R. Heiden, III, a professional engineer registered in the Commonwealth of Kentucky. All tower designs meet or exceed applicable laws and regulations.
- 17. The Project Manager and Contractor for the proposed facility is Chris Dodd, Verizon Wireless Construction Manager, and the identity and qualifications of each person

directly responsible for construction of the proposed tower are contained in the attached letter submitted as part of Exhibit C.

- 18. Based on a review of Federal Emergency Management Agency Flood Insurance Rate Maps, the registered land surveyor has noted in **Exhibit B** that the proposed WCF is not located within any flood hazard area.
- 19. The possibility of high winds has been considered in the design of this tower. The tower has been designed and engineered by professional engineers using computer assistance and the same accepted codes and standards as are typically used for high-rise building construction. The tower design is in accordance with ANSI/EIA-222-F standards, for a wind load of 75 m.p.h. basic wind speed with 1/2" radial ice.
- 20. The site development plan signed and sealed by a professional engineer registered in Kentucky was prepared by Michael E. Jones. The site survey was performed by Frank L. Sellinger, Jr.. Sheet 1 of 2 of **Exhibit B** is drawn to a scale of no less than one (1) inch equals 200 feet, and identifies every owner of real estate within 500 feet of the proposed tower (according to the records maintained by the County Property Valuation Administrator). Every structure and every easement within 500 feet of the proposed tower or within 200 feet of the access road including intersection with the public street system is illustrated in **Exhibit B**.
- 21. Applicant has notified every person who, according to the records of the County Property Valuation Administrator, owns property which is within 500 feet of the proposed tower or contiguous to the site property, by certified mail, return receipt requested, of the proposed construction. All notified property owners have been given the

docket number under which the proposed Application will be processed and have been informed of their right to request intervention. A list of the nearby property owners who received the notices, together with copies of the certified letters, are attached as **Exhibit K** and **Exhibit L**, respectively.

- 22. Applicant has notified the Boyd County Judge/Executive by certified mail, return receipt requested, of the proposed construction. This notice included the PSC docket number under which the application will be processed and informed the Boyd County Judge/Executive of his/her right to request intervention. A copy of this notice is attached as Exhibit M.
- 23. Two notice signs meeting the requirements prescribed by 807 KAR 5:063, Section 1(2), that measure at least two (2) feet in height and four (4) feet in width and that contain all required language in letters of required height, have been posted, one in a visible location on the proposed site and one on the nearest public road. Such signs shall remain posted for at least two (2) weeks after filing of the Application, and a copy of the posted text is attached as **Exhibit N**. Notice of the location of the proposed facility has also been published in a newspaper of general circulation in the county in which the WCF is proposed to be located.
- 24. The general area where the proposed facility is to be located is rural and near the Ashland Oil/Marathon refinery operation. There are no residential structures located within a 500-foot radius of the proposed tower location.
- 25. All Exhibits to this Application are hereby incorporated by reference as if fully set out as part of the Application.

27. All responses and requests associated with this Application may be directed to:

David A. Pike
Pike Legal Group, PLLC
1578 Highway 44 East, Suite 6
P. O. Box 369
Shepherdsville, KY 40165-0369
Telephone: (502) 955-4400
Telefax: (502) 543-4410

WHEREFORE, Applicant respectfully request that the PSC accept the foregoing Application for filing, and having met the requirements of KRS §§ 278.020(1), 278.650, and 278.665 and all applicable rules and regulations of the PSC, grant a Certificate of Public Convenience and Necessity to construct and operate the WCF at the location set forth herein.

Respectfully submitted,

David A. Pike

Pike Legal Group, PLLC

1578 Highway 44 East, Suite 6

P. O. Box 369

Shepherdsville, KY 40165-0369

Telephone: (502) 955-4400 Telefax: (502) 543-4410

Attorney for Cellco Partnership

d/b/a Verizon Wireless

## **LIST OF EXHIBITS**

Α	-	Business Entity and FCC License Documentation
В	-	Site Development Plan:
		500' Vicinity Map Legal Descriptions Flood Plain Certification Site Plan Vertical Tower Profile
С	-	Tower and Foundation Design and Qualifications Statement
D		Competing Utilities, Corporations, or Persons List and Map of Like Facilities in Vicinity
Е	-	Copy of Radio Frequency Design Search Area
F	***	FAA Determination of No Hazard
G	-	Kentucky Airport Zoning Commission Conditional Approval
Н	-	Geotechnical Report
I	-	Directions to WCF Site
J	-	Copy of Real Estate Agreement
K	-	Notification Listing
L	-	Copy of Property Owner Notification
M	-	Copy of County Judge/Executive Notice
N	-	Copy of Posted Notices

## EXHIBIT A BUSINESS ENTITY AND FCC LICENSE DOCUMENTATION

## Federal Communications Commission Wireless Telecommunications Bureau

Radio Station Authorization (Reference Copy Only)

This is not an official FCC license. It is a record of public information contained in the FCC's licensing database on the date that this reference copy was generated. In cases where FCC rules require the presentation, posting, or display of an FCC license, this document may not be used in place of an official FCC license.

Licensee: Cellco Partnership

ATTN Regulatory Cellco Partnership 1120 Sanctuary Pkwy, #150, GASA5REG Alpharetta, GA 30004 FCC Registration Number
(FRN):
0003290673

Call Sign: File Number:
0002978412

Radio Service:
CW - PCS Broadband

<b>Grant Date</b> 05/30/2007	Effective Date 05/30/2007	Expiration Date 04/28/2017	Print Date 07/14/2007
Market Number: BTA197	Channel Block: F	Sub-Ma	rket Designator: 0
Market Name: Huntington, W	/-Ashland KY		

1st Build-out Date	2nd Build-out Date	3rd Build-out Date	4th Build-out Date
04/28/2002			

Special Conditions or Waivers/Conditions This authorization is subject to the condition that, in the event that systems using the same frequencies as granted herein are authorized in an adjacent foreign territory (Canada/United States), future coordination of any base station transmitters within 72 km (45 miles) of the United States/Canada border shall be required to eliminate any harmful interference to operations in the adjacent foreign territory and to ensure continuance of equal access to the frequencies by both countries.

This authorization is conditioned upon the full and timely payment of all monies due pursuant to Sections 1.2110 and 24.716 of the Commission's Rules and the terms of the Commission's installment plan as set forth in the Note and Security Agreement executed by the licensee. Failure to comply with this condition will result in the automatic cancellation of this authorization.

## Conditions

Pursuant to Section 309(h) of the Communications Act of 1934, as amended, 47 U.S.C. Section 309(h), this license is subject to the following conditions: This license shall not vest in the licensee any right to operate the station nor any right in the use of the frequencies designated in the license beyond the term thereof nor in any other manner than authorized herein. Neither the license nor the right granted thereunder shall be assigned or otherwise transferred in violation of the Communications Act of 1934, as amended. See 47 U.S.C. Section 310(d). This license is subject in terms to the right of use or control conferred by Section 706 of the Communications Act of 1934, as amended. See 47 U.S.C. Section 606.

To view the geographic areas associated with the license, go to the Universal Licensing System (ULS) homepage at http://wireless.fcc.gov/uls/ and select "License Search". Follow the instruction on how to search for license information

FCC 601 - MB September 2002 (CLOSE WINDOW)

## Federal Communications Commission Wireless Telecommunications Bureau

Radio Station Authorization (Reference Copy Only)

This is not an official FCC license. It is a record of public information contained in the FCC's licensing database on the date that this reference copy was generated. In cases where FCC rules require the presentation, posting, or display of an FCC license, this document may not be used in place of an official FCC license.

Licensee: Cellco Partnership

ATTN Regulatory Cellco Partnership 1120 Sanctuary Pkwy, #150 GASA5REG Alpharetta. GA 30004 FCC Registration Number (FRN):
0003290673

Call Sign: File Number:
0000560449

Radio Service:
CW - PCS Broadband

Grant Date         Effective Date           06/30/1999         03/21/2007	Expiration Date 06/30/2009	<b>Print Date</b> 07/14/2007
---	-------------------------------	------------------------------

Market Number: BTA197	Channel Block: C	Sub-Market Designator: 0				
Market Name: Huntington, WV-Ashland, KY						

1st Build-out Date	2nd Build-out Date	3rd Build-out Date	4th Build-out Date
06/30/2004	06/30/2009		

Special Conditions or Waivers/Conditions This authorization is subject to the condition that, in the event that systems using the same frequencies as granted herein are authorized in an adjacent foreign territory (Canada/United States), future coordination of any base station transmitters within 72 km (45 miles) of the United States/Canada border shall be required to eliminate any harmful interference to operations in the adjacent foreign territory and to ensure continuance of equal access to the frequencies by both countries.

## Conditions

Pursuant to Section 309(h) of the Communications Act of 1934, as amended, 47 U.S.C. Section 309(h), this license is subject to the following conditions: This license shall not vest in the licensee any right to operate the station nor any right in the use of the frequencies designated in the license beyond the term thereof nor in any other manner than authorized herein. Neither the license nor the right granted thereunder shall be assigned or otherwise transferred in violation of the Communications Act of 1934, as amended. See 47 U.S.C. Section 310(d). This license is subject in terms to the right of use or control conferred by Section 706 of the Communications Act of 1934, as amended. See 47 U.S.C. Section 606.

To view the geographic areas associated with the license, go to the Universal Licensing System (ULS) homepage at <a href="http://wireless.fcc.gov/uls/">http://wireless.fcc.gov/uls/</a> and select "License Search". Follow the instruction on how to search for license information

FCC 601 - MB September 2002

(CLOSE WINDOW)

## **EXHIBIT B**

## **SITE DEVELOPMENT PLAN:**

500' VICINITY MAP
LEGAL DESCRIPTIONS
FLOOD PLAIN CERTIFICATION
SITE PLAN
VERTICAL TOWER PROFILE

# REDUCED COPY

BOYD COUNTY - NO ZONING 305'-0" 300'-0" 346 3.F. 10'-0"

CURRENT ZONING PROPOSED TOVER HEIGHT PROPOSED ANTENHA HEIGHT SHELTER AREA SHELTER HEIGHT ZONING DATA

CODE DATA

SIGNAL BUILDING IS AN ENGINEREED GOUSTRULLED UNT BUILDING, WANKEVEUED IN 1717, INC., AND PRE-AFFENDS OF THE STATE OF VESTICALS OFFER OF BUILDING, CODES COMPLIANCE PER THE ATTACHED DEATHERS AND CALCULATORS.

USE GROUP CONSTRUCTION TIPE

BUILDING CODE DATA

ALL DRATINGS INCLUDED IN THIS SET WERE PREVARED UNDER THE 2002 EDITION OF THE KIRC AND IN ACCORDANCE WITH THE 2005 NEC

TOTER AND FOUNDATION IS DESIGNED AND ENGINEERED BY VALOOM STRUCTURES, PER THE ATTACHED DRAWINGS AND CALCULATIONS.

USE GROUP CONSTRUCTION TIPE



# HUNTINGTON, WV MARKET SITE

SITE # HTGN - 011

# SAVAGE BRANCH / RAW LAND

8215 SAVAGE BRANCH

CATLETTSBURG, KY 41129

NO. DRAWING
C-1 COURS SHEET
SS 1/2 SITE SHIFTS
SS 2/2 SITE SHIFTS
SS 2/2 SITE SHIFTS
SS 2/2 SITE SHIFTS
SS 2/2 SITE SHIFTS
SS 1/2 SITE SHIFTS
C-1 SITE FAUX SPECIFICATIONS
C-1 SITE FAUX SPECIFICATIONS
F-1 ELECTRICAL & UTILITY PLAN PETALS, SHOTTS
F-1 ELECTRICAL & UTILITY PLAN PETALS, S PHONE (000) 729-615.0

PHONE COUNTY (000) 739-615.0

PHONE COUNTY (000) 739-615.0

COUNTY (000) 739-615.0

PHONE (000) 529-1469

PHONE (000) 529-1469

PHONE (000) 529-1469 CERTIFIED ADDRESS

8215 SAVAGE BRANCH
CATLETTSBURG, KY 41129 SITE INFORMATION | MACIO STRIKE | MACIO STRIKE | MACIO STRIKE | MACIO STRICT | MACI

SITE LOCATION MAP

NORTH

DRAWING INDEX

SCHIFER JONES JESTER

355 East Center Street, Suite 200 Marion, Ohio 43302 740-382-6840 614-761-1707 43017 Dublin, Ohio 6209 Riverside Drive, Suite 200

8 E A [ 2 ] O K 2 :

PROPERTY OWNER:

APPROVED BY

RF ENGINEERING

CONSTRUCTION: REAL ESTATE: PATEGRATION:

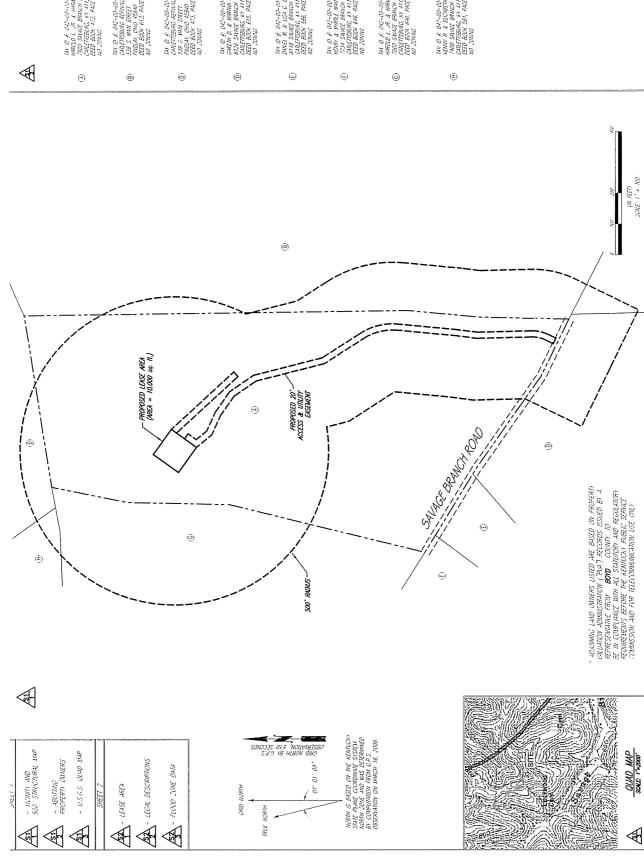
SAVAGE BRANCH/RAW LAND

SITE # HTGN-011

CONSTRUCTION DRAWINGS 12/27/06

MALET. GILLATI
ANT. GECHER 27, 2005
GOEGE BY: SA
OCECTE BY: SA
FF.
STI KAR.

C-1



## PARTNERSHIP

AN D F 047-03-050 A FROD L AS A HARDA STAN FROD SHAKE BANCH AD FROD SHAKE BANCH AD FROD SHAKE BANCH AD FROD SHAKE BANCH AD FROD SHAKE AD AD SANKA AD FROD AD AD SANKA AD FROD AD AD SANKA AD AD FROD AD AD SANKA AD FROD AD FROD AD AD SANKA AD FROD AD FROD AD FROD AD AD SANKA AD FROD AD FR

 $d.b.a. \ VERIZON \ WIRELESS$ 

AN ID 4, 042-09-04-09 CALETTSBURG RETINNO LLC 539 S. MAN STREET FABLAI, OND 458-0 NO 20NNG 613, PAGE 635 NO 20NNG

BN 9 # 042-00-00-006 D1 CALETISENA FERNAN U.C. 539 5, KNN STREET NUCLY, ONO 45340 DEED BOOK 473, PUGE 606 NO 20NAN

Land Surveyus and Consulting Engineers Po Box 17846 2315/2315 Collected Disc. Lassing, 19 10217

From (102) 853-866 (202) 656-5111

For (102) 825-826 (203) 656-5111

F.S. Land Company T. Alan Neal Company

TAY 10 # 042-00-00-05501 GARTH D. & MARTH BLEWS BLO SUNKE BRACH ROU CARETTSBACK, NY 11739 CARETTSBACK, NY 11739 CARETTSBACK, STATES

SITE NUMBER:

TAY 10 1, 012-00-053 02

DANEL M. N. LISA G. LANE)

3118 SANAGE BRANCH RD

GATHETSBURG, NY 11129

GATHE BOWN 555, PAGE 558

NO ZONING

BITE SHAGE BRINCH RD CARETTSBURG, KY 11129

SIE ACORESS:

SHACE BRANCH

SITE NAME:

AREA = 10,000 sq. 11.

499K 35K37

TAY 10 4: 042-00-005-005 HENRY & MPRIE MANSKO 7734 SWIETE BRANCH RD CANTETSBURG, NY 11129 NO ZOWIG NO ZOWIG

PROPERTY DITMER

HAROLD L. JR. & HARNEDA STOWE 7900 SAINGE BRANCH RD CALETISBURG, KY 41129

AK 0) E. 047-00-00-05566
HARDU L. JR. & HARIEM STONE
7500 SHIREE BRANCH RD
GAILLITEBRAG, NY 41129
RELD BRON G-66, PHOT 114
NO ZONNE

TAX PARCEL NUMBER: 042-00-00-053.00

TAY TO # 00-00-006.00

FRANK A. ELLEGHT E. BENNS
7400 SHINEE BENNSH BO
CHIETTSHINE, NY 11129
DEED BOWN 591, FIGE 170
NO 201906

09.14.06 :3/10 CHKD B): 6901-90 FSII FSTAN PROJECT NO.: SHC BE NNI.

DEED BOOK 473, PAGE 604

SOURCE OF TITLE:

SHEET 1 OF 2

REVISIONS:

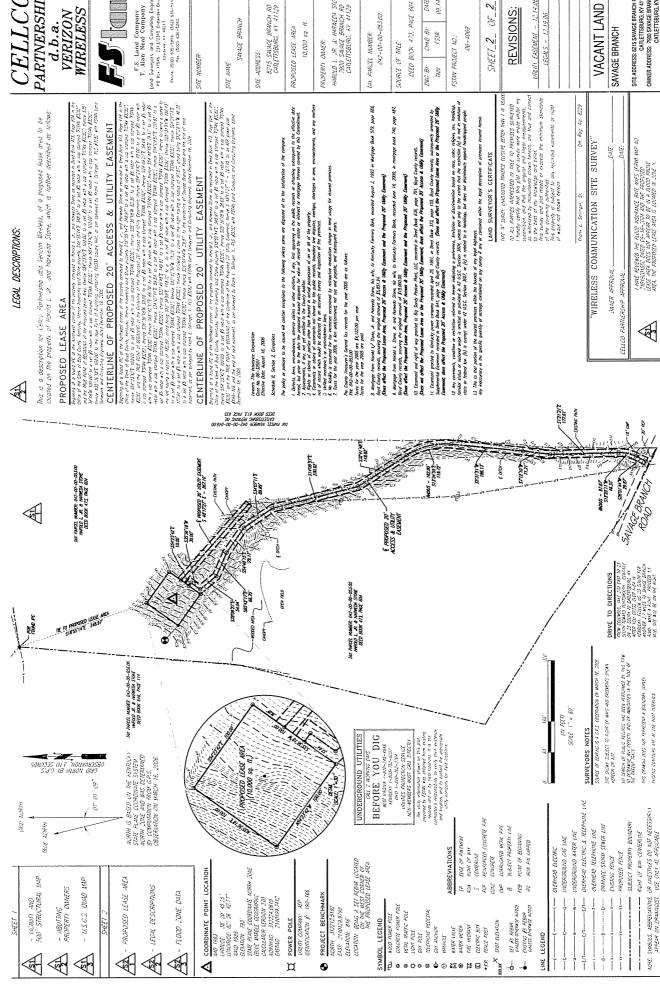
UTILITY EASEMENT - 12,14,06

LEGAS - 12.19.06

SAVAGE BRANCH

SITE ADDRESS: R215 SAVAGE BRANCH RD
CATLETTSBURG, KY 41129
OWINER ADDRESS: 7900 SAVAGE BRANCH RD
CATLETTSBURG, KY 41129

U.S.G.S. 7 1/2 MINUTE OUND MAP OF BURNAUM, AY



## **PARTNERSHIP** CELLCO

F.S. Land Company T. Alan Neal Company

Land Surveyors and Consulting Engines PO Fer 17546 2313/2315 Cottenden Dive Leusein, RY 40217

Front, (502) 635-5265 (502) 536-5111 For: (502) 636-5263

SAMME BRANCH

SIE ADDRESS:

8215 SAIAGE BRANCH RD CAILETTSBURG, KY 41129 PROPOSED LEASE AREA:

10,000 sq. ft.

PROPERTY DINGR.

HAROLD I. JR. & HARNEDA STONE 7900 SAINGE BRANCH RD CATETTSBURG, KY 41129

TAX PARCEL NUMBER:

042-00-00-053.00

CHAD BY-

09.14.06

F55F

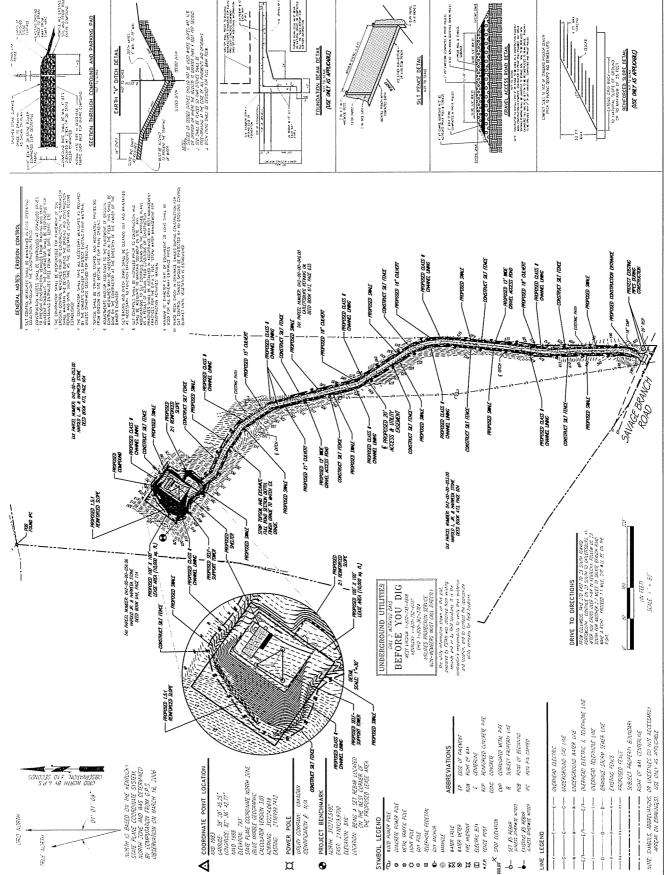
6905-90

DEED BOOK 473, PAGE 604

REVISIONS:

UTILITY EASEMENT - 12,14,06 LEGALS - 12, 19,06

VACANT LAND SAVAGE BRANCH SITE ADDRESS: 821S SAVAGE BRANCH HD CATLETTSBURG, KY 41129 OWNER ADDRESS: 7930 SAVAGE BRANCH RD CATLETTSBURG, KY 4112



## **PARTNERSHIP** CELLCO

## $d.b.a. \ VERIZON \ WIRELESS$



Phane (502) 635-5886 (502) 636-5111 For (503) 636-5263 Land Surveyors and Consulting Engine PO 82x 17546 2333/2335 Chiensen Dis Languille, NY 40217 F.S. Land Company T. Alan Neal Company

SITE NUMBER

SHACE BRINCH SITE MAKE PALTIE BALL STATE TO BUILDING MONEY (IN TOUR CONTRACT CONTRACT COMMENT COMMENT) PARTIES OF ACTIVITIES OF MONEY CONTRACTORS AND ACTIVITIES OF CONTRACTORS AND

3275 SHIMOE BRANCH RD CAILETTSBURG, NY 11129 SITE ADDRESS: 

PROPOSED LEASE AREA

10,000 sq. 11.

PROPERTY OBMER:

HAROLD I. JR. & HARIKDA STONE 7900 SAIMOE BRANCH RD CALETTSBURG, KY 11129

042-00-00-05300 TAX PARCEL NUMBER

DEED BOOK 473, PACE 604 SOURCE OF TITLE:

06.15.06 CHID BY: FSSF ASVI

DIE BE

05-3776 FSTAV PROJECT NO.:

SHEET\_1\_ OF\_1

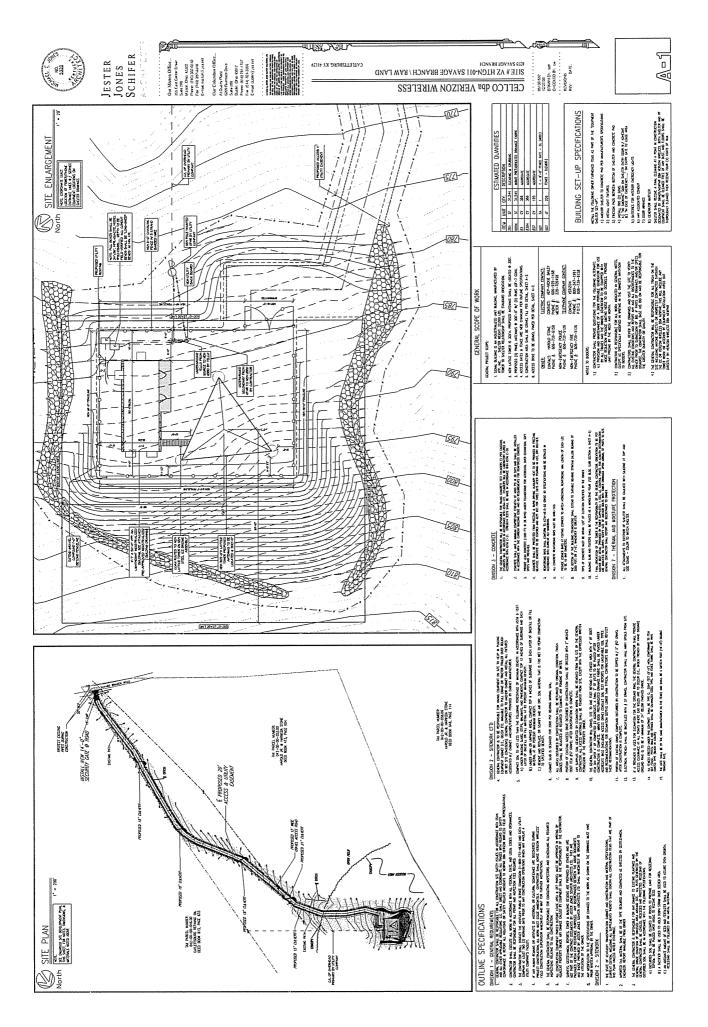
REVISIONS:

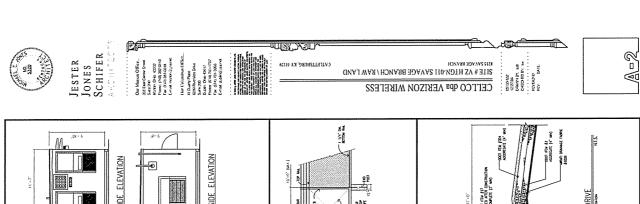
SITE/OHNER ADDRESS - 12.19.06

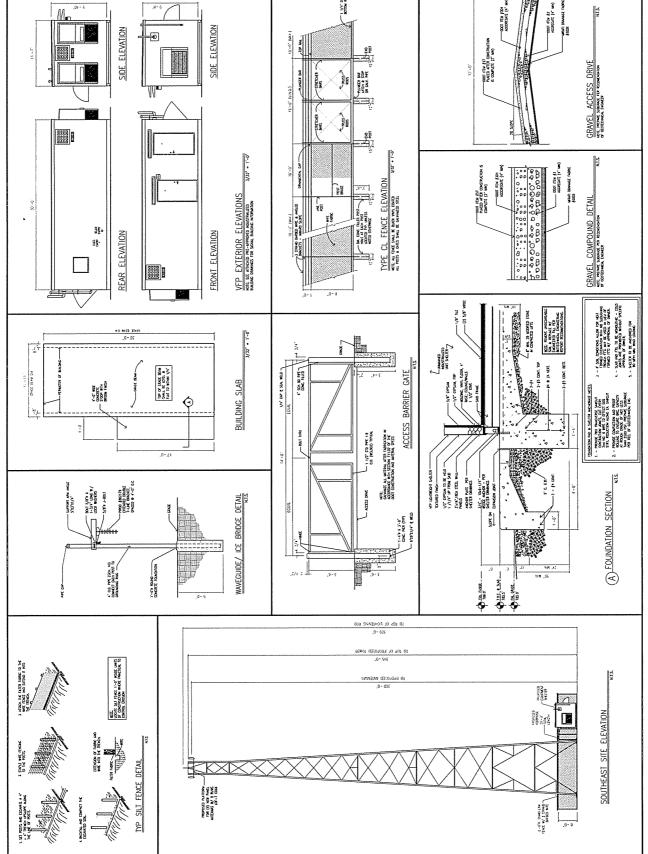
GRADING AND DRAINAGE PLAN

SAVAGE BRANCH

SITE ADDRESS: B215 SAVAGE BRANCH RD CATLETTSBURG, KY 41129 OWNEH ADDRESS: 7200 SAVAGE BRANCH RD CATLETTSBURG, KY 41129







STIZE WAY AZ HIGH-OIT SYAYGE BRANCH / RAW LAND

CELLCO der Verizon Wireless

Jones Schifer JESTER

9

Ó 100

MOTE CONSUME DACE LUCKED TO THE CONTRACT OF TH

WITE CONDAMIT DACE LIDERON OF STANKEN LAKE W. STANKE LAKE W. STANKEN LIDERING ON SCILLE BOMMAS.

TOWER GROUND BAR

62 SOLD BASE TANED TO COPPER CHOUND WAE TO TOMER CHOUND RING CROUND BUSS BUR KIT, MOREN UCBKIT-DATA

CONTRACTOR SMAL WET STIT PROR TO BEDING AND THALKNOTT HARSTET WITH MAL CONDITIONS WHO THAT HAS SENSE STATE AS TROUGHS OF CONTRACTOR OF DEBING OF HOS OF CONTRACTOR OF WASHES WAS WELLOW WAS SELVEN WITH THAT THE WASHES WASHES OF WASHINGTON OF

AU HECTROA, WOR SHALL COMPLY WITH THE OND BOADING COXE, THE LATEST DITTOR OF THE WITHOUT CLEEPING COXES, AND ALL PROPAGATE, LOUGE COXES AS A WANNEY, AND THE UTEST DITOR OF THE COCKNING SHITT HOW FIGHTH ACT.

ELECTRICAL SPECIFICATIONS

ALL WITTENS AND TOXPHORI FOR MICH LUCKFROTTES LOGARIDRES CLUMMION STREET 6 ANALYBLE SHALL BE AGNETTED AND STREET AND SMALL BOAR HE UIL LUCKE.

THE ELECTRICAL CONTRACTOR SAME OSTAN AND PAY TOR ALL MECESSAR BONGS, LICENSES AND CERTIFICATE OF THAN NOTICING NA

THE CONTRACT OF STATE OF THE CONTRACT OF THE C

SOLVED BUSS BUR ATTACHEDIF KIT

ULTONICA UPINE DOMAE, (II) A 700 TONE (II) Fr. 2 (I) JF DOLLO DW H Fr. ED 46. - ME 49 ME DF TO DOMMET TON. PROPOSE SORMET DODGE, C. M. ED 40 - ME 49 ME SF MAT DE SKOWET. POM A pass awar havis comp to securious us strate to have process according a fine of the strategy of the strategy of the strategy of the strategy of the securior with securior to the strategy and securior secur

> E sua coescita

Ing. Expressions swull do all coffing, coacher, de connected and inflore requests for any work models find broken. Let sylver is findly half to for stackboak professed of the Buldarg. If a foosit first coordination awards sylver seconds from to coffine.

WE SHALL BE CONTROLLED AND RECURSION STEELS FOR THE PROJECT FOR WE FRANTIS.

JAKES SHALL BE THEN/THEN OR SHALL ALLIMAN CONDUCTIONS WILL MOT BE FRANTIS.

WE AND KLI HORT FRANK, GAILES, DANIED ON ALL MEDWARD TO SHALL BE FRANTIS.

ILLEPICAL CONTROLLED SHALL DO ALL PORT AND CONTROLLED TO ALL MEDWARD TO SHALL BE FRANTIS.

DEFINICAL CORNELIES SHILL KECHOO ALL FEED DANGES IN ISS RICK AS PROJECTES JAQ, UVUN CERMENTON, SHILL THEN HEEF DIE HOWEN THE COUNCIL TO POINTS SANNED HEEF DANGES. SHILL HOW DECONNETS SHIPL BANGES ARM OF THE PRIMACACHICAS SANNE DANGES AND THE PROJECT AND ROUNDS THAN THE AND EXCENSEST AN REQUING TO RECKET FIRST THAT SANDES.

-Pic Editibious Concess

KTS.

UTILITY TRENCH

AL CRADICE CONCIDES SHILL SE VICTHICA, CONFESSOR THE, ACLIDICE THEIR AND CRADIO BAS PRINCE CAS (TROUGH AND MYSS CIAJE STILL LOSS AT ALL LOCATOS SIDRED WITH CHARM PAUTO 1/2" BOTH, MAS AND SEN WORTHS, ALL LICTRICAL PRODUCTS, THOM SITHES, 2-PAGE LIDAG-SHRILL COPPOSITION, OF PRINCED (DALL).

DEFINICAL CONTRACTOR SAME COORDANTE DECINICAL SERVICE WITH OTHER AND PONTE COMPANT AND PROTOC. WE SEEK (WETERAL AND MECESARY TO COMPLETE THE SERVICE ACCLOUNCE THE THAL COMPLETIONS TO THE LAST SEEK ACCLOUNCE THE THAL COMPLETIONS TO THE LAST SEEK.

ILCIRCU, CORTACION SWIL COORDANIE TILPHOME SENVEE WIN THE OWNER AND TELEPHOME COMPANY. PPOVOE ALL WORE (MITERA, AND LASOR) RECESSARY FOR A COLORIER AND DETENTION TILPHOME SERVEE. IT SHILL BE THE RESPONDENCY OF CONTROLING MATHEM, TELEPRONE OF OTHER COMMUNICATION SYSTEMS REQUIRED. SERVING PRINTED TO GROW AND PAY FOR ANY PICKALL FOR THER WORK.

LILITER, LOTHERIDA SUN PROME STIL CONNOCE CHEEK LEARDER ALL PROCEEDING WISSEN GROON FOR CHEEK CHEEK ACCOUNT OF CHEEK CHEEK A CONSIDERATION OF CHEEK A CHEEK A

ALL NON-CLARIORI-CLARIONIC MEDLE PLATS OF THE STSTEM SIMIL BE PROPERTY CROUNCED PER NEC.

ELECTRICAL KEYNOTES

WORTE STATE

ð

**@**-Θ











On the man and the state of well and the state of the sta

GROUNDING & UTILITY PLAN





MOTE CACAND SHELTER & TONES
RE-BAN TO THE CROUND INCO &
FOCUMEN OF STORY
RANGE TOWNS FOR THE CACANO INCO
(CAC-MILLOR DE, TAN) PER
STORY MOST AND & 250.25 OF THE
TONS MIC.

TEST WELL DETAIL

MITEM, IDEMERIA MO NGALARION SMAL DE CARAMITED FOR A PERCO OF ON TAM FINAL DIE OF CACETIMELE, DETECTS MICH APPUR DARMS THAT PECCO SMAL DE CORRECTED PT THIS CONTROLION AT HIS DYPOGE.

alcipou, compactor sum, bumaina a casan safe at al tais and, upon compacton of the frozest Sum redorf all of his 1805, Egopheria and debre.

CONTRACTOR SALL HOOK UP OWNER-PROVIDED RECTORER BAYS.







(BACK VIEW)

(FROMI VIEW)

Dar Des Ceditodo se 17-67a Cocceste Audio Po-



-0) 1 1/C futs 10 1-10 H

Can Table

SPROFE ACT D
STREAM ACT B
STREA

The ma

TO DE

0

LICE ATTR FOR ... WAS TO UNCOME.

2 20 10 10 1120 12 12 12 12 12 12 12 12 12 12 12 12 12		10   10   12   12   12   12   12   12		•	5	•					2	5
10   RESTREA   2   20   12   14   15   15   15   15   15   15   15	10 RECEPT 1 20 12 15 10 10 10 10 10 10 10 10 10 10 10 10 10	10 ACT CO # 1 20 12 1	55	٧.	ร	5	ALCIE DE PI	16	=	2	2	BATTER CHARGE
10 SECTION 12 15 10 10 10 10 10 10 10 10 10 10 10 10 10	10 REFIERS #7 22 15 10 10 REFIERS #4 25 10 10 REFIERS #4 25 10 10 TONER LEAT CONTRACE \$342 20 10 10 TONER LE	10 exteres #7 22 15 10 10 10 exteres #7 22 15 10 10 10 10 exteres #7 22 15 10 10 10 10 10 10 10 10 10 10 10 10 10	17	-			L	18	-	2	12	RECEPTACLES
0   electricity   22   4   10   10   10   10   10   10   10	10 eterror p. 22.4 i 2.9 i 0 10 eterror p. 22.2 i 2.9 i 0 12 terroror p. 22.2 i 0 i 0 12 terrororor 23.2 i 0 i 0 10 impa und conteau 23.2 i 0 i 0 i 0 10 impa und conteau 23.2 i 0 i 0 i 0 10 impa und conteau 23.2 i 0 i 0 i 0 10 impa und conteau 23.2 i 0 i 0 i 0 10 impa und conteau 23.2 i 0 i 0 i 0 10 impa und conteau 23.2 i 0 i 0 i 0 10 impa und conteau 23.2 i 0 i 0 i 0 10 impa und conteau 23.2 i 0 i 0 i 0 10 impa und conteau 23.2 i 0 i 0 i 0 10 impa und conteau 23.2 i 0 i 0 i 0 10 impa und conteau 23.2 i 0 i 0 i 0 10 impa und conteau 23.2 i 0 i 0 i 0 10 impa und conteau 23.2 i 0 i 0 i 0 10 impa und conteau 23.2 i 0 i 0 i 0 10 impa und conteau 23.2 i 0 i 0 i 0 10 impa und conteau 23.2 i 0 i 0 i 0 10 impa und conteau 23.2 i 0 i 0 i 0 i 0 i 0 i 0 i 0 i 0 i 0 i	10 exerce p	19	7	3			20	-	٦	9	bretorb #
10 electron 12 26 2 30 10 10 12 12 10 10 10 12 12 10 10 10 12 12 10 10 10 10 10 10 10 10 10 10 10 10 10	10 Effects 12 20 10 10 10 10 10 10 10 10 10 10 10 10 10	10 Secret 1-2 10 10 10 10 10 10 10 10 10 10 10 10 10	21	1			_	2	~	^	2	et concern
2 30 10 REFROR #4 20 10 1 1 1 2 1 1 1 1 1 1 1 1 1 1 1 1 1	2 30) 10 REFIGEOR #4 20 10 1 1 1 2 1 2 1 2 1 2 1 2 1 2 1 2 1	2 30) 10 secrete 14 23 24 20 10 1 2 30 10 2 30 10 2 30 10 2 30 10 3 30 10 3 30 10 3 3 3 3 3 3 3 3 3	23	7	3			24	1-	T	Γ	
2 30 10 Threst Lord Control 12 20 10 10 12 12 12 12 12 12 12 12 12 12 12 12 12	1 20 10 Tongs and Confidence 20 10 10 10 10 10 10 10 10 10 10 10 10 10	1 20 10 10 10 10 10 10 10 10 10 10 10 10 10	25	٠	Į,			26	~	Ω	9	RESTREE AS
1 20 12 DECEMBEROR 20 2 30 10 10 2 30 10 10 10 10 10 10 10 10 10 10 10 10 10	1 120 12 Enemeators 150 2 50 1	1 120 12 a demokuse 2 20 10 tepro ucat contact 221 2 10 10 2 20 10 tepro ucat contact 221 2 10 10 2 2 10 10 tepro ucat contact 221 2 10 10 10 10 10 10 10 10 10 10 10 10 10	27	•	3			8	┢	İΤ	_	
2 30 10 there cost costrol. 23 2 2 30 10 10 2 2 2 2 2 2 2 2 2 2 2 2 2 2 2 2	2 30 10 10mt9 upof covingle 31 2 30 10 10 10 10 10 10 10 10 10 10 10 10 10	2 Joj 10 Tones Lond Controder 2 Joj 10 To	53	-	OΖ		DEHYDRATOR	R	~	2	2	HECKER #7
2 2 20 10 10 10 10 10 10 10 10 10 10 10 10 10	31 ( 2) 10 ( ) ( ) ( ) ( ) ( ) ( ) ( ) ( ) ( ) (	2	7	,	\$			32		-	-	ormorn fe
			7	•	3			Ė		3	5	ACTIVITY TO
			35	П				38	-	Н		
			S					27	-	Н	Γ	
			8	Г		L		Į0¥	-	Н	Г	
			₹					42	-	Н	Г	
							1	Ĺ			L	





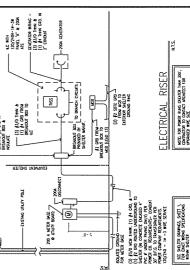


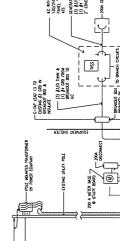


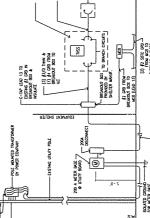
UTILITY SERVICE SUPPORT FRAME

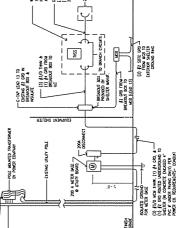
(전) 스마

## 









C-LP (500 13 TO ESCHOOL POX & SECTION POX &			Section for the section of the secti	Figure 1700 From 1008 From	2 8	GROUND RAFE	ELECTRICAL RISER	
	EISTING WUTT POL	TOD A WITH BOARD TOO SOON		- 5	OUTID FROM OUT THE BUST	\$ \$400 was them, (1) \$4 ard, &— \$ \$100 mail to be a mail	F BFL, 10 FAMSLONES PR MER COMPMY REGURENESTS. 9/740 ~ 10 ~ 3 WSE SERVEE	

H choung yet construction of the construction

CO SOL O PC SOLO BOTO D O SV C NC COOM ENTO TO NCTO

The state of the s	(1) \$1/0 THM & (1) \$1		PERIOD TO TO BOWCH CREATS	12 ceo (1804—5 Becund 1604 10 WG8 (1500 13)	(1) (1) (2) (2) (2)
	PUENT SHELTER	_ (			
POL WANTO TRAKSTORMER BY PONER COMPANY	TOJ JULIJA GOLE	Z Z XXX	<b></b>		Ť
Prout w	— ENSTAG	O UTUT BOXE	<u></u> 		Ī
		80	-0.	5	Ĵ
I		<del></del>			