JUN 1 4 2007

PUBLIC SERVICE COMMISSION

# EAST KENTUCKY NETWORK

d/b/a

APPALACHIAN WIRELESSS

# HINDMAN CELLULAR TOWER APPLICATION

**KNOTT COUNTY, KY** P.S.C. CASE # 2007-00207

# RECEIVED

JUN 1 4 2007

PUBLIC SERVICE COMMISSION

Notification/Response From County

Copies of Cell Site Notices.

Universal Letter of Soil Bearing Analysis.

Kentucky Airport Zoning Commission Application.

Tower Design

FASpproval/Notice of Proposed Construction.

Audited Financial Statements.

Driving directions and Map to Suitable Scale.

Deed/Lease Agreement for Proposed Site.

Survey of Site Signed/Sealed by Professional Engineer Registered in State of Kentucky.

Site Survey Map with Property Owners identified in Accordance with PVA of County.

Vertical Profile Sketch of Proposed Tower.



# COMMONWEALTH OF KENTUCKY BEFORE THE PUBLIC SERVICE COMMISSION

In the matter of:

THE APPLICATION OF EAST KENTUCKY NETWORK	)
LIMITED LIABILITY COMPANY FOR THE ISSUANCE	)
OF A CERTIFICATE OF PUBLIC CONVENIENCE AND	) CASE No 2007-00207
NECESSITY TO CONSTRUCT A TOWER IN KNOTT	)
COUNTY KENTUCKY)	

In case number 91-002 East Kentucky Network, LLC, formerly Mountaineer Cellular Limited Liability Company was granted a Certificate of Public Convenience and Necessity by the Kentucky Public Service Commission to construct and operate a cellular radio telecommunications system for KY RSA 10.

In an effort to improve service in Knott County, East Kentucky Network, LLC Pursuant to KRS 278.020 Subsection 1 and 807 KAR 5:001 Section 9 is seeking the Commission's approval to construct a tower near Hindman in Knott County, Kentucky. The proposed tower will be a 300 foot self-supporting tower located approximately one half mile north of Hindman in Knott County, Kentucky with coordinates being (37°20'26'N 82°58'33"W). A map and detailed directions to the site can be found in Exhibit 8.

East Kentucky Network LLC merger documents were filed with the Commission on February 2, 2001 in Case # 2001-022.

FAA and Kentucky Airport Zoning Commission approvals have been applied and these applications are enclosed as Exhibit 4 and 6.

No Federal Communications Commission approval is required prior to construction of this facility. Once service is established from this tower we must immediately notify the Federal Communications Commission of its operation. Prior approval is needed only if the proposed

facility increases the size of the cellular geographic service area. This cell site will not expand the cellular geographic service area.

A geologist was employed to determine soil and rock types and to ascertain the distance to solid bedrock. The geotechnical report is enclosed as Exhibit 3

A copy of the tower design information is enclosed as Exhibit 5. The proposed tower has been designed by engineers at Allstate Tower Inc of Henderson, Kentucky and will be constructed under their supervision. Their qualifications are evidenced in Exhibit 5 by the seal and signature of the registered professional engineer responsible for this project.

The tower will be erected by A & D Communication of Cattlesburg, Kentucky. A & D has vast experience in the erection of communications towers.

Enclosed, and should be filed with Exhibit 10 is a survey of the proposed tower site signed by a Kentucky registered professional engineer. There is no structure within 500 feet of the proposed tower as indicated in this enclosure. Exhibit 2 is a list of all Property owners or residents according to the property valuation administrator's record who reside or own property within 500 feet of the proposed tower in accordance with the Public Valuation Administrator'. No other properties are contiguous with East Kentucky's property.

Exhibit 12, back of folder, contains a vertical sketch of the tower supplied by Coleman Engineering.

Pursuant to 807 KAR5:063 Sections1 (1)(L) and Section 1(1)(n)(1) all affected property owners according to the property valuation administrator's record who reside or own property within 500 feet of the proposed Tower were notified by certified mail return receipt requested of East Kentucky Network, LLC's proposed construction and informed of their right to intervene. They were given the docket number under which this application is filed. Enclosed in Exhibit 2 is a copy of that notification.

Knott County has no formal local planning unit. In absence of this unit the Knott County

Judge Executive's office was notified by certified mail, return receipt requested of East Kentucky

Network Limited Liability Company's proposal and informed of their right to intervene. They

were given the docket number under which this application is filed. Enclosed in Exhibit 1 is a

copy of that notification.

East Kentucky Network, LLC will finance the subject Construction with earned surplus in its General Fund.

Estimated Cost of Construction 140, 000.00 Annual Operation Expense of Tower 12,500.00

Two notice signs meeting the requirements prescribed by 807 KAR 5:063, Section 1(2), measuring at least two (2) feet in height and four (4) feet in width and containing all required language in letters of required height, have been posted, one at a visible location on the proposed site and one on the nearest public road. The two signs were posted on June 8, 2007 and will remain posted for at least two weeks after filing of this application as specified.

Enclosed in Exhibit 9 is a copy of East Kentucky Network LLC's deeds to the site.

Notice of the location of the proposed construction was published on the second and third weeks of June in the Troublesome Creek Times. Enclosed is a copy of that notice in Exhibit 1. The Troublesome Creek Times is the newspaper with the largest circulation in Knott County.

The proposed construction site is on a very rugged mountaintop some feet from the nearest structure. Prior to construction the site was wooded.

Due to the steep hillside surrounding the proposed site, the property in close proximity is unsuitable for any type of development. East Kentucky Network LLC's operation will not affect the use of nearby land nor its value. No more suitable site exists in the area. A copy of the search area map is enclosed in Exhibit 8. No other tower capable of supporting East Kentucky Network LLC's load exists in the general area; therefore, there is no opportunity for co-location of our facilities with anyone else.

WHEREFORE, Applicant respectfully requests that the PSC accept the foregoing Application for filing, and having met the requirements of KRS [278.020(1), 278.650, and 278.665] and all applicable rules and regulations of the PSC, grant a Certificate of Public Convenience and Necessity to construct and operate the proposed tower.

The foregoing document was prepared by Janice Robinson, Technical Site Coordinator for East Kentucky Network d/b/a Appalachian Wireless. All related questions or correspondence concerning this filing should be mailed to East Kentucky Network, LLC d/b/a Appalachian Wireless, 101 Technology Trail, Ivel, KY 41642.

SUBMITTED BY:	Janice Robinson, Cell Site Coordinator	date: <u>06-08-04</u>	<b>7</b>
APPROVED BY:	Gerald Robinette, General Manager	DATE:	<b>**********</b>

#### **Contacts:**

Gerald Robinette, General Manager

Phone: (606) 791-2375, Ext. 111 Email: grobinette@ekn.com

Janice Robinson, Technical Site Coordinator

Phone: (606) 791-2375, Ext. 166 Email: jrobinson@ekn.com

#### **Mailing Address:**

East Kentucky Network, LLC. d/b/a Appalachian Wireless 101 Technology Trail Ivel, KY 41642



EAST KENTUCKY NETWORK

101 TECHNOLOGY TRAIL

IVEL, KY 41642

PHONE: (606) 874-7550

FAX: (606) 874-7551

F INFO@EKN.COM

:: WWW EKN.COM



VIA: <u>U.S. CERTIFIED MAIL</u>

June 8, 2007

Randy Thompson, Judge Executive Knott County Court House P. O. Box 505 Hindman, KY 41822-0505

RE: Public Notice-Public Service Commission of Kentucky (Case No. 2007-00207)

East Kentucky Network, LLC d/b/a Appalachian Wireless has applied to the Public Service Commission of Kentucky for a Certificate of Public Convenience and Necessity to construct and operate a new facility to provide cellular telecommunications service. The facility will include a 300 foot self supporting tower with attached antennas extending upwards, and an equipment shelter located approximately one half mile north of Hindman in Knott County, Kentucky with coordinates being (37°20'26"N 82°58'33"W). A map showing the location of the proposed new facility is enclosed. This notice is being sent to you because you are the present County Judge Executive of Knott County.

The Commission invites your comments regarding the proposed construction. You also have the right to intervene in this matter. The Commission must receive your initial communication within 20 days of the date of this letter as shown above.

Your comments and request for intervention should be addressed to: Executive Director's Office, Public Service Commission of Kentucky, P.O. Box 615, Frankfort, KY 40602. Please refer to Case No. 2007-00207 in your correspondence.

Sincerely,

Janice Robinson

Technical Site Coordinator

aruch Rolenon

enclosure

\* East Kentucky Network, LLC d/b/a Appalachian Wireless 101 Technology Trail Ivel, KY 41642

Phone: 606/874-7550 Fax: 606/791-2225



# Fax

To: Troublesome Creek Times		From:	JANICE ROBINSON
	ATT: Public Notice Advertising	NAME OF TAXABLE PARTY.	Accounting Department
Fax:	606-785-0105	Phone:	606-874-7550, Ext.166
Phone:	606-785-5134	Pages:	1 Pages (INCLUDING COVER
Re:	PUBLIC NOTICE ADVERTISEMENT	Date:	June 8, 2007

#### Nancy,

We would like to have the following public notice printed in **The Troublesome Creek** Times for the next two weeks. \**Please note our new billing address above.* 

The notice should state the following:

#### PUBLIC NOTICE:

RE: Public Service Commission of Kentucky (CASE NO. 2007-0000207)

Notice is hereby given that East Kentucky Network, LLC, dba Appalachian Wireless has applied to the Kentucky Public Service Commission to construct a tower on a ridge between Right Fork and Left Fork of Troublesome Creek, both being tributaries of the North Fork of the Kentucky River, approximately one half mile north of Hindman in Knott County, Kentucky. The proposed tower will be a 300 foot self-supporting tower with attached antennas extending upwards, and an equipment shelter (37° 20' 26" N 82° 58' 33" W).

If you would like to respond to this notice, please contact the Executive Director, Public Service Commission, 211 Sower Boulevard, P o Box 615, Frankfort, Kentucky 40602. Please refer to Case No. 2007-00207.

If you have questions about the placement of the above mentioned notice, please call me at 606-791-2375, ext. 166.

### Thank you, Janice Robinson

**Accounting Department** If you have any problems with this fax, please call 606/886-6007. The message above and the information contained in the documents transmitted are confidential and intended only for the person(s) named above. Dissemination, distribution or copying of this communication by anyone other than the person(s) named above is prohibited. If you have received this communication in error, please notify us immediately by telephone and return the original message to us at the address listed above via regular mail. Thank you.

#### **LIST OF PROPERTY OWNERS**

Hindman Tower Site

(Near or Within 500 Feet)

Glenna Pine 750 East Main St. Hindman, KY 41822

Bobby W. & Tonya K. Jacobs P O Box 347 Hindman, KY 41822

> Coleen & Wayne Rolen P O Box 147 Hindman, KY 41822

Hindman Settlement School P O Box 844 Hindman, KY 41822

> Wallace Neice P O Box 41 Hindman, KY 41822

> Amanda Adams 898 East Main St. Hindman, KY 41822

> Lamar Slone P O Box 466 Hindman, KY 41822

EAST KENTUCKY NETWORK
101 TECHNOLOGY TRAIL
IVEL, KY 41642
PHONE: (606) 874-7550
FAX: (606) 874-7551
F INFO@EKN.COM
: WWW.EKN.COM



VIA: U.S. CERTIFIED MAIL

#### **PUBLIC NOTICE**

June 8, 2007

Lamar Slone P O Box 466 Hindman, KY 41822

RE: Public Notice-Public Service Commission of Kentucky (Case No. 2007-00207)

East Kentucky Network, LLC d/b/a Appalachian Wireless has applied to the Public Service Commission of Kentucky for a Certificate of Public Convenience and Necessity to construct and operate a new facility to provide cellular telecommunications service. The facility will include a 300-foot self-supported tower, with attached antennas extending upwards, and an equipment shelter to be located approximately one half mile north of Hindman in Knott County, Kentucky with coordinates being (37°20'26"N 82°58'33"W). A map showing the exact location of the proposed new facility is enclosed. This notice is being sent to you because you may own property or reside within a 500' radius of the proposed tower.

The Commission invites your comments regarding the proposed construction. You also have the right to intervene in this matter. The Commission must receive your initial communication within 20 days of the date of this letter as shown above.

Your comments and request for intervention should be addressed to: Executive Director's Office, Public Service Commission of Kentucky, P.O. Box 615, Frankfort, KY 40602. Please refer to Case No. 2007-00207 in your correspondence.

Sincerely,

Janicé Robinson

Technical Site Coordinator

anice Robinson

EAST KENTUCKY NETWORK

101 TECHNOLOGY TRAIL

IVEL, KY 41642

PHONE: (606) 874-7550

FAX: (606) 874-7551

' INFO@EKN.COM

: WWW.EKN.COM



VIA: U.S. CERTIFIED MAIL

#### PUBLIC NOTICE

June 8, 2007

Amanda Adams 898 East Main St. Hindman, KY 41822

RE: Public Notice-Public Service Commission of Kentucky (Case No. 2007-00207)

East Kentucky Network, LLC d/b/a Appalachian Wireless has applied to the Public Service Commission of Kentucky for a Certificate of Public Convenience and Necessity to construct and operate a new facility to provide cellular telecommunications service. The facility will include a 300-foot self-supported tower, with attached antennas extending upwards, and an equipment shelter to be located approximately one half mile north of Hindman in Knott County, Kentucky with coordinates being (37°20'26"N 82°58'33"W). A map showing the exact location of the proposed new facility is enclosed. This notice is being sent to you because you may own property or reside within a 500' radius of the proposed tower.

The Commission invites your comments regarding the proposed construction. You also have the right to intervene in this matter. The Commission must receive your initial communication within 20 days of the date of this letter as shown above.

Your comments and request for intervention should be addressed to: Executive Director's Office, Public Service Commission of Kentucky, P.O. Box 615, Frankfort, KY 40602. Please refer to Case No. 2007-00207 in your correspondence.

Sincerely,

Janice Robinson

Technical Site Coordinator

anice Robinson

EAST KENTUCKY NETWORK

101 TECHNOLOGY TRAIL

IVEL, KY 41642

PHONE: (606) 874-7550

FAX: (606) 874-7551

' INFO@EKN.COM

: WWW.EKN.COM



VIA: U.S. CERTIFIED MAIL

#### PUBLIC NOTICE

June 8, 2007

Wallace Neice P O Box 41 Hindman, KY 41822

RE: Public Notice-Public Service Commission of Kentucky (Case No. 2007-00207)

East Kentucky Network, LLC d/b/a Appalachian Wireless has applied to the Public Service Commission of Kentucky for a Certificate of Public Convenience and Necessity to construct and operate a new facility to provide cellular telecommunications service. The facility will include a 300-foot self-supported tower, with attached antennas extending upwards, and an equipment shelter to be located approximately one half mile north of Hindman in Knott County, Kentucky with coordinates being (37°20'26"N 82°58'33"W). A map showing the exact location of the proposed new facility is enclosed. This notice is being sent to you because you may own property or reside within a 500' radius of the proposed tower.

The Commission invites your comments regarding the proposed construction. You also have the right to intervene in this matter. The Commission must receive your initial communication within 20 days of the date of this letter as shown above.

Your comments and request for intervention should be addressed to: Executive Director's Office, Public Service Commission of Kentucky, P.O. Box 615, Frankfort, KY 40602. Please refer to Case No. 2007-00207 in your correspondence.

Sincerely,

Janice Robinson

Technical Site Coordinator

mice Rolinson

EAST KENTUCKY NETWORK 101 TECHNOLOGY TRAIL IVEL, KY 41642 PHONE: (606) 874-7550 FAX: (606) 874-7551

INFO@EKN.COM



VIA: <u>U.S. CERTIFIED MAIL</u>

#### PUBLIC NOTICE

June 8, 2007

Hindman Settlement School P O Box 844 Hindman, KY 41822

RE: Public Notice-Public Service Commission of Kentucky (Case No. 2007-00207)

East Kentucky Network, LLC d/b/a Appalachian Wireless has applied to the Public Service Commission of Kentucky for a Certificate of Public Convenience and Necessity to construct and operate a new facility to provide cellular telecommunications service. The facility will include a 300-foot self-supported tower, with attached antennas extending upwards, and an equipment shelter to be located approximately one half mile north of Hindman in Knott County, Kentucky with coordinates being (37°20'26"N 82°58'33"W). A map showing the exact location of the proposed new facility is enclosed. This notice is being sent to you because you may own property or reside within a 500' radius of the proposed tower.

The Commission invites your comments regarding the proposed construction. You also have the right to intervene in this matter. The Commission must receive your initial communication within 20 days of the date of this letter as shown above.

Your comments and request for intervention should be addressed to: Executive Director's Office, Public Service Commission of Kentucky, P.O. Box 615, Frankfort, KY 40602. Please refer to Case No. 2007-00207 in your correspondence.

Sincerely,

Janice Robinson

Technical Site Coordinator

anice Rolinson

EAST KENTUCKY NETWORK
101 TECHNOLOGY TRAIL
IVEL, KY 41642
PHONE: (606) 874-7550
FAX: (606) 874-7551
F INFO@EKN.COM
:: WWW EKN.COM



VIA: <u>U.S. CERTIFIED MAIL</u>

#### PUBLIC NOTICE

June 8, 2007

Coleen & Wayne Rolen P O Box 147 Hindman, KY 41822

RE: Public Notice-Public Service Commission of Kentucky (Case No. 2007-00207)

East Kentucky Network, LLC d/b/a Appalachian Wireless has applied to the Public Service Commission of Kentucky for a Certificate of Public Convenience and Necessity to construct and operate a new facility to provide cellular telecommunications service. The facility will include a 300-foot self-supported tower, with attached antennas extending upwards, and an equipment shelter to be located approximately one half mile north of Hindman in Knott County, Kentucky with coordinates being (37°20'26"N 82°58'33"W). A map showing the exact location of the proposed new facility is enclosed. This notice is being sent to you because you may own property or reside within a 500' radius of the proposed tower.

The Commission invites your comments regarding the proposed construction. You also have the right to intervene in this matter. The Commission must receive your initial communication within 20 days of the date of this letter as shown above.

Your comments and request for intervention should be addressed to: Executive Director's Office, Public Service Commission of Kentucky, P.O. Box 615, Frankfort, KY 40602. Please refer to Case No. 2007-00207 in your correspondence.

Sincerely,

Janice Robinson

Technical Site Coordinator

aniel Rolinor

EAST KENTUCKY NETWORK

101 TECHNOLOGY TRAIL

IVEL, KY 41642

PHONE: (606) 874-7550

FAX: (606) 874-7551

F INFO@EKN.COM

: WWW.EKN.COM



VIA: U.S. CERTIFIED MAIL

#### PUBLIC NOTICE

June 8, 2007

Bobby W. & Tonya K. Jacobs P O Box 347 Hindman, KY 41822

RE: Public Notice-Public Service Commission of Kentucky (Case No. 2007-00207)

East Kentucky Network, LLC d/b/a Appalachian Wireless has applied to the Public Service Commission of Kentucky for a Certificate of Public Convenience and Necessity to construct and operate a new facility to provide cellular telecommunications service. The facility will include a 300-foot self-supported tower, with attached antennas extending upwards, and an equipment shelter to be located approximately one half mile north of Hindman in Knott County, Kentucky with coordinates being (37°20'26"N 82°58'33"W). A map showing the exact location of the proposed new facility is enclosed. This notice is being sent to you because you may own property or reside within a 500' radius of the proposed tower.

The Commission invites your comments regarding the proposed construction. You also have the right to intervene in this matter. The Commission must receive your initial communication within 20 days of the date of this letter as shown above.

Your comments and request for intervention should be addressed to: Executive Director's Office, Public Service Commission of Kentucky, P.O. Box 615, Frankfort, KY 40602. Please refer to Case No. 2007-00207 in your correspondence.

Sincerely,

Janice Robinson

Technical Site Coordinator

anici Rolinson

EAST KENTUCKY NETWORK

101 TECHNOLOGY TRAIL

IVEL, KY 41642

PHONE: (606) 874-7550

FAX: (606) 874-7551

E'' 2'' INFO@EKN.COM

:: WWW.EKN.COM



VIA: U.S. CERTIFIED MAIL

#### PUBLIC NOTICE

June 8, 2007

Glenna Pine 750 East Main St. Hindman, KY 41822

RE: Public Notice-Public Service Commission of Kentucky (Case No. 2007-00207)

East Kentucky Network, LLC d/b/a Appalachian Wireless has applied to the Public Service Commission of Kentucky for a Certificate of Public Convenience and Necessity to construct and operate a new facility to provide cellular telecommunications service. The facility will include a 300-foot self-supported tower, with attached antennas extending upwards, and an equipment shelter to be located approximately one half mile north of Hindman in Knott County, Kentucky with coordinates being (37°20'26"N 82°58'33"W). A map showing the exact location of the proposed new facility is enclosed. This notice is being sent to you because you may own property or reside within a 500' radius of the proposed tower.

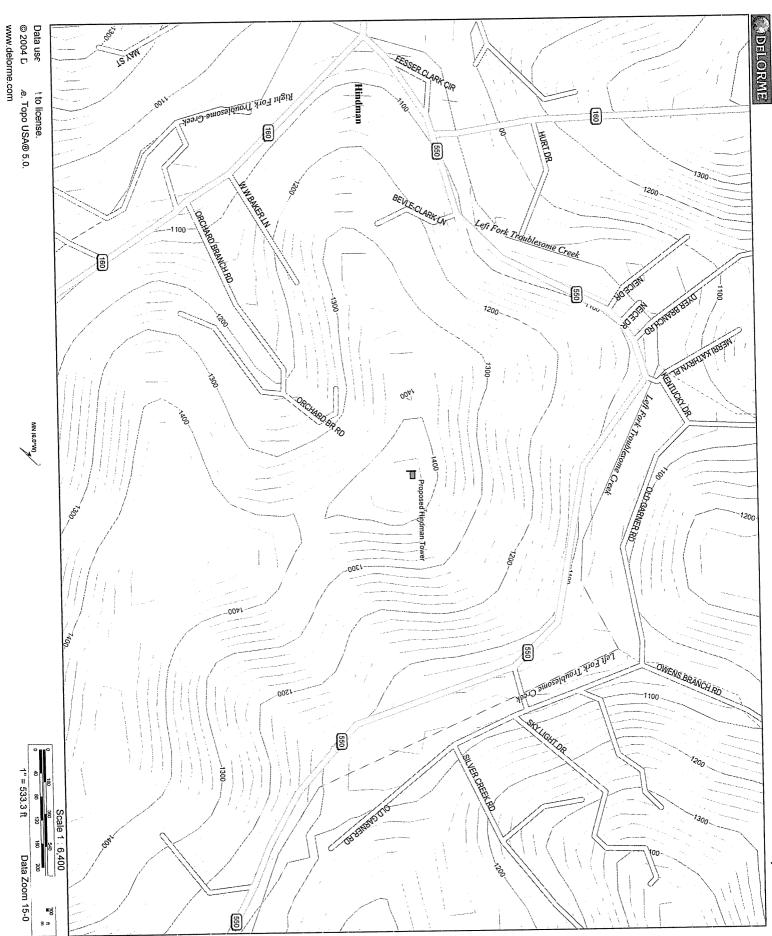
The Commission invites your comments regarding the proposed construction. You also have the right to intervene in this matter. The Commission must receive your initial communication within 20 days of the date of this letter as shown above.

Your comments and request for intervention should be addressed to: Executive Director's Office, Public Service Commission of Kentucky, P.O. Box 615, Frankfort, KY 40602. Please refer to Case No. 2007-00207 in your correspondence.

Sincerely,

Janice Robinson

Technical Site Coordinator



Topo USA® 5.0

#### WENDELL R. HOLMES, P.G.

120 Church Street Whitesburg, KY 41858 (606) 633-1511

March 8, 2007

Orchard Branch Tower Site

#### Purpose:

A site assessment was conducted for Appalachian Wireless on a tract of land located in Knott County near Hindman, Kentucky. The site of the proposed tower is now forestland. The purpose of this investigation was to determine the depth to bedrock and of what type of rock the bedrock consists.

#### Site Investigation:

The trenching method was used to determine the type of bedrock material at the proposed tower site. A Caterpillar 315 Excavator was used to expose the bedrock material. It is approximately 1.50 feet to the sandstone bedrock. (See attached page for descriptions of materials encountered.) The terrain in Knott County is moderately to very steep. The tower site is located on a ridge between Right Fork and Left Fork of Troublesome Creek, both being tributaries of the North Fork of the Kentucky River, approximately one half mile north of Hindman in Knott County. The sandstone formation below the tower site is approximately 20.00 feet thick, based on the information obtained from the site investigation and geological maps of the area.

#### Conclusions:

The proposed tower site is located on a knob in the area. The sandstone bedrock on the proposed tower site is part of the Breathitt Formation, and is middle to lower Pennsylvanian in age. Tests were not conducted to determine the load-bearing strength of the bedrock. However, it is apparent that the tower will be constructed on the sandstone bedrock formation.

The field work for this site was performed by Wendell R. Holmes, using generally accepted methods in the practice of geological science.

Wendell R. Holmes, P.G.

# WENDELL R. HOLMES, P.G.

# 120 Church Street Apartment 3 Whitesburg, Ky. 41858

# **Geologist Log**

Location: Orchard Branch Tower Site

Unit Thickness	Total depth	Strata	Description
0.50′	0.50′	Soil	Yellow and Brown
1.00′	1.50′	Shale	Brown, Soft and Weathered
20.00	21.50′	Sandstone	Brown and Gray, with occasional Shale Streaks

Kentucký:	TC 56-50E (Rev 02/0
Kentucky Transportation Cabinet. Kentucky Airport Zoning Commission. 200 Mero S APPLICATION FOR PERMIT TO CONSTRUCT OR ALTER INSTRUCTIONS INCLUDED	
	9 Latitude: 37 ° 20 ' 26 0 "  10 Longitude: 82 ° 58 33 0 "  11 Datum: NAD83 NAD27 Other  12 Nearest Kentucky City: Hindman County Knott  13 Nearest Kentucky public use or Military airport:  Wendell H Ford Airport  14 Distance from #13 to Structure: 16.0 mi  15 Direction from #13 to Structure: East  16 Site Elevation (AMSL): 1.458 00 Feet  17 Total Structure Height (AGL): 195.00 Feet  18 Overall Height (#16 + #17) (AMSL): 1.653.00 Feet  19 Previous FAA and/or Kentucky Aeronautical Study Number(s):  20 Description of Location: (Attach USGS 7 5 minute Quadrangle Map or an Airport layout Drawing with the precise site marked and any certified survey)
T White - Medium Intensity  Dual - Red & High Intensity White  White - High Intensity  Other	Site is located 0 4 mi (0 6 km) NE of Hindman (Knott). KY
8. FAA Aeronautical Study Number	
21 Description of Proposal:  The structure will include a 180' tower with top-mounted cellular antender.	nas (overall height of 195' AGL) The ERP will be 500 watts
22 Has a "NOTICE OF CONSTRUCTION OR ALTERATION" (FAA Form 7460- 同 No 同Yes, When May 22, 2007	) been filed with the Federal Aviation Administration?
CERTIFICATION: Thereby certify that all the above statements made by me are true. Concentration of the Ali Kuzehkanani/Dir of Engineering Printed Name and Title  PENALTIES: Persons failing to comply with Kentucky Revised Statutes (KRS 18050:Series) are liable for fines and/or imprisonment as set forth in KRS 183 990(3) in further penalties	22 May 2007  Date  83 861 through 183 990) and Kentucky Administrative Regulations (602 KAR
	Irman, KAZC Administrator, KAZC
Approved	

☐ Disapproved

#### Notice of Proposed Construction or Alteration (7460-1)

Project Name: EAST -000067323-07 Sponsor: East Kentucky Network, LLC

#### Details for Case: Hindman

Show Project Summary

Case Status						
ASN: 2007-ASO-2	572-OE	Date Accepted:	05/22/2007			
Status: Accepted		Date Determined:				
		Letters:	None			
Construction / Alteration	on Information	Structure Summar	у			
Notice Of:	Construction	Structure Type:	Tower			[
Duration:	Permanent	Structure Name:	Hindman			
if Temporary	: Months: Days:	FCC Number:				
Work Schedule - Start:	06/01/2007	Prior ASN:				
Work Schedule - End:	06/05/2007					
State Filing:	Filed with State					
Structure Details		Common Frequenc	y Bands			
Latitude:	37° 20' 26" N	Low Freq 806	High Freq 824	Freq Unit MHz	500	ERP Unit W
Longitude:	82° 58' 33" W	824 851	849 866	MHz MHz	500 500	W W
Horizontal Datum:	NAD83	869 896	894 901	MHz MHz	500 500	w
Site Elevation (SE):	1458 (nearest foot)	996	901	PIFTZ	300	**
Structure Height (AGL):	195 (nearest foot)	Specific Frequenci	ies			
Marking/Lighting:	None					
Other:						
Nearest City:	Hindman					
Nearest State:	Kentucky					
Traverseway:	No Traverseway					
Description of Location:	Site is located 0.4 mi (0.6 km) NE of Hindman (Knott), KY					
Description of Proposal:	A new 180' tower with top-mounted cellular antennas. Overall height will be 195'AGL.					

# LUKAS, NACE, GUTIERREZ & SACHS

CHARTERED

1650 TYSONS BOULEVARD, SUITE 1500 MCLEAN, VIRGINIA 22102 703 584 8678 • 703 584 8696 FAX

WWW.FCCLAW COM

RUSSELL D LUKAS
DAVID L NACE
THOMAS GUTIERREZ\*
ELIZABETH R SACHS\*
GEORGE L LYON, JR
PAMELA L GIST
DAVID A. LAFURIA
B LYNN F. RATNAVALE\*
TODD SLAMOWITZ\*
STEVEN M. CHERNOFF\*

CONSULTING ENGINEERS
ALI KUZEHKANANI
LEILA REZANAVAZ
OF COUNSEL
JOHN J MCAVOY\*
JK HAGE III\*
LEONARD S. KOLSKY\*
HON. GERALD S MCGOWAN\*
TAMARA DAVIS-BROWN\*

\*NOT ADMITTED IN VA

Writers Direct Dial (703) 584-8667 akuzehkanani@fcclaw.com

May 22, 2007

#### Via U.S. Mail

EXPRESS PROCESSING CENTER Federal Aviation Administration Southwest Regional Office Air Traffic Airspace Branch, ASW-520 2601 Meacham Blvd. Fort Worth, TX 76137-4298

Dear FAA Evaluator:

Enclosed is an FAA Form 7460-1 (Notice of Proposed Construction or Alteration) for a new 195' communications tower structure (180' tower plus 15' antenna/lightning rod) near Hindman (Knott), Kentucky. The site ("Hindman") is approximately 0.4 mi (0.6 kilometers) NE of town of Hindman.

The proponent, East Kentucky Network, LLC, is the licensee for Cellular Block B service in Kentucky 10 - Powell Rural Service Area (KY10B RSA), Market No. 452B. Transmit technology to be employed at this station is CDMA in the Cellular Band B frequency band (880 -890 MHz and 891 - 894 MHz); the maximum ERP is 500 Watts.

The transmitting systems at this site will be installed and maintained such that transmitter spurious radiation in the frequency range of 118 MHz to 137 MHz is attenuated at least 71 dB below the unmodulated carrier level.

Should you have any questions or require additional information, please do not hesitate to call the undersigned at the above identified telephone number.

Sincerely.

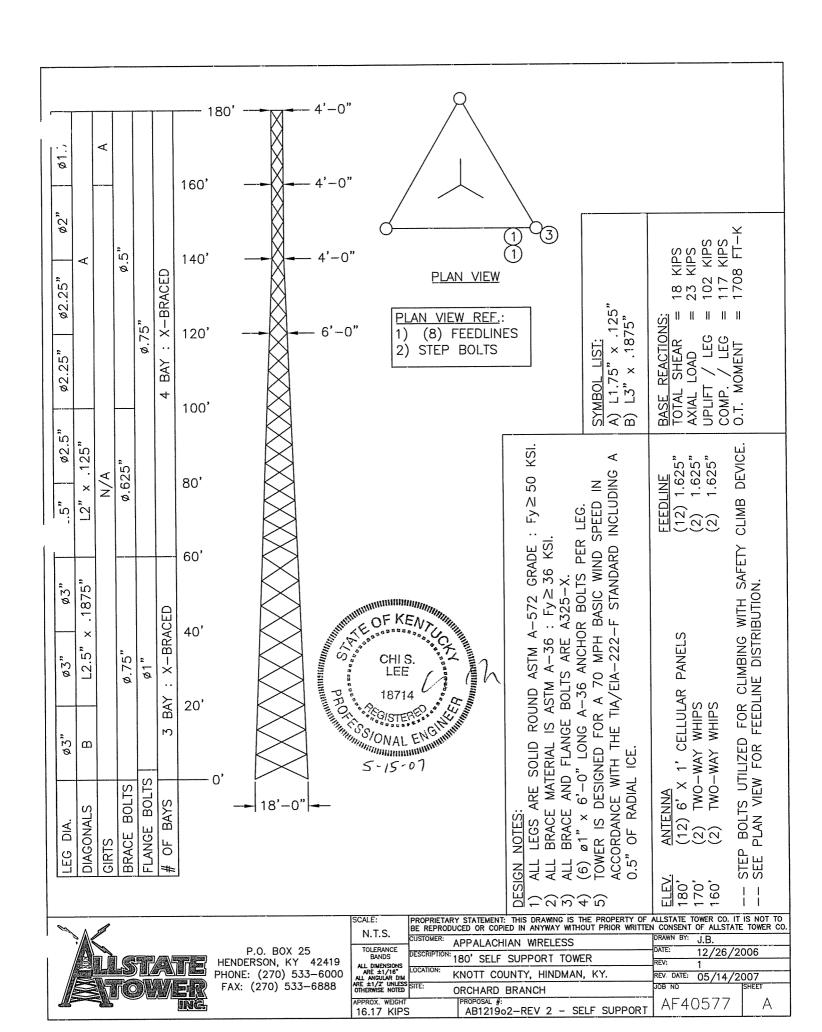
Ali Kuzéhkanani

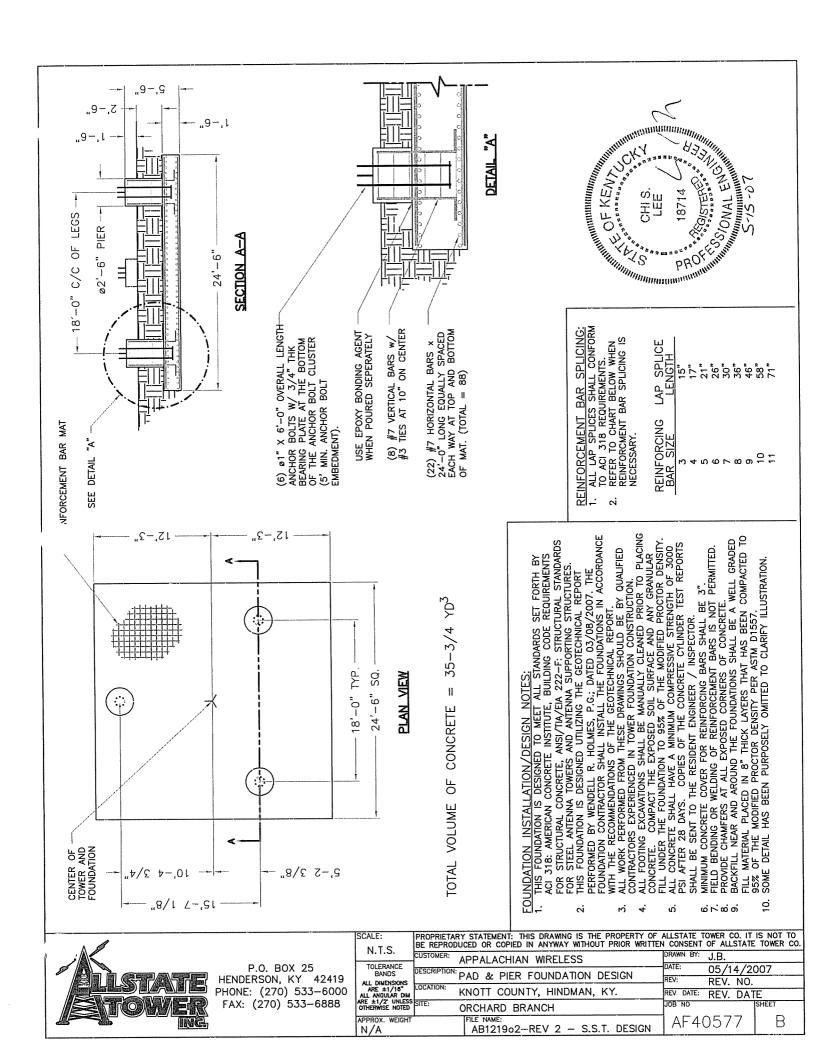
Director of Engineering

Enclosure

cc: East Kentucky Network, LLC

Attention: Marty Thacker and Gerald Robinett





# LUKAS, NACE, GUTIERREZ & SACHS

ARTERED

1650 TYSONS BOULEVARD, SUITE 1500 MCLEAN, VIRGINIA 22102 703 584 8678 • 703 584 8696 FAX

WWW.FCCLAW COM

RUSSELL D LUKAS
DAVID L NACE
THOMAS GUTIERREZ\*
ELIZABETH R SACHS\*
GEORGE L LYON, JR
PAMELA L GIST
DAVID A LAFURIA
B LYNN F RATNAVALE\*
TODD SLAMOWITZ\*
STEVEN M CHERNOFF\*

CONSULTING ENGINEERS
ALI KUZEHKANANI
LEILA REZANAVAZ

OF COUNSEL
JOHN J MCAVOY\*
J K HAGE III\*
LEONARD S KOLSKY\*
HON GERALD S MCGOWAN\*
TAMARA DAVIS-BROWN\*

\*NOT ADMITTED IN VA

Writers Direct Dial (703) 584-8667 akuzehkanani@fcclaw.com

May 22, 2007

#### Via U.S. Mail

EXPRESS PROCESSING CENTER Federal Aviation Administration Southwest Regional Office Air Traffic Airspace Branch, ASW-520 2601 Meacham Blvd. Fort Worth, TX 76137-4298

Dear FAA Evaluator:

Enclosed is an FAA Form 7460-1 (Notice of Proposed Construction or Alteration) for a new 195' communications tower structure (180' tower plus 15' antenna/lightning rod) near Hindman (Knott), Kentucky. The site ("Hindman") is approximately 0.4 mi (0 6 kilometers) NE of town of Hindman.

The proponent, East Kentucky Network, LLC, is the licensee for Cellular Block B service in Kentucky 10 - Powell Rural Service Area (KY10B RSA), Market No. 452B. Transmit technology to be employed at this station is CDMA in the Cellular Band B frequency band (880 -890 MHz and 891 - 894 MHz); the maximum ERP is 500 Watts.

The transmitting systems at this site will be installed and maintained such that transmitter spurious radiation in the frequency range of 118 MHz to 137 MHz is attenuated at least 71 dB below the unmodulated carrier level.

Should you have any questions or require additional information, please do not hesitate to call the undersigned at the above identified telephone number.

Sincerely,

Ali Kuzéhkanan

Director of Engineering

Enclosure

cc: East Kentucky Network, LLC

Attention: Marty Thacker and Gerald Robinett

#### Notice of Proposed Construction or Alteration (7460-1)

Project Name: EAST -000067323-07 Sponsor: East Kentucky Network, LLC

#### Details for Case: Hindman

Show Project Summary

Case Status

ASN:

2007-ASO-2572-OE

Status: Accepted Date Accepted:

05/22/2007

**Date Determined:** 

Letters:

None

**Construction / Alteration Information** 

Notice Of: **Duration:** 

Construction Permanent

if Temporary: Months: Days: 06/01/2007

Work Schedule - Start: Work Schedule - End:

06/05/2007

State Filing:

Filed with State

**Structure Details** 

Latitude: Longitude: 37° 20' 26" N 82° 58' 33" W

**Horizontal Datum:** 

NAD83

Site Elevation (SE):

1458 (nearest foot)

Structure Height (AGL): 195 (nearest foot)

Marking/Lighting:

None

Other:

**Nearest City: Nearest State:**  Hindman Kentucky

Traverseway:

No Traverseway

Description of

Site is located 0.4 mi (0.6 km) NE of Hindman

Location:

(Knott), KY

Description of Proposal:

A new 180' tower with top-mounted cellular antennas. Overall height will be 195'AGL.

**Structure Summary** 

Structure Type:

Tower Hindman

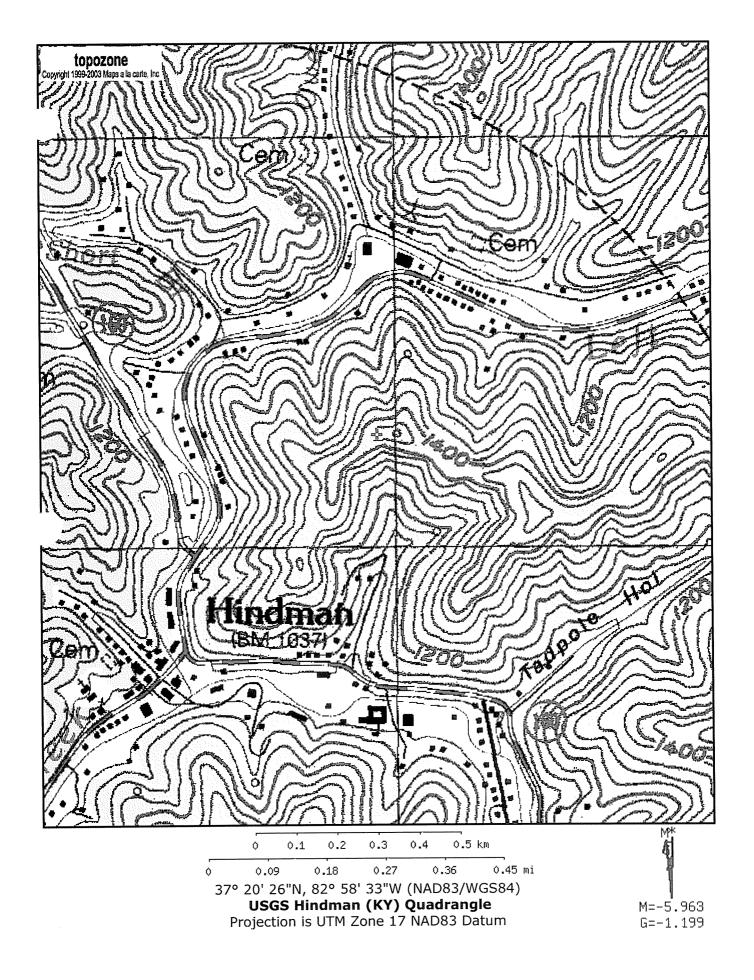
Structure Name:

FCC Number: Prior ASN:

**Common Frequency Bands** 

Freq Unit MHz **ERP Unit** Low Freq ERP 500 500 500 8888 MHz MHz 824 849 851 866 500 500

**Specific Frequencies** 



# EAST KENTUCKY NETWORK, LLC DBA APPALACHIAN WIRELESS

FINANCIAL REPORT

December 31, 2006

#### CONTENTS

	Page
INDEPENDENT AUDITOR'S REPORT ON THE FINANCIAL STATEMENTS	1
FINANCIAL STATEMENTS	
Balance sheets Statements of income Statements of members' equity Statements of cash flows Notes to financial statements	2 3 4 5-6 7-13
INDEPENDENT AUDITOR'S REPORT ON THE SUPPLEMENTARY INFORMATION	14
SUPPLEMENTARY INFORMATION	
Statement of income detail	15 and 16



#### INDEPENDENT AUDITOR'S REPORT

To the Members
East Kentucky Network, LLC
dba Appalachian Wireless
Ivel, Kentucky 41642

We have audited the accompanying balance sheets of East Kentucky Network, LLC, dba Appalachian Wireless as of December 31, 2006 and 2005 and the related statements of income, members' equity and cash flows for the years then ended. These financial statements are the responsibility of the Company's management. Our responsibility is to express an opinion on these financial statements based on our audits.

We conducted our audits in accordance with auditing standards generally accepted in the United States of America. Those standards require that we plan and perform the audit to obtain reasonable assurance about whether the financial statements are free of material misstatement. An audit includes examining, on a test basis, evidence supporting the amounts and disclosures in the financial statements. An audit also includes assessing the accounting principles used and significant estimates made by management, as well as evaluating the overall financial statement presentation. We believe that our audits provide a reasonable basis for our opinion.

In our opinion, the financial statements referred to above present fairly, in all material respects, the financial position of East Kentucky Network, LLC, dba Appalachian Wireless as of December 31, 2006 and 2005 and the results of its operations and its cash flows for the years then ended in conformity with accounting principles generally accepted in the United States of America.

Jones. Male i Mattingly Pic

Louisville, Kentucky March 15, 2007



# BALANCE SHEETS December 31, 2006 and 2005

ASSETS	2006	2005
CURRENT ASSETS Cash and cash equivalents Short-term investments Accounts receivable, less allowance for doubtful accounts of \$567,790 in 2006 and \$375,856 in 2005 Accounts receivable, members (Notes 5 and 6) USF receivable (Note 7)	\$ 2,818,346 46,271 2,802,673 37,612	\$ 1,046,669 43,803 1,560,267 3,149 589,913
Inventory Prepaid expenses Total current assets	1,584,039 173,657 \$ 7,462,598	1,056,766 143,547 \$ 4,444,114
PROPERTY, PLANT AND EQUIPMENT (Note 3)  Plant in service:     General support     MTSO equipment     Cell equipment     Paging equipment     Fiber ring     Unfinished plant  Less accumulated depreciation	\$ 18,914,927 13,354,875 39,339,797 3,321,068 6,471,128 657,524 \$ 82,059,319 33,358,066 \$ 48,701,253	\$ 10,633,736 11,934,434 34,785,982 3,320,416 6,245,412 3,992,696 \$ 70,912,676 27,810,940 \$ 43,101,736
OTHER ASSETS Investment in affiliated company, RTFC (Note 3) Intangible assets, net of accumulated amortization of \$2,646,913 in 2006 and \$2,179,654 in 2005 (Note 2) Other	\$ 862,394 4,497,032 27,550 \$ 5,386,976 \$ 61,550,827	\$ 875,133 4,623,855 28,669 \$ 5,527,657 \$ 53,073,507

LIABILITIES AND MEMBERS' EQUITY	2006	2005
CURRENT LIABILITIES  Current maturities of long-term debt (Note 3) Accounts payable Accounts payable, member (Notes 5 and 6) Accrued expenses Accrued state corporation taxes Customer deposits  Total current liabilities	\$ 1,200,000 1,166,909 2,899 2,113,530 232,157 317,603 \$ 5,033,098	\$ 48,033 851,643 2,936 1,457,463 85,989 291,380 \$ 2,737,444
LONG-TERM DEBT, less current maturities (Note 3)	13,000,000	13,297,220
MEMBERS' EQUITY	43,517,729	37,038,843

<u>\$ 61,550,827</u> <u>\$ 53,073,507</u>

# STATEMENTS OF INCOME Years Ended December 31, 2006 and 2005

	2006	2005
REVENUE	Ф 04.1 <i>СС</i> 200	m 00 000 570
Retail	\$ 24,156,320	\$ 20,908,570
Roamer	6,964,309	6,868,904
Long distance	155,046	177,350
Paging	852,011	1,039,429
Equipment sales, cellular	2,922,817	2,152,962
Equipment sales, paging	27,894	57,632
Other	3,065,078	2,359,809
Total revenue	\$ 38,143,475	\$ 33,564,656
EXPENSES		
Cost of cellular service	\$ 7,888,446	\$ 7,924,553
Cost of paging service	411,177	510,665
Cost of equipment sales, cellular	6,813,457	4,912,998
Cost of equipment sales, paging	58,755	78,428
Customer service	1,330,573	1,208,726
Billing	1,097,834	1,200,135
Selling	2,703,570	2,131,009
Maintenance	1,267,034	1,042,844
Utilities	454,008	354,870
Bad debts	800,268	672,263
Recovery of bad debts	(90,925)	(120,673)
Cell site rental	158,500	135,012
Taxes	565,271	257,247
Advertising	1,574,298	1,139,697
General and administrative	2,238,348	2,249,226
Occupancy	334,981	359,928
Depreciation	5,541,628	4,635,200
Amortization	508,526	495,241
Total expenses	\$ 33,655,749	\$ 29,187,369
Income from operations	\$ 4,487,726	\$ 4,377,287
OTHER INCOME (EXPENSE)	ф. 40.0 <i>c</i>	m 00.015
Interest income	\$ 49,052	\$ 23,915
Interest expense	(821,277)	(795,898)
Universal Service Fund income (Note 7)	3,716,602	589,913
Impairment of goodwill (Note 8)	Φ. 0.04/.055	(331,286)
	\$ 2,944,377	\$ (513,356)
Income before taxes	\$ 7,432,103	\$ 3,863,931
Kentucky corporation tax expense	399,157	170,197
Net income	\$ 7,032,946	\$ 3,693,734

The Notes to Financial Statements are an integral part of these statements.

# STATEMENTS OF MEMBERS' EQUITY Years Ended December 31, 2006 and 2005

					Peoples Rural	
					Telephone	
		Gearhart	Mountain		Coop-	
		Communi-	Tele-	Thacker-	erative	
	Cellular	cations	communi-	Grigsby	Corp-	
	Services,	Company,	cations,	Telephone	oration,	
	Inc.	Inc.	Inc.	Co., Inc.	Inc.	Total
Balance, January 1, 2005	\$ 6,781,309	\$ 6,781,309	\$ 6,781,309	\$ 6,781,309	\$ 6,781,308	\$33,906,544
Net income	738,747	738,747	738,747	738,746	738,747	3,693,734
Capital distributions	(112,287)	(112,287)	(112,287)	(112,287)	(112,287)	(561,435)
Balance, December 31, 2005	\$ 7,407,769	\$ 7,407,769	\$ 7,407,769	\$ 7,407,768	\$ 7,407,768	\$37,038,843
Net income	1,406,589	1,406,589	1,406,589	1,406,590	1,406,589	7,032,946
Capital distributions	(110,812)	(110,812)	(110,812)	(110,812)	(110,812)	(554,060)
Balance, December 31, 2006	\$ 8,703,546	\$ 8,703,546	\$ 8,703,546	\$ 8,703,546	\$ 8,703,545	\$43,517,729

# STATEMENTS OF CASH FLOWS Years Ended December 31, 2006 and 2005

	2006	2005
CASH FLOWS FROM OPERATING ACTIVITIES		
Net income	\$ 7,032,946	\$ 3,693,734
Adjustments to reconcile net income to net cash provided		
by operating activities:	c c 41 coo	4 (25 200
Depreciation	5,541,628	4,635,200 495,241
Amortization	508,526	331,286
Impairment of goodwill	<b></b>	3.31,200
Changes in assets and liabilities, net of the effects of investing and financing activities:		
(Increase) in accounts receivable	(1,242,406)	(78,367)
Decrease in accounts receivable, members	(34,463)	51,248
(Increase) decrease in USF receivable	589,913	(589,913)
(Increase) in inventory	(527,273)	(230,130)
(Increase) decrease in prepaid expenses	(30,110)	5,012
(Increase) decrease in other assets	13,858	(646)
Increase (decrease) in accounts payable	315,266	(291,123)
Increase (decrease) in accounts payable, member	(37)	2,332
Increase in accrued expenses	656,067	339,038
Increase in accrued state corporation taxes	146,168	85,989
Increase in customer deposits	26,223	139,030
Net cash provided by operating activities	\$ 12,996,306	\$ 8,587,931
CASH FLOWS FROM INVESTING ACTIVITIES		
Purchase of property, plant and equipment	\$ (11,182,411)	\$ (11,469,668)
Purchase of intangible assets	(340,437)	(299,159)
Proceeds from sale of short-term investments	(2,468)	56,197
Net cash (used in) investing activities	\$ (11,525,316)	\$ (11,712,630)
CASH FLOWS FROM FINANCING ACTIVITIES		
Capital distributions	\$ (554,060)	\$ (561,435)
Proceeds from long-term borrowings	14,200,000	3,450,000
Payments on long-term borrowings	(13,345,253)	(832,731)
Net cash provided by financing activities	\$ 300,687	\$ 2,055,834
Net increase (decrease) in cash and cash equivalents	\$ 1,771,677	\$ (1,068,865)
Cash and cash equivalents:		
Beginning	1,046,669	2,115,534
Ending	\$ 2.818.346	\$ 1.046.669

# STATEMENTS OF CASH FLOWS (Continued) Years Ended December 31, 2006 and 2005

	2006	2005
SUPPLEMENTAL DISCLOSURE OF CASH FLOW INFORMATION Cash payments for interest	\$ 866,941	\$ 788,610
Cash payments for state corporation taxes	\$ 167,000	\$ 84.207
SUPPLEMENTAL SCHEDULE OF NONCASH INVESTING AND FINANCING ACTIVITIES Settlement of note payable from impairment of goodwill	\$	\$ 400,000
Settlement of accrued interest from impairment of goodwill	\$	\$ 56,000

#### NOTES TO FINANCIAL STATEMENTS

# Note 1. Summary of Significant Accounting Policies

# Nature of operations

East Kentucky Network, LLC, dba Appalachian Wireless, is a Kentucky limited liability company formed by the merger of Appalachian Cellular, LLC, Mountaineer Cellular, LLC and East Kentucky Network, LLC on January 1, 2000. The Company is engaged in cellular telephone communications and paging services to residential and commercial customers located in eastern Kentucky. The Company's five members consist of Cellular Services, Inc.; Gearheart Communications Company, Inc.; Mountain Telecommunications, Inc.; Peoples Rural Telephone Cooperative Corporation, Inc.; and Thacker-Grigsby Telephone Co., Inc.

#### Cash

The Company maintains its cash balances, which exceed the \$100,000 federally insured limit, with several financial institutions. These financial institutions have strong credit ratings and management believes that credit risk related to the accounts is minimal.

# Cash equivalents

For purposes of the statement of cash flows, the Company considers temporary investments having a maturity of three months or less to be cash equivalents.

# Short-term investments

Certificates of deposit having original maturities between three and nine months are classified as short-term investments, are carried at cost, which approximates fair value, and are held to maturity.

# Inventory

Inventory is composed of cellular telephone equipment, paging equipment, and accessories purchased for resale during the ordinary course of business. The inventory is valued at the lower of cost or market, cost being determined by the first-in, first-out (FIFO) method.

# Property, plant and equipment

Property, plant and equipment are recorded at cost. Depreciation is provided using the straight-line method over the estimated useful lives of the assets.

#### Investment

The investment in affiliated company is composed of equity certificates in Rural Telephone Finance Cooperative and is reported at cost, which approximates fair value.

## Note 1. Summary of Significant Accounting Policies (Continued)

# Intangible assets

The customer lists, non-compete agreements, FCC licenses, and use of name are recorded at cost and are being amortized over 15 years by the straight-line method. The excess cost over the fair value of the net assets acquired (goodwill) related to paging acquisitions is measured for impairment on an annual basis, and written down, if necessary, to its estimated value at that time. During the prior year, the Company expensed the remaining balance of goodwill as an impairment (see Note 8).

## Recognition of revenue

Cellular service and paging revenues are recognized when earned. Monthly access and feature charges are billed one month in advance and recognized as revenue the following month. Revenue from telephone and accessories sold are recognized as revenue upon delivery to the customer.

# Advertising

Advertising costs are expensed as incurred. At December 31, 2006 and 2005, these costs were \$1,574,298 and \$1,139,697, respectively.

## Income taxes

Under existing provisions of the Internal Revenue Code, the income or loss of a limited liability company is recognized by the members for income tax purposes. Accordingly, no provision for federal income taxes has been provided for in the accompanying financial statements. Effective for years beginning on or after January 1, 2005, the State of Kentucky enacted legislation which now provides for the taxation of limited liability companies' at the entity level. The accompanying financial statements include the related state tax liability under the new regulations.

## Use of estimates

Management uses estimates and assumptions in preparing financial statements. Those estimates and assumptions affect the reported amounts of assets and liabilities, the disclosure of contingent assets and liabilities, and the reported revenues and expenses.

Note 2. Intangible Assets

Intangible assets consist of the following at December 31, 2006:

	Gross Amount	Accumulated Amortization
	<u></u>	
Customer lists	\$ 5,363,530	\$ (2,152,951)
Non-compete agreements	220,348	(121,577)
FCC licenses	1,141,593	(330,542)
Use of name	10,000	(4,334)
Other	408,474	(37,509)
	\$ 7,143,945	\$ (2,646,913)

Intangible assets consist of the following at December 31, 2005:

		Accumulated Amortization
\$	5,363,530	\$ (1,795,634)
	220,348	(106,898)
	1,141,593	(264,446)
	10,000	(3,668)
	68,038	(9,008)
\$	6,803,509	\$ (2,179,654)
	\$	Amount  \$ 5,363,530

Aggregate amortization expense related to these intangible assets for the years ended December 31, 2006 and 2005 totaled \$467,259 and \$437,982, respectively. The following represents the total estimated amortization of intangible assets for each of the succeeding five years:

# Year ending December 31:

2006	\$ 450,000
2007	450,000
2008	450,000
2009	450,000
2010	450,000

Note 3. Long-Term Debt

į.

Long-term debt consists of the following at December 31:

	2006	2005
Note payable, Fifth Third Bank (a)		
Dated 02/28/06, variable rate		
(5.41% at 12/31/06)	\$ 14,200,000	\$
Notes payable, RTFC (b)		
Dated 11/13/97, variable rate		
Paid in full 03/01/06		194,957
Dated 11/13/97, variable rate		
Paid in full 03/01/06		899,406
Dated 11/13/97, fixed rate		
Paid in full 03/01/06		727,521
Dated 12/31/98, fixed rate		
Paid in full 03/01/06		618,521
Dated 02/13/01, variable rate		
Paid in full 03/01/06		786,457
Dated 02/13/01, variable rate		
Paid in full 03/01/06		932,200
Dated 07/27/01, variable rate		
Paid in full 03/01/06		2,845,311
Lines of Credit, RTFC		
Line of credit, variable rate (c)		
Paid in full 03/01/06		5,000,000
Line of credit, variable rate (d)		
Paid in full 03/01/06		1,750,000
Line of Credit, Fifth Third Bank (e)		
Due 03/28/08, variable rate	100 000	
(5.41% at 12/31/06)		
	\$	\$ 13,754,373

- (a) On February 28, 2006, the Company borrowed \$14,200,000 to restructure its debt. The note is payable in 10 annual installments of \$1,200,000 for 2007, \$1,400,000 for 2008 through 2012, and \$1,500,000 for 2013 through 2016, with a variable interest rate. The note is collateralized by the assets of the Company.
- (b) The notes payable to Rural Telephone Finance Cooperative (RTFC) were secured by mortgage and security agreements that include substantially all of the assets of the Company. In addition, the Company was required to purchase equity certificates in RTFC equal to 5% of the total amounts borrowed. The notes were payable in quarterly installments over 15 years with interest at variable or fixed rates set by RTFC. The notes were paid in full on March 1, 2006.

# Note 3. Long-Term Debt (Continued)

- (c) The line of credit agreement with RTFC provided for borrowings up to \$5,000,000. The agreement carried an interest rate at prime, plus one and one-half percent, was unsecured and was renewed June 28, 2004 for 24 months. The line of credit was paid in full on March 1, 2006.
- (d) The line of credit agreement with RTFC provided for borrowings up to \$2,000,000. The agreement carried an interest rate at prime, plus one and one-half percent, was unsecured and due May 16, 2006. The line of credit was paid in full on March 1, 2006.
- (e) The line of credit agreement with Fifth Third Bank provides for borrowing up to \$3,000,000. The agreement carries a variable interest rate, is secured by certain assets of the company, and is due March 28, 2008.

Approximate maturities or payments required on principal under note payable agreements for each of the succeeding five years are as follows:

# Year ending December 31:

2006	\$ 1,200,000
2007	1,400,000
2008	1,400,000
2009	1,400,000
2010	1,400,000

#### Note 4. Retirement Plans

The Company has a 401(k) plan for qualifying employees who have reached twenty-one years of age. Eligible employees are allowed to invest up to 15% of their compensation and the Company has agreed to match 100% of the first 3% of the employees' contribution and 50% of the employees' contribution between 3% and 5%. The Company contributed \$73,607 and \$67,460 matching funds for its 401(k) plan during the years ended December 31, 2006 and 2005, respectively.

The Company also offers an employer sponsored retirement savings plan for qualified employees who have reached twenty-one years of age. The Company has agreed to contribute 9% of the eligible employee's compensation, plus an additional 5% of the original contribution.

The Company contributed \$259,859 and \$221,669 to its retirement savings plan during the years ended December 31, 2006 and 2005, respectively.

## Note 5. Related Party Transactions

The Company shares personnel with one of its members. The Company paid \$114,996 and \$132,681 for shared personnel during the years ended December 31, 2006 and 2005 respectively. The Company also leased offices and warehouse space from two members. The leases are for an unspecified length of time. The monthly lease payments total approximately \$7,000. In addition, the Company incurred interconnection and telephone charges from its members aggregating \$752,095 and \$786,283 for the years ended December 31, 2006 and 2005, respectively.

The Company leases two cellular tower sites from the officers and majority shareholders of a member for \$100 per month for each site. The leases are for an unspecified length of time. In addition, the Company leases two other sites from a company owned by this member for \$600 each on a month to month basis.

The Company leases cellular tower sites from the parent company of one of its other members for \$1,039 per month. The leases are for five years with options to renew.

The Company pays commissions to two of it members for phone sales to customers. The amount of commissions paid to related parties was \$45,484 and \$43,873 for 2006 and 2005 respectively.

## Note 6. Operating Leases

The Company has entered into operating leases with its members and other customers to provide fiber optic transmission capacity and ancillary services. The terms of these leases are for 15 years.

Total rental income earned from these operating lease commitments included in the statements of income were \$1,130,809 and \$1,254,902 for the years ended December 31, 2006 and 2005, respectively. Rental income earned from the Company's members from these leases was \$631,789 and \$713,599 for the years ended December 31, 2006 and 2005, respectively.

Investments in operating leases are as follows at December 31:

	2006	 2005
Fiber ring	\$ 6,471,128	\$ 6,245,412
Accumulated depreciation	 (982,379)	 (773,028)
	\$ 5,488,749	\$ 5,472,384

The future minimum rental payments expected to be received under these lease agreements for each of the succeeding five years are approximately \$700,000 each year based upon new contracts negotiated during 2005.

# Note 6. Operating Leases (Continued)

The Company has also entered into lease agreements with its members to obtain fiber optic transmission and digital microwave transmission services. The terms of these leases are for 15 years.

Rental expenses incurred under these operating lease commitments included in the statements of income were \$194,083 and \$33,329 for the years ended December 31, 2006 and 2005, respectively. The future minimum lease payments required under these lease agreements for each of the succeeding five years are \$115,734 each year.

## Note 7. Eligible Telecommunication Carrier

During the prior year, the Company was granted Eligible Telecommuniation Carrier (ETC) status by the Kentucky Public Service Commission. As an ETC, the Company receives funding from the federal Universal Service Fund (USF) to support the high cost of providing local telephone service in rural areas. USF payments amounted to \$3,716,602 and \$589,913 for 2006 and 2005 respectively.

# Note 8. Impairment of Goodwill

During 2005, the Company completed its annual valuation of the acquired goodwill related to paging acquisitions. Pursuant to the valuation, the Company expensed the remaining balance of goodwill. In management's judgment, the underlying assets associated with the goodwill were determined to be of substantially less value than the amount originally paid. The Company disputed the amount based upon the estimated current market value of the purchased customer lists, which approximates the current amortized book value. Accordingly, the entire balance of the remaining note payable issued as part of the acquisitions, along with the related accrued interest, has been written off due to the impairment of goodwill.

The following is a summary of the impairment of goodwill expense included in the financial statements for the year ended December 31, 2005:

Goodwill	\$ 787,286
Note payable	(400,000)
Accrued interest	 (56,000)
	\$ 331,286

		-

# **DIRECTIONS TO HINDMAN TOWER**

Beginning at the Knot County Courthouse in Hindman, Ky.

Drive east on Ky route 550 for .1 tenth mile to the junction of Ky 550 and route 160.

Turn right (East) on Route 160 and go .3 tenths mile to the junction of Orchard Branch Road.

Turn left on Orchard Branch Road and go .2 tenths miles to the junction with the gravel road.

Go strait unto the gravel road and follow this road to the tower site, a distance of .4 tenths miles.

Total miles are 1.0 (one).

Directions by; Dennis Shepherd Thacher-Grigsby Telephone Co. P.O.Box 789 Hindman, Ky 41822 Phone; 606-785-2215 Cell Phone; 606-791-6263



# **DEED OF CONVEYANCE**

#### WITNESSETH:

That said Grantors for and in consideration of the sum of Fifteen Thousand Dollars (\$15,000.00), cash in hand paid, the receipt and sufficiency of which is hereby acknowledged, do hereby grant, sell and convey to the Grantee, its successors and assigns, the following described property, to-wit:

BEING a part of the same property conveyed from Estate of Clara Allen, deceased, to Bobby W. Jacobs and Tonya K. Jacobs, his wife, by Deed of Conveyance dated February 10, 2006, recorded in Deed Book 229, Page 550, Knott County Clerk's Office.

BEING the same property described by metes and bounds in the description attached hereto and made a part hereof as Exhibit "A", and as shown on the plat dated 15" day of August, 2006, prepared by Kandall Coleman, Licensed Land Surveyor, and attached hereto and made a part hereof as Exhibit "B."

Grantors grant and convey unto Grantee, its successors or assigns, a permanent easement and right of way for a roadway of sufficient width for ingress and egress with men, vehicles, equipment and machinery over and across Grantors' retained surface property to the tract or parcel of land granted and conveyed herein to Grantee, its successors and assigns together with the right to reconstruct or use any existing roadways over Grantors' retained surface for such purposes.

Grantors grant and convey unto Grantee, its successors or assigns, an easement and

right of way to construct and maintain any and all power lines, telephone lines, co-axial lines or any other utilities or related facilities needed and/or necessary for use by Grantee, its successors or assigns, over and across Grantors' retained surface property to the tract or parcel of land granted and conveyed herein to Grantee, its successor and assigns.

Grantors further grant and convey unto Grantee, its successors and assigns, the right to remove any trees, tree limbs, undergrowth or obstructions upon Grantors' retained surface property that might interfere with or damage any towers or structures that Grantee, its successors or assigns, may place upon the above described tract of land, or with the easements and rights of way granted herein.

TO HAVE AND TO HOLD the same with all appurtenances thereunto belonging unto the Grantee, its successors and assigns forever, with covenant of General Warranty.

We, the undersigned, do hereby certify and swear pursuant to KRS Chapter 382, that the full and complete consideration paid for the transfer of the hereinabove described property was Fifteen Thousand Dollars (\$15,000.00).

IN TESTIMONY WHEREOF, the parties have hereunto subscribed their names, this day and year aforesaid.

GRANTORS:

**Bobby Jacobs** 

Tonva Jacobs

**GRANTEE:** 

EAST KENTUCKY NETWORK, LLC

d/b/a APPALACHIAN WIRELESS

ITS: GENERAL MANACER

# STATE OF KENTUCKY

COUNTY OF Knott	
State aforesaid, do hereby certify that the forego Certificate was this day produced, acknowledg said County and State and signed by <b>Bobb</b>	ed, subscribed and sworn before me in the
I, Dennis Shepherd, a Noraforesaid, do hereby certify that the foregoin Certificate was this day produced, acknowledge County and State and signed by East Kentuc Wireless, by Frevald F Mobine Te, it day of October, 2006.	ed, subscribe and sworn to before me in said ky Network, LLC, d/b/a Appalachian
This is to certify that this instrument was prepared by:	

WILLIAM S. KENDRICK, ATTORNEY FRANCIS, KENDRICK & FRANCIS P.O. Box 268 Prestonsburg, Kentucky 41653 606/886-2812

# Bobby W. and Tonya K. Jacobs

Exhibit A

Lot #1
Parent Tract: Deed Book 229, Page 550

Lying and being on the Left Fork of Troublesome Creek near the town of Hindman and bounded as follows;

Beginning on a #4 rebar (set/cap) at the base of a 30 inch diameter white oak on top of the ridge between the Left Fork of Troublesome Creek and the Right Fork of Troublesome Creek, a corner to the Hindman Settlement School and a corner to Glenna Pine, and a corner to Lot #2, thence down the center of the ridge with the line of Lot #2, SW 46 17 03, 55.99 feet, thence SW 37 36 34, 83.56 feet to a #4 rebar (set/cap) and the line of Bobby W. and Tonya K. Jacobs, and the Hindman Settlement School, thence down the hill with said Jacobs' line NW 41 26 15, 42.27 feet to a #4 rebar (set/cap), thence around the side of the hill NE 17 36 23, 110.06 feet, thence NE 45 00 00, 41.29 feet to a #4 rebar (set/cap) at the base of a 13 inch diameter hickory in the fence line and on the center of the point, and being a corner to Glenna Pine, thence up the center of the point with the fence and said Pine's line SE 43 04 52, 83.38 feet to the beginning containing 0.214 acres.

#### Hindman Settlement School

Lot #2 Parent Tract: Deed Book 37, Page 284

Lying and being on the Right Fork of Troublesome Creek near the town of Hindman and bounded as follows;

Beginning on a #4 rebar (set/cap) at the base of a 30 inch diameter white oak on top of the ridge between the Left Fork of Troublesome Creek and the Right Fork of Troublesome Creek, a corner to the Hindman Settlement School and a corner to Glenna Pine, and a corner to Lot #1, thence down the center of the ridge with the line of Lot #1, SW 46 17 03, 55.99 feet, thence SW 37 36 34, 83.56 feet to a #4 rebar (set/cap) and a corner to the Hindman Settlement School and a corner of Bobby W. and Tonya K. Jacobs, thence down the hill with said School's line SE 50 36 04, 61.37 feet, thence around the side of the hill NE 37 21 01, 50.00 feet to a #4 rebar (set/cap) at the base of an 8 inch diameter sassafras tree, thence NE 68 21 38, 74.32 feet, thence up the hill NW 35 49 57, 40.00 feet to a #4 rebar (set/cap) at the base of a 10 inch diameter twin maple, thence NW 35 49 57, 54.59 feet to the beginning containing 0.214 acres

# STATE OF KENTUCKY

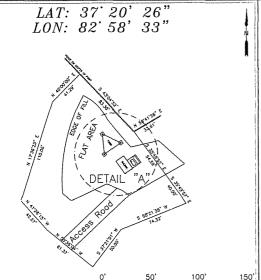
# COUNTY OF KNOTT

# Clerk's Certificate of Lodgment and Record

I, Kon Gayhaat	, Clerk of the C	County for the Cou	ntyand
State aforesaid, certify that the foreg	going Deed was o	on the <u>20</u> (	day of
<u>October</u> , 2006 lodged for record		ne, with the forego	ingand
this certificate have been duly recorded in n	ny office.	2:30 Pm	Dood Book
WITNESS my hand, this _20	ay of <u>Octobe</u>	<u> </u>	233 Page
The state of the s	Ken Gayhoan	+	_Clerk 407 A
\$ 15.00 By	Que Hay	O	D.C.
10-20-00 BY QH	(		

# HINDMAN TOWER

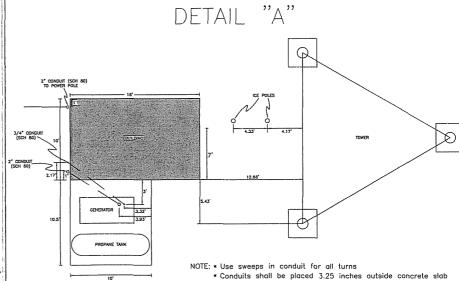
SITE SURVEY WITH PROPOSED TOWER & BUILDING LOCATION



- —The proposed tower has been located using a Trimble GEO XT handheld GPS unit.
- -State Plane Coordinates: NAD 83 N 20190288.91 E 24467644.39
- -MSL: 1458.244 ft

-SCALE: 1"=50'

- -Precision: Horizontal=3.1'
- -Precision: Vertical=5.9
- -Property Line Information taken from a survey conducted by Coleman Engineering dated 8-15-06.



SCALE: 1"=6'

Hell & Cler

Randall L. Coleman P.E., L.S.

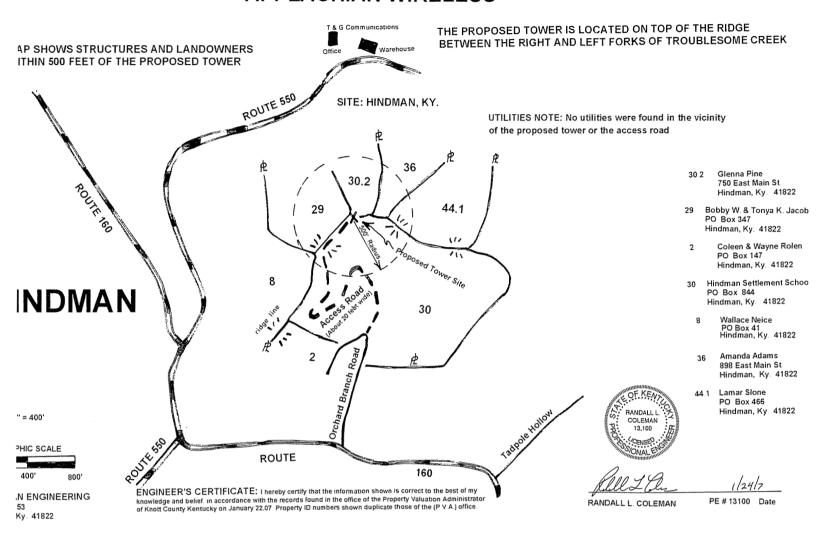
1/23/7

PROPOSED TOWER SITE FOR:

EAST KY. NETWORK
PO BOX 405 PRESTONSBURG, KY. 41653

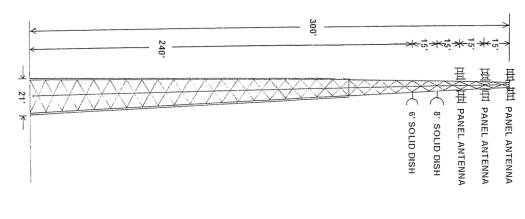
COLEMAN ENGINEERING PO BOX 153 HINDMAN, KY. 41822

# APPLACHIAN WIRELESS



# HINDMAN TOWER

VERTICAL PROFILE SKETCH APPALACHIAN WIRELESS





RANDALL L. COLEMAN PE# 13100 DATE

Note: This is a vertical profile sketch of the tower indicating the proposed antenna and dish elevations. No design criteria was considered in the