Shared Sites, LLC 1390 Chain Bridge Rd #40 McLean, VA 22101

June 19, 2007

Eric Bowman Commonwealth Of Kentucky Public Service Commission 211 Sower Blvd PO Box 615 Frankfort, KY 40602-0615

RE: Case# 2007-00062

Dear Mr. Bowman,

Enclosed, please find a revised application (and four copies) for our Case# 2007-00062. Please disregard our original submittal for this case which was received by your office on June 4, 2007.

As stated in our telephone conversation, after submitting our original application we discovered that we needed to increase the tower height from 300' to 325'. Instead of submitting multiple amendments to the original application, we felt it best to submit an entire revised application.

New notification letters were sent (see exhibits O and P) on June 15, 2007.

Please feel free to contact me with any questions regarding this information

Sincerely,

Wallast

Matthew J. Wallack Boulevard Properties, L.L.C. 315-376-3333 (phone) 315-376-8139 (fax) mwallack@blvdllc.com

Matt Wallack representing Shared Sites, LLC 7383 Utica Blvd; Lowville, New York 13367 Voice 315-376-3333 Fax 315-376-8139 Email mwallack@blvdllc

COMMONWEALTH OF KENTUCKY BEFORE THE PUBLIC SERVICE COMMISSION

IN THE MATTER OF:

APPLICATION OF SHARED SITES WV, LLC.)AND AMERICAN CELLULAR CORPORATION)FOR ISSUANCE OF A CERTIFICATE OF PUBLIC)CONVIENENCE AND NECESSITY TO CONSTRUCT)A WIRELESS COMMUNICATIONS FACILITY AT)8150 ALBANY ROAD)BURKESVILLE, KY 42717)IN THE WIRELESS COMMUNICATIONS LICENSE AREA)IN THE COMMONWEALTH OF KENTUCKY)IN THE COUNTY OF CUMBERLAND)

SITE NAME: GREEN GROVE

* * * * * * *

UNIFORM APPLICATION: CONFIDENTIAL AND PROPRIETARY

Shared Sites WV, LLC. ("Shared Sites"), as ultimate owner, and American Cellular Corporation ("Provider") as a licensed public utility in the Commonwealth of Kentucky, hereinafter jointly referred to as "Applicants", respectfully submit their Application for a Certificate of Public Convenience and Necessity from the Public Service Commission to construct, maintain, and operate a Wireless Communications Facility ("WCF") to serve the customers of the Provider with wireless and telecommunications services, and other wireless service provider collocations in the area described herein.

In support of this Application, the Applicants respectfully provide and state the following information:

 The complete names and addresses of the Applicants are: Shared Sites WV, LLC., a Kentucky Limited Liability Company, having a mailing address of 1390 Chain Bridge Road #40, McLean, Virginia 22101 (703) 893-0806.

American Cellular Corporation, a Delaware Corporation, 3910 South Ave. Youngstown, OH 44512, 73134 having a local address of 124 South Keeneland Drive, Suite 1, Richmond, KY 40475, (606) 544-2355.

2. Shared Sites constructs, owns, manages, maintains, and operates independent communications networks. Shared Sites owns and manages safe, clean and well maintained facilities. Shared Sites facilities do not generate smoke, odors, noise, noxious gases, vibrations, or traffic increase. Shared Sites facilities will not pollute air, soil, or water, nor will they adversely affect radio or television reception or transmission. A certified copy of the Certificate of a Limited Liability Company issued by the Secretary of State of the State of West Virginia and a copy of the Certificate of Authorization which was issued by the Secretary of State of the Commonwealth of Kentucky for Shared Sites WV, LLC. are attached or described as part of **Exhibit A.** A copy of the Certificate of Authorization issued by the Secretary of State of the Commonwealth of Kentucky and a copy of the Certificate of Merger issued by the Secretary of State of the State of Delaware for the Provider are attached or described as part of **Exhibit B**.

3. After completion of the proposed WCF, Shared Sites will lease or license space on said tower and the surrounding site so the Provider may locate and operate its facility including all required antennas and appurtenances. The proposed WCF will serve an area completely within the Provider's Federal Communications Commission ("FCC")

licensed service area in the Commonwealth of Kentucky. The Provider is authorized to provide wireless service by the FCC and the PSC. A copy of the Provider's FCC license to provide wireless service is attached to this Application or described as part of **Exhibit C**. Shared Sites has located the proposed site in a manner such that other wireless communications service providers will desire to collocate on said tower, and will endeavor to provide all necessary facilities to make collocation attractive to them.

4. The public convenience and necessity require the construction of the proposed WCF. The construction of the WCF will bring the Provider's services to an area currently not served or not adequately served by the Provider and will thereby enhance the public's access to innovative and competitive wireless telecommunications services. The WCF will provide a necessary link in the Provider's telecommunications network that is designed to meet the increasing demands for wireless services in Kentucky's wireless communications licensed area. The WCF is an integral link in the Provider's network design that must be in place to cover the proposed service area.

5. Shared Sites' construction of the described WCF is desirable because it allows for the collocation of additional wireless service providers within this portion of the Kentucky wireless communications licensed area. These services may include telecommunications, wireless data transfer and internet services, wireless cable, paging systems, 911 service, and other new products currently being developed in the wireless industry. In addition, the WCF will be available for use by governmental agencies and providers of emergency services. The WCF will provide a necessary link in Shared Sites' and the Provider's wireless infrastructure networks, and Shared Sites, as part of it's business structure, will diligently pursue and encourage other wireless providers to collocate on the WCF. These services will provide increased competition in the in the local

Kentucky telecommunications market, which will, in turn, promote competitive pricing, quality, and coverage options to users of telecommunications services in this area. Shared Sites' vested interest in the collocation of wireless service providers promotes the same goals for the local consumers.

6. The Applicants propose to construct a WCF at 150 Albany Road, Burkesville, Kentucky 42717 (36° 46' 35.55" North latitude, 85° 14' 42.72" West longitude). In an area located entirely within the county referenced in the caption of this application. The property on which the WCF will be located is owned by the J.E. Willen Trust. The proposed WCF will consist of a 325 foot guyed tower with an approximately 10-foot lightning arrester attached to the top, for a total height of 335 feet. The WCF will also include concrete foundations to accommodate the placement of the Provider's proprietary radio electronics equipment. The equipment will be housed in a prefabricated cabinet or shelter that will contain: (i) the transmitting and receiving equipment required to connect the WCF with the Provider's users in Kentucky, (ii) telephone lines that will link the WCF with the Provider's other facilities, (iii) battery back-up that will allow the Provider to operate even after a loss of outside power, and (iv) all other necessary appurtenances. The Provider's equipment cabinet or shelter will be approved for use in the commonwealth of Kentucky by the relevant building inspector. The WCF compound will be fenced and all access gate(s) will be secured. A description of the manner in which the proposed WCF will be constructed is attached as Exhibit D and Exhibit E. Periodic inspections will be performed on the WCF in accordance with the applicable regulations or requirements of the PSC. The list of competing utilities, corporations, or persons is attached as Exhibit F.

7. Reduced copies of the site development plan have been included as ExhibitD and Exhibit E of this application. A vertical profile sketch of the WCF signed and sealed

by a professional engineer registered in Kentucky depicting the tower height, as well as a proposed configuration for the antennas of the provider and future antenna mounts, has also been included as part of **Exhibit E**. Foundation design plans and a description of the standards according to which the tower was designed signed and sealed by a professional engineer registered in Kentucky is included as part of **Exhibit D**.

8. The Applicants have considered the likely effects of the installation of the proposed WCF on nearby land uses and values and have concluded there is no more suitable location reasonably available from which adequate services can be provided, and that there are no reasonably available opportunities to collocate. The Applicants have attempted to collocate on suitable existing structures such as telecommunications towers or other suitable structures capable of supporting the Provider's facilities. No other suitable and available collocation site was found to be located in the vicinity of the site. Information regarding the Applicants' efforts to achieve collocation in the vicinity are presented as **Exhibit G**.

9. The Applicants have conducted a preliminary aeronautical evaluation for the proposed WCF. The evaluation determined that the proposed structure height at this site meets Federal Aviation Administration ("FAA") Regulation requirements. Furthermore, FAA notice is required for the proposed construction, and lighting or marking requirements may be applicable to this facility. A copy of the FAA Application is attached as **Exhibit H**. Upon receiving a "Determination" from the FAA, the Applicants will forward a copy as a supplement to this Application Proceeding

10. A copy of the Kentucky Airport Zoning Commission ("KAZC") Application for the proposed WCF is attached as **Exhibit I**. Upon receiving authorization from the KAZC,

the Applicants will forward a copy of the determination as a supplement to this Application Proceeding

11. The WCF will be registered with the FCC pursuant to applicable federal requirements. Appropriate required signage will be posted on this site upon receipt of the tower registration number.

12. A geotechnical-engineering firm has performed soil boring(s) and subsequent geotechnical-engineering studies at the WCF site under the supervision of a professional engineer registered in the Commonwealth of Kentucky who specializes in geotechnical engineering, including subsurface exploration. The geotechnical-engineering firm has performed many such studies for the communications industry. A copy of the geotechnical-engineer registered in the Commonwealth of sealed by a professional engineer registered in the Commonwealth of Kentucky who specializes in geotechnical engineering, including subsurface as **Exhibit J**. The name and address of the geotechnical-engineering firm and the professional engineer registered in the Commonwealth of Kentucky who supervised the examination of this WCF site are included in **Exhibit J**.

13. Clear directions to the proposed WCF site from the County seat are attached as **Exhibit K**. The name and address of the preparer of **Exhibit K** is included in **Exhibit K**.

14. Shared Sites, pursuant to a written agreement, has acquired the right to use the WCF site and associated property rights. A copy of the agreement or an abbreviated agreement recorded with the County Clerk is attached as **Exhibit L**. Also included as part of **Exhibit L** is the portion of the full agreement demonstrating that in the case of abandonment a method is provided to dismantle and remove the cellular antenna tower .

15. Personnel directly responsible for the design and construction of the proposed WCF are well-qualified and experienced. World Tower Company, Inc. (the Tower Manufacturer) performed the tower and foundation design. The Tower Manufacturer is a nationally recognized manufacturer and designer of communication towers. The Tower Manufacturer has designed and installed communications towers throughout North America. The Tower Manufacturer has assigned Peter Jernigan and/or Kirk R. Hall, both professional engineers registered in the commonwealth of Kentucky, to design the Tower for the WCF. Both engineers specialize in the design and engineering of guyed, self support and monopole structures, and have extensive experience in the design and construction of projects similar to the Applicants'. These projects include the design of towers and the required foundations of many other wireless facilities. All of the designs have been/will be signed and sealed by Peter Jernigan or Kirk R. Hall. The construction of the proposed WCF will be performed by Shared Sites or their agents who are insured and experienced tower erection specialists. The Project Manager, David Jantzi, will manage the construction of the WCF and the tower erection. David has been erecting towers for the telecommunications industry for over 15 years. All tower designs will meet or exceed applicable laws and regulations.

16. Based on a review of Federal Emergency Management Agency Flood Insurance Rate Maps, the registered land surveyor has certified in **Exhibit M** that the proposed WCF is not located within any flood hazard area.

17. The possibility of high winds has been considered in the design of this tower. The tower has been designed and engineered by professional engineers using computer assistance and the same accepted codes and standards as are typically used for high-rise building construction. The tower has been designed to withstand a wind loading of 70

m.p.h. with ½ inch of radial ice. This tower has been designed in accordance with the Electronic Industries Association ("EIA") 222-F 1996 Standards, which have been accepted and approved by ANSI and is a nationally recognized tower design standard. Similarly, the proposed WCF design has been developed with consideration of potential ground shaking based on a negligible seismic zone of 1. Seismic loading is regarded as secondary to the wind loading.

18. The site development plan signed and sealed by a professional engineer registered in Kentucky was prepared by David B. Sharp, and was designed from a survey performed by Michael E. McKinney. This site development plan is drawn to a scale of no less than one (1) inch equals 200 feet, and identifies every owner of real estate within 500 feet of the proposed tower (according to the Property Valuation Administrator) and is incorporated in the survey as part of **Exhibit E**. Every structure and every easement within 500 feet of the proposed tower or within 200 feet of the access road including intersection with the public street system is incorporated in the survey as part of **Exhibit E**.

19. Shared Sites, on behalf of itself and the Provider, has notified every person who owns property within 500 feet of the proposed tower by certified mail, return receipt requested, of the proposed construction. Each property owner has been informed of their right to request intervention. A list of the nearby property owners who received the notices, together with copies of the certified letters, are attached as **Exhibit N** and **Exhibit O**, respectively.

20. Shared Sites, on behalf of itself and the Provider, has notified the Cumberland County Judge Executive by certified mail, return receipt requested, of the proposed construction. This notice informed the Lincoln County Judge Executive of his/her right to request intervention. A copy of this notice is attached as **Exhibit P**.

21. Two appropriate notice signs measuring at least two (2) feet in height and four (4) feet in width with all required language in letters of required height have been posted in a visible location on the proposed site and on the nearest public road and shall remain posted for at least two (2) weeks after filing of the Application. Copies of the postings are attached as **Exhibit Q**. The location of the proposed facility has been published in a newspaper of general circulation in the county where the WCF is located.

22. The property where WCF is proposed to be constructed is not zoned.

23. The process that was used in selecting the site for the proposed WCF by the Applicants' radio frequency engineers was consistent with the process used for selecting generally all other existing and proposed WCF facilities within the proposed network design Before beginning the acquisition process, the Applicants carefully evaluated the area. location of the required WCF for possible collocation opportunities on existing structures. Radio Frequency Engineers used computer programs to evaluate the most effective coverage design for facilitating collocation potential on the proposed tower. Shared Sites and the Provider's radio frequency engineers have combined their efforts in order to develop a highly efficient network that is designed to serve the Federal Communications Commission licensed territory without extending beyond the Provider's approved boundary. The engineers selected the optimum vicinity in terms of elevation and location to provide the best quality service to customers in the service area. A proposed coverage area was considered by the Applicants when searching for sites that would provide both (i) the coverage deemed necessary by the Provider, and (ii) the coverage deemed necessary by Shared Sites to permit the integration of the proposed WCF into Shared Sites' overall network design. No suitable towers or existing structures were found in the immediate area which would meet the technical requirements for this element of the telecommunications

network. A map of the area in which the tower is proposed to be located which is drawn to scale and clearly depicts the necessary search area within which the site, pursuant to radio frequency requirements, be located is attached as **Exhibit R**.

24. A grid map showing the location of all existing cellular antenna towers that includes the general position of proposed construction sites for new cellular antenna towers within the Commission's jurisdiction and one-half mile outside the boundary of the planning unit's jurisdiction if that area contains either existing or proposed construction sites for cellular antenna towers is attached as **Exhibit S**.

25. All Exhibits to this application are hereby incorporated by reference as if fully set out as part of the Application.

26. All responses and requests associated with this Application may be directed

to:

David Jantzi Boulevard Properties, LLC 7383 Utica Blvd. Lowville, NY 13367 Telephone: (315) 523-6258

And

Kamal Doshi Shared Sites WV, LLC 1390 Chain Bridge Road #40 McLean, VA 22101 Wherefore, the applicants respectfully request that the PSC accept the foregoing Application for filing and having met the requirements of KRS 278.020 and all applicable rules and regulations of the PSC, grant a Certificate of Public Convenience and Necessity to construct and operate the WCF at the location set forth herein for the respective networks in the commonwealth of Kentucky.

Respectfully submitted,

Kamal Doshi Shared Sites, LLC 1390 Chain Bridge Road #40 McLean, Virginia 22101 Telephone: (703) 893-0806

And

Timothy J. Duffy Chief Technical Officer / Senior Vice President Network Operations & Engineering American Cellular Corporation 14201 Wireless Way Oklahoma City, OK 73134 (405) 529-8660

.

.

LIST OF EXHIBITS

- A. Certificate of LLC from the State of West Virginia and copy of application for Certificate of Authority to the State of Kentucky for Shared Sites WV, LLC.
- B. Certificate of Authorization from the State of Kentucky and Certificate of Merger for American Cellular Corporation
- C. Copy of FCC license for American Cellular Corporation
- D. Tower and Foundation Plan
- E. Site Development Plan:

Vicinity Map Property Owner Listing 500' Vicinity Map Legal Descriptions Site Plan Vertical Tower Profile

- F. Competing Utilities, Corporations, or Persons List
- G. Collocation Report
- H. Application to FAA
- I. Application to Kentucky Airport Zoning Commission
- J. Geotechnical report
- K. Directions to WCF Site
- L. Copy of Real Estate Agreement
- M. Flood Plain Certification
- N. Certification of Notification
- O. Copy of Property Owner Notification
- P. Copy of County Judge Executive Notice
- Q. Copy of Posting Notices
- R. Copy of Radio Frequency Design Search Area
- S. Tower Map for Subject County

.

EXHIBIT A

CERTIFICATE OF LLC FROM THE STATE OF WEST VIRGINIA

AND

CERTIFICATE OF AUTHORITY FROM THE COMMONWEALTH OF KENTUCKY

FOR SHARED SITES WV, LLC



I, Betty Ireland, Secretary of State of the State of West Virginia, hereby certify that

SHARED SITES WV, LLC

Control Number: 90252

has filed its "Articles of Organization" in my office according to the provisions of West Virginia Code §§31B-2-203 and 206. I hereby declare the organization to be registered as a limited liability company from its effective date of December 20, 2006 until the expiration of the term or termination of the company.

Therefore, I hereby issue this

CERTIFICATE OF A LIMITED LIABILITY COMPANY



Given under my hand and the Great Seal of the State of West Virginia on this day of December 20, 2006

Detty Treland

Secretary of State

Commonwealth of Kentucky Trey Grayson Secretary of State

Certificate of Authorization

I, Trey Grayson, Secretary of State of the Commonwealth of Kentucky, do hereby certify that according to the records in the Office of the Secretary of State,

SHARED SITES WV, LLC

, a limited liability company organized under the laws of the state of West Virginia, is authorized to transact business in the Commonwealth of Kentucky and received the authority to transact business in Kentucky on December 20, 2006.

I further certify that all fees and penalties owed to the Secretary of State have been paid; that an application for certificate of withdrawal has not been filed; and that the most recent annual report required by KRS 275.190 has been delivered to the Secretary of State.

IN WITNESS WHEREOF, I have hereunto set my hand and affixed my Official Seal at Frankfort, Kentucky, this 7th day of February, 2007.

Certificate Number: 43278 Jurisdiction: Boulevard Properties, LLC Visit <u>http://apps.sos.ky.gov/business/obdb/certvalidate.aspx_to</u> validate the authenticity of this certificate.



<u>m6-</u>

Trey Grayson Secretary of State Commonwealth of Kentucky 43278/0653332

EXHIBIT B

CERTIFICATE OF AUTHORIZATION FROM THE COMMONWEALTH OF KENTUCKY

AND

CERTIFICATE OF MERGER FROM THE STATE OF DELAWARE

FOR AMERICAN CELLULAR CORPORATION

Commonwealth of Kentucky Trey Grayson Secretary of State

Certificate of Authorization

I, Trey Grayson, Secretary of State of the Commonwealth of Kentucky, do hereby certify that according to the records in the Office of the Secretary of State,

AMERICAN CELLULAR CORPORATION

, a corporation organized under the laws of the state of Delaware, is authorized to transact business in the Commonwealth of Kentucky, and received the authority to transact business in Kentucky on January 20, 2004.

I further certify that all fees and penalties owed to the Secretary of State have been paid; that an application for certificate of withdrawal has not been filed; and that the most recent annual report required by KRS 271B.16-220 has been delivered to the Secretary of State.

IN WITNESS WHEREOF, I have hereunto set my hand and affixed my Official Seal at Frankfort, Kentucky, this 13th day of February, 2006.

Certificate Number: 26879 Jurisdiction: Shared Sites, LLC Visit <u>http://apps.sos.ky.gov/business/obdb/certvalidate.aspx_to</u> validate the authenticity of this certificate.



<u> 196-</u>

Trey Grayson Secretary of State Commonwealth of Kentucky 26879/0576718

Ξ.



1

The First State

I, HARRIET SMITH WINDSOR, SECRETARY OF STATE OF THE STATE OF DELAWARE, DO HEREBY CERTIFY THE ATTACHED IS A TRUE AND CORRECT COPY OF THE CERTIFICATE OF MERGER, WHICH MERGES:

"ACC OF KENTUCKY LLC", A DELAWARE LIMITED LIABILITY COMPANY, WITH AND INTO "AMERICAN CELLULAR CORPORATION" UNDER THE NAME OF "AMERICAN CELLULAR CORPORATION", A CORPORATION ORGANIZED AND EXISTING UNDER THE LAWS OF THE STATE OF DELAWARE, AS RECEIVED AND FILED IN THIS OFFICE THE THIRTY-FIRST DAY OF DECEMBER, A.D. 2003, AT 10:30 O'CLOCK A.M.

AND I DO HEREBY FURTHER CERTIFY THAT THE EFFECTIVE DATE OF THE AFORESAID CERTIFICATE OF MERGER IS THE THIRTY-FIRST DAY OF DECEMBER, A.D. 2003, AT 11:30 O'CLOCK A.M.

A FILED COPY OF THIS CERTIFICATE HAS BEEN FORWARDED TO THE NEW CASTLE COUNTY RECORDER OF DEEDS.



2222565 8100M

nano/cer/

AUTHENTICATION: 2856461

Harriet Smith Windsor, Secretary of State

Darriet Smith Windson

•

EXHIBIT C

I

COPY OF FCC LICENSE FOR AMERICAN CELLULAR

Federal Communications Commission

Wireless Telecommunications Bureau

Radio Station Authorization

LICENSEE NAME: American Cellular Corporation

RONALD L. RIPLEY AMERICAN CELLULAR CORPORATION 14201 WIRELESS WAY OKLAHOMA CITY OK 73134

FCC Registration	• •
Call Sign	File Number
KNKN666	0001571120
	Service
Market Number	Channel Block
CMA447	А
Sub-Market	Designator
0	

Market Name Kentucky 5 - Barren

Grant Date	Effective Date	Expiration Date	Five Yr Build-Out Date	Print Date
10-30-2001	01-07-2004	10-01-2011		01-14-2004

	SITE INFO	RMATION				
Location Lattitude	Longitude	Ground Elevat (meters)	tion Structure (meters)		Antenna Structure Registration No.	
	I 085-55-41.0 W VILLE SITE: 1 MI	285.1	78.9		1042214	
City LEITCHFIELD	County HART	State KY	Construction	Deadline		
Antenna: 1 Azimuth Antenna Height AAT(met Transmitting ERP(watts	ers)	129.600 1			225 270 600 156.200 136.70 900 31.600 24.300	
Location Lattitude	Longitude	Ground Elevat (meters)	tion Structure (meters)		Antenna Structure Registration No.	
	085-42-10.0 W	309.7	88.1		1042225	
Address TOMPKI City TOMPKINSVILLE	NSVILLE SITE: 31 County MONRDE	State KY	Construction	Deadline		
Antenna: 1 Azimuth	n (from true nort	h) 0 45	5 90	135 180	225 270	315

Conditions:

Pursuant to Section 309(h) of the Communications Act of 1934, as amended, 47 U.S.C. Section 309(h), this license is subject to the following conditions: This license shall not vest in the licensee any right to operate the station nor any right in the use of the frequencies designated in the license beyond the term thereof nor in any other manner than authorized herein. Neither the license nor the right granted thereunder shall be assigned or otherwise transferred in violation of the Communications Act of 1934, as amended. See 47 U.S.C. Section 310(d). This license is subject in terms to the right of use or control conferred by Section 706 of the Communications Act of 1934, as amended. See 47 U.S.C. Section 606.

Page 1 of 6

EXHIBIT D

TOWER AND FOUNDATION DESIGN



February 13. 2007

Boulevard Properties 7383 Utica Blvd. Lowville, NY 13367

Attn: Mr. Dave Jantzi

Re: Tower and Foundation Designs for Kentucky EOM#8959A

Dear Dave.

This letter is in response to your inquiry about the design of your towers and foundations being located in Kentucky.

- The tower and foundation designs are reviewed and sealed by a Professional Engineer actively licensed in the State of Kentucky. More specifically, it is planned that the structural drawings will be sealed by me or Mr. Kirk R. Hall, P.E.
- We use site-specific soils reports (as provided by the tower owner) to design tower foundations. The soils reports are then referenced in the foundation general notes of the structural drawings.
- The full tower loading and reactions are used for the foundation designs. The foundation design reactions are listed on the tower and foundation drawings.

This criteria will be applied to the following proposed sites:

- Crayeraft, Adair County
- · Little Clifty, Adair County
- Duff. Lincoln County
- Horntown, Russell County
- Kings Mountain, Lincoln County
- Wilderness Trail, Lincoln County
- Neals Creek, Lincoln County
- Zula. Wayne County
- Cartwright, Clinton County
- Snow, Clinton County
- Greene Grove, Cumberland County

If you have any questions regarding this information, please do not hesitate to contact us at (740) 522-2287 x 356.

Sincerely.


Pete Jernigan, P.E. TEP #070002.02



Kirk R. Hall, P.E. EOM Civil Structural Group

1984 COFFMAN RD SUITE C • NEWARK, OH 43055 PHONE: [740] 522-2287 • FAX: (740) 522-4929

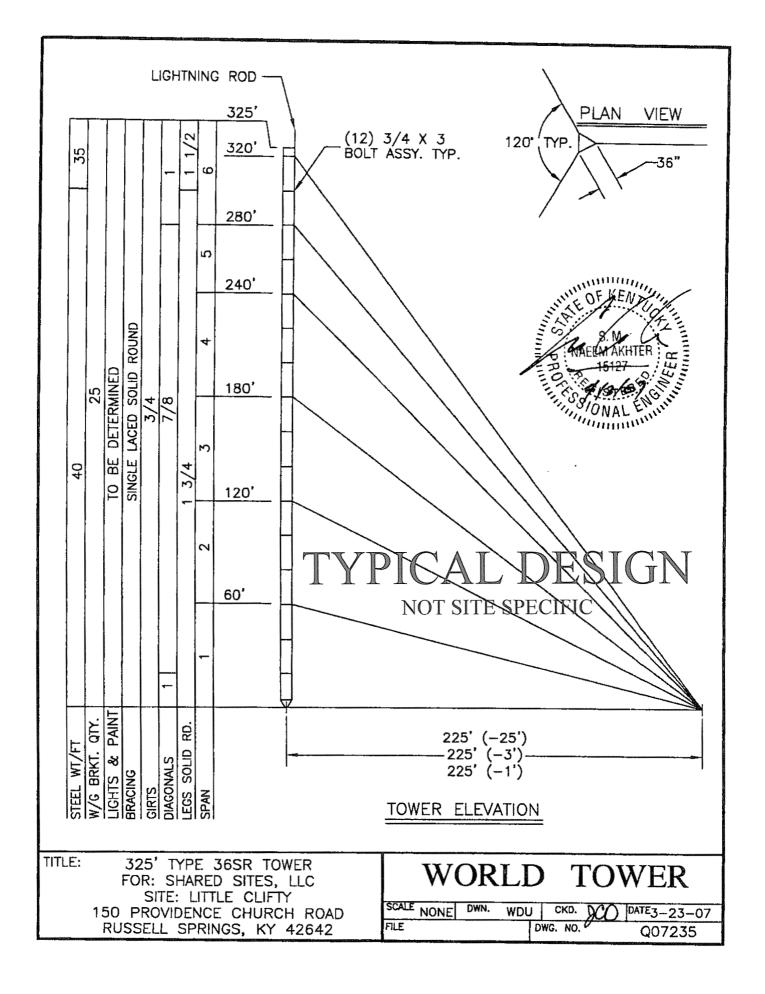
TYPICAL DESIGN NOT SITE SPECIFIC



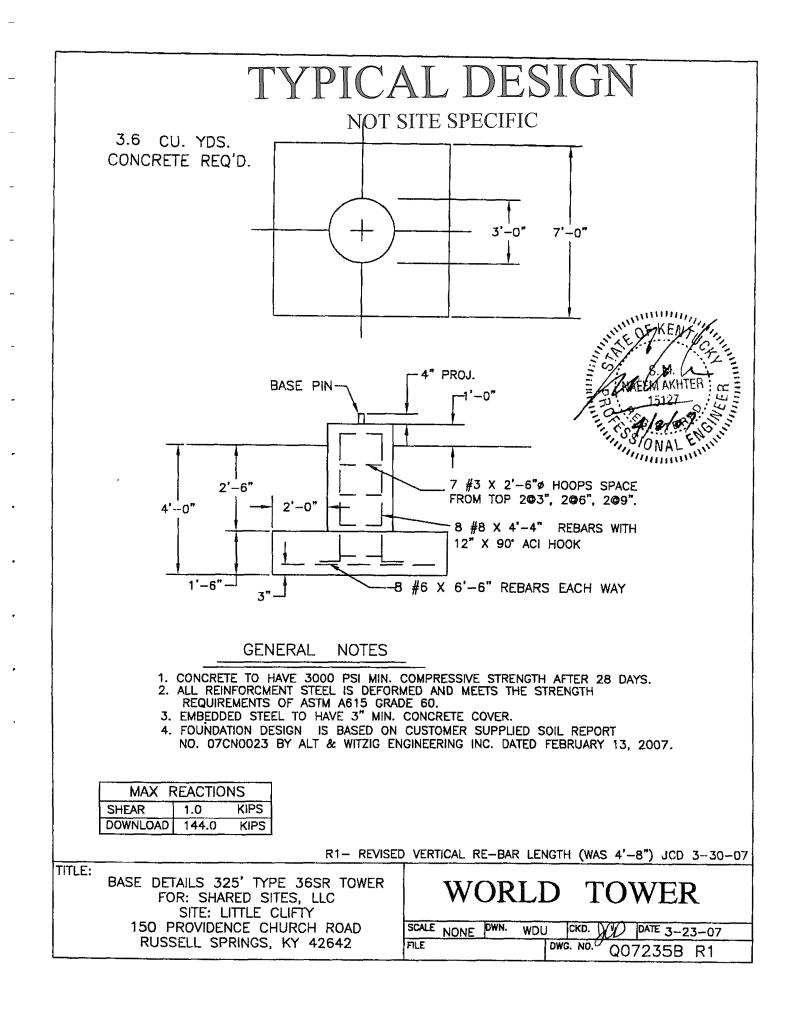
WORLD TOWER COMPANY, INC.

1213 Compressor Drive PO, Box 508 Mayfield, KY 42066 270 247 3642 Fax, 270, 247,0909 worldtower@worldtower.com www.worldtower.com

Fabrication, Installation, and Maintenance of TV, AM, FM, & Wireless Communications Towers.



			ANT	ENNAS			
ELEV.			DESCRIPTI	ON		LINE	AZIMUTH
325'	12- 8'	12- 8' X 1' X 3" PANEL ANTS. ON WD13X53 MNT. 12- 1 5/8					
315'		12- 4' X 1' X 3" PANEL ANTS. ON WD13X53 MNT. 12- 1 5/8					
305'				6. ON WD13X53		12- 1 5/8	
295'				S. ON WD13X53	MNT.	12- 1 5/8	
163'	1- 3'	SOLID DISH				1- 7/8"	
		YP	<u>HCA</u>		SH		
		en and an	1.02.04-	<u>E SPECIE</u>	[C		
			REAC				
		BASE			ANCHOR		
	SHEAR		.0 KIF	11100011111	63.0	0 KIPS	
	COMPRE	SSION 1		PS HORIZONTAL	43.0	D KIPS	
	ļ		KIF	PS VERTICAL	45.	0 KIPS	
ELEV.	SIZE	BREAK	INITIAL	CUT LENGTH	SHACK		E TURN BUCKLE
320'	5/8 EHS	42400	4200	442'	3/4	3/4	1 X 18
280'	9/16 EHS	35000	3500	409'	3/4	3/4	1 X 18
240'	7/16 EHS	20800	2100	378'		1/2	3/4 X 12
180'	3/8 EHS	15400	1500	334'		3/8	3/4 X 12
120'	3/8 EHS	15400	1500	297'		3/8	3/4 X 12
60'	3/8 EHS	15400	1500	270'		3/8	3/4 X 12
2.	TIA/EIA-222- TOWER IS DE	SIGNED TO -F FOR A 7 ESIGNED FOR	O MPH BASIC	WIND SPEED WI	TH NO ICE	HE PROVISIONS OR 60.6 MPH V DANCE WITH DWG	WITH 1/2 ICE.
4. 5. 6. 7. 8. 9.	WELDING SOC TOWER AND WITH ASTM A ALL BOLTS S COATING OF LEG STEEL I SOLID ROUNE ALL STRUCTU GUY LENGTH TOWER SECT . TOWER SHO . TOWER SHO	CIETY AWS.D ALL FABRIC/ 123. SHALL BE G IRON AND S S 50 KSI M D. JRAL BOLTS S SHOWN A IONS ARE N DULD BE INS PECTION SHI	1.1. ATED ACCESSO ALVANIZED ACC STEEL HARDWAR IN. YIELD SOLI ARE ASTM A3 RE CHORD LEI UMBERED CON SPECTED IN AC DULD ONLY BE	RIES ARE HOT-E CORDING TO THE RE ASTM A153. ID ROUND AND 1 25. NGTHS PLUS 30 ISECUTIVELY FRO ISECUTIVELY FRO ISECUTIVELY FRO ISECUTIVELY FRO	DIP GALVAN STANDARD BRACING ST M BASE TO TIA/EIA-2 Y EXPERIEN	OF THE AMERIC IZED IN ACCORD SPECIFICATION I FEEL IS 36 KSI I O TOP. 22-F EVERY 3 N	CAN ANCE FOR ZINC MIN. YIELD
4. 5. 6. 7. 8. 9. 10 11	WELDING SOC TOWER AND WITH ASTM A ALL BOLTS S COATING OF LEG STEEL I: SOLID ROUNE ALL STRUCTU GUY LENGTH TOWER SECT . TOWER SHC . TOWER O 27 325' TY FOR: SH SITE:	CIETY AWS.D ALL FABRIC/ 123. SHALL BE G/ IRON AND S S 50 KSI M D. JRAL BOLTS S SHOWN A IONS ARE N DULD BE INS PECTION SHO FOR ASSIST 70-247-364 PE 36SR ARED SIT LITTLE C	1.1. ATED ACCESSON ALVANIZED ACC DIEEL HARDWAR IN. YIELD SOLI ARE ASTM A3 RE CHORD LEN UMBERED CON DULD ONLY BE ANCE IN PROF ANCE IN PROF 2. TOWER ES, LLC LIFTY	RIES ARE HOT-I CORDING TO THE RE ASTM A153. ID ROUND AND 25. NGTHS PLUS 30 ISECUTIVELY FRO CORDANCE WITH PER MAINTENANC	DIP GALVAN STANDARD BRACING ST M BASE TO TIA/EIA-2: Y EXPERIEN E OF YOUR	I OF THE AMERIC IZED IN ACCORD SPECIFICATION I TEEL IS 36 KSI I D TOP. 22-F EVERY 3 Y ICED QUALIFIED TOWER, CALL Y	ANCE FOR ZINC MIN. YIELD YEARS. VORED
4. 5. 6. 7. 8. 9. 10 11 TLE:	WELDING SOC TOWER AND WITH ASTM A ALL BOLTS S COATING OF LEG STEEL I: SOLID ROUNE ALL STRUCTU GUY LENGTH TOWER SECT . TOWER SHC . TOWER O 27 325' TY FOR: SH SITE:	CIETY AWS.D ALL FABRIC/ 123. SHALL BE GA IRON AND S S 50 KSI M D. JRAL BOLTS S SHOWN A IONS ARE N DULD BE INS PECTION SHO FOR ASSIST 70-247-364 PE 36SR ARED SIT LITTLE C ENCE CH	1.1. ATED ACCESSON ALVANIZED ACC STEEL HARDWAR IN. YIELD SOLI ARE ASTM A3 RE CHORD LEN UMBERED CON SPECTED IN ACC DULD ONLY BE ANCE IN PROF ANCE IN PROF 2. TOWER ES, LLC LIFTY JRCH ROAE	RIES ARE HOT-I CORDING TO THE RE ASTM A153. ID ROUND AND 25. NGTHS PLUS 30 ISECUTIVELY FRO CORDANCE WITH PER MAINTENANC	DIP GALVAN STANDARD BRACING ST M BASE TO TIA/EIA-2: Y EXPERIEN E OF YOUR	I OF THE AMERIC IZED IN ACCORD SPECIFICATION I TEEL IS 36 KSI I TOP. 22-F EVERY 3 Y ICED QUALIFIED R TOWER, CALL Y	CAN ANCE FOR ZINC MIN. YIELD YEARS. VOR D



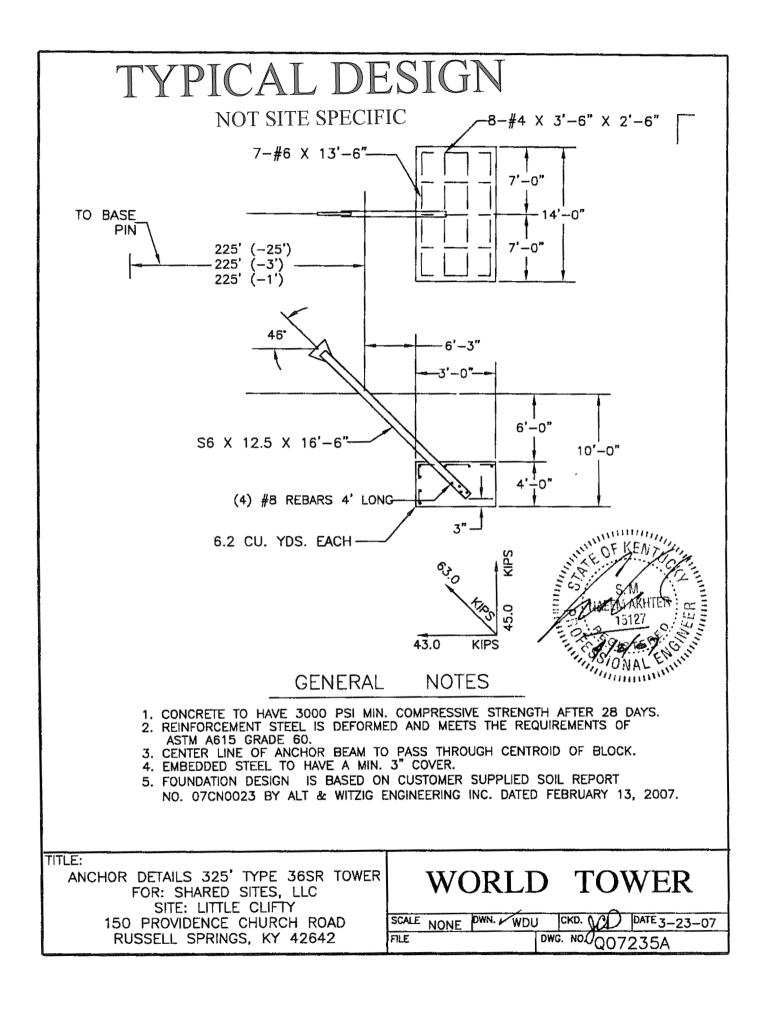
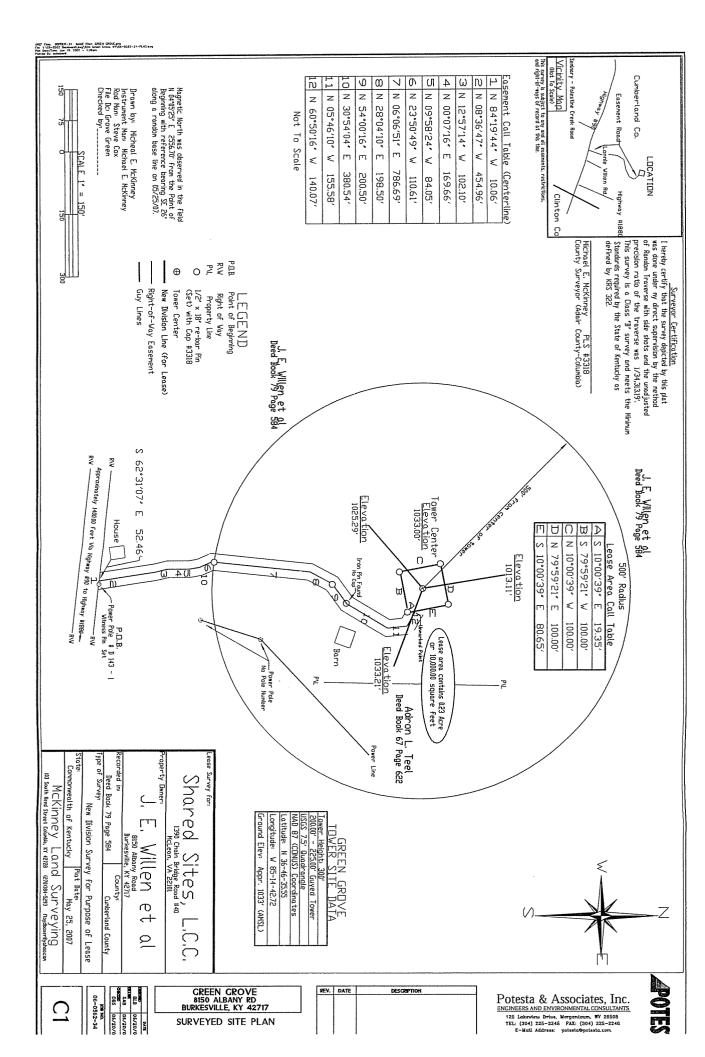


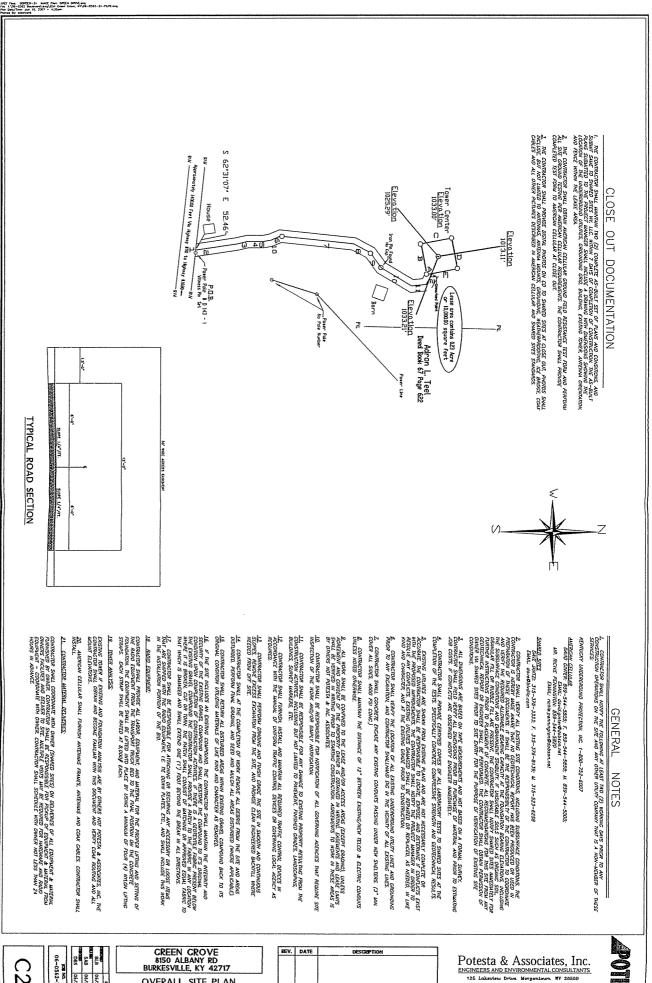
EXHIBIT E

SITE DEVELOPMENT PLAN

VICINITY MAP PROPERTY OWNER LISTING 500' VICINITY MAP LEGAL DESCRIPTIONS SITE PLAN VERTICAL TOWER PROFILE

ritty fore: BO Ine 1\D6-054 Puel Dete/Time- Pueluel Dy: ethe	10211-31 2 Bautovers 2m 18, 7 19,975	NUNCE (Day () 4+3/1034 (- 307 - 4:37)	CRIEN CROVE MAN Man Grave, KYLDA	-0313-31-7045 (an a							
	FACH ITY HAS NO PLUMBING	PLUMBING REQUIREMENTS	FACILITY IS UNMANNED AND NOT FOR HUMAN HABITATION. HANDICAPPED ACCESS NOT REQUIRED	HANDICAPPED REQUIREMENTS		SOUTH KENTUCKY RURAL ELECTRIC COOPERATIVE CORPORATION 1-800-264-5112	ELECTRIC SERVICE:	DUO-COUNTY TELEPHONE 207-343-3131	UTILITY INFORMATION:. TELEPHONE SERVICE:	1390 CHAIN BR	^ማ 🔿				WIRELESS COMMUNICATIONS	
	SITE NAME:	CONTACT TEL NO .:	CONTACT NAME:	PROPERTY OWNER:	SITE AODRESS	SITE COORDINATES: ELEVATION:		EXISTING PH		BRIDGE ROAD	ARED				OMMU	PR
	GREEN GROVE	315-523-6258	DAVE JANTZI 7583 UTICA BOULEVARD LOWVILLE, NY 13367	J.E. WILLEN 2181 RED BANK CIRCLE SEVNERVILLE, TN 37876	8150 ALBANY RD BURKESVILLE, KY 42717	N 36' 46' 35.55" LAT. W 85' 14' 42.72" LONG. 1033', AMSL	CUMBERLAND	PROJECT SITE SUMMARY)AD #40, MCLE/	SHARED SITES WV, LLC				JNICATION	PROPOSED
		REPRESENTATIVE SIGNATURE	OWNER APPROVAL		DATE DEDDESENTATIVE SIGNATIRE	SHARED SITES WV, LLC				AN, VA 22101					NS FACILITY	
DATE : D5/20/07			TO FULLY US-127 5. PASS THROUGH T ROUNDABOUT, TURN RICHT OHTO KY- TURN RICHT ONTO KY-80. PROJECT CDECN CDO/F	UIRECTIONS : FROM US-27 S. TURN RIGHT ONTO KY-34. KY-34 BECOMES LEQUAGION RD. LEXANGTON RD BECOMES KY-34 W / LEXANGTON K. TURN RIGHT ONTO E MAN LEXANGTON RD BECOMES KY-34 W / LEXANGTON S. ATM THE VIEW OF THE ALL LEXANGTON RD BECOMES KY-34 W / LEXANGTON S. ATM THE VIEW OF THE ALL LEXANGTON RD BECOMES KY-34 W / LEXANGTON S. ATM THE VIEW OF THE ALL LEXANGTON RD BECOMES KY-34 W / LEXANGTON S. ATM THE VIEW OF THE ALL ALL ALL ALL ALL ALL ALL ALL ALL AL						125 Lakenow Drive, Mergatuan W 26508 TEL (2004) 255-2246 FXX: (2004) 226-2246 E-Licit Address: putentaSpetenta.com	Potesta & Associates, Inc. ENCINEERS AND ENVIRONMENTAL CONSULTANTS	ENGINEERS / ARCHITECTS	AMERICAN CELLULAR CORPORATION CONTACT: RECHARD DRIV 1245 KEXELAD DRIV BIOMODO, KY 40475 OFFICI: (359) 544-5550 FAX: (359) 544-5550 ANTENNA / TOWER	EI SNOL LINE DUGRAM EI SNOL LINE DUGRAM EI GROUNDING RISER DUGRAM E2 GROUNDING RISER DUGRAM E3 ELECTRICU, DETALS	C5 100KE ELEVATIOL, ATERNA PU A METRIN SCHEDULE F1 GENERAL FENDING DETALS F1 GENERAL FENDING DETALS MD 51 DE BRODE AND FOUNDATION S1 42 STRUCTURAL, FOUNDATION AND 52 STRUCTURAL, FOUNDATION AND	DATE DESCRIPTION DRAWING IND TILE SHEET C1 SURVERS STE PLW C2 DORAD STE PLW C3 DORAD STE PLW C4 SECTIONS





CREEN CROVE 8150 ALBANY RD BURKESVILLE, KY 42717

108 NO. 06-0562-

C₂

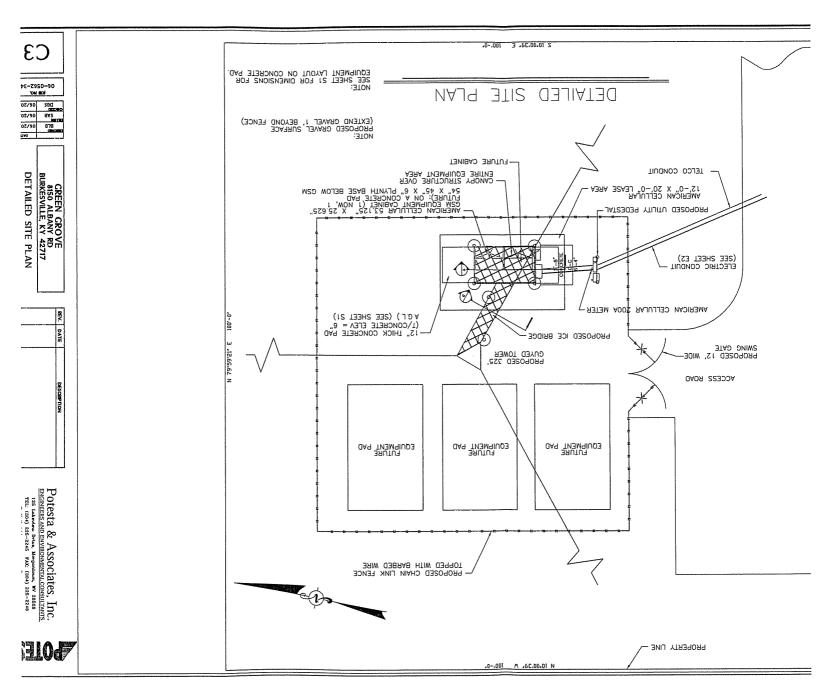
SAB 06/: DBS 05/: 8.8

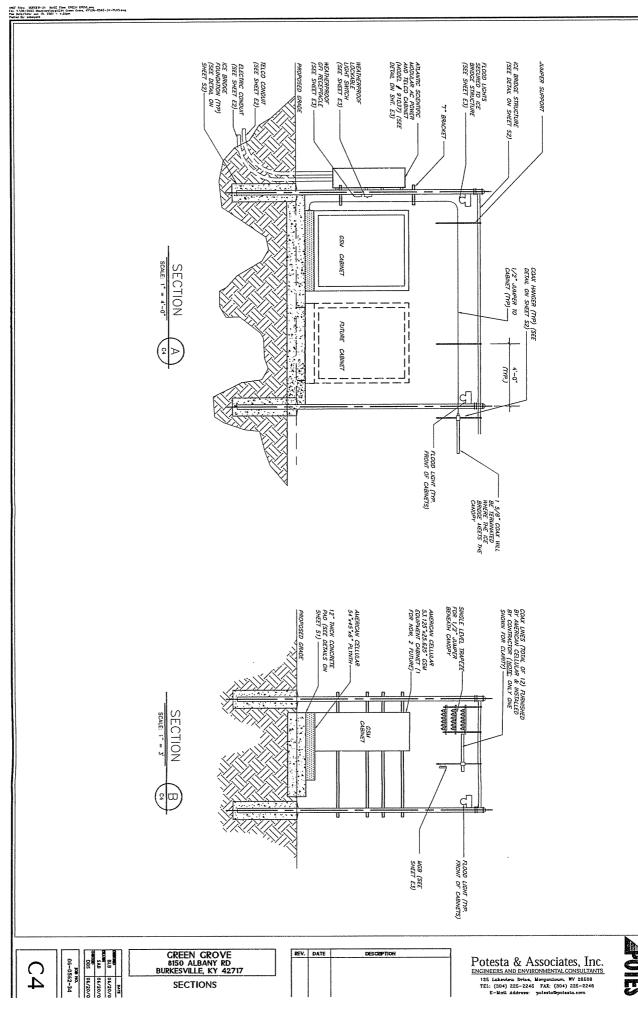
06/

OVERALL SITE PLAN

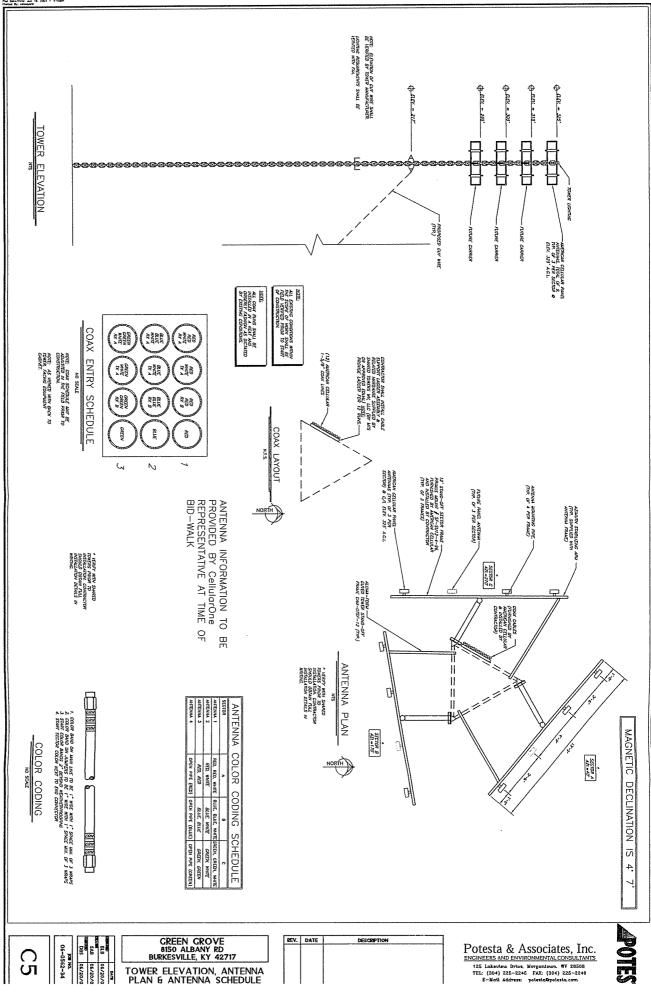
REV. DATE DESCRIPTIO


Potesta & Associates, Inc. ENGINEERS AND ENVIRONMENTAL CONSULTANTS 125 Lakeview Drive. Morganization. WV 28508

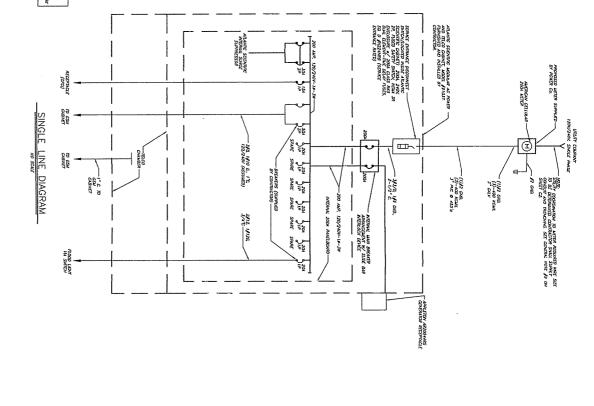




APOTES







DATE

GREEN GROVE 8150 ALBANY RD BURKESVILLE, KY 42717

SINGLE LINE DIAGRAM AND ELECTRICAL NOTES

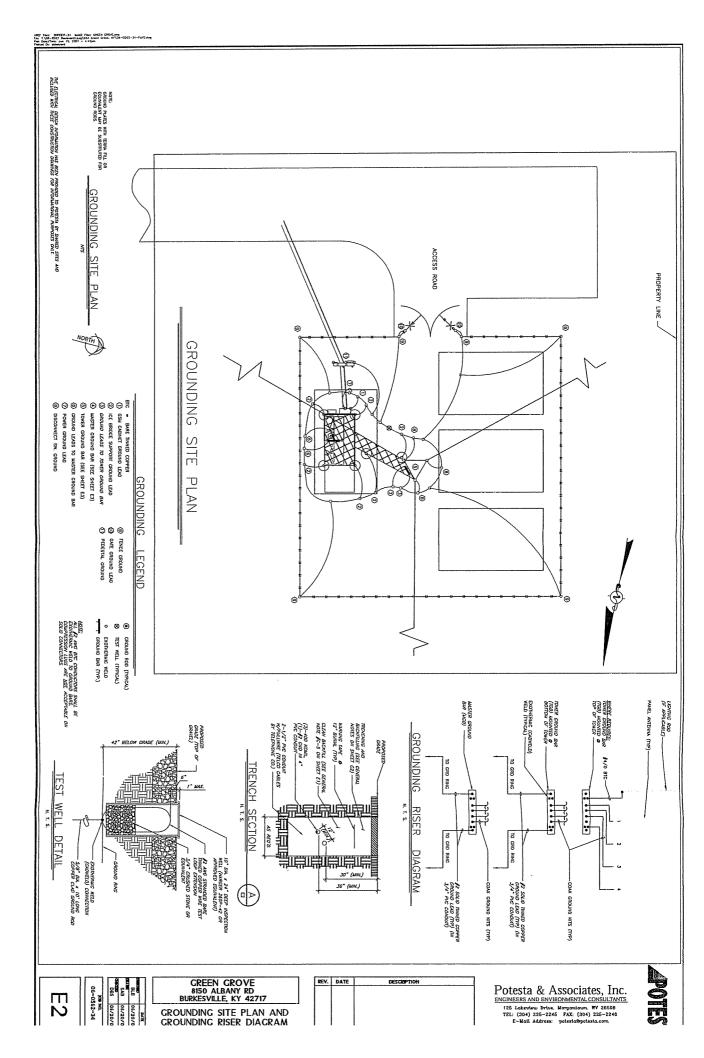
юя но. 06+0562+34

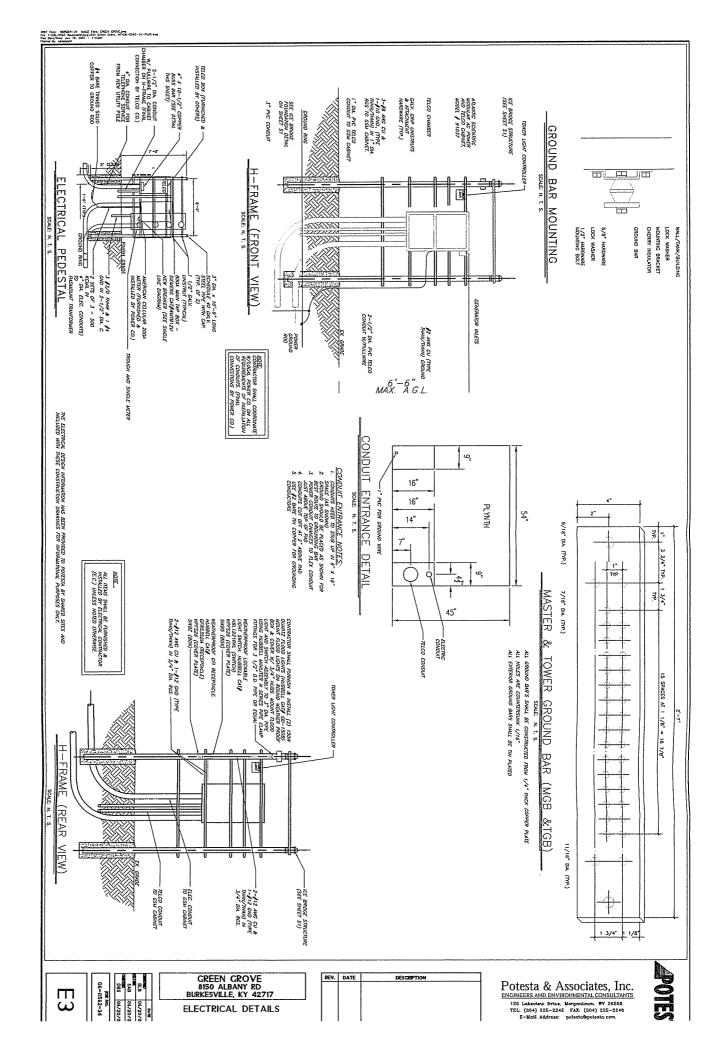
Щ

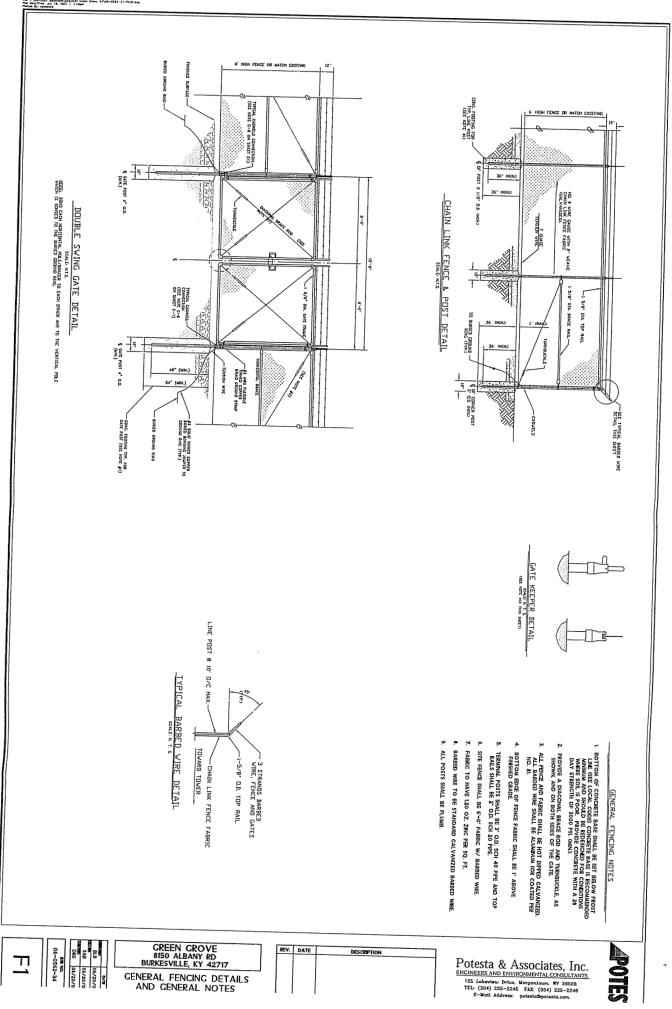
BLB 06/20/0 SAB 06/20/0 DBS 06/20/0 APON

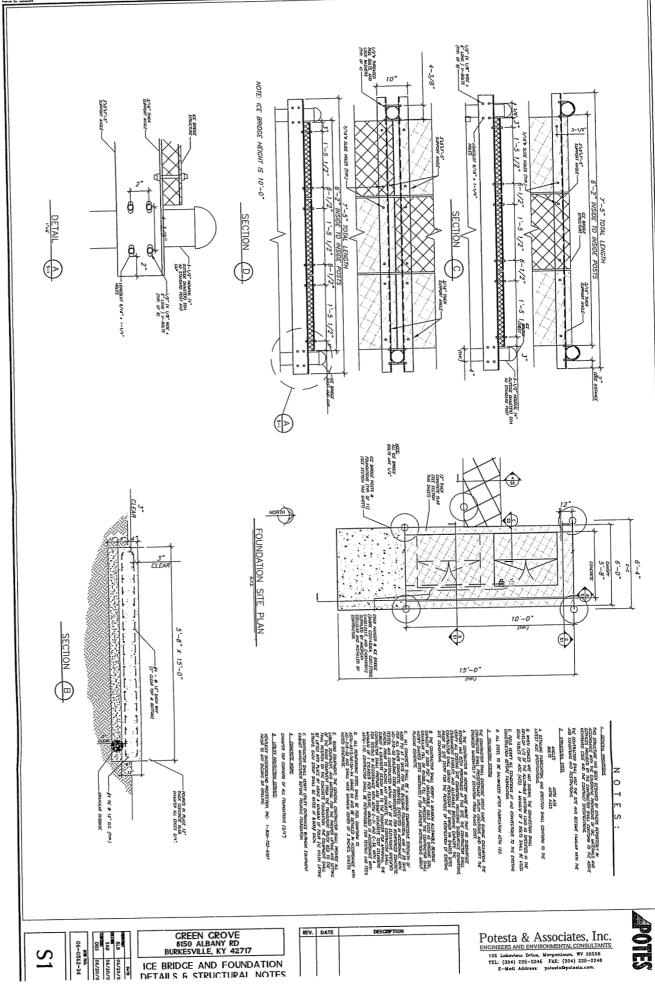
Ţ

Potesta & Associates, Inc. ENCINEERS AND ENVIRONMENTAL CONSULTANTS 126 Lakaview Drive, Norgenitory, WY 26508 TEL: (304) 225-2246 FAX: (304) 225-2246









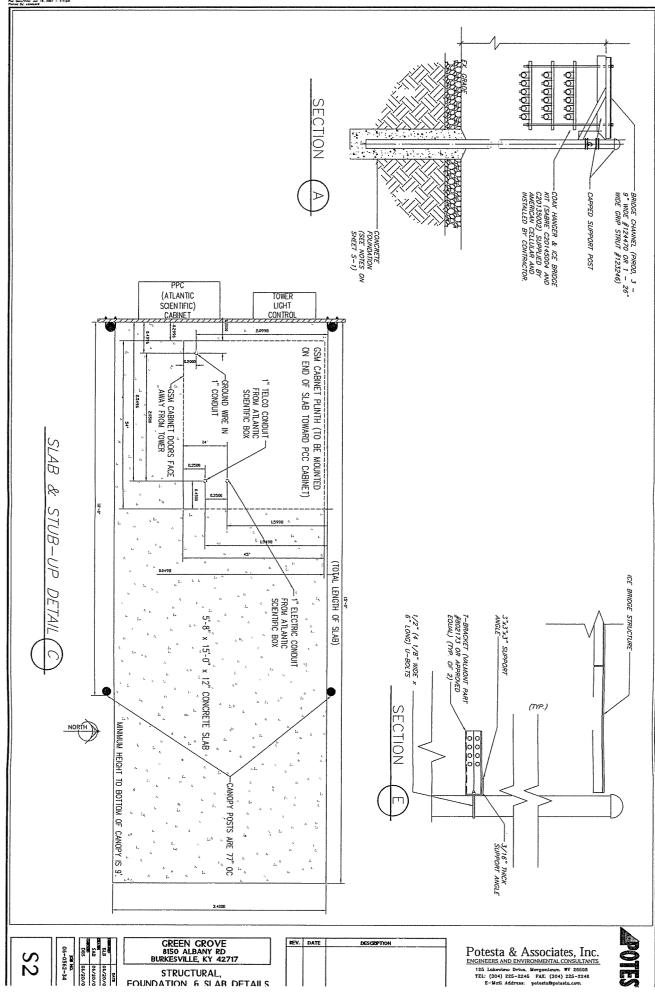


EXHIBIT F

COMPETING UTILITIES, CORPORATIONS, OR PERSONS LIST

COMPETING UTILITIES, CORPORATIONS, OR PERSONS LIST:

- American Towers
- Crown Communications
- SBA
- Verizon
- Cingular/AT&T
- Nextel
- T-Mobil
- Sprint
- Bluegrass Cellular
- Ramcell Cellular

EXHIBIT G

COLLOCATION REPORT



124 S. Keeneland Drive Richmond, KY 40475

ACC Regional Engineering Office KY-4,5,6,8 ° WY-2,3,7 ° VA2 : PA-9

859-544-4802 859-544-5858 FAX

Green Grove

Discussion of site need and configuration

Currently, coverage falls off as one leaves Albany, KY to the west along KY-90. It does not return until near Burkesville, KY. This leaves a 9 mile stretch of a major highway without coverage. The terrain rises and falls sharply along KY-90 to the west of Albany starting at the KY-90 and KY-1590 intersection and ending up following a valley a mile west of KY Route 1880 adding to the challenges of providing coverage along the route.

It was determined that Green Grove, properly placed, will be required to extend reliable coverage to the west along KY-90. The Green Grove site would be less than a mile west of the intersection of KY-1880 and KY-90. Due to the previously mentioned terrain the Green Grove site will need to be 300 ft above ground to properly serve its purpose.

Sincerely,

then HI

Stephen H. Jassman RF Engineer



124 S. Keeneland Drive Richmond, KY 40475

859-544-4802 859-544-5858 FAX ACC Regional Engineering Office KY-4,5,6,8 / WV-2,3,7/ VA2 / PA-9

April 25, 2007

To Whom It May Concern:

In regard to the proposed cellular communications site known as Green Grove, this letter will seek to explain co-location issues.

To be able to serve the area, structures in the range of 300 ft above ground level will be required as explained in our "statement of need" document. According to a survey by our site acquisition team and contractor Shared Tower Sites, there are simply no tall structures in the area. Therefore, while it is the policy of Dobson Communications to pursue co-location opportunities wherever possible, there are no opportunities in this area. Thus, the construction of new facilities is the only alternative available.

Sincerely,

the NA

Stephen H. Jassman RF Engineer

.

EXHIBIT H

APPLICATION TO FAA



Federal Aviation Administration Bringing Safety to America's Skies

behaven Evaluation	Notice of Propose Alteration (7460-1		r (f: [:](:[0))/	10(6)(C+1) [街 Print this ।	page							
'iew Determined Cases Form 7460-1) 'iew Proposed Cases (Form 460-1) Project Name: SHARE-000068999-07 Sponsor: Shared Sites, L.L.C.													
/iew Supplemental Notices	Details for Case : GREEN GROVE 3												
Form 7460-2) 'iew Circularized Cases Search Archives	Show Project Summary												
Circle Search	Case Status												
iscretionary Review FAQs	ASN: 2007-ASO-29		Date Accep	ted:	06/12/2007								
vo Notice Required Tool	Status: Accepted		Date Deter	mined:	None								
Vistance Calculation Tool			Letters:										
ortal Page	Construction / Alterati Notice Of:	on Information Construction	Structure Structure T		ary Antenna Tower								
1y Cases	Duration:	Permanent	Structure N	lame:	GREEN GROV	'E 3							
4y Sponsors	if Temporary :	Months: Days:	FCC Number:										
dd New Case (7460-1)		07/15/2007	Prior ASN: 2007-ASO-2696-OE										
Change Password	Work Schedule - End: 12/31/2007 Phot ASN: 2007 ASO 2090 OF												
ogout	State Filing:												
oholdmithilite Restoleted as a	State i ning.												
⁻ AA Acronyms	Structure Details		Common Frequency Bands										
orms	Latitude:	36° 46' 35.55" N		-	req Unit ERP	ERP							
Regulatory Policy	Longitude:	85° 14' 42.72" W	806	824	MHz 500	Unii W							
Relevent Advisory Circulars	Horizontal Datum:	NAD83	824 851	849 866	MHz 500 MHz 500	W W							
(esponsibility		1033 (nearest foot)	869	894	MHz 500	W							
	Site Elevation (SE):		896 901	901 902	MHz 500 MHz 7	W W							
	Structure Height (AGL):	335 (nearest foot)	930	931	MHz3500	W							
	Marking/Lighting:	White-medium intensity	931 932	932 932.5	MHz 3500 MHz 17	W dBW							
	Other	:	935	940	MHz 1000	W							
	Nearest City:	Burkesville	940 1850	941 1910	MHz 3500 MHz 1640	W W							
	Nearest State:	Kentucky	1930 2305	1990 2310	MHz 1640 MHz 2000	W W							
		-	2345	2360	MHz 2000	W							
	Traverseway:	No Traverseway	Specific E										
	Description of Location:	8150 Albany Rd Burkesville, KY 42717	Specific F	, cyuen									

EXHIBIT I

APPLICATION TO KENTUCKY AIRPORT ZONING COMMISSION

	TC 56-50E (Rev. 02/0
Kentucky Transportation Cabinet, Kentucky Airport Zoning Commission, 200 Mero APPLICATION FOR PERMIT TO CONSTRUCT OR ALTER INSTRUCTIONS INCLUDED	
 APPLICANT Name, Address, Telephone, Fax, etc. Shared Sites, LLC- Kamal Doshi 1390 Chain Bridge Rd #40 Mclean, VA 22101 703-893-0806 (phone) 703-852-7289 (fax) Representative of Applicant Name, Address, Telephone, Fax Boulevard Properties, LLC- Matt Wallack 7080-1150 	9. Latitude: 36 ° 46 35 55 " 10. Longitude: 85 ° 14 42 72 " 11. Datum: IF NAD83 IF NAD27 If Other 12. Nearest Kentucky City: Burkesville County Cumberland 13. Nearest Kentucky public use or Military airport: K441 Dale Hollow Regional
7383 Utica Blvd Lowville, NY 13367 315-376-3333 (phone) 315-376-8139 (fax)	14. Distance from #13 to Structure: 9.21 NM 15. Direction from #13 to Structure: SSE 16. Site Elevation (AMSL):
3. Application for: 同 New Construction 『 Alteration	16. She Elevation (AWSL): 1,005.00 Feet 17. Total Structure Height (AGL):
 Duration: Permanent Temporary (Months Days) Work Schedule: Start <u>15 Jul 2007</u> End <u>31 Dec 2007</u> 	18. Overall Height (#16 + #17) (AMSL): <u>1.368.00</u> Feet
5. Work Schedule: Start15_JUL2UU7 End31_Dec 2U07 6. Type: 阿 Antenna Tower 同 Crane 同 Building 同 Power Line 同 Landfill 同 Water Tank 同 Other	19. Previous FAA and/or Kentucky Aeronautical Study Number(s): AS-029-TZV-07-081
7. Marking/Painting and/or Lighting Preferred:	20. Description of Location: (Attach USGS 7.5 minute Quadrangle Map or an Airport layout Drawing with the precise site marked and any certified survey)
ଟ White - Medium Intensity 『Dual - Red & High Intensity White 디 White - High Intensity 『Other	8150 Albany Rd Burkesviłle, KY 42717
8. FAA Aeronautical Study Number	
 Description of Proposal: 325' wireless communications tower with 10' lightning rod located within second submittal dated 5/30/07(increased height). IF DESIRED HEIGI POSSIBLE HEIGHT. 	n fenced compound. To replace prior study# AS-029-TZV-081 and HT IS NOT AVAILABLE, PLEASE APPROVE GREATEST
22. Has a "NOTICE OF CONSTRUCTION OR ALTERATION" (FAA Form 7460-1 问 No 可Yes, When June 12, 2007) been filed with the Federal Aviation Administration?
CERTIFICATION: I hereby certify that all the above statements made by me are true, co	mplete and obrrect to the best of my knowledge and belief.
Matthew J. Wallack	is June 200)
Printed Name and Title Signature PENALTIES: Persons failing to comply with Kentucky Revised Statutes (KRS 18 050:Series) are liable for fines and/or imprisonment as set forth in KRS 183.990(3) in further penalties.	Date 3.861 through 183.990) and Kentucky Administrative Regulations (602 KAR). Non-compliance with Federal Aviation Administration Regulations may result
Commission Action:	rman, KAZC 🗖 Administrator, KAZC

ເບວດວນ

EXHIBIT J

GEOTECHNICAL REPORT

SUBSURFACE INVESTIGATION & FOUNDATION RECOMMENDATIONS

PROPOSED TOWER GREEN GROVE BURKESVILLE, KENTUCKY

Prepared for:

SHARED SITES, LLC LOWVILLE, NEW YORK

Prepared by:

ALT & WITZIG ENGINEERING, INC. WEST CHESTER, OHIO

APRIL 16, 2007

PROJECT NO. 07CN0071



Alt & Witzig Engineering, Inc. 6205 Schumacher Park Drive • West Chester, Ohio 45069 (513) 777-9890 • Fax (513) 777-9070

April 16, 2007

Shared Sites, L.L.C. 7383 Utica Blvd Lowville, NY 13367 ATTN: Mr. Matthew J. Wallack

> RE: Subsurface Investigation & Foundation Recommendations Tower Site: Green Grove State Road 90 Burkesville, Kentucky Alt & Witzig File: 07CN0071

Gentlemen:

In compliance with your request, we have completed a foundation investigation and evaluation for the above referenced project. It is our pleasure to transmit herewith four (4) copies of our report.

SITE LOCATION:

The site is located in Burkesville, Kentucky. Specifically, this site is located at 8150 Albany Road. The general vicinity of the site is shown on the enclosed site location map in the appendix of this report.

The purpose of this subsurface investigation was to determine the various soils profile components, determine the engineering characteristics of the materials encountered, and provide information to be used in preparing foundation designs for the proposed communication tower.

Field Services

The field investigation included reconnaissance of the project site, drilling four (4) soil borings for the tower. Additionally, or investigation included performing standard penetration tests, and obtaining soil samples retained in the standard split-spoon sampler. The apparent groundwater level at the boring location was also determined.

The soil boring was performed with a conventional drilling rig equipped with a rotary head. Conventional hollow-stem augers were used to advance the holes. Representative samples were obtained employing split-spoon sampling procedures in accordance with ASTM Procedure D-1586.

Shared Sites, LLC Alt & Witzig File No.: 07CN0071 April 16, 2007 Page 2

During the sampling procedure, standard penetration tests were performed at regular intervals to obtain the standard penetration value of the soil. The standard penetration value is defined as the number of blows of a 140-pound hammer, falling thirty (30) inches, required to advance the split-spoon sampler one (1) foot into the soil. The results of the standard penetration tests indicate the relative density and comparative consistency of the soils, and thereby provide a basis for estimating the relative strength and compressibility of the soil profile components.

Laboratory Testing

The types of soils encountered in the borings were visually classified and are described in detail on the boring logs. Representative samples of the soils encountered in the field were placed in sample jars and are now stored in our laboratory. Unless notified to the contrary, all samples will be disposed of after three (3) months.

Recommendations for Tower

Information provided by Shared Site, LLC indicates that a guyed cellular tower will be constructed at this site. It is anticipated that the tower will not exceed 300 feet in height. It is anticipated that the structural loads of the tower will be supported by conventional spread footings.

Our borings encountered medium stiff and stiff clay, silty clay, and silt across the site. Boring B-2 encountered fine sand or very heavily weathered sandstone at approximately fourteen (14) feet below grade.

The following soil parameters can be used to design a shallow foundation. Due to the seasonal variations in moisture content and freeze thaw cycles, no skin friction or resistance to passive pressure should be considered above three (3) feet.

Soil Description	Tressure Demastry		Density	ф	Kp	Coefficient of Friction Against Sliding	Cohesion (psf)
Clay and Silt	4' - 19'	2,500	110	15°	1.7	0.5	1000
Sandy Clay to Silty Clay	19' +	2,000	100	12°	1.5	0.5	500

The weight of the backfill above the footings will be used to resist uplift forces; therefore, it is recommended that proper compaction techniques be maintained. It is recommended that a density of 100% maximum dry density in accordance with ASTM D-698 be achieved above the footings to finished grade for all fill. If on-site soils are used, the excavation should be ramped so that a drive or walk-behind sheepfoot can be used to compact the clayey soils.

Shared Sites, LLC Alt & Witzig File No.: 07CN0071 April 16, 2007 Page 3

The groundwater should be anticipated at the soil/rock interface. All borings indicated dry conditions during and upon completion of operations However, depending upon the weather conditions while excavations are open, seepage from surface runoff may occur into shallow excavations. Since these foundation materials tend to soften when exposed to free water, every effort should be made to keep the excavations dry should water be encountered.

Often, because of design and construction details that occur on a project, questions rise concerning the soil conditions. If we can give further service in these matters, please contact us at your convenience.


Respectfully Submitted,

ALT & WITZIG ENGINEERING, INC.

Robert Smith Project Engineer

Patrick A. Knoll, P.E.

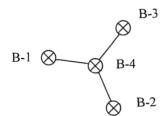
APPENDIX



Name: BURKESVILLE Date: 4/13/2007 Scale: 1 inch equals 2000 feet Location: 36° 46' 35.55" N 85° 14' 42.72" W Caption: Site Location Map 07CN0071 Green Grove Tower Burkesville, Kentucky

Boring Location Plan

Proposed Tower: Green Grove Burkesville, Kentucky Shared Sites, LLC



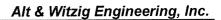
SR 90



Not To Scale

07CN0071

RECORD OF SUBSURFACE EXPLORATION



CLIENT PROJECT NAME LOCATION		Shared Sites, LLC Green Grove Cell Tower Burkesville, KY									Boring # Alt & Witzig File No.			B-4 07CN0071		
200/110/1	DR	ILLING and SAMPLING INFORMATION														
Date Started	4/12	2/2007 Hammer Wt <u>140</u> lbs														
Date Completed										<u>'</u>	ssive					
Boring Method	<u>HS</u> /	Spoon Sampler OD 2_ in.								Standard Penetration Test, N Blows/foot	Qu - tsf Unconfined Compressive Strength	Pp - tsf Pocket Penetrometer	%			
STRATA ELEV		SOIL CLASSIFICATION		cale	epth	No.	Type	Graphics	Water	d Penetrat ot	Unconfine	Pocket Pe	Moisture Content %	š		
		SURFACE ELEVATION		Depth Scale	Strata Depth	Sample No.	Sample Type	Sampler Graphi	Ground Water	Standard Blows/foo	Qu - tsf Strength	Pp - tsf I	Moisture	Remarks		
		0.0-5" Topsoil	1													
		5"-7 0 Brown Mottled Gray Silty Clay Trace Sand				1	SS	X		8		1.8				
			-	5	7.0	2	SS	X		18		4.5				
			T			3	SS	X		24		4.5				
			-	10		4	ss	8		22		4.5				
		7 0-19 5 Brown and Red Clayey Silt														
			F	15		5	ss	Ø		15		3.0				
							1	Π								
			F	20	19.5						3					
		19 5-24 5 Red Sandey Clay with Limestone	F			6	SS	Å		13		1.0				
			F													
			[-	25	24.5	7	ss	Ø		11		1.0				
		24 5-31 0 Red and Brownish Black Silty Clay with	_													
		Limestone	-	30		-				7						
		Boring Terminated at 31 feet	_		31.0	8	ss	Å		7						
			-													
			F													
Ξ												<u> </u>		Sample Type		
<u>Boring M</u> HSA - Hollow S CFA - Continuo DC - Driving Ca MD - Mud Drillir	tem A us Fli ising	ugers ght Auger	▼ ▼ 0	At Aft Wa	Comp er <u>24</u> ater or	n Rod		<u>Dry</u> ע	1	ft. ft.				SANDE TYPE SS - Driven Split Spoon ST - Pressed Shelby Tube CA - Continuous Flight Auger RC - Rock Core CU - Cuttings		

RECORD OF SUBSURFACE EXPLORATION

Alt & Witzig Engineering, Inc.

PROJECT NAME Green		ared Sites, LLC een Grove Cell Tower rkesville, KY		-						Borin Alt &		ile No.	B-3 07CN0071
Date Started Date Completed Boring Method STRATA ELEV	4/12/200			Depth Scale	Strata Depth	Sample No.	Sample Type	Sampler Graphics	Ground water Standard Penetration Test, N -	Blows/root Qu - tsf Unconfined Compressive Strenath	Pp - tsf Pocket Penetrometer	Moisture Content %	Remarks
		0.0-4" Topsoil 4"-7 0 Reddish Brown Clayey Silt		5	7.0	1	SS SS	X	1 [*] 2'		4.5 4.5		
		7 0-9 5 Red and Brown Silty Clay 9 5-16 0 Yellowish Brown Silty Clay		10	9.5	4	SS		1		0.5		
		Boring Terminated at 16 0 feet		15	16 0	5	SS	X	1	2	1.3		
Boring Method Boring Method HSA - Hollow Stem Augers CFA - Continuous Flight Auger DC - Driving Casing MD - Mud Drilling					OUNE Comp er ater or - Borir	etion hoi Rods	<u>Dry</u> urs s <u>Dr</u>		ft ft. ft.			9 () 	Sample Type SS - Driven Split Spoon ST - Pressed Shelby Tube CA - Continuous Flight Auger RC - Rock Core CU - Cuttings

RECORD OF SUBSURFACE EXPLORATION

Alt & Witzig Engineering, Inc.

PROJECT NAME Gr		Shared Sites, LLC Green Grove Cell Tower Burkesville, KY							Boring Alt & W		ile No.	B-2 07CN0071		
Date Started Date Completed Boring Method	4/12/2									on Test, N -	Compressive	etrometer		
STRATA ELEV		SOIL CLASSIFICATION		Depth Scale	Strata Depth	Sample No.	Sample Type	Sampler Graphics	Ground Water	Standard Penetration Test, N Blows/foot	Qu - tsf Unconfined Compressive Strength	Pp - tsf Pocket Penetrometer	Moisture Content %	Remarks
		0.0-6" Topsoil	┦	<u>ă</u>	<u>5</u>	Ň	ŭ	Ň	U	ю́Ш	σΰ	<u> </u>	Σ	<u> </u>
			-			1	SS	X		10		3.0		
				5		2	ss	Ø	1	18		4.5		
		6"-14 5 Reddish Brown Silty Clay Trace Gravel				3	ss	X		14		2.0		
				10	L 	4	SS	X		14		2.5		
				45	14.5									
		14.5-16.0 Brown and Gray Dry Fine Sand		15	16.0	5	ss	M		13				
		Boring Terminated at 16 0 feet												
			-											
							ann							
			-	-										
Boring M HSA - Hollow S CFA - Continuc DC - Driving Ca	otem Aug ous Fligh asing		 	At Aft		letion ho	<u>Dry</u> urs		L		- I		8 (F	<u>Sample Type</u> SS - Driven Split Spoon ST - Pressed Shelby Tube CA - Continuous Flight Auger RC - Rock Core
MD - Mud Drilli	нg		0		ater or - Borir					ft.				CU - Cuttings

RECORD OF SUBSURFACE EXPLORATION

Alt & Witzig Engineering, Inc.

PROJECT NAME		Shared Site Green Grov Burkesville,	e Cell Tower										Boring Alt & V		ile No.	B-1 07CN0071
	DR		PLING INFORMATION	Г	 				r							1
Date Started	4/12	2/2007	Hammer Wt. <u>140</u>	lbs												
Date Completed	4/12	2/2007	Hammer Drop <u>30</u>	in.								r	sive			
Boring Method	<u>HS</u>	4	Spoon Sampler OD <u>2</u>	in.								Standard Penetration Test, N Blows/foot	Qu - tsf Unconfined Compressive Strength	Pp - tsf Pocket Penetrometer	%	
STRATA ELEV		SOIL CLASSIFICATION			dee	: cale	epth	No.	Type	Sampler Graphics	Ground Water Standard Penetra	d Penetrat oot	Duconfine	Pocket Pe	Moisture Content %	<u>ې</u>
		SUR	FACE ELEVATION		44000	Leptn Scale	Strata Depth	Sample No.	Sample Type	Sampler	Ground	Standar Blows/fc	Qu - tsf Strength	Pp - tsf	Moisture	Remarks
		·	0.0-4" Topsoil		-											
				•	-			1	ss	X		11		3.0		
		4"-9.5 Redd	ish Brown Silty Clay Trace	Gravel	5			2	ss			14		3.5		
				·	-		-	~	33	Δ		14		0.0		
					-			3	ss	X		14		2.3		
					-1	0	9.5	4	ss	X		10		2.0		
		9.5-14.5	Reddish and Brown Clayey	Silt	-		ŀ									
					_	1	4.5									
		14 5-1	5.0 Red and Brown Silty Cla	av			-	5	ss	X		50/2"		1.3		
	-		ng Terminated at 16.0 feet	-1	_		-		ľ							
					-											
日					-											
					_											
					-											
E					-											
					-											
H																
E					-											
Boring N					ــلـــا م	ROI	JNDV	і лат	l	L		L		1	·	Sample Type
HSA - Hollow S CFA - Continue				<u> </u>			mplet					ft.			S	S - Driven Split Spoon T - Pressed Shelby Tube
CFA - Continuous Flight Auger) V		r on F oring		Dry		ft ft	t			R	A - Continuous Flight Auger C - Rock Core U - Cuttings			

GENERAL NOTES

SAMPLE IDENTIFICATION

The Unified Soil Classification System is used to identify the soil unless otherwise noted.

SOIL PROPERTY SYMBOLS

- N: Standard "N" penetration: Blows per foot of a 140 pound hammer falling 30 inches on a 2 inch O.D. split-spoon.
- Qu: Unconfined compressive strength, TSF
- Qp: Penetrometer value, unconfined compressive strength, TSF
- Mc: Water content, %
- LL: Liquid limit, %
- PL: Plastic limit, %
- Dd: Natural dry density, PCF
- Apparent groundwater level at time noted after completion

DRILLING AND SAMPLING SYMBOLS

- SS: Split-spoon 1 3/8" I.D., 2" O.D., except where noted
- ST: Shelby tube 3" O.D., except where noted
- AU: Auger sample
- DB: Diamond bit
- CB: Carbide bit
- WS: Washed sample

RELATIVE DENSITY AND CONSISTENCY CLASSIFICATION

TERM (NON-COHESIVE SOILS)	BLOWS PER FOOT
Very loose	0 - 4
Loose	5 - 10
Firm	11 - 30
Dense	31 - 50
Very Dense	Over 50
TERM (COHESIVE SOILS)	<u>Qu (TSF)</u>
Very soft	0 - 0.25
Soft	0.25 - 0.50
Medium	0.50 - 1.00
Stiff	1.00 - 2.00
Very Stiff	2.00 - 4.00
Hard	4.00+

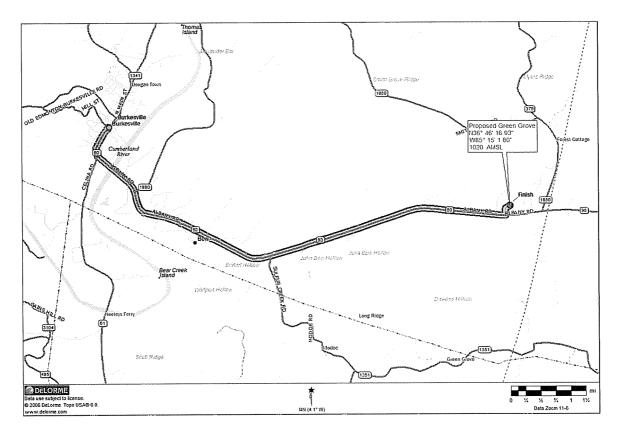
PARTICLE SIZE

Boulders	8 in (+)	Coarse Sand	5 mm-0.6 mm	Silt	0.075 mm - 0.005 mm
Cobbles	8 in 3 in.	Medium Sand	0.6mm-0.2 mm	Clay	0.005mm(-)
Gravel	3 in 5 mm	Fine Sand	0.2mm-0.075 mm		

EXHIBIT K

DIRECTIONS TO WCF SITE

WCF LOCATION MAP



DIRECTIONS TO WCF FROM COUNTY SEAT

From the Cumberland County Court House proceed south out of town on SR 61 / SR 90 approx. .57 miles to where SR 61 and SR 90 split. Continue to follow SR 90 east approx. 7.57 miles. WCF access drive follows existing access farm access drive on left.

These directions were prepared by:

David B. Jantzi Boulevard Properties 7383 Utica Boulevard Lowville, NY 13367 (315) 523-6258 .

EXHIBIT L

COPY OF

MEMORANDUM OF REAL ESTATE AGREEMENT

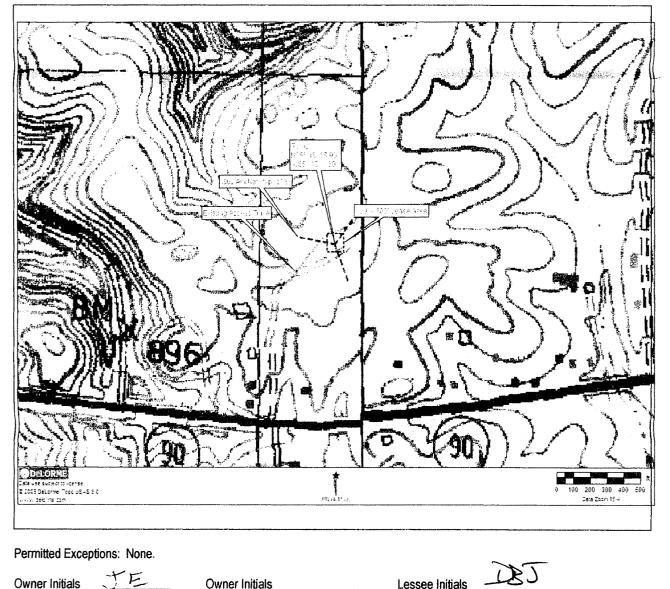
EXHIBIT A Site Agreement - Site Description – Permitted Exceptions

Site Name: Green Grove Site I.D.:_____ Site situated in the City/Town of Burkesville, County of Cumberland, State of Kentucky commonly described as follows:

Legal Description: A portion of the premises located at address: 8150 Albany Rd, Burkesville 42717

more particularly described in Deed to: <u>J.E. Willen and Marie Willen</u> dated <u>May 8th, 1979</u> and recorded in <u>Cumberland</u> County Registry of Deeds at Book <u>79</u>, Page<u>584</u>. Tax Map <u>88</u>, Plot <u>59</u>

Sketch of Site:



Note: Owner and Lessee may, at Lessee's option, replace this Exhibit with an exhibit setting forth the legal description of the property on which the Site is located and/or a more detailed survey or drawing depicting the Site.

E

3-5-07 11:15 AL

This instrument prepared by

David B. Jantzi

After recording please return to: Shared Sites WV, LLC, 1390 Chain Bridge Road #40, McLean VA 22101

Tax Map No. 88, Plot No. 59 Notice to Clerk: Both Owner and Lessee are to be indexed in the Grantors and Grantees Indices.

Memorandum of Site Lease Agreement

(Exhibit B of the Lease Agreement)

Site Name: Green Grove

Site I.D.:

This memorandum evidences that a lease was made and entered into by written Site Lease Agreement dated 02-01-2007, between J.E. Willen ("Owner") and Shared Sites WV, LLC, a West Virginia limited liability company ("Lessee"), the terms and conditions of which are incorporated herein by reference.

Such Agreement provides in part that Owner leases to Lessee a portion of a certain site ("Site") located at 8150 Albany Rd., City of Burkesville, County of Cumberland, State of KY owned by Owner, as described in Exhibit A attached hereto, with grant of easement for unrestricted rights of access thereto and to electric, telephone and guy wire facilities for an initial term of five (5) years, which term is subject to ten (10) additional five (5) year extension periods by Lessee. IN WITNESS WHEREOF, the parties have executed the Memorandum as of the day and year first above written.

"Owner"

"Owner"

Bv: Name: Nillen Title: Owner Date: Address: 2181 Red Bank Circle Sevierville, TN 37876

"Lessee" Shared Sites WV, LLC David B. Jantzi Consultant 2-01-0> 1390 Chain Bridge Road #40

McLean, VA 22101



STATE OF <u>KENTUC</u>KY CITY/COUNTY OF <u>Cumber land</u>, ss

(Lessee Notary Block)

The foregoing instrument was acknowledged before me this <u>164</u> day of <u>Acharata</u>, 2006, by <u>David B. Jantz</u> (Name), <u>Consultant</u> (Title) of Shared Sites <u>WV, LLC, a West Virginia limited liability company</u> (Lessee) on behalf of the <u>limited liability</u> <u>company</u>.

(AFFIX NOTARIAL SEAL)

Sharm

My commission expires: $2 \cdot 1 - 09$

STATE OF <u>Kentucky</u> CITY/COUNTY OF <u>Cumberland</u>, ss

(Owner Notary Block for Individuals)

The foregoing instrument was acknowledged before me this 154 day of Juliuary 2007, 2006, by $\overline{J \cdot \mathcal{E} \cdot \omega}$, $(|e_{th}|)$ and (Name(s) as applicable) descent an Owner.

(AFFIX NOTARIAL SEAL)

My commission expires: 2 - 1 - 29

STATE OF _______,ss

(Owner Notary Block for Companies)

The foregoing instrument was acknowledged before	e me this day of
, 2006, by	(Name),
(Title) of	(Owner – Name of Business,
N/A if not applicable) a	(e.g. A West Virginia Corporation, N/A
if not applicable) on behalf of the	(Type of Entity- e.g. Corporation, N/A if
not applicable).	

(AFFIX NOTARIAL SEAL)

NOTARY PUBLIC

My commission expires:_____

STATE OF KENTUCKY	
this instrument was filed for record on the 54	L.
This instrument was filed for record on the 57 March 2007 at 11.15 o'clock A M. Recorded in Leose Book No. Lole Pare No.	day of
Recorded in Leose Book No. Lolo Page No. 4	and duly
of the records in this office	57
Given under my hand this the5 te	
of March 2001	day
KIM KING, CLERK	
- Elizabeth lenders	
0	D.C.
0	

· ~

LYNN W. CYPHERS CUMBERLAND COUNTY CLERK

COUNTY NO 029 DATE 3.5		2001
RECEIVED Boulevand & Log		
ADDRESS		
AS PAYMENT FOR	AMO	UNT
MARRIAGE LICENSE		
DEEDS AND EASEMENTS		
POWER OF ATTORNEY		
REAL ESTATE MORTGAGES		
CHATTEL MTGE. AND FINANCING STMTS.		
LEASE	17	∞
DEED TRANSFER TAX		
PLATS		
AFFIDAVIT OF DESCENT	L	
ARTICLES OF INCORPORATION		
ESTATE SETTLEMENTS		
MECHANICS		
NOTARY BOND		L
DEED OF RELEASE		
FILING FEES		
MISCELLANEOUS		
TOTAL	17	00
8993 RECEIVED BY PHIL CLORE CO - LOUISVILLE, KY	FAA	<u>Dc.</u> 15393

EXHIBIT M

FLOOD PLAIN CERTIFICATION

McKinney Land Surveying 103 South Reed Street Columbia, KY 42728 floydboxer@yaboo.com

McKinney Land Surveying

......

May 25, 2007

To Whom It May Concern:

The "Green Grove" site located in Cumberland County, Kentucky {Proposed for lease by Shared Sites WV, L.L.C., for the purpose of erecting a telecommunications tower} is classified as **Zone C**. This classification is zoning for an unincorporated area. For more information on this zoning description, please refer to <u>The United</u> <u>States Department of Housing and Urban Authority-Federal Insurance</u> <u>Administration</u>.

....

۴.

. . .

· • ...

Respectfully,

Michael E. McKinney

P.L.S. #3318

EXHIBIT N

NOTIFICATION LISTING

CERTIFICATION OF NOTIFICATION

J.E. Willen Trust 2181 Red Bank Circle Sevierville, TN 37876

Sandra Joan Harrell 2362 Shaconage Trail Sevierville, TN 37876

Ethel Page Fraley Page Estate 8710 Albany Road Burkesville, KY 42717

Andron L. and Geneva Teal 13978 Smiths Grove Road Burkesville, KY 42717

William David and Nancy L. Denny 8390 Albany Road Burkesville, KY 42717

Joey Burchett 8364 Albany Road Burkesville, KY 42717

Charlie C. Pharis 8206 Albany Road Burkesville, KY 42717

A.B. Pharis 8205 Albany Road Burkesville, KY 42717

Jerry I. McCutchen Box 7009 Burkesville, KY 42717

Lannie S. and Kristi M. Willen 8604 Albany Road Burkesville, KY 42717

Richard and Mary M. Claywell 5314 Casandra Ct. Jeffersonville, IN 47130 W.H. and Goff Hudson c/o Billy Mitchell Hudson 210 Botto Lane PO Box 83 Boston, KY 40107

Lonnie and Sharon Willen 8598 Albany Road Burkesville, KY 42717

A.B. and Mervin Pharis 119 Palestine Road Burkesville, KY 42717

Smith Heritage of Burkesville, LLC c/o Laura L. Butler PO Box 247 Burkesville, KY 42717

Lillian I. Lewis c/o Mary Higdon 185 Blackburn road Rineyville, KY 40162

Cathrine V. Boother 13135 Smith Grove Road Burkesville, KY 42717

Mary A. Graves Odel Burchett Est. PO Box 23 Burkesville, KY 42717

William H. Meyers 8494 Albany Road Burkesville, KY 42717

Honorable Tim Hicks PO Box 826 Burkesville, KY 42717

EXHIBIT O

COPY OF PROPERTY OWNER NOTIFICATION

J.E. Willen Trust 2181 Red Bank Circle Sevierville, TN 37876

RE: Public Notice – Kentucky Public Service Commission Docket No.: 2007-00062

Dear Sir or Madam:

Shared Sites, LLC and American Cellular Corporation are making application to the Kentucky Public Service Commission (PSC) for a Certificate of Public Convienence and Necessity to construct and operate a new facility to provide wireless communication services. In an effort to minimize the visual effect of the structure we have moved the proposed location approx. 2000' further back from Rt. 90 than the original location and increased the height from 300' to 325'. This 2nd notification letter is being sent to you because of the changes in location and height. The facility will include a 325-foot tower with appurtenances attached to a maximum height of 335 feet, and a ground level equipment shelter(s) to be located at 8150 Albany Road, Burkesville, KY 42717. The PSC regulations dictate that all owners of property within 500' of the proposed wireless facility is proposed, are to be notified in writing. In addition, Shared Sites is required to notify the ranking local government official(s). This notice is being sent to you because you own property within a 500' radius of the proposed tower or own property which adjoins the proposed tower or own property which adjoins the proposed.

The Kentucky Public Service Commission invites your comments regarding the proposed construction. You also have the right to intervene in this matter. Your initial communication to the PSC must be received by the PSC within 20 days of the date of the Postal cancellation on the envelope this letter was received in. Your comments and request for intervention should be addressed to: Executive Director's Office, Public Service Commission of Kentucky, 211 Sower Boulevard, Post Office Box 615, Frankfort, KY 40602-0615. Please refer to Docket No.: 2007-00062 in your correspondence.

Please feel free to contact David Jantzi at 315-376-3333, if you have any questions.

David B. Jantzi Boulevard Properties, LLC Representing: Shared Sites, LLC

Sandra Joan Harrell 2362 Shaconage Trail Sevierville, TN 37876

RE: Public Notice – Kentucky Public Service Commission Docket No.: 2007-00062

Dear Sir or Madam:

Shared Sites, LLC and American Cellular Corporation are making application to the Kentucky Public Service Commission (PSC) for a Certificate of Public Convienence and Necessity to construct and operate a new facility to provide wireless communication services. In an effort to minimize the visual effect of the structure we have moved the proposed location approx. 2000' further back from Rt. 90 than the original location and increased the height from 300' to 325'. This 2nd notification letter is being sent to you because of the changes in location and height. The facility will include a 325-foot tower with appurtenances attached to a maximum height of 335 feet, and a ground level equipment shelter(s) to be located at 8150 Albany Road, Burkesville, KY 42717. The PSC regulations dictate that all owners of property within 500' of the proposed wireless facility is proposed, are to be notified in writing. In addition, Shared Sites is required to notify the ranking local government official(s). This notice is being sent to you because you own property within a 500' radius of the proposed tower or own property which adjoins the proposed tower or own property which adjoins the proposed.

The Kentucky Public Service Commission invites your comments regarding the proposed construction. You also have the right to intervene in this matter. Your initial communication to the PSC must be received by the PSC within 20 days of the date of the Postal cancellation on the envelope this letter was received in. Your comments and request for intervention should be addressed to: Executive Director's Office, Public Service Commission of Kentucky, 211 Sower Boulevard, Post Office Box 615, Frankfort, KY 40602-0615. Please refer to Docket No.: 2007-00062 in your correspondence.

Please feel free to contact David Jantzi at 315-376-3333, if you have any questions.

David B. Jantzi Boulevard Properties, LLC Representing: Shared Sites, LLC

Ethel Page Fraley Page Estate 8710 Albany Road Burkesville, KY 42717

RE: Public Notice – Kentucky Public Service Commission Docket No.: 2007-00062

Dear Sir or Madam:

Shared Sites, LLC and American Cellular Corporation are making application to the Kentucky Public Service Commission (PSC) for a Certificate of Public Convienence and Necessity to construct and operate a new facility to provide wireless communication services. In an effort to minimize the visual effect of the structure we have moved the proposed location approx. 2000' further back from Rt. 90 than the original location and increased the height from 300' to 325'. This 2nd notification letter is being sent to you because of the changes in location and height. The facility will include a 325-foot tower with appurtenances attached to a maximum height of 335 feet, and a ground level equipment shelter(s) to be located at 8150 Albany Road, Burkesville, KY 42717. The PSC regulations dictate that all owners of property within 500' of the proposed wireless facility is proposed, are to be notified in writing. In addition, Shared Sites is required to notify the ranking local government official(s). This notice is being sent to you because you own property within a 500' radius of the proposed tower or own property which adjoins the proposed.

The Kentucky Public Service Commission invites your comments regarding the proposed construction. You also have the right to intervene in this matter. Your initial communication to the PSC must be received by the PSC within 20 days of the date of the Postal cancellation on the envelope this letter was received in. Your comments and request for intervention should be addressed to: Executive Director's Office, Public Service Commission of Kentucky, 211 Sower Boulevard, Post Office Box 615, Frankfort, KY 40602-0615. Please refer to Docket No.: 2007-00062 in your correspondence.

Please feel free to contact David Jantzi at 315-376-3333, if you have any questions.

David B. Jantzi Boulevard Properties, LLC Representing: Shared Sites, LLC

Andron L. and Geneva Teal 13978 Smiths Grove Road Burkesville, KY 42717

RE: Public Notice – Kentucky Public Service Commission Docket No.: 2007-00062

Dear Sir or Madam:

Shared Sites, LLC and American Cellular Corporation are making application to the Kentucky Public Service Commission (PSC) for a Certificate of Public Convienence and Necessity to construct and operate a new facility to provide wireless communication services. In an effort to minimize the visual effect of the structure we have moved the proposed location approx. 2000' further back from Rt. 90 than the original location and increased the height from 300' to 325'. This 2nd notification letter is being sent to you because of the changes in location and height. The facility will include a 325-foot tower with appurtenances attached to a maximum height of 335 feet, and a ground level equipment shelter(s) to be located at 8150 Albany Road, Burkesville, KY 42717. The PSC regulations dictate that all owners of property within 500' of the proposed wireless facility is proposed, are to be notified in writing. In addition, Shared Sites is required to notify the ranking local government official(s). This notice is being sent to you because you own property within a 500' radius of the proposed tower or own property which adjoins the proposed tower or own property which adjoins the proposed.

The Kentucky Public Service Commission invites your comments regarding the proposed construction. You also have the right to intervene in this matter. Your initial communication to the PSC must be received by the PSC within 20 days of the date of the Postal cancellation on the envelope this letter was received in. Your comments and request for intervention should be addressed to: Executive Director's Office, Public Service Commission of Kentucky, 211 Sower Boulevard, Post Office Box 615, Frankfort, KY 40602-0615. Please refer to Docket No.: 2007-00062 in your correspondence.

Please feel free to contact David Jantzi at 315-376-3333, if you have any questions.

David B. Jantzi Boulevard Properties, LLC Representing: Shared Sites, LLC

William David and Nancy L. Denny 8390 Albany Road Burkesville, KY 42717

RE: Public Notice – Kentucky Public Service Commission Docket No.: 2007-00062

Dear Sir or Madam:

Shared Sites, LLC and American Cellular Corporation are making application to the Kentucky Public Service Commission (PSC) for a Certificate of Public Convienence and Necessity to construct and operate a new facility to provide wireless communication services. In an effort to minimize the visual effect of the structure we have moved the proposed location approx. 2000' further back from Rt. 90 than the original location and increased the height from 300' to 325'. This 2nd notification letter is being sent to you because of the changes in location and height. The facility will include a 325-foot tower with appurtenances attached to a maximum height of 335 feet, and a ground level equipment shelter(s) to be located at 8150 Albany Road, Burkesville, KY 42717. The PSC regulations dictate that all owners of property within 500' of the proposed wireless facility is proposed, are to be notified in writing. In addition, Shared Sites is required to notify the ranking local government official(s). This notice is being sent to you because you own property within a 500' radius of the proposed tower or own property which adjoins the proposed.

The Kentucky Public Service Commission invites your comments regarding the proposed construction. You also have the right to intervene in this matter. Your initial communication to the PSC must be received by the PSC within 20 days of the date of the Postal cancellation on the envelope this letter was received in. Your comments and request for intervention should be addressed to: Executive Director's Office, Public Service Commission of Kentucky, 211 Sower Boulevard, Post Office Box 615, Frankfort, KY 40602-0615. Please refer to Docket No.: 2007-00062 in your correspondence.

Please feel free to contact David Jantzi at 315-376-3333, if you have any questions.

David B. Jantzi Boulevard Properties, LLC Representing: Shared Sites, LLC

Joey Burchett 8364 Albany Road Burkesville, KY 42717

RE: Public Notice – Kentucky Public Service Commission Docket No.: 2007-00062

Dear Sir or Madam:

Shared Sites, LLC and American Cellular Corporation are making application to the Kentucky Public Service Commission (PSC) for a Certificate of Public Convienence and Necessity to construct and operate a new facility to provide wireless communication services. In an effort to minimize the visual effect of the structure we have moved the proposed location approx. 2000' further back from Rt. 90 than the original location and increased the height from 300' to 325'. This 2nd notification letter is being sent to you because of the changes in location and height. The facility will include a 325-foot tower with appurtenances attached to a maximum height of 335 feet, and a ground level equipment shelter(s) to be located at 8150 Albany Road, Burkesville, KY 42717. The PSC regulations dictate that all owners of property within 500' of the proposed wireless facility is proposed, are to be notified in writing. In addition, Shared Sites is required to notify the ranking local government official(s). This notice is being sent to you because you own property within a 500' radius of the proposed tower or own property which adjoins the proposed.

The Kentucky Public Service Commission invites your comments regarding the proposed construction. You also have the right to intervene in this matter. Your initial communication to the PSC must be received by the PSC within 20 days of the date of the Postal cancellation on the envelope this letter was received in. Your comments and request for intervention should be addressed to: Executive Director's Office, Public Service Commission of Kentucky, 211 Sower Boulevard, Post Office Box 615, Frankfort, KY 40602-0615. Please refer to Docket No.: 2007-00062 in your correspondence.

Please feel free to contact David Jantzi at 315-376-3333, if you have any questions.

David B. Jantzi Boulevard Properties, LLC Representing: Shared Sites, LLC

Charlie C. Pharis 8206 Albany Road Burkesville, KY 42717

RE: Public Notice – Kentucky Public Service Commission Docket No.: 2007-00062

Dear Sir or Madam:

Shared Sites, LLC and American Cellular Corporation are making application to the Kentucky Public Service Commission (PSC) for a Certificate of Public Convienence and Necessity to construct and operate a new facility to provide wireless communication services. In an effort to minimize the visual effect of the structure we have moved the proposed location approx. 2000' further back from Rt. 90 than the original location and increased the height from 300' to 325'. This 2nd notification letter is being sent to you because of the changes in location and height. The facility will include a 325-foot tower with appurtenances attached to a maximum height of 335 feet, and a ground level equipment shelter(s) to be located at 8150 Albany Road, Burkesville, KY 42717. The PSC regulations dictate that all owners of property within 500' of the proposed wireless facility is proposed, are to be notified in writing. In addition, Shared Sites is required to notify the ranking local government official(s). This notice is being sent to you because you own property within a 500' radius of the proposed tower or own property which adjoins the proposed.

The Kentucky Public Service Commission invites your comments regarding the proposed construction. You also have the right to intervene in this matter. Your initial communication to the PSC must be received by the PSC within 20 days of the date of the Postal cancellation on the envelope this letter was received in. Your comments and request for intervention should be addressed to: Executive Director's Office, Public Service Commission of Kentucky, 211 Sower Boulevard, Post Office Box 615, Frankfort, KY 40602-0615. Please refer to Docket No.: 2007-00062 in your correspondence.

Please feel free to contact David Jantzi at 315-376-3333, if you have any questions.

David B. Jantzi Boulevard Properties, LLC Representing: Shared Sites, LLC

A.B. Pharis 8205 Albany Road Burkesville, KY 42717

RE: Public Notice – Kentucky Public Service Commission Docket No.: 2007-00062

Dear Sir or Madam:

Shared Sites, LLC and American Cellular Corporation are making application to the Kentucky Public Service Commission (PSC) for a Certificate of Public Convienence and Necessity to construct and operate a new facility to provide wireless communication services. In an effort to minimize the visual effect of the structure we have moved the proposed location approx. 2000' further back from Rt. 90 than the original location and increased the height from 300' to 325'. This 2nd notification letter is being sent to you because of the changes in location and height. The facility will include a 325-foot tower with appurtenances attached to a maximum height of 335 feet, and a ground level equipment shelter(s) to be located at 8150 Albany Road, Burkesville, KY 42717. The PSC regulations dictate that all owners of property within 500' of the proposed wireless facility is proposed, are to be notified in writing. In addition, Shared Sites is required to notify the ranking local government official(s). This notice is being sent to you because you own property within a 500' radius of the proposed tower or own property which adjoins the proposed tower or own property which adjoins the proposed.

The Kentucky Public Service Commission invites your comments regarding the proposed construction. You also have the right to intervene in this matter. Your initial communication to the PSC must be received by the PSC within 20 days of the date of the Postal cancellation on the envelope this letter was received in. Your comments and request for intervention should be addressed to: Executive Director's Office, Public Service Commission of Kentucky, 211 Sower Boulevard, Post Office Box 615, Frankfort, KY 40602-0615. Please refer to Docket No.: 2007-00062 in your correspondence.

Please feel free to contact David Jantzi at 315-376-3333, if you have any questions.

David B. Jantzi Boulevard Properties, LLC Representing: Shared Sites, LLC

Jerry I. McCutchen Box 7009 Burkesville, KY 42717

RE: Public Notice – Kentucky Public Service Commission Docket No.: 2007-00062

Dear Sir or Madam:

Shared Sites, LLC and American Cellular Corporation are making application to the Kentucky Public Service Commission (PSC) for a Certificate of Public Convienence and Necessity to construct and operate a new facility to provide wireless communication services. In an effort to minimize the visual effect of the structure we have moved the proposed location approx. 2000' further back from Rt. 90 than the original location and increased the height from 300' to 325'. This 2nd notification letter is being sent to you because of the changes in location and height. The facility will include a 325-foot tower with appurtenances attached to a maximum height of 335 feet, and a ground level equipment shelter(s) to be located at 8150 Albany Road, Burkesville, KY 42717. The PSC regulations dictate that all owners of property within 500' of the proposed wireless facility is proposed, are to be notified in writing. In addition, Shared Sites is required to notify the ranking local government official(s). This notice is being sent to you because you own property within a 500' radius of the proposed tower or own property which adjoins the proposed tower or own property which adjoins the proposed.

The Kentucky Public Service Commission invites your comments regarding the proposed construction. You also have the right to intervene in this matter. Your initial communication to the PSC must be received by the PSC within 20 days of the date of the Postal cancellation on the envelope this letter was received in. Your comments and request for intervention should be addressed to: Executive Director's Office, Public Service Commission of Kentucky, 211 Sower Boulevard, Post Office Box 615, Frankfort, KY 40602-0615. Please refer to Docket No.: 2007-00062 in your correspondence.

Please feel free to contact David Jantzi at 315-376-3333, if you have any questions.

David B. Jantzi Boulevard Properties, LLC Representing: Shared Sites, LLC

Lannie S. and Kristi M. Willen 8604 Albany Road Burkesville, KY 42717

RE: Public Notice – Kentucky Public Service Commission Docket No.: 2007-00062

Dear Sir or Madam:

Shared Sites, LLC and American Cellular Corporation are making application to the Kentucky Public Service Commission (PSC) for a Certificate of Public Convienence and Necessity to construct and operate a new facility to provide wireless communication services. In an effort to minimize the visual effect of the structure we have moved the proposed location approx. 2000' further back from Rt. 90 than the original location and increased the height from 300' to 325'. This 2nd notification letter is being sent to you because of the changes in location and height. The facility will include a 325-foot tower with appurtenances attached to a maximum height of 335 feet, and a ground level equipment shelter(s) to be located at 8150 Albany Road, Burkesville, KY 42717. The PSC regulations dictate that all owners of property within 500' of the proposed wireless facility is proposed, are to be notified in writing. In addition, Shared Sites is required to notify the ranking local government official(s). This notice is being sent to you because you own property within a 500' radius of the proposed tower or own property which adjoins the proposed tower or own property which adjoins the proposed.

The Kentucky Public Service Commission invites your comments regarding the proposed construction. You also have the right to intervene in this matter. Your initial communication to the PSC must be received by the PSC within 20 days of the date of the Postal cancellation on the envelope this letter was received in. Your comments and request for intervention should be addressed to: Executive Director's Office, Public Service Commission of Kentucky, 211 Sower Boulevard, Post Office Box 615, Frankfort, KY 40602-0615. Please refer to Docket No.: 2007-00062 in your correspondence.

Please feel free to contact David Jantzi at 315-376-3333, if you have any questions.

David B. Jantzi Boulevard Properties, LLC Representing: Shared Sites, LLC

Richard and Mary M. Claywell 5314 Casandra Ct. Jeffersonville, IN 47130

RE: Public Notice – Kentucky Public Service Commission Docket No.: 2007-00062

Dear Sir or Madam:

Shared Sites, LLC and American Cellular Corporation are making application to the Kentucky Public Service Commission (PSC) for a Certificate of Public Convienence and Necessity to construct and operate a new facility to provide wireless communication services. In an effort to minimize the visual effect of the structure we have moved the proposed location approx. 2000' further back from Rt. 90 than the original location and increased the height from 300' to 325'. This 2nd notification letter is being sent to you because of the changes in location and height. The facility will include a 325-foot tower with appurtenances attached to a maximum height of 335 feet, and a ground level equipment shelter(s) to be located at 8150 Albany Road, Burkesville, KY 42717. The PSC regulations dictate that all owners of property within 500' of the proposed wireless facility is proposed, are to be notified in writing. In addition, Shared Sites is required to notify the ranking local government official(s). This notice is being sent to you because you own property within a 500' radius of the proposed tower or own property which adjoins the proposed tower or own property which adjoins the proposed.

The Kentucky Public Service Commission invites your comments regarding the proposed construction. You also have the right to intervene in this matter. Your initial communication to the PSC must be received by the PSC within 20 days of the date of the Postal cancellation on the envelope this letter was received in. Your comments and request for intervention should be addressed to: Executive Director's Office, Public Service Commission of Kentucky, 211 Sower Boulevard, Post Office Box 615, Frankfort, KY 40602-0615. Please refer to Docket No.: 2007-00062 in your correspondence.

Please feel free to contact David Jantzi at 315-376-3333, if you have any questions.

David B. Jantzi Boulevard Properties, LLC Representing: Shared Sites, LLC

W.H. and Goff Hudson c/o Billy Mitchell Hudson 210 Botto Lane PO Box 83 Boston, KY 40107

RE: Public Notice – Kentucky Public Service Commission Docket No.: 2007-00062

Dear Sir or Madam:

Shared Sites, LLC and American Cellular Corporation are making application to the Kentucky Public Service Commission (PSC) for a Certificate of Public Convienence and Necessity to construct and operate a new facility to provide wireless communication services. In an effort to minimize the visual effect of the structure we have moved the proposed location approx. 2000' further back from Rt. 90 than the original location and increased the height from 300' to 325'. This 2nd notification letter is being sent to you because of the changes in location and height. The facility will include a 325-foot tower with appurtenances attached to a maximum height of 335 feet, and a ground level equipment shelter(s) to be located at 8150 Albany Road, Burkesville, KY 42717. The PSC regulations dictate that all owners of property within 500' of the proposed wireless facility is proposed, are to be notified in writing. In addition, Shared Sites is required to notify the ranking local government official(s). This notice is being sent to you because you own property within a 500' radius of the proposed tower or own property which adjoins the proposed.

The Kentucky Public Service Commission invites your comments regarding the proposed construction. You also have the right to intervene in this matter. Your initial communication to the PSC must be received by the PSC within 20 days of the date of the Postal cancellation on the envelope this letter was received in. Your comments and request for intervention should be addressed to: Executive Director's Office, Public Service Commission of Kentucky, 211 Sower Boulevard, Post Office Box 615, Frankfort, KY 40602-0615. Please refer to Docket No.: 2007-00062 in your correspondence.

Please feel free to contact David Jantzi at 315-376-3333, if you have any questions.

David B. Jantzi Boulevard Properties, LLC Representing: Shared Sites, LLC

Lonnie and Sharon Willen 8598 Albany Road Burkesville, KY 42717

RE: Public Notice – Kentucky Public Service Commission Docket No.: 2007-00062

Dear Sir or Madam:

Shared Sites, LLC and American Cellular Corporation are making application to the Kentucky Public Service Commission (PSC) for a Certificate of Public Convienence and Necessity to construct and operate a new facility to provide wireless communication services. In an effort to minimize the visual effect of the structure we have moved the proposed location approx. 2000' further back from Rt. 90 than the original location and increased the height from 300' to 325'. This 2nd notification letter is being sent to you because of the changes in location and height. The facility will include a 325-foot tower with appurtenances attached to a maximum height of 335 feet, and a ground level equipment shelter(s) to be located at 8150 Albany Road, Burkesville, KY 42717. The PSC regulations dictate that all owners of property within 500' of the proposed wireless facility is proposed, are to be notified in writing. In addition, Shared Sites is required to notify the ranking local government official(s). This notice is being sent to you because you own property within a 500' radius of the proposed tower or own property which adjoins the proposed tower or own property which adjoins the proposed.

The Kentucky Public Service Commission invites your comments regarding the proposed construction. You also have the right to intervene in this matter. Your initial communication to the PSC must be received by the PSC within 20 days of the date of the Postal cancellation on the envelope this letter was received in. Your comments and request for intervention should be addressed to: Executive Director's Office, Public Service Commission of Kentucky, 211 Sower Boulevard, Post Office Box 615, Frankfort, KY 40602-0615. Please refer to Docket No.: 2007-00062 in your correspondence.

Please feel free to contact David Jantzi at 315-376-3333, if you have any questions.

David B. Jantzi Boulevard Properties, LLC Representing: Shared Sites, LLC

A.B. and Mervin Pharis 119 Palestine Road Burkesville, KY 42717

RE: Public Notice – Kentucky Public Service Commission Docket No.: 2007-00062

Dear Sir or Madam:

Shared Sites, LLC and American Cellular Corporation are making application to the Kentucky Public Service Commission (PSC) for a Certificate of Public Convienence and Necessity to construct and operate a new facility to provide wireless communication services. In an effort to minimize the visual effect of the structure we have moved the proposed location approx. 2000' further back from Rt. 90 than the original location and increased the height from 300' to 325'. This 2nd notification letter is being sent to you because of the changes in location and height. The facility will include a 325-foot tower with appurtenances attached to a maximum height of 335 feet, and a ground level equipment shelter(s) to be located at 8150 Albany Road, Burkesville, KY 42717. The PSC regulations dictate that all owners of property within 500' of the proposed wireless facility is proposed, are to be notified in writing. In addition, Shared Sites is required to notify the ranking local government official(s). This notice is being sent to you because you own property within a 500' radius of the proposed tower or own property which adjoins the proposed tower or own property which adjoins the proposed.

The Kentucky Public Service Commission invites your comments regarding the proposed construction. You also have the right to intervene in this matter. Your initial communication to the PSC must be received by the PSC within 20 days of the date of the Postal cancellation on the envelope this letter was received in. Your comments and request for intervention should be addressed to: Executive Director's Office, Public Service Commission of Kentucky, 211 Sower Boulevard, Post Office Box 615, Frankfort, KY 40602-0615. Please refer to Docket No.: 2007-00062 in your correspondence.

Please feel free to contact David Jantzi at 315-376-3333, if you have any questions.

David B. Jantzi Boulevard Properties, LLC Representing: Shared Sites, LLC

Smith Heritage of Burkesville, LLC c/o Laura L. Butler PO Box 247 Burkesville, KY 42717

RE: Public Notice – Kentucky Public Service Commission Docket No.: 2007-00062

Dear Sir or Madam:

Shared Sites, LLC and American Cellular Corporation are making application to the Kentucky Public Service Commission (PSC) for a Certificate of Public Convienence and Necessity to construct and operate a new facility to provide wireless communication services. In an effort to minimize the visual effect of the structure we have moved the proposed location approx. 2000' further back from Rt. 90 than the original location and increased the height from 300' to 325'. This 2nd notification letter is being sent to you because of the changes in location and height. The facility will include a 325-foot tower with appurtenances attached to a maximum height of 335 feet, and a ground level equipment shelter(s) to be located at 8150 Albany Road, Burkesville, KY 42717. The PSC regulations dictate that all owners of property within 500' of the proposed wireless facility is proposed, are to be notified in writing. In addition, Shared Sites is required to notify the ranking local government official(s). This notice is being sent to you because you own property within a 500' radius of the proposed tower or own property which adjoins the proposed.

The Kentucky Public Service Commission invites your comments regarding the proposed construction. You also have the right to intervene in this matter. Your initial communication to the PSC must be received by the PSC within 20 days of the date of the Postal cancellation on the envelope this letter was received in. Your comments and request for intervention should be addressed to: Executive Director's Office, Public Service Commission of Kentucky, 211 Sower Boulevard, Post Office Box 615, Frankfort, KY 40602-0615. Please refer to Docket No.: 2007-00062 in your correspondence.

Please feel free to contact David Jantzi at 315-376-3333, if you have any questions.

David B. Jantzi Boulevard Properties, LLC Representing: Shared Sites, LLC

Lillian I. Lewis c/o Mary Higdon 185 Blackburn road Rineyville, KY 40162

RE: Public Notice – Kentucky Public Service Commission Docket No.: 2007-00062

Dear Sir or Madam:

Shared Sites, LLC and American Cellular Corporation are making application to the Kentucky Public Service Commission (PSC) for a Certificate of Public Convienence and Necessity to construct and operate a new facility to provide wireless communication services. In an effort to minimize the visual effect of the structure we have moved the proposed location approx. 2000' further back from Rt. 90 than the original location and increased the height from 300' to 325'. This 2nd notification letter is being sent to you because of the changes in location and height. The facility will include a 325-foot tower with appurtenances attached to a maximum height of 335 feet, and a ground level equipment shelter(s) to be located at 8150 Albany Road, Burkesville, KY 42717. The PSC regulations dictate that all owners of property within 500' of the proposed wireless facility is proposed, are to be notified in writing. In addition, Shared Sites is required to notify the ranking local government official(s). This notice is being sent to you because you own property within a 500' radius of the proposed tower or own property which adjoins the proposed.

The Kentucky Public Service Commission invites your comments regarding the proposed construction. You also have the right to intervene in this matter. Your initial communication to the PSC must be received by the PSC within 20 days of the date of the Postal cancellation on the envelope this letter was received in. Your comments and request for intervention should be addressed to: Executive Director's Office, Public Service Commission of Kentucky, 211 Sower Boulevard, Post Office Box 615, Frankfort, KY 40602-0615. Please refer to Docket No.: 2007-00062 in your correspondence.

Please feel free to contact David Jantzi at 315-376-3333, if you have any questions.

David B. Jantzi Boulevard Properties, LLC Representing: Shared Sites, LLC

Cathrine V. Boother 13135 Smith Grove Road Burkesville, KY 42717

RE: Public Notice – Kentucky Public Service Commission Docket No.: 2007-00062

Dear Sir or Madam:

Shared Sites, LLC and American Cellular Corporation are making application to the Kentucky Public Service Commission (PSC) for a Certificate of Public Convienence and Necessity to construct and operate a new facility to provide wireless communication services. In an effort to minimize the visual effect of the structure we have moved the proposed location approx. 2000' further back from Rt. 90 than the original location and increased the height from 300' to 325'. This 2nd notification letter is being sent to you because of the changes in location and height. The facility will include a 325-foot tower with appurtenances attached to a maximum height of 335 feet, and a ground level equipment shelter(s) to be located at 8150 Albany Road, Burkesville, KY 42717. The PSC regulations dictate that all owners of property within 500' of the proposed wireless facility is proposed, are to be notified in writing. In addition, Shared Sites is required to notify the ranking local government official(s). This notice is being sent to you because you own property within a 500' radius of the proposed tower or own property which adjoins the proposed tower or own property which adjoins the proposed.

The Kentucky Public Service Commission invites your comments regarding the proposed construction. You also have the right to intervene in this matter. Your initial communication to the PSC must be received by the PSC within 20 days of the date of the Postal cancellation on the envelope this letter was received in. Your comments and request for intervention should be addressed to: Executive Director's Office, Public Service Commission of Kentucky, 211 Sower Boulevard, Post Office Box 615, Frankfort, KY 40602-0615. Please refer to Docket No.: 2007-00062 in your correspondence.

Please feel free to contact David Jantzi at 315-376-3333, if you have any questions.

David B. Jantzi Boulevard Properties, LLC Representing: Shared Sites, LLC

Mary A. Graves Odel Burchett Est. PO Box 23 Burkesville, KY 42717

RE: Public Notice – Kentucky Public Service Commission Docket No.: 2007-00062

Dear Sir or Madam:

Shared Sites, LLC and American Cellular Corporation are making application to the Kentucky Public Service Commission (PSC) for a Certificate of Public Convienence and Necessity to construct and operate a new facility to provide wireless communication services. In an effort to minimize the visual effect of the structure we have moved the proposed location approx. 2000' further back from Rt. 90 than the original location and increased the height from 300' to 325'. This 2nd notification letter is being sent to you because of the changes in location and height. The facility will include a 325-foot tower with appurtenances attached to a maximum height of 335 feet, and a ground level equipment shelter(s) to be located at 8150 Albany Road, Burkesville, KY 42717. The PSC regulations dictate that all owners of property within 500' of the proposed wireless facility is proposed, are to be notified in writing. In addition, Shared Sites is required to notify the ranking local government official(s). This notice is being sent to you because you own property within a 500' radius of the proposed tower or own property which adjoins the proposed tower or own property which adjoins the proposed.

The Kentucky Public Service Commission invites your comments regarding the proposed construction. You also have the right to intervene in this matter. Your initial communication to the PSC must be received by the PSC within 20 days of the date of the Postal cancellation on the envelope this letter was received in. Your comments and request for intervention should be addressed to: Executive Director's Office, Public Service Commission of Kentucky, 211 Sower Boulevard, Post Office Box 615, Frankfort, KY 40602-0615. Please refer to Docket No.: 2007-00062 in your correspondence.

Please feel free to contact David Jantzi at 315-376-3333, if you have any questions.

David B. Jantzi Boulevard Properties, LLC Representing: Shared Sites, LLC

William H. Meyers 8494 Albany Road Burkesville, KY 42717

RE: Public Notice – Kentucky Public Service Commission Docket No.: 2007-00062

Dear Sir or Madam:

Shared Sites, LLC and American Cellular Corporation are making application to the Kentucky Public Service Commission (PSC) for a Certificate of Public Convienence and Necessity to construct and operate a new facility to provide wireless communication services. In an effort to minimize the visual effect of the structure we have moved the proposed location approx. 2000' further back from Rt. 90 than the original location and increased the height from 300' to 325'. This 2nd notification letter is being sent to you because of the changes in location and height. The facility will include a 325-foot tower with appurtenances attached to a maximum height of 335 feet, and a ground level equipment shelter(s) to be located at 8150 Albany Road, Burkesville, KY 42717. The PSC regulations dictate that all owners of property within 500' of the proposed wireless facility is proposed, are to be notified in writing. In addition, Shared Sites is required to notify the ranking local government official(s). This notice is being sent to you because you own property within a 500' radius of the proposed tower or own property which adjoins the proposed.

The Kentucky Public Service Commission invites your comments regarding the proposed construction. You also have the right to intervene in this matter. Your initial communication to the PSC must be received by the PSC within 20 days of the date of the Postal cancellation on the envelope this letter was received in. Your comments and request for intervention should be addressed to: Executive Director's Office, Public Service Commission of Kentucky, 211 Sower Boulevard, Post Office Box 615, Frankfort, KY 40602-0615. Please refer to Docket No.: 2007-00062 in your correspondence.

Please feel free to contact David Jantzi at 315-376-3333, if you have any questions.

David B. Jantzi Boulevard Properties, LLC Representing: Shared Sites, LLC

• /

EXHIBIT P

COPY OF JUDGE EXECUTIVE NOTICE

Honorable Tim Hicks PO Box 826 Burkesville, KY 42717

RE: Public Notice – Kentucky Public Service Commission Docket No.: 2007-00062

Dear Sir or Madam:

Shared Sites, LLC and American Cellular Corporation are making application to the Kentucky Public Service Commission (PSC) for a Certificate of Public Convienence and Necessity to construct and operate a new facility to provide wireless communication services. In an effort to minimize the visual effect of the structure we have moved the proposed location approx. 2000' further back from Rt. 90 than the original location and increased the height from 300' to 325'. This 2nd notification letter is being sent to you because of the changes in location and height. The facility will include a 325-foot tower with appurtenances attached to a maximum height of 335 feet, and a ground level equipment shelter(s) to be located at 8150 Albany Road, Burkesville, KY 42717. The PSC regulations dictate that all owners of property within 500' of the proposed wireless facility is proposed, are to be notified in writing. In addition, Shared Sites is required to notify the ranking local government official(s). This notice is being sent to you because you are the Judge Executive in Cumberland County where the tower is proposed.

The Kentucky Public Service Commission invites your comments regarding the proposed construction. You also have the right to intervene in this matter. Your initial communication to the PSC must be received by the PSC within 20 days of the date of the Postal cancellation on the envelope this letter was received in. Your comments and request for intervention should be addressed to: Executive Director's Office, Public Service Commission of Kentucky, 211 Sower Boulevard, Post Office Box 615, Frankfort, KY 40602-0615. Please refer to Docket No.: 2007-00062 in your correspondence.

Please feel free to contact David Jantzi at 315-376-3333, if you have any questions.

David B. Jantzi Boulevard Properties, LLC Representing: Shared Sites, LLC

EXHIBIT Q

COPY OF POSTING NOTICES

SHARED SITES WV, LLC PROPOSES TO CONSTRUCT A TELECOMMUNICATIONS TOWER NEAR THIS SITE

IF YOU HAVE QUESTIONS PLEASE CONTACT

David Jantzi (Shared Sites Representative)Executive Director, Pu1390 Chain Bridge Rd. #40, McLean, VA 22101OR211 Sower Boulevard315-523-6258PO Box 615, Frankfor


Executive Director, Public Service Commission 211 Sower Boulevard PO Box 615, Frankfort, KY 40602 Docket# 2007-00059

SHARED SITES WV, LLC PROPOSES TO CONSTRUCT A TELECOMMUNICATIONS TOWER ON THIS SITE

IF YOU HAVE QUESTIONS PLEASE CONTACT

David Jantzi (Shared Sites Representative) 1390 Chain Bridge Rd. #40, McLean, VA 22101 315-523-6258

Executive Director, Public Service Commission OR 211 Sower Boulevard PO Box 615, Frankfort, KY 40602 Docket# 2007-00059



GREEN GROVE

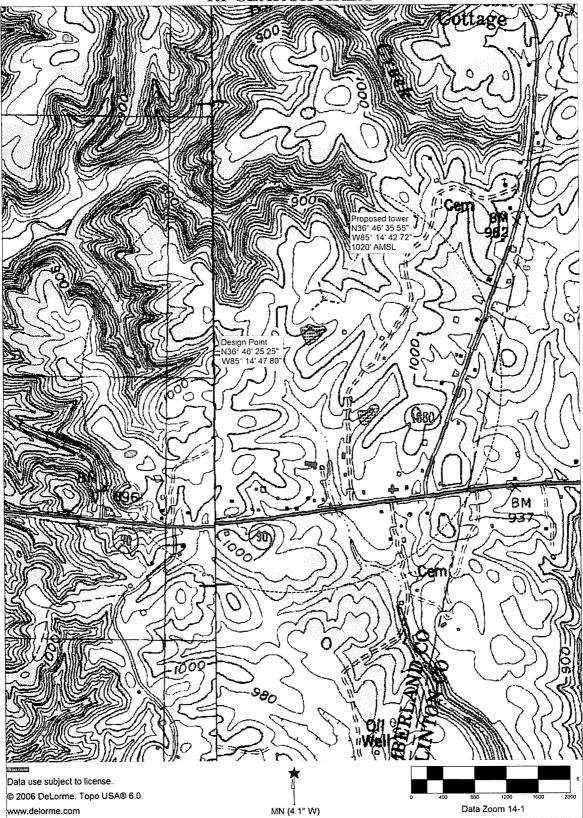
PUBLIC NOTICE

Shared Sites, LLC proposes to construct a telecommunications tower at 8150 Albany Rd, Burkesville, KY 42717. If you have any questions, please contact David Jantzi (Shared Sites representative) at 315-376-3333 or the Public Service Commission of Kentucky at 502-564-3940 and reference Docket# 2007-0062.

EXHIBIT R

RADIO FREQUENCY DESIGN SEARCH AREA

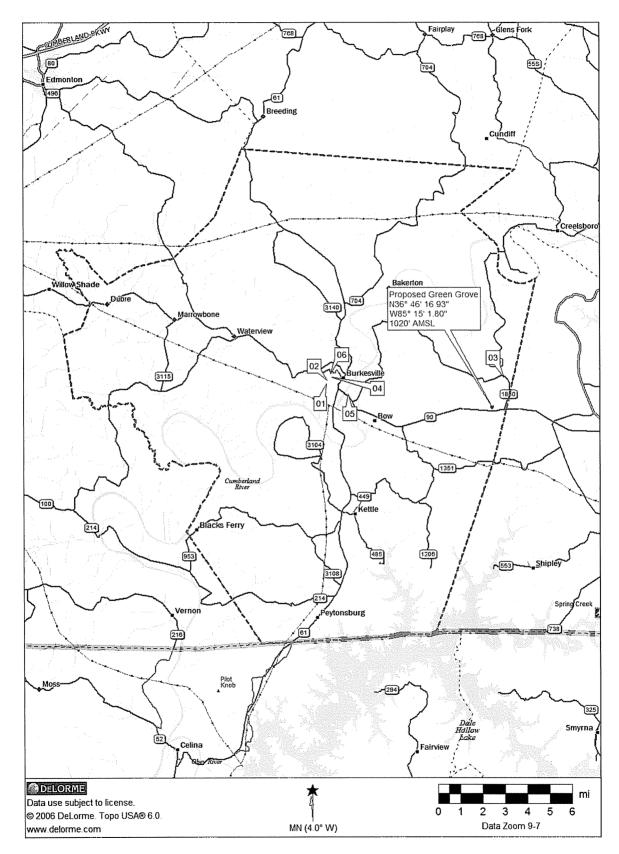
RF SEARCH AREA



.

EXHIBIT S

TOWER MAP FOR SUBJECT COUNTY



CUMBERLAND COUNTY EXISTING TOWERS

Registration	Statuc	File Number	Owner Name	Latitude Longitude	Structure Citv/State	Overall Height Overall He (feet AGL) (meters A	Overall H∈ (meters A
1040490	Constructed	A0047689	BLUEGRASS CELLULAR, INC.	36-47-11.0N	BURKESVILLE, KY 314.976	314.976	96
				085-23-02.0W			
104229	Constructed	A0515052	Global Tower, LLC	36-47-19.0N	BURKESVILLE, KY	298.8991	91.1
				085-23-00.0W			
3 1044802	Constructed	A0052854	KENTUCKY, COMMONWEALTH OF DBA = KY	36-47-26.0N	BURKESVILLE, KY 278.885	278.885	85
			EMERGENCY WARNING SYSTEM KEWS	085-14-28.0W			
4 1046918	Constructed	A0055210	WKYR INC	36-47-26.0N	BURKESVILLE, KY	190.298	58
				085-22-47.0W			
5 <u>1046919</u>	Constructed	A0055211	WKYR INC	36-46-47.0N	BURKESVILLE, KY 194.8914	194.8914	59.4
				085-22-00.0W			
<u>6 1214215</u>	Constructed	A0196228	Mediacom Southeast LLC	36-47-35.2N	Burkesville, KY, KY 245.7469	245.7469	74.9
				085-22-49.8W			
7						0	