RECEIVED

FOR THE PUBLIC RECORD

JUN 0 4 2007

PUBLIC SERVICE COMMISSION

COMMONWEALTH OF KENTUCKY BEFORE THE PUBLIC SERVICE COMMISSION

IN THE MATTER OF:

APPLICATION OF SHARED SITES WV, LLC. AND AMERICAN CELLULAR CORPORATION FOR ISSUANCE OF A CERTIFICATE OF PUBLIC CONVIENENCE AND NECESSITY TO CONSTRUCT A WIRELESS COMMUNICATIONS FACILITY AT 8150 ALBANY ROAD BURKESVILLE, KY 42717 IN THE WIRELESS COMMUNICATIONS LICENSE AREA IN THE COMMONWEALTH OF KENTUCKY IN THE COUNTY OF CUMBERLAND))) (Case No.)) 2007-00062

SITE NAME:

GREEN GROVE

Shared Sites WV, LLC. As ultimate owner, and American Cellular Corporation, as a licensed public utility in the commonwealth of Kentucky, make this application.

* * * * * *

The property on which the Wireless Communications Facility ("WCF") will be built is located at 8150 Albany Road, Burkesville, Kentucky 42717. The WCF site is geographically positioned at 36° 46' 35.55" North latitude, 85° 14' 42.72" West longitude.

COMMONWEALTH OF KENTUCKY BEFORE THE PUBLIC SERVICE COMMISSION

IN THE MATTER OF:

AND AMERICAN CELLULAR CORPORATION FOR ISSUANCE OF A CERTIFICATE OF PUBLIC CONVIENENCE AND NECESSITY TO CONSTRUCT A WIRELESS COMMUNICATIONS FACILITY AT 8150 ALBANY ROAD BURKESVILLE, KY 42717 IN THE WIRELESS COMMUNICATIONS LICENSE AREA IN THE COMMONWEALTH OF KENTUCKY IN THE COUNTY OF CUMBERLAND	Case No. 2007-00062
---------------------------------------------------------------------------------------------------------------------------------------------------------------------------------------------------------------------------------------------------------------------------------------------------------------	------------------------

SITE NAME: GREEN GROVE

* * * * * * *

UNIFORM APPLICATION: CONFIDENTIAL AND PROPRIETARY

Shared Sites WV, LLC. ("Shared Sites"), as ultimate owner, and American Cellular Corporation ("Provider") as a licensed public utility in the Commonwealth of Kentucky, hereinafter jointly referred to as "Applicants", respectfully submit their Application for a Certificate of Public Convenience and Necessity from the Public Service Commission to construct, maintain, and operate a Wireless Communications Facility ("WCF") to serve the customers of the Provider with wireless and telecommunications services, and other wireless service provider collocations in the area described herein.

In support of this Application, the Applicants respectfully provide and state the following information:

r

1. The complete names and addresses of the Applicants are:

Shared Sites WV, LLC., a Kentucky Limited Liability Company, having a mailing address of 1390 Chain Bridge Road #40, McLean, Virginia 22101 (703) 893-0806.

American Cellular Corporation, a Delaware Corporation, 3910 South Ave. Youngstown, OH 44512, 73134 having a local address of 124 South Keeneland Drive, Suite 1, Richmond, KY 40475, (606) 544-2355.

- 2. Shared Sites constructs, owns, manages, maintains, and operates independent communications networks. Shared Sites owns and manages safe, clean and well maintained facilities. Shared Sites facilities do not generate smoke, odors, noise, noxious gases, vibrations, or traffic increase. Shared Sites facilities will not pollute air, soil, or water, nor will they adversely affect radio or television reception or transmission. A certified copy of the Certificate of a Limited Liability Company issued by the Secretary of State of the State of West Virginia and a copy of the Certificate of Authorization which was issued by the Secretary of State of the Commonwealth of Kentucky for Shared Sites WV, LLC. are attached or described as part of Exhibit A. A copy of the Certificate of Authorization issued by the Secretary of State of the Commonwealth of Kentucky and a copy of the Certificate of Merger issued by the Secretary of State of the State of the State of Delaware for the Provider are attached or described as part of Exhibit B.
- 3. After completion of the proposed WCF, Shared Sites will lease or license space on said tower and the surrounding site so the Provider may locate and operate its facility including all required antennas and appurtenances. The proposed WCF will serve an area completely within the Provider's Federal Communications Commission ("FCC")

licensed service area in the Commonwealth of Kentucky. The Provider is authorized to provide wireless service by the FCC and the PSC. A copy of the Provider's FCC license to provide wireless service is attached to this Application or described as part of **Exhibit C.** Shared Sites has located the proposed site in a manner such that other wireless communications service providers will desire to collocate on said tower, and will endeavor to provide all necessary facilities to make collocation attractive to them.

- 4. The public convenience and necessity require the construction of the proposed WCF. The construction of the WCF will bring the Provider's services to an area currently not served or not adequately served by the Provider and will thereby enhance the public's access to innovative and competitive wireless telecommunications services. The WCF will provide a necessary link in the Provider's telecommunications network that is designed to meet the increasing demands for wireless services in Kentucky's wireless communications licensed area. The WCF is an integral link in the Provider's network design that must be in place to cover the proposed service area.
- 5. Shared Sites' construction of the described WCF is desirable because it allows for the collocation of additional wireless service providers within this portion of the Kentucky wireless communications licensed area. These services may include telecommunications, wireless data transfer and internet services, wireless cable, paging systems, 911 service, and other new products currently being developed in the wireless industry. In addition, the WCF will be available for use by governmental agencies and providers of emergency services. The WCF will provide a necessary link in Shared Sites' and the Provider's wireless infrastructure networks, and Shared Sites, as part of it's business structure, will diligently pursue and encourage other wireless providers to collocate on the WCF. These services will provide increased competition in the in the local

Kentucky telecommunications market, which will, in turn, promote competitive pricing, quality, and coverage options to users of telecommunications services in this area. Shared Sites' vested interest in the collocation of wireless service providers promotes the same goals for the local consumers.

- 6. The Applicants propose to construct a WCF at 150 Albany Road, Burkesville, Kentucky 42717 (36° 46' 35.55" North latitude, 85° 14' 42.72" West longitude). In an area located entirely within the county referenced in the caption of this application. The property on which the WCF will be located is owned by J.E. Willen. The proposed WCF will consist of a 300 foot guyed tower with an approximately 10-foot lightning arrester attached to the top, for a total height of 310 feet. The WCF will also include concrete foundations to accommodate the placement of the Provider's proprietary radio electronics equipment. The equipment will be housed in a prefabricated cabinet or shelter that will contain: (i) the transmitting and receiving equipment required to connect the WCF with the Provider's users in Kentucky, (ii) telephone lines that will link the WCF with the Provider's other facilities, (iii) battery back-up that will allow the Provider to operate even after a loss of outside power, and (iv) all other necessary appurtenances. The Provider's equipment cabinet or shelter will be approved for use in the commonwealth of Kentucky by the relevant building inspector. The WCF compound will be fenced and all access gate(s) will be secured. A description of the manner in which the proposed WCF will be constructed is attached as Exhibit D and Exhibit E. Periodic inspections will be performed on the WCF in accordance with the applicable regulations or requirements of the PSC. The list of competing utilities, corporations, or persons is attached as **Exhibit F.**
- 7. Reduced copies of the site development plan have been included as **Exhibit**D and **Exhibit E** of this application. A vertical profile sketch of the WCF signed and sealed

by a professional engineer registered in Kentucky depicting the tower height, as well as a proposed configuration for the antennas of the provider and future antenna mounts, has also been included as part of **Exhibit E**. Foundation design plans and a description of the standards according to which the tower was designed signed and sealed by a professional engineer registered in Kentucky is included as part of **Exhibit D**.

- 8. The Applicants have considered the likely effects of the installation of the proposed WCF on nearby land uses and values and have concluded there is no more suitable location reasonably available from which adequate services can be provided, and that there are no reasonably available opportunities to collocate. The Applicants have attempted to collocate on suitable existing structures such as telecommunications towers or other suitable structures capable of supporting the Provider's facilities. No other suitable and available collocation site was found to be located in the vicinity of the site. Information regarding the Applicants' efforts to achieve collocation in the vicinity are presented as **Exhibit G**.
- 9. The Applicants have conducted a preliminary aeronautical evaluation for the proposed WCF. The evaluation determined that the proposed structure height at this site meets Federal Aviation Administration ("FAA") Regulation requirements. Furthermore, FAA notice is required for the proposed construction, and lighting or marking requirements may be applicable to this facility. A copy of the FAA Application is attached as **Exhibit H**. Upon receiving a "Determination" from the FAA, the Applicants will forward a copy as a supplement to this Application Proceeding
- 10. A copy of the Kentucky Airport Zoning Commission ("KAZC") Application for the proposed WCF is attached as **Exhibit I**. Upon receiving authorization from the KAZC,

the Applicants will forward a copy of the determination as a supplement to this Application Proceeding

- 11. The WCF will be registered with the FCC pursuant to applicable federal requirements. Appropriate required signage will be posted on this site upon receipt of the tower registration number.
- 12. A geotechnical-engineering firm has performed soil boring(s) and subsequent geotechnical-engineering studies at the WCF site under the supervision of a professional engineer registered in the Commonwealth of Kentucky who specializes in geotechnical engineering, including subsurface exploration. The geotechnical-engineering firm has performed many such studies for the communications industry. A copy of the geotechnical-engineering report and evaluation signed and sealed by a professional engineer registered in the Commonwealth of Kentucky who specializes in geotechnical engineering, including subsurface exploration, is attached as **Exhibit J**. The name and address of the geotechnical-engineering firm and the professional engineer registered in the Commonwealth of Kentucky who supervised the examination of this WCF site are included in **Exhibit J**.
- 13. Clear directions to the proposed WCF site from the County seat are attached as **Exhibit K**. The name and address of the preparer of **Exhibit K** is included in **Exhibit K**.
- 14. Shared Sites, pursuant to a written agreement, has acquired the right to use the WCF site and associated property rights. A copy of the agreement or an abbreviated agreement recorded with the County Clerk is attached as **Exhibit L**. Also included as part of **Exhibit L** is the portion of the full agreement demonstrating that in the case of abandonment a method is provided to dismantle and remove the cellular antenna tower.

- 15. Personnel directly responsible for the design and construction of the proposed WCF are well-qualified and experienced. World Tower Company, Inc. (the Tower Manufacturer) performed the tower and foundation design. The Tower Manufacturer is a nationally recognized manufacturer and designer of communication towers. The Tower Manufacturer has designed and installed communications towers throughout North America. The Tower Manufacturer has assigned Peter Jernigan and/or Kirk R. Hall, both professional engineers registered in the commonwealth of Kentucky, to design the Tower for the WCF. Both engineers specialize in the design and engineering of guyed, self support and monopole structures, and have extensive experience in the design and construction of projects similar to the Applicants'. These projects include the design of towers and the required foundations of many other wireless facilities. All of the designs have been/will be signed and sealed by Peter Jernigan or Kirk R. Hall. The construction of the proposed WCF will be performed by Shared Sites or their agents who are insured and experienced tower erection specialists. The Project Manager, David Jantzi, will manage the construction of the WCF and the tower erection. David has been erecting towers for the telecommunications industry for over 15 years. All tower designs will meet or exceed applicable laws and regulations.
- 16. Based on a review of Federal Emergency Management Agency Flood Insurance Rate Maps, the registered land surveyor has certified in **Exhibit M** that the proposed WCF is not located within any flood hazard area.
- 17. The possibility of high winds has been considered in the design of this tower. The tower has been designed and engineered by professional engineers using computer assistance and the same accepted codes and standards as are typically used for high-rise building construction. The tower has been designed to withstand a wind loading of 70

m.p.h. with ½ inch of radial ice. This tower has been designed in accordance with the Electronic Industries Association ("EIA") 222-F 1996 Standards, which have been accepted and approved by ANSI and is a nationally recognized tower design standard. Similarly, the proposed WCF design has been developed with consideration of potential ground shaking based on a negligible seismic zone of 1. Seismic loading is regarded as secondary to the wind loading.

- 18. The site development plan signed and sealed by a professional engineer registered in Kentucky was prepared by David B. Sharp, and was designed from a survey performed by Michael E. McKinney. This site development plan is drawn to a scale of no less than one (1) inch equals 200 feet, and identifies every owner of real estate within 500 feet of the proposed tower (according to the Property Valuation Administrator) and is incorporated in the survey as part of **Exhibit E**. Every structure and every easement within 500 feet of the proposed tower or within 200 feet of the access road including intersection with the public street system is incorporated in the survey as part of **Exhibit E**.
- 19. Shared Sites, on behalf of itself and the Provider, has notified every person who owns property within 500 feet of the proposed tower by certified mail, return receipt requested, of the proposed construction. Each property owner has been informed of their right to request intervention. A list of the nearby property owners who received the notices, together with copies of the certified letters, are attached as **Exhibit N** and **Exhibit O**, respectively.
- 20. Shared Sites, on behalf of itself and the Provider, has notified the Cumberland County Judge Executive by certified mail, return receipt requested, of the proposed construction. This notice informed the Lincoln County Judge Executive of his/her right to request intervention. A copy of this notice is attached as **Exhibit P**.

- 21. Two appropriate notice signs measuring at least two (2) feet in height and four (4) feet in width with all required language in letters of required height have been posted in a visible location on the proposed site and on the nearest public road and shall remain posted for at least two (2) weeks after filing of the Application. Copies of the postings are attached as **Exhibit Q**. The location of the proposed facility has been published in a newspaper of general circulation in the county where the WCF is located.
 - 22. The property where WCF is proposed to be constructed is not zoned.
- 23. The process that was used in selecting the site for the proposed WCF by the Applicants' radio frequency engineers was consistent with the process used for selecting generally all other existing and proposed WCF facilities within the proposed network design Before beginning the acquisition process, the Applicants carefully evaluated the location of the required WCF for possible collocation opportunities on existing structures. Radio Frequency Engineers used computer programs to evaluate the most effective coverage design for facilitating collocation potential on the proposed tower. Shared Sites and the Provider's radio frequency engineers have combined their efforts in order to develop a highly efficient network that is designed to serve the Federal Communications Commission licensed territory without extending beyond the Provider's approved boundary. The engineers selected the optimum vicinity in terms of elevation and location to provide the best quality service to customers in the service area. A proposed coverage area was considered by the Applicants when searching for sites that would provide both (i) the coverage deemed necessary by the Provider, and (ii) the coverage deemed necessary by Shared Sites to permit the integration of the proposed WCF into Shared Sites' overall network design. No suitable towers or existing structures were found in the immediate area which would meet the technical requirements for this element of the telecommunications

network. A map of the area in which the tower is proposed to be located which is drawn to scale and clearly depicts the necessary search area within which the site, pursuant to radio frequency requirements, be located is attached as **Exhibit R**.

- 24. A grid map showing the location of all existing cellular antenna towers that includes the general position of proposed construction sites for new cellular antenna towers within the Commission's jurisdiction and one-half mile outside the boundary of the planning unit's jurisdiction if that area contains either existing or proposed construction sites for cellular antenna towers is attached as **Exhibit S**.
- 25. All Exhibits to this application are hereby incorporated by reference as if fully set out as part of the Application.

26. All responses and requests associated with this Application may be directed

to:

David Jantzi Boulevard Properties, LLC 7383 Utica Blvd. Lowville, NY 13367 Telephone: (315) 523-6258

And

Kamal Doshi Shared Sites WV, LLC 1390 Chain Bridge Road #40 McLean, VA 22101 Wherefore, the applicants respectfully request that the PSC accept the foregoing Application for filing and having met the requirements of KRS 278.020 and all applicable rules and regulations of the PSC, grant a Certificate of Public Convenience and Necessity to construct and operate the WCF at the location set forth herein for the respective networks in the commonwealth of Kentucky.

Respectfully submitted,

Kamal Doshi Shared Sites, LLC 1390 Chain Bridge Road #40

McLean, Virginia 22101 Telephone: (703) 893-0806

And

Timothy J. Duffy
Chief Technical Officer / Senior Vice President

Network Operations & Engineering American Cellular Corporation

14201 Wireless Way

Oklahoma City, OK 73134

(405) 529-8660

6 New

LIST OF EXHIBITS

- A. Certificate of LLC from the State of West Virginia and copy of application for Certificate of Authority to the State of Kentucky for Shared Sites WV, LLC.
- B. Certificate of Authorization from the State of Kentucky and Certificate of Merger for American Cellular Corporation
- C. Copy of FCC license for American Cellular Corporation
- D. Tower and Foundation Plan
- E. Site Development Plan:

Vicinity Map
Property Owner Listing
500' Vicinity Map
Legal Descriptions
Site Plan
Vertical Tower Profile

- F. Competing Utilities, Corporations, or Persons List
- G. Collocation Report
- H. Application to FAA
- I. Application to Kentucky Airport Zoning Commission
- J. Geotechnical report
- K. Directions to WCF Site
- L. Copy of Real Estate Agreement
- M. Flood Plain Certification
- N. Certification of Notification
- O. Copy of Property Owner Notification
- P. Copy of County Judge Executive Notice
- Q. Copy of Posting Notices
- R. Copy of Radio Frequency Design Search Area
- S. Tower Map for Subject County

EXHIBIT A

CERTIFICATE OF LLC FROM THE STATE OF WEST VIRGINIA

AND

CERTIFICATE OF AUTHORITY FROM THE COMMONWEALTH OF KENTUCKY

FOR SHARED SITES WV, LLC





I, Betty Ireland, Secretary of State of the State of West Virginia, hereby certify that

SHARED SITES WV, LLC

Control Number: 90252

has filed its "Articles of Organization" in my office according to the provisions of West Virginia Code §§31B-2-203 and 206. I hereby declare the organization to be registered as a limited liability company from its effective date of December 20, 2006 until the expiration of the term or termination of the company.

Therefore, I hereby issue this

CERTIFICATE OF A LIMITED LIABILITY COMPANY



Given under my hand and the Great Seal of the State of West Virginia on this day of December 20, 2006

Detty Treland
Secretary of State

Commonwealth of Kentucky Trey Grayson Secretary of State

Certificate of Authorization

I, Trey Grayson, Secretary of State of the Commonwealth of Kentucky, do hereby certify that according to the records in the Office of the Secretary of State,

SHARED SITES WV, LLC

, a limited liability company organized under the laws of the state of West Virginia, is authorized to transact business in the Commonwealth of Kentucky and received the authority to transact business in Kentucky on December 20, 2006.

I further certify that all fees and penalties owed to the Secretary of State have been paid; that an application for certificate of withdrawal has not been filed; and that the most recent annual report required by KRS 275.190 has been delivered to the Secretary of State.

IN WITNESS WHEREOF, I have hereunto set my hand and affixed my Official Seal at Frankfort, Kentucky, this 7th day of February, 2007.

Certificate Number: 43278

Jurisdiction: Boulevard Properties, LLC

Visit http://apps.sos.ky.gov/business/obdb/certvalidate.aspx_to validate the authenticity of this

certificate.



Tabo

Trey Grayson Secretary of State Commonwealth of Kentucky 43278/0653332



EXHIBIT B

CERTIFICATE OF AUTHORIZATION FROM THE COMMONWEALTH OF KENTUCKY

AND

CERTIFICATE OF MERGER FROM THE STATE OF DELAWARE

FOR AMERICAN CELLULAR CORPORATION

Commonwealth of Kentucky Trey Grayson Secretary of State

Certificate of Authorization

I, Trey Grayson, Secretary of State of the Commonwealth of Kentucky, do hereby certify that according to the records in the Office of the Secretary of State,

AMERICAN CELLULAR CORPORATION

, a corporation organized under the laws of the state of Delaware, is authorized to transact business in the Commonwealth of Kentucky, and received the authority to transact business in Kentucky on January 20, 2004.

I further certify that all fees and penalties owed to the Secretary of State have been paid; that an application for certificate of withdrawal has not been filed; and that the most recent annual report required by KRS 271B.16-220 has been delivered to the Secretary of State.

IN WITNESS WHEREOF, I have hereunto set my hand and affixed my Official Seal at Frankfort, Kentucky, this 13th day of February, 2006.

Certificate Number: 26879 Jurisdiction: Shared Sites, LLC

Visit http://apps.sos.ky.gov/business/obdb/certvalidate.aspx_to_validate the authenticity of this

certificate.



Tabo

Trey Grayson Secretary of State Commonwealth of Kentucky 26879/0576718

Pelaware

The First State

I, HARRIET SMITH WINDSOR, SECRETARY OF STATE OF THE STATE OF DELAWARE, DO HEREBY CERTIFY THE ATTACHED IS A TRUE AND CORRECT COPY OF THE CERTIFICATE OF MERGER, WHICH MERGES:

"ACC OF KENTUCKY LLC", A DELAWARE LIMITED LIABILITY COMPANY, WITH AND INTO "AMERICAN CELLULAR CORPORATION" UNDER THE NAME OF "AMERICAN CELLULAR CORPORATION", A CORPORATION ORGANIZED AND EXISTING UNDER THE LAWS OF THE STATE OF DELAWARE, AS RECEIVED AND FILED IN THIS OFFICE THE THIRTY-FIRST DAY OF DECEMBER, A.D. 2003, AT 10:30 O'CLOCK A.M.

AND I DO HEREBY FURTHER CERTIFY THAT THE EFFECTIVE DATE OF THE AFORESAID CERTIFICATE OF MERGER IS THE THIRTY-FIRST DAY OF DECEMBER, A.D. 2003, AT 11:30 O'CLOCK A.M.

A FILED COPY OF THIS CERTIFICATE HAS BEEN FORWARDED TO THE NEW CASTLE COUNTY RECORDER OF DEEDS.



Harriet Smith Hindson

AUTHENTICATION: 2856461

	•	

EXHIBIT C COPY OF FCC LICENSE FOR AMERICAN CELLULAR

Federal Communications Commission

Page 1 of 6

Wireless Telecommunications Bureau

Radio Station Authorization

LICENSEE NAME: American Cellular Corporation

RONALD L. RIPLEY

AMERICAN CELLULAR CORPORATION

14201 WIRELESS WAY OKLAHOMA CITY OK 73134

FCC Registration Number (FRN)								
0003767324								
Call Sign File Number								
KNKNESS	0001571120							
	Radio Service CL - Cellular							
Market Number	Channel Block							
CMA447	A							
Sub-Market Designator								
0								

Market Name

Kentucky 5 - Barren

Grant Date	Effective Date	Expiration Date	Five Yr Build-Out Date	Print Date
10-30-2001	01-07-2004	10-01-2011		01-14-2004

SITE INFORMATION

Location	Lattitude	Longitude	Ground Elev (meters)		Structure (meters)	_	•	ntenna St egistrati		
2 Address	•	085-55-41.0 W 'ILLE SITE: 1 MI	285.1 W		78.9			042214		
City LEITCHFI	ELD	County HART	State KY	Cons	truction	Deadline	e			
Antenna	1 Azimuth Height AAT(mete ting ERP(watts)				90 180.500 91.200				270 136.700 24.300	315 159.500 31.600
Location	Lattitude	Longitude	Ground Elev (meters)		Structure (meters)	_	•	ntenna St egistrati		
5 Address		085-42-10.0 W NSVILLE SITE: 315	309.7 51 EDMONTON		88.1		10	42225		
City TOMPKINS	VILLE	County MONROE	State KY	Cons	truction	Deadline	9			
Antenna:	1 Azimuth	(from true north	n) 0	45	90	135	180	225	270	315

Conditions:

Pursuant to Section 309(h) of the Communications Act of 1934, as amended, 47 U.S.C. Section 309(h), this license is subject to the following conditions: This license shall not vest in the licensee any right to operate the station nor any right in the use of the frequencies designated in the license beyond the term thereof nor in any other manner than authorized herein. Neither the license nor the right granted thereunder shall be assigned or otherwise transferred in violation of the Communications Act of 1934, as amended. See 47 U.S.C. Section 310(d). This license is subject in terms to the right of use or control conferred by Section 706 of the Communications Act of 1934, as amended. See 47 U.S.C. Section 606.

EXHIBIT D TOWER AND FOUNDATION DESIGN



February 13, 2007

Boulevard Properties 7383 Utica Blvd. Lowville, NY 13367

Attn: Mr. Dave Jantzi

Re: Tower and Foundation Designs for Kentucky

EOM#8959A

Dear Dave.

This letter is in response to your inquiry about the design of your towers and foundations being located in Kentucky.

- The tower and foundation designs are reviewed and sealed by a Professional Engineer actively licensed in the State of Kentucky. More specifically, it is planned that the structural drawings will be sealed by me or Mr. Kirk R. Hall, P.E.
- We use site-specific soils reports (as provided by the tower owner) to design tower foundations. The soils reports are then referenced in the foundation general notes of the structural drawings.
- The full tower loading and reactions are used for the foundation designs. The foundation design reactions are listed on the tower and foundation drawings.

This criteria will be applied to the following proposed sites:

- Craycraft, Adair County
- Little Clifty, Adair County
- Duff, Lincoln County
- Horntown, Russell County
- Kings Mountain. Lincoln County
- · Wilderness Trail. Lincoln County
- Neals Creek, Lincoln County
- · Zula, Wayne County
- Cartwright, Clinton County
- Snow, Clinton County
- Greene Grove, Cumberland County

OF KEAN

JERNIGAN, JR 21008

If you have any questions regarding this information, please do not hesitate to contact us at (740) 522-2287 x 356.

Sincerely.

Pete Jernigan, P.E. TEP #070002.02

Kirk R. Hall, P.E.

EOM

Civil Structural Group



1213 Compressor Drive P.O. Box 508 Mayfield, KY 42066 270.247.3642 Fax. 270. 247.0909 worldtower@worldtower.com www.worldtower.com

TYPICAL DESIGN

NOT SITE SPECIFIC



World Tower

1213 Compressor Drive P O. Box 508 Mayfield, KY 42066 270-247-3642 FAX: 270-247-0909

E-mail: <u>worldtower@worldtower.com</u>
Web: <u>www.worldtower.com</u>

TYPICAL DESIGN

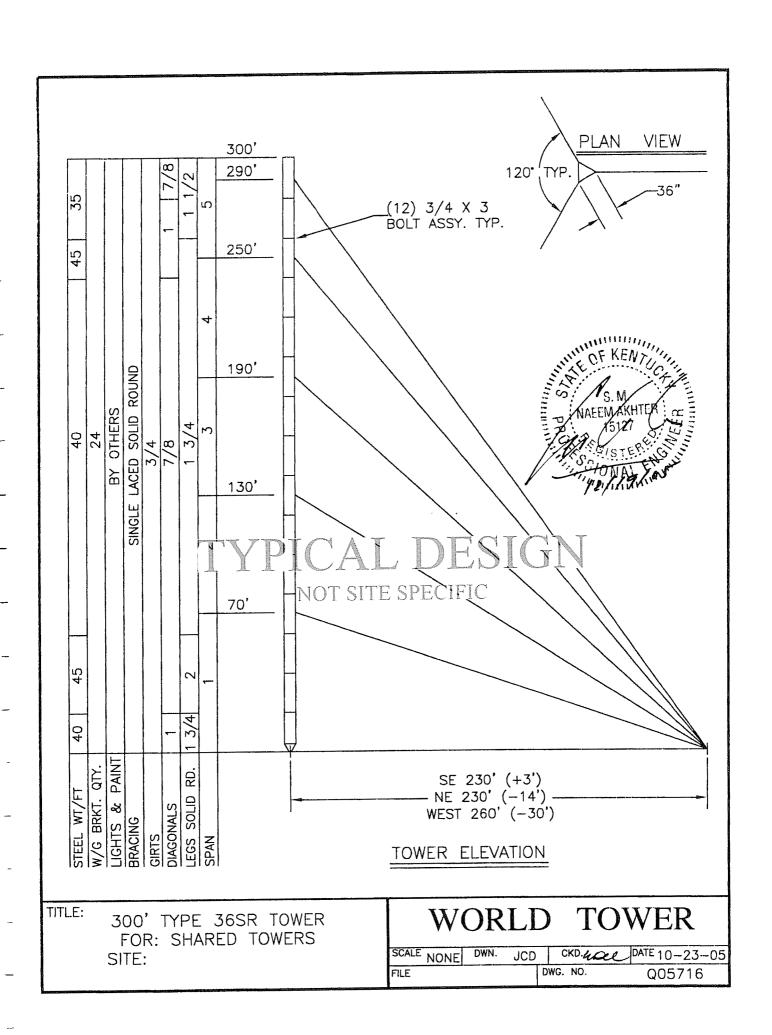
NOT SITE SPECIFIC

300' TYPE 36SR TOWER FOR: SHARED TOWERS

SITE:

DESIGN PACKAGE





ANTENNAS												
ELEV.	DESCRIPTION	LINE AZIMUTH										
297'	12- 6' X 1' X 3" PANEL ANTS. ON LO-PROFILE MNT.	12- 1 5/8										
290'	12- 6' X 1' X 3" PANEL ANTS. ON LO-PROFILE MNT.	12- 1 5/8										
280'	12- 6' X 1' X 3" PANEL ANTS. ON LO-PROFILE MNT.	12- 1 5/8										
270'	12- 6' X 1' X 3" PANEL ANTS. ON LO-PROFILE MNT.	12- 1 5/8										
	TVDICAI DECICE	T										
	ELYPICAL DESIGN											

NOT SITE SPECIFIC

REACTIONS									
BA	SE		AN	ICHOR					
SHEAR 1.0 KIPS		RESULTANT	55.0	KIPS					
COMPRESSION	123.0	KIPS	HORIZONTAL	41.0	KIPS				
		KIPS	VERTICAL	37.0	KIPS				

ELEV.	SIZE	SIZE BREAK				CUT LENGTH		SHACKLE	THIMBLE	TURN
	JIZL	STR.	TENSION	SE	NE	WEST	JIMONEL		BUCKLE	
290'	9/16 EHS	35000	3500	397'	410'	441'	3/4	3/4	1 X 18	
250'	9/16 EHS	35000	3500	367'	379'	411'	3/4	3/4	1 X 18	
190'	1/2 EHS	26900	2700	325'	336'	369'		1/2	3/4 X 12	
130'	7/16 EHS	20800	2100	292'	300'	334'		1/2	3/4 X 12	
70'	3/8 EHS	15400	1500	268'	274'	307'		3/8	3/4 X 12	

NOTES GENERAL

- 1. TOWER IS DESIGNED TO SUPPORT THE GIVEN LOADS AND MEET THE PROVISIONS OF TIA/EIA-222-F FOR A 70 MPH BASIC WIND SPEED WITH NO ICE OR 60.6 MPH WITH 1/2 ICE.
- 2. TOWER IS DESIGNED FOR ALL LINES TO BE MOUNTED ACCORDING TO DRAWING Q05716WG.
- 3. WELDED CONNECTIONS SHALL CONFORM TO THE LATEST REVISION OF THE AMERICAN WELDING SOCIETY AWS.D 1.1.
- 4. TOWER AND ALL FABRICATED ACCESSORIES ARE HOT-DIP GALVANIZED IN ACCORDANCE WITH ASTM A123.
- 5. ALL BOLTS SHALL BE GALVANIZED ACCORDING TO THE STANDARD SPECIFICATION FOR ZINC COATING OF IRON AND STEEL HARDWARE ASTM A153.
- 6. LEG STEEL IS 50 KSI MIN. YIELD SOLID ROUND AND BRACING STEEL IS 36 KSI MIN. YIELD SOLID ROUND. Sugar
- 7. ALL STRUCTURAL BOLTS ARE ASTM A325.
- 8. GUY LENGTHS SHOWN ARE CHORD LENGTHS PLUS 30'.
- 9. TOWER SECTIONS ARE NUMBERED CONSECUTIVELY FROM BASE TO TOP.
- 10. TOWER SHOULD BE INSPECTED IN ACCORDANCE WITH TIA/EIA-222-F EVERY 3 YEARS 11. TOWER INSPECTION SHOULD ONLY BE PERFORMED BY EXPERIENCED QUALIFIED PERSONNEL. FOR ASSISTANCE IN PROPER MAINTENANCE OF YOUR TOWER, CALL WORLD TOWER @ 270-247-3642.

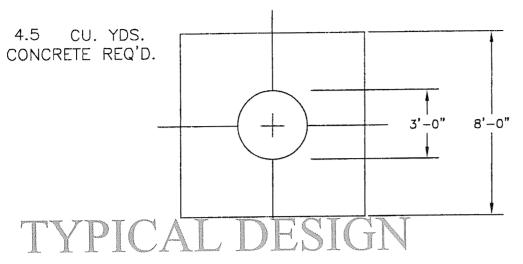
TITLE:

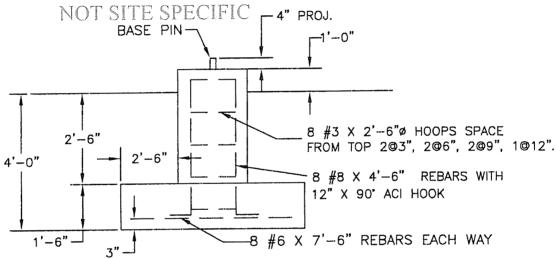
300' TYPE 36SR TOWER FOR: SHARED TOWERS SITE:

WORLD TOWER

SCALE	NONE	DWN.	JCD		CKD. 4	see	DATE	10-2	23-05
FILE				DWC	. NO.	Q	057	16T	

CKD. 440 - DATE 10-23-05 WORLD TOWER Q05716WG CONSECUTIVELY FROM TOP TO BOTTOM OF TOWER. SEE DRAWING Q05716T FOR LINE ELEVATIONS. TRANSMISSION LINES ARE NUMBERED DWG. NO. SCALE NONE DWN. JCD NOT SITE SPECIFIC ø7" FLANGE PLATE FIE WAVEGUIDE LOCATION DETAILS TOTAL 48 LINES SITE: 36" TITLE:





NOTES GENERAL

- 1. CONCRETE TO HAVE 3000 PSI MIN. COMPRESSIVE STRENGTH AFTER 28 DAYS. 2. ALL REINFORCMENT STEEL IS DEFORMED AND MEETS THE STRENGTH REQUIREMENTS OF ASTM A615 GRADE 60.
- 3. EMBEDDED STEEL TO HAVE 3" MIN. CONCRETE COVER.
- 4. FOUNDATION DESIGN IS BASED ON CUSTOMER SUPPLIED SOIL REPORT NO. 05CN0189 BY ALT & WITZIG INC. DATED 6-8 2005.

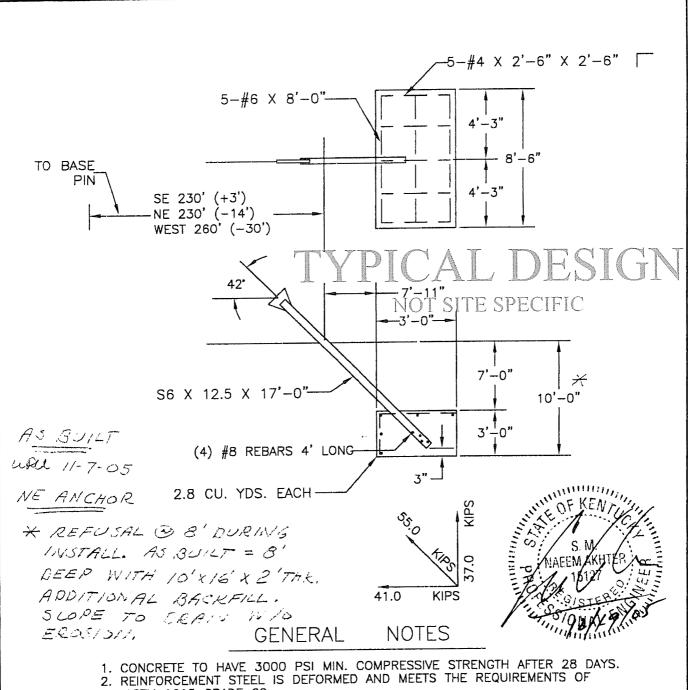
MAX REACTIONS					
SHEAR	1.0	KIPS			
DOWNLOAD	123.0	KIPS			

TITLE:

BASE DETAILS 300' TYPE 36SR TOWER SITE:

WORL	D	TOWER

SCALE	NONE	DWN.	JCD	CKD.	upee	DATE	10-23-	05
FILE			DV	VG. NO.	Q05	571	6B	



- ASTM A615 GRADE 60. 3. CENTER LINE OF ANCHOR BEAM TO PASS THROUGH CENTROID OF BLOCK.

4. EMBEDDED STEEL TO HAVE A MIN. 3" COVER.

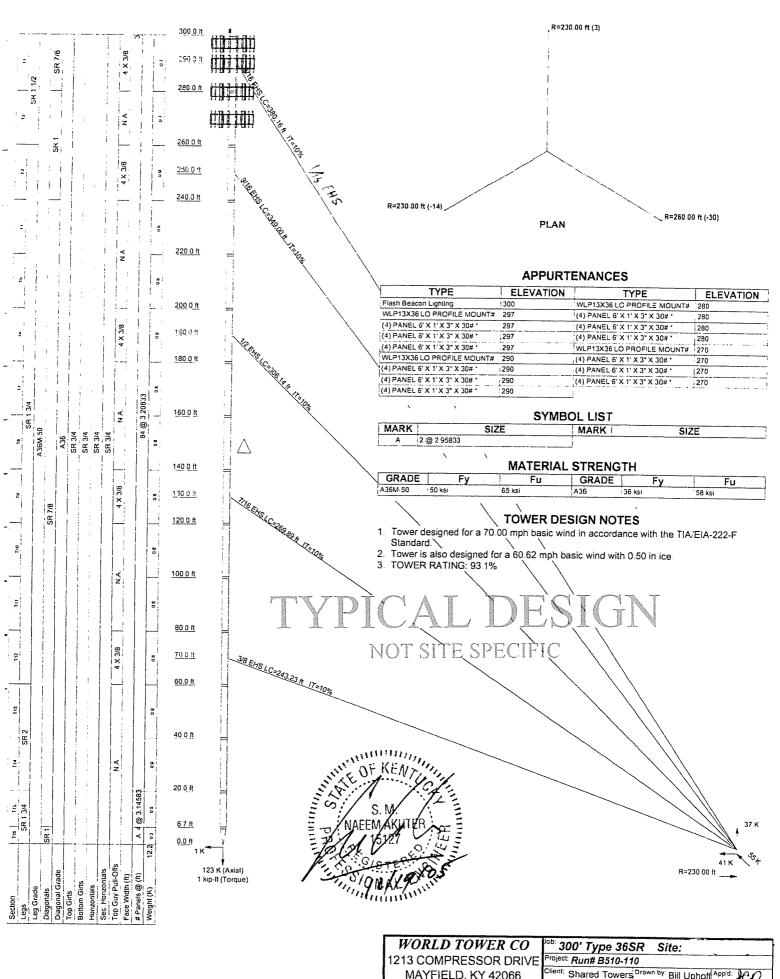
5. FOUNDATION DESIGN IS BASED ON CUSTOMER SUPPLIED SOIL REPORT NO. 05CN0189 BY ALT & WITZIG INC. DATED 6-8-2005.

TITLE:

ANCHOR DETAILS 300' TYPE 36SR TOWER SITE:

WORLD TOWER

SCALE NONE DWN. CKD. 424 DATE 10-23-05 JCD DWG. NO. Q05716A FILE



Foject: Run# B510-110

Client: Shared Towers Drawn by: Bill Uphoff App'd: JCO

Code: TIA/FIA-222-F Dale: 10/20/05 Scale: NTS MAYFIELD, KY 42066 Phone: 270 247 3642 FAX: 270 247 0909 Dwg No E-1

EXHIBIT E

SITE DEVELOPMENT PLAN

VICINITY MAP
PROPERTY OWNER LISTING
500' VICINITY MAP
LEGAL DESCRIPTIONS
SITE PLAN
VERTICAL TOWER PROFILE

i		

EXHIBIT F COMPETING UTILITIES, CORPORATIONS, OR PERSONS LIST

COMPETING UTILITIES, CORPORATIONS, OR PERSONS LIST:

- American Towers
- Crown Communications
- SBA
- Verizon
- Cingular/AT&T
- Nextel
- T-Mobil
- Sprint
- Bluegrass Cellular
- Ramcell Cellular

		-	

EXHIBIT G COLLOCATION REPORT



124 S. Keeneland Drive Richmond, KY 40475

859-544-4802 859-544-5858 FAX

ACC Regional Engineering Office KYASAB WWW.ZUZYVAZ PAG

Green Grove

Discussion of site need and configuration

Currently, coverage falls off as one leaves Albany, KY to the west along KY-90. It does not return until near Burkesville, KY. This leaves a 9 mile stretch of a major highway without coverage. The terrain rises and falls sharply along KY-90 to the west of Albany starting at the KY-90 and KY-1590 intersection and ending up following a valley a mile west of KY Route 1880 adding to the challenges of providing coverage along the route.

It was determined that Green Grove, properly placed, will be required to extend reliable coverage to the west along KY-90. The Green Grove site would be less than a mile west of the intersection of KY-1880 and KY-90. Due to the previously mentioned terrain the Green Grove site will need to be 300 ft above ground to properly serve its purpose.

Sincerely.

Stephen H. Jassman

RF Engineer



124 S. Keeneland Drive Richmond, KY 40475

859-544-4802 859-544-5858 FAX ACC Regional Engineering Office WY-4,5,6,8 / WY-2,3,7 / VA2 / PA-9

April 25, 2007

To Whom It May Concern:

In regard to the proposed cellular communications site known as Green Grove, this letter will seek to explain co-location issues.

To be able to serve the area, structures in the range of 300 ft above ground level will be required as explained in our "statement of need" document. According to a survey by our site acquisition team and contractor Shared Tower Sites, there are simply no tall structures in the area. Therefore, while it is the policy of Dobson Communications to pursue co-location opportunities wherever possible, there are no opportunities in this area. Thus, the construction of new facilities is the only alternative available.

Sincerely,

Stephen H. Jassman

Hyd HA

RF Engineer

	-	

EXHIBIT H APPLICATION TO FAA

Notice of Proposed Construction or Alteration (7460-1)

Project Name: SHARE-000067777-07 Sponsor: Shared Sites, L.L.C.

Details for Case: GREEN GROVE 2

Show Project Summary

Case Status

ASN:

2007-ASO-2696-OE

Status:

Accepted

Date Accepted:

05/30/2007

Date Determined:

Letters:

None

Construction / Alteration Information

Notice Of:

Construction

Duration:

Permanent

if Temporary :

Months: Days:

Work Schedule - Start: 07/15/2007

Work Schedule - End:

12/31/2007

State Filing:

Structure Details

Latitude:

36° 46' 35.55" N

Longitude:

85° 14' 42.72" W

Horizontal Datum:

NAD83

Site Elevation (SE):

1033 (nearest foot)

Structure Height (AGL):

310 (nearest foot)

Marking/Lighting:

White-medium intensity

Other:

Nearest City:

Burkesville

Nearest State:

Kentucky

Traverseway:

No Traverseway

Description of

8150 Albany Rd

Location:

Burkesville, KY 42717

Description of Proposal:

300' wireless communications tower w/ 10' lightning rod. Replaces priot ASN 2007-ASO-

1554-OE. IF DESIRED HEIGHT IS NOT AVAILABLE, PLEASE APPROVE GREATEST POSSIBLE HEIGHT.

Structure Summary

Structure Type:

Antenna Tower

Structure Name:

GREEN GROVE 2

FCC Number:

Prior ASN:

2007-ASO-1554-OE

Common Frequency Bands

Low Freq	High Freq	Freq Unit	ERP	ERP Unit
806	824	MHz	500	W
824	849	MHz	500	W
851	866	MHz	500	W
869	894	MHz	500	W
896	901	MHz	500	W
901	902	MHz	7	W
930	931	MHz	3500	W
931	932	MHz	3500	W
932	932.5	MHz	17	dBW
935	940	MHz	1000	W
940	941	MHz	3500	W
1850	1910	MHz	1640	W
1930	1990	MHz	1640	W
2305	2310	MHz	2000	W
2345	2360	MHz	2000	W

Specific Frequencies

EXHIBIT I APPLICATION TO KENTUCKY AIRPORT ZONING COMMISSION

Kentuckir

TC 58-50E (Rev. 02/05)

Kentucky Transportation Cabinet, Kentucky Airport Zoning Commission, 200 Mero St APPLICATION FOR PERMIT TO CONSTRUCT OR ALTER A INSTRUCTIONS INCLUDED	treet, Frankfort, KY 40822 Kentucky Aeronautical Study Number A STRUCTURE
1. APPLICANT – Name, Address, Telephone, Fax, etc. Shared Sites, LLC- Kamal Doshi 1390 Chain Bridge Rd #40 Mclean, VA 22101 703-893-0806 (phone) 703-852-7289 (fax) 2. Representative of Applicant – Name, Address, Telephone, Fax Boulevard Properties, LLC- Matt Wallack 7383 Utica Blvd Lowville, NY 13367	9 Latitude: 36 ° 46 ' 35 55 " 10 Longitude: 85 ° 14 ' 42 72 " 11. Datum: Nades Pades Pades Pother 12. Nearest Kentucky City: Burkesville County Cumberland 13. Nearest Kentucky public use or Military airport: K44) Dale Hollow Regional 14. Distance from #13 to Structure: 9.21 NM
315-376-3333 (phone) 315-376-8139 (fax)	15. Direction from #13 to Structure: SSE 16. Site Elevation (AMSL): 1,033.00 Feet
3. Application for: New Construction Alteration Existing 4. Duration: Permanent Temporary (Months Days) 5. Work Schedule: Start 15.Jul 2007 End 31.Dec 2007 6. Type: Antenna Tower Crane Building Power Line Landfill Water Tank Other 7. Marking/Painting and/or Lighting Preferred: Red Lights and Paint Dual - Red & Medium Intensity White White - Medium Intensity Dual - Red & High Intensity White White - High Intensity Other 8. FAA Aeronautical Study Number Other 21. Description of Proposal: 300' wireless communications tower with 10' lightning rod located withir (moved location). IF DESIRED HEIGHT IS NOT AVAILABLE, PLEASE	17. Total Structure Height (AGL): 310.00 Feet 18. Overall Height (#16 + #17) (AMSL): 1.343.00 Feet 19. Previous FAA and/or Kentucky Aeronautical Study Number(s): AS-029-TZV-07-081 20. Description of Location: (Attach USGS 7.5 minute Quadrangle Map or an Airport layout Drawing with the precise site marked and any certified survey) 8150 Albany rd Burkesville, KY 42717
22. Has a "NOTICE OF CONSTRUCTION OR ALTERATION" (FAA Form 7460-1)	been filed with the Federal Aviation Administration?
Matthew J. Wallack Printed Name and Title Signature	30 May 2007 Date
PENALTIES: Persons failing to comply with Kentucky Revised Statutes (KRS 18: 050:Series) are liable for fines and/or imprisonment as set forth in KRS 183.990(3) in further penalties.	3.861 through 183.990) and Kentucky Administrative Regulations (602 KAR
Commission Action:	man, KAZC
Fl Disapproved	Date

EXHIBIT J GEOTECHNICAL REPORT

SUBSURFACE INVESTIGATION & FOUNDATION RECOMMENDATIONS

PROPOSED TOWER GREEN GROVE BURKESVILLE, KENTUCKY

Prepared for:

SHARED SITES, LLC LOWVILLE, NEW YORK

Prepared by:

ALT & WITZIG ENGINEERING, INC. WEST CHESTER, OHIO

April 16, 2007

Shared Sites, L.L.C. 7383 Utica Blvd Lowville, NY 13367

ATTN: Mr. Matthew J. Wallack

RE: Subsurface Investigation &

Foundation Recommendations

Tower Site: Green Grove

State Road 90

Burkesville, Kentucky

Alt & Witzig File: 07CN0071

Gentlemen:

In compliance with your request, we have completed a foundation investigation and evaluation for the above referenced project. It is our pleasure to transmit herewith four (4) copies of our report.

SITE LOCATION:

The site is located in Burkesville, Kentucky. Specifically, this site is located at 8150 Albany Road. The general vicinity of the site is shown on the enclosed site location map in the appendix of this report.

The purpose of this subsurface investigation was to determine the various soils profile components, determine the engineering characteristics of the materials encountered, and provide information to be used in preparing foundation designs for the proposed communication tower.

Field Services

The field investigation included reconnaissance of the project site, drilling four (4) soil borings for the tower. Additionally, or investigation included performing standard penetration tests, and obtaining soil samples retained in the standard split-spoon sampler. The apparent groundwater level at the boring location was also determined.

The soil boring was performed with a conventional drilling rig equipped with a rotary head. Conventional hollow-stem augers were used to advance the holes. Representative samples were obtained employing split-spoon sampling procedures in accordance with ASTM Procedure D-1586.

Shared Sites, LLC

Alt & Witzig File No.: 07CN0071

April 16, 2007

Page 2

During the sampling procedure, standard penetration tests were performed at regular intervals to obtain the standard penetration value of the soil. The standard penetration value is defined as the number of blows of a 140-pound hammer, falling thirty (30) inches, required to advance the split-spoon sampler one (1) foot into the soil. The results of the standard penetration tests indicate the relative density and comparative consistency of the soils, and thereby provide a basis for estimating the relative strength and compressibility of the soil profile components.

Laboratory Testing

The types of soils encountered in the borings were visually classified and are described in detail on the boring logs. Representative samples of the soils encountered in the field were placed in sample jars and are now stored in our laboratory. Unless notified to the contrary, all samples will be disposed of after three (3) months.

Recommendations for Tower

Information provided by Shared Site, LLC indicates that a guyed cellular tower will be constructed at this site. It is anticipated that the tower will not exceed 300 feet in height. It is anticipated that the structural loads of the tower will be supported by conventional spread footings.

Our borings encountered medium stiff and stiff clay, silty clay, and silt across the site. Boring B-2 encountered fine sand or very heavily weathered sandstone at approximately fourteen (14) feet below grade.

The following soil parameters can be used to design a shallow foundation. Due to the seasonal variations in moisture content and freeze thaw cycles, no skin friction or resistance to passive pressure should be considered above three (3) feet.

Soil Description	Depth Below Existing Grade	Bearing Pressure (psf) SF=3	Dry Density (pcf)	ф	Kp	Coefficient of Friction Against Sliding	Cohesion (psf)
Clay and Silt	4' – 19'	2,500	110	15°	1.7	0.5	1000
Sandy Clay to Silty Clay	19' +	2,000	100	12°	1.5	0.5	500

The weight of the backfill above the footings will be used to resist uplift forces; therefore, it is recommended that proper compaction techniques be maintained. It is recommended that a density of 100% maximum dry density in accordance with ASTM D-698 be achieved above the footings to finished grade for all fill. If on-site soils are used, the excavation should be ramped so that a drive or walk-behind sheepfoot can be used to compact the clayey soils.

Shared Sites, LLC

Alt & Witzig File No.: 07CN0071

April 16, 2007

Page 3

The groundwater should be anticipated at the soil/rock interface. All borings indicated dry conditions during and upon completion of operations However, depending upon the weather conditions while excavations are open, seepage from surface runoff may occur into shallow excavations. Since these foundation materials tend to soften when exposed to free water, every effort should be made to keep the excavations dry should water be encountered.

Often, because of design and construction details that occur on a project, questions rise concerning the soil conditions. If we can give further service in these matters, please contact us at your convenience.


Respectfully Submitted,

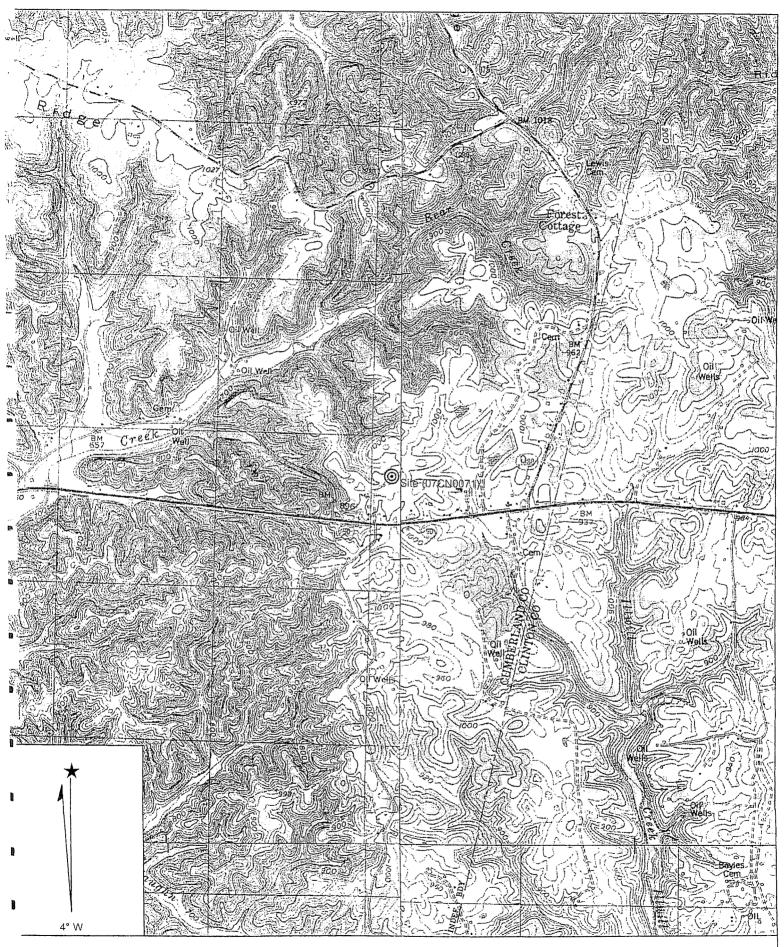
ALT & WITZIG ENGINEERING, INC.

Robert Smith

Project Engineer

Patrick A. Knoll, P.E.





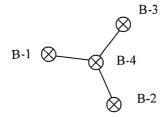
Name: BURKESVILLE Date: 4/13/2007

Scale: 1 inch equals 2000 feet

Location: 036° 46' 17.0" N 085° 15' 03 2" W Caption: Site Location Map 07CN0071
Green Grove Tower
Burkesville, Kentucky

Boring Location Plan

Proposed Tower: Green Grove Burkesville, Kentucky Shared Sites, LLC



SR 90

Not To Scale

07CN0071



CFA - Continuous Flight Auger
DC - Driving Casing
MD - Mud Drilling

Alt & Witzig Engineering, Inc.

CLIENT		Shared Sites, LLC									Boring			B-4
	ME	Green Grove Cell Tower									Alt & V	/itzig F	ile No.	07CN0071
LOCATION		Burkesville, KY												
	DF	RILLING and SAMPLING INFORMATION										т		T 1
Date Started	4/1	2/2007 Hammer Wt 140 lbs												
Date Completed											e Ve			
Boring Method										z.	ressi	Ē		
Doming Mountain		• • • • • • • • • • • • • • • • • • • •								Test	dwo	ome.		
	т-		\dashv					g		Standard Penetration Test, N Blows/foot	Qu - tsf Unconfined Compressive Strength	Pp - tsf Pocket Penetrometer	ıt %	
STRATA		SOIL CLASSIFICATION			-		υ	aphic	ţe.	enetr	confir	ket F	onter	
ELEV	-		-	Depth Scale	Strata Depth	Sample No.	Sample Type	Sampler Graph	Ground Water	rd P foot	Ę ŧ	f Poc	Moisture Content %	Remarks
		SURFACE ELEVATION		epth (rata	mple	ald III	ample	onuc	anda ows/I	u - ts reng	o - ts	oistu	em%
	┦—		#	۵	Šŧ	S	လိ	Š	Ō	₩ <u>₩</u>	9.20	<u>r</u>	Σ	<u> </u>
		0.0-5" Topsoil	-											
						1	ss	M		8		1.8		
A		5"-7.0 Brown Mottled Gray Silty Clay Trace Sand	F	5										
			-	۲		2	ss	M		18		4.5		
			_		7.0									
			F			3	ss	X		24		4.5		
			L	10		_	١	∇		00		4.5		
						4	ss	Δ		22		4.5		
		7.0-19.5 Brown and Red Clayey Silt	-											
8		7.0-19.5 Brown and Red Clayey Silt												
			F	15		5	ss	V		15		3.0		
			F			F	-	1	4					
B			-											
H					19.5									
	-		7	20		6	ี ss	X	1	13		1.0		
H		19 5-24 5 Red Sandey Clay with Limestone	-											
			-											
	L		_}	25	24.5	; <u> </u>	_	L						
						7	ss	; <u>[X</u>		11		1.0		
Ħ			-	-										
		24 5-31.0 Red and Brownish Black Silty Clay with Limestone	-	-										
<u> </u>				30	1	8	ss	ķ		7	1			
	_	D T	_	-	31 (\vdash	-	Έ	4	'				
		Boring Terminated at 31 feet	-	-										
Ħ				-										
			-	\dashv										
Ħ			-	-					_					
Boring I	Metho	o <u>d</u>		GR	OUN	DWA	TER							Sample Type SS - Driven Split Spoon
HSA - Hollow	Stem	Augers	abla				Dn			ft				ST - Pressed Shelhy Tube

At Completion Dry

Y After 24 hours Dry ft. ○ Water on Rods <u>Dry</u>

C - Boring Caved Depth

Page

CU - Cuttings

ST - Pressed Shelby Tube
CA - Continuous Flight Auger
RC - Rock Core



Alt & Witzig Engineering, Inc.

CLIENT PROJECT NA	AME	Green	d Sites, LL Grove Ce sville, KY											Boring Alt & W		ile N o.	B-3 07CN	10071	
LOCATION	DE			INFORMATION															
Date Started		2/2007		ammer Wt. 140	lbs.	Π					П								
Date Completed				lammer Drop 30	in.									e					
Boring Method			S	poon Sampler OD <u>2</u>	in.								n Test, N -	Compressi	strometer				
STRATA ELEV			SOIL CLAS	SSIFICATION			ale	epth	do.	Гуре	Graphics	Nater	Standard Penetration Test, N. Blows/foot	Qu - tsf Unconfined Compressive Strength	Pp - tsf Pocket Penetrometer	Moisture Content %		ks	
			SURFACE	ELEVATION			Depth Scale	Strata Depth	Sample No.	Sample Type	Sampler Graphics	Ground Water	Standard Blows/for	Qu - tsf l Strength	Pp - tsf F	Moisture		Remarks	
			0.0	-4" Topsoil	/	-													
			4"-7 0 Reddi	sh Brown Clayey Sil	t				1	ss	X		17	1000	4.5				
						F	5	7.0	2	ss	X		20		4.5				
			7 0-9 5 Red	and Brown Silty Cla	у	F	10	9.5	3	ss	X		14						
									4	ss	; [X		18		0.5				
			9 5-16 0 Yelk	owish Brown Silty Cl	ay		15						10		4.2				
			Boring Ter	minated at 16 0 feet		F		16.0	5	ss	, X		12		1.3				
						-													
						-		1000000											
																W			
															and the second				
																	1		
						-													
Boring	Metho	d				_				<u></u>								mple Type	
HSA - Hollow S CFA - Continu DC - Driving C	Stem / ous F asing	Augers light Auger				V V	At Aft		letion ho	Dry ours	Y	f	ft t.				SS - Drive ST - Pres CA - Cont RC - Rock	sed Shelb inuous Fli Core	/ Tube
MD - Mud Drill	any					\bigcirc	W	ater o	n Rod	ls D	ry		ft.				CU - Cutt	ings	

hours ○ Water on Rods <u>Dry</u>

C - Boring Caved Depth



MD - Mud Drilling

Alt & Witzig Engineering, Inc.

CLIENT PROJECT NA LOCATION	Shared Sites, LLC Green Grove Cell Tower Burkesville, KY	- -						Boring Alt & V		ile No.	B-2 07CN0071
Date Started Date Completed Boring Method STRATA ELEV	DRILLING and SAMPLING INFORMATION 4/12/2007 Hammer Wt. 140 Ibs 4/12/2007 Hammer Drop 30 in HSA Spoon Sampler OD 2 in SOIL CLASSIFICATION SURFACE ELEVATION	Depth Scale	Strata Depth	Sample No.	Sample Type	Sampler Graphics Ground Water	Standard Penetration Test, N - Blows/foot	Qu - tsf Unconfined Compressive Strength	Pp - tsf Pocket Penetrometer	Moisture Content %	Remarks
	0.0-6" Topsoil 6"-14.5 Reddish Brown Silty Clay Trace Grave 14.5-16.0 Brown and Gray Dry Fine Sand Boring Terminated at 16 0 feet	 10	14.5	5	\$\$ \$\$ \$\$ \$\$ \$\$ \$\$	X	10 18 14 14 13		3.0 4.5 2.0 2.5		
Boring M HSA - Hollow S	Stem Augers ous Flight Auger		OUNI Comp er		<u>Dry</u>	l	ft.				Sample Type SS - Driven Split Spoon ST - Pressed Shelby Tube CA - Continuous Flight Auger

O Water on Rods Dry ft. C - Boring Caved Depth RC - Rock Core CU - Cuttings



DC - Driving Casing MD - Mud Drilling Alt & Witzig Engineering, Inc.

CLIENT PROJECT NA	Shared Sites, LLC Green Grove Cell Tower		-							Boring Alt & W		ile N o.	B-1 07CN0071
LOCATION	Burkesville, KY		-										
Date Started Date Completed Boring Method	DRILLING and SAMPLING INFORMATION 4/12/2007 Hammer Wt 140 Ibs 4/12/2007 Hammer Drop 30 in HSA Spoon Sampler OD 2 in								est, N -	mpressive	ometer		
STRATA ELEV	SOIL CLASSIFICATION SURFACE ELEVATION		Depth Scale	Strata Depth	Sample No.	Sample Type	Sampler Graphics	Ground Water	Standard Penetration Test, N Blows/foot	Qu - tsf Unconfined Compressive Strength	Pp - tsf Pocket Penetrometer	Moisture Content %	Remarks
	0.0-4" Topsoil												
	4"-9 5 Reddish Brown Silty Clay Trace Gravel	F	5		1	SS	X		11		3.0		
	4 -9 5 Reduish Blown Sitty Olay Trace Graver				2	SS	X		14		3.5		
		-	40	9.5	3	SS	X		14		2.3		
	9.5-14.5 Reddish and Brown Clayey Silt		10	14.5	4	ss	X	100000	10		2.0		
	14.5-16.0 Red and Brown Silty Clay Boring Terminated at 16 0 feet			160	5	ss			50/2"		1.3		Sample Type
Boring N		∇		Comp			!		ft				Sample Type SS - Driven Split Spoon ST - Pressed Shelby Tube CA - Continuous Flight Auger

After hours

O Water on Rods <u>Dry</u> ft.

C - Boring Caved Depth

RC - Rock Core

CU - Cuttings

GENERAL NOTES

SAMPLE IDENTIFICATION

The Unified Soil Classification System is used to identify the soil unless otherwise noted.

SOIL PROPERTY SYMBOLS

N: Standard "N" penetration: Blows per foot of a 140 pound hammer falling 30 inches on a 2 inch O.D. split-spoon.

Unconfined compressive strength, TSF Qu:

Penetrometer value, unconfined compressive strength, TSF Qp:

Water content, % Mc:

LL: Liquid limit, %

PL: Plastic limit, %

Natural dry density, PCF Dd:

Apparent groundwater level at time noted after completion

DRILLING AND SAMPLING SYMBOLS

Split-spoon - 1 3/8" I.D., 2" O.D., except where noted SS:

Shelby tube - 3" O.D., except where noted ST:

Auger sample AU: Diamond bit DB: Carbide bit CB: Washed sample WS:

RELATIVE DENSITY AND CONSISTENCY CLASSIFICATION

Very Dense

TERM (NON-COHESIVE SOILS)	BLOWS PER FOOT
Very loose	0 - 4
Loose	5 - 10
Firm	11 - 30
Dense	31 - 50

TERM (COHESIVE SOILS) Qu (TSF)

Very soft	0 - 0.25
Soft	0.25 - 0.50
Medium	0.50 - 1.00
Stiff	1.00 - 2.00
Very Stiff	2.00 - 4.00
Hard	4.00+

PARTICLE SIZE

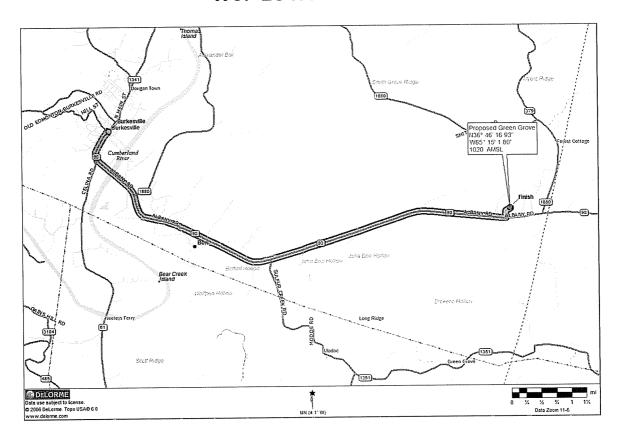
Boulders	8 in.(+)	Coarse Sand	5 mm-0.6 mm	Silt	0.075 mm - 0.005 mm
Cobbles	8 in 3 in.	Medium Sand	0.6mm-0.2 mm	Clay	0.005mm(-)
Gravel	3 in 5 mm	Fine Sand	0.2mm-0.075 mm		

Over 50

k.			

EXHIBIT K DIRECTIONS TO WCF SITE

WCF LOCATION MAP



DIRECTIONS TO WCF FROM COUNTY SEAT

From the Cumberland County Court House proceed south out of town on SR 61 / SR 90 approx. .57 miles to where SR 61 and SR 90 split. Continue to follow SR 90 east approx. 7.57 miles. WCF access drive follows existing access farm access drive on left.

These directions were prepared by:

David B. Jantzi Boulevard Properties 7383 Utica Boulevard Lowville, NY 13367 (315) 523-6258

EXHIBIT L

COPY OF

MEMORANDUM OF REAL ESTATE AGREEMENT

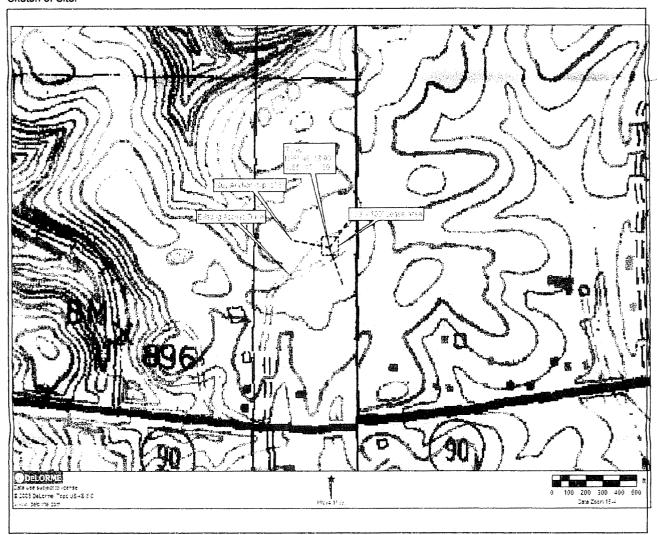
EXHIBIT ASite Agreement - Site Description - Permitted Exceptions

Site Name: Green Gro	<u>ve</u>	Site I.D.:		
Site situated in the City	/Town of Burkesville, Cour	nty of Cumberland, State	of Kentucky commonly	described as follows:

Legal Description: A portion of the premises located at address: 8150 Albany Rd, Burkesville 42717

more particularly described in Deed to: <u>J.E. Willen and Marie Willen</u> dated <u>May 8th, 1979</u> and recorded in <u>Cumberland</u> County Registry of Deeds at Book <u>79</u>, Page<u>584</u>. Tax Map <u>88</u>, Plot <u>59</u>

Sketch of Site:



Permitted Excep	tions: None.				~
Owner Initials	TE	Owner Initials	1000000 To 1000000 To 1000000 To 1000000 To 1000000 To 100000000 To 10000000 To 10000000 To 100000000 To 10000000000	Lessee Initials	787

Note: Owner and Lessee may, at Lessee's option, replace this Exhibit with an exhibit setting forth the legal description of the property on which the Site is located and/or a more detailed survey or drawing depicting the Site.

JE JE

This instrument prepared by:
David B. Jantzi
After recording please return to: Shared Sites WV, LLC, 1390 Chain Bridge Road #40, McLean VA 22101
Tax Map No. <u>88</u> , Plot No. <u>59</u> Notice to Clerk: Both Owner and Lessee are to be indexed

Notice to Clerk: Both Owner and Lessee are to be indexed in the Grantors and Grantees Indices.

Memorandum of Site Lease Agreement

(Exhibit B of the Lease Agreement)

Site Name:	Green Grove	Site I.D.:
ord ridame.	<u> </u>	

This memorandum evidences that a lease was made and entered into by written Site Lease Agreement dated <u>02-01-2007</u>, between <u>J.E. Willen</u> ("Owner") and Shared Sites WV, LLC, a West Virginia limited liability company ("Lessee"), the terms and conditions of which are incorporated herein by reference.

Such Agreement provides in part that Owner leases to Lessee a portion of a certain site ("Site") located at 8150 Albany Rd., City of Burkesville, County of Cumberland, State of KY owned by Owner, as described in Exhibit A attached hereto, with grant of easement for unrestricted rights of access thereto and to electric, telephone and guy wire facilities for an initial term of five (5) years, which term is subject to ten (10) additional five (5) year extension periods by Lessee. IN WITNESS WHEREOF, the parties have executed the Memorandum as of the day and year first above written.

'Owner"	"Owner"	"Lessee"
		Shared Sites WV, LLC
BV: J. E. William		SOL
Name: J.E. Willen		David B. Jantzi
Title: Owner		Consultant
Date:		02-01-07
Address 2181 Red Bank Circle		1390 Chain Bridge Road #40
Sevierville, TN 37876		McLean, VA 22101

るなすこ

STATE OF KENTUCKY CITY/COUNTY OF Cumberland, ss	(Lessee Notary Block)
The foregoing instrument was acknowledged before Sceling, 2006, by David B. Jartz. (WV, LLC, a West Virginia limited liability company company.	ne this / A day of Name), Consultant (Title) of Shared Sites y (Lessee) on behalf of the limited liability
(AFFIX NOTARIAL SEAL) My commission expires: 2-1-09	Sharon S. Willen NOTARY PUBLIC
STATE OF <u>Kentucky</u> CITY/COUNTY OF <u>Cumberland</u> , ss	(Owner Notary Block for Individuals)
The foregoing instrument was acknowledged before full full from J. E. Willen applicable) Leach an Owner.	e me this day of (Name(s) as
(AFFIX NOTARIAL SEAL) My commission expires: 2-1-09	Sharon S Willer NOTARY PUBLIC
STATE OF,ss	(Owner Notary Block for Companies)
The foregoing instrument was acknowledged before, 2006, by	e me this day of(Name), (Owner – Name of Business, (e.g. A West Virginia Corporation, N/A (Type of Entity- e.g. Corporation, N/A if
(AFFIX NOTARIAL SEAL) My commission expires:	NOTARY PUBLIC

STATE OF KENTUCKY	
COUNTY OF CUMBERLAND, SCT.,	
This instrument was filed for record on the 5th da March 2007 at 11:15 o'clock A M., and o	y of
11/acch 2001 at 11.15 o'clock A M., and i	July
Recorded in Lease Book No. Lake Page No. 457	,
of the records in this office.	
Given under my hand this the 5 th	day
of March 2007	
KIM KING, CLERK	
- Fleateth lenderson 1	0.0
	,.J.

LYNN W. CYPHERS CUMBERLAND COUNTY CLERK

COUNTY NO. DAG DATE S	->_		20	u	
RECEIVED Boulevand & Log				_	
ADDRESS		=		N.I	T
AS PAYMENT FOR		<u>A</u>	MOU	114	
MARRIAGE LICENSE					
DEEDS AND EASEMENTS					
POWER OF ATTORNEY				_	
DEAL ESTATE MORTGAGES				-	
CHATTEL MTGE. AND FINANCING STMTS.			17	7	5
LEASE				-	
DEED TRANSFER TAX		-		T	
PLATS		+		T	
AFFIDAVIT OF DESCENT		+		+	
ARTICLES OF INCORPORATION		\dagger		1	
ESTATE SETTLEMENTS		1		1	
MECHANICS		\parallel			
NOTARY BOND		$\dagger\!\!\!\!\!\!\!\!\!\!\!\!\!\!\!\!\!\!\!\!\!\!\!\!\!\!\!\!\!\!\!\!\!\!\!\!$		1	
DEED OF RELEASE		\dagger		1	
FILING FEES		#			
MISCELLANEOUS	TOTAL	#	17		50
		-	- ~	_	D 0



EXHIBIT M FLOOD PLAIN CERTIFICATION

McKinney Land Surveying 103 South Reed Street Columbia, KY 42728 floydboxer@yahoo.com

McKinney Land Surveying

May 25, 2007

To Whom It May Concern:

The "Green Grove" site located in Cumberland County, Kentucky {Proposed for lease by Shared Sites WV, L.L.C., for the purpose of erecting a telecommunications tower} is classified as Zone C. This classification is zoning for an unincorporated area. For more information on this zoning description, please refer to <u>The United States Department of Housing and Urban Authority-Federal Insurance Administration</u>.

Respectfully,

Michael E. McKinney

P.L.S. #3318

EXHIBIT N NOTIFICATION LISTING

CERTIFICATION OF NOTIFICATION

J.E. Willen Trust 2181 Red Bank Circle Sevierville, TN 37876

Sandra Joan Harrell 2362 Shaconage Trail Sevierville, TN 37876

Ethel Page Fraley Page Estate 8710 Albany Road Burkesville, KY 42717

Andron L. and Geneva Teal 13978 Smiths Grove Road Burkesville, KY 42717

William David and Nancy L. Denny 8390 Albany Road Burkesville, KY 42717

Joey Burchett 8364 Albany Road Burkesville, KY 42717

Charlie C. Pharis 8206 Albany Road Burkesville, KY 42717

A.B. Pharis 8205 Albany Road Burkesville, KY 42717

Jerry I. McCutchen Box 7009 Burkesville, KY 42717

Lannie S. and Kristi M. Willen 8604 Albany Road Burkesville, KY 42717

Richard and Mary M. Claywell 5314 Casandra Ct. Jeffersonville, IN 47130 W.H. and Goff Hudson c/o Billy Mitchell Hudson 210 Botto Lane PO Box 83 Boston, KY 40107

Lonnie and Sharon Willen 8598 Albany Road Burkesville, KY 42717

A.B. and Mervin Pharis 119 Palestine Road Burkesville, KY 42717

Smith Heritage of Burkesville, LLC c/o Laura L. Butler PO Box 247 Burkesville, KY 42717


Lillian I. Lewis c/o Mary Higdon 185 Blackburn road Rineyville, KY 40162

Cathrine V. Boother 13135 Smith Grove Road Burkesville, KY 42717


Mary A. Graves Odel Burchett Est. PO Box 23 Burkesville, KY 42717

William H. Meyers 8494 Albany Road Burkesville, KY 42717

Honorable Tim Hicks PO Box 826 Burkesville, KY 42717










4035	U.S. Postal Service™ CERTIFIED MAIL™ RECEIPT (Domestic Mail Only; No Insurance Coverage Provided)						
	For delivery information visit our website at www.usps.com						
2801	SEVIEWELE	HPO AL USE					
	Postage	\$ \$0.39 0367 WYILLE NA					
0007	Certified Fee	\$2.40 04 Postmark					
	Return Receipt Fee (Endorsement Required)	\$1.85 \$0.00 APR 2 4 2007					
570	Restricted Delivery Fee (Endorsement Required)	\$0.00 APR 24 200					
ru	Total Postage & Fees	\$ \$4.04 04/24/2007					
5	Sent To	HAND HADRELL S 13361 983					
7005	SANDON -	ban Harrecc \$ 13361					
L ~	or PO Box No. 2362 SNACONUTE NOT!						
	City, State, ZIP+4 Se u	iorville, TN 37876					
	PS Form 3800, June 2002 See Reverse for Instructions						









4172	(Domestic Mail C	ServiceTIM D MAILTIM RECEIPT Inly; No Insurance Coverage Provided) ation visit our website at www.usps.com
807	BUNKESVIELE	YHAT AL 16 E
rū	Postage	\$ \$0.39 ONSET-LEN
1000	Certified Fee	\$2.49 04
ä	Return Receipt Fee (Endorsement Required)	\$1.85 APR 2 4 2007
570	Restricted Delivery Fee (Endorsement Required)	\$0.00
П	Total Postage & Fees	\$ \$4.64 \$4.64 \$4.24/200338
7005	Sent To Many A Co	
7	Street, Apt. No.;	NUES ODEL BUNCHETT EST.
	or PO Box No.	Box 23
		Bunkesvicce, KY 48717
1	PS Form 3800, June 200	See Reverse for Instructions





EXHIBIT O COPY OF PROPERTY OWNER NOTIFICATION

J.E. Willen Trust 2181 Red Bank Circle Sevierville, TN 37876

RE: Public Notice - Kentucky Public Service Commission

Docket No.: 2007-00062

Dear Sir or Madam:

Shared Sites, LLC and American Cellular Corporation are making application to the Kentucky Public Service Commission (PSC) for a Certificate of Public Convienence and Necessity to construct and operate a new facility to provide wireless communication services. The facility will include a 300-foot tower with appurtenances attached to a maximum height of 306 feet, and a ground level equipment shelter(s) to be located at 8150 Albany Road, Burkesville, KY 42717. The PSC regulations dictate that all owners of property within 500' of the proposed wireless facility and all owners of property which adjoins the property on which the wireless facility is proposed, are to be notified in writing. In addition, Shared Sites is required to notify the ranking local government official(s). This notice is being sent to you because you own property within a 500' radius of the proposed tower or own property which adjoins the property on which the tower is proposed.

The Kentucky Public Service Commission invites your comments regarding the proposed construction. You also have the right to intervene in this matter. Your initial communication to the PSC must be received by the PSC within 20 days of the date of the Postal cancellation on the envelope this letter was received in. Your comments and request for intervention should be addressed to: Executive Director's Office, Public Service Commission of Kentucky, 211 Sower Boulevard, Post Office Box 615, Frankfort, KY 40602-0615. Please refer to Docket No.: 2007-00062 in your correspondence.

Please feel free to contact David Jantzi at 315-376-3333, if you have any questions.

Sincerely,

David B. Jantzi

Boulevard Properties, LLC

Representing:

Sandra Joan Harrell 2362 Shaconage Trail Sevierville, TN 37876

RE: Public Notice – Kentucky Public Service Commission

Docket No.: 2007-00062

Dear Sir or Madam:

Shared Sites, LLC and American Cellular Corporation are making application to the Kentucky Public Service Commission (PSC) for a Certificate of Public Convienence and Necessity to construct and operate a new facility to provide wireless communication services. The facility will include a 300-foot tower with appurtenances attached to a maximum height of 306 feet, and a ground level equipment shelter(s) to be located at 8150 Albany Road, Burkesville, KY 42717. The PSC regulations dictate that all owners of property within 500' of the proposed wireless facility and all owners of property which adjoins the property on which the wireless facility is proposed, are to be notified in writing. In addition, Shared Sites is required to notify the ranking local government official(s). This notice is being sent to you because you own property within a 500' radius of the proposed tower or own property which adjoins the property on which the tower is proposed.

The Kentucky Public Service Commission invites your comments regarding the proposed construction. You also have the right to intervene in this matter. Your initial communication to the PSC must be received by the PSC within 20 days of the date of the Postal cancellation on the envelope this letter was received in. Your comments and request for intervention should be addressed to: Executive Director's Office, Public Service Commission of Kentucky, 211 Sower Boulevard, Post Office Box 615, Frankfort, KY 40602-0615. Please refer to Docket No.: 2007-00062 in your correspondence.

Please feel free to contact David Jantzi at 315-376-3333, if you have any questions.

Sincerely,

David B. Jantzi

Boulevard Properties, LLC

Representing:

Ethel Page Fraley Page Estate 8710 Albany Road Burkesville, KY 42717

RE: Public Notice - Kentucky Public Service Commission

Docket No.: 2007-00062

Dear Sir or Madam:

Shared Sites, LLC and American Cellular Corporation are making application to the Kentucky Public Service Commission (PSC) for a Certificate of Public Convienence and Necessity to construct and operate a new facility to provide wireless communication services. The facility will include a 300-foot tower with appurtenances attached to a maximum height of 306 feet, and a ground level equipment shelter(s) to be located at 8150 Albany Road, Burkesville, KY 42717. The PSC regulations dictate that all owners of property within 500' of the proposed wireless facility and all owners of property which adjoins the property on which the wireless facility is proposed, are to be notified in writing. In addition, Shared Sites is required to notify the ranking local government official(s). This notice is being sent to you because you own property within a 500' radius of the proposed tower or own property which adjoins the property on which the tower is proposed.

The Kentucky Public Service Commission invites your comments regarding the proposed construction. You also have the right to intervene in this matter. Your initial communication to the PSC must be received by the PSC within 20 days of the date of the Postal cancellation on the envelope this letter was received in. Your comments and request for intervention should be addressed to: Executive Director's Office, Public Service Commission of Kentucky, 211 Sower Boulevard, Post Office Box 615, Frankfort, KY 40602-0615. Please refer to Docket No.: 2007-00062 in your correspondence.

Please feel free to contact David Jantzi at 315-376-3333, if you have any questions.

Sincerely,

David B. Jantzi

Boulevard Properties, LLC

Representing:

Andron L. and Geneva Teal 13978 Smiths Grove Road Burkesville, KY 42717

RE: Public Notice - Kentucky Public Service Commission

Docket No.: 2007-00062

Dear Sir or Madam:

Shared Sites, LLC and American Cellular Corporation are making application to the Kentucky Public Service Commission (PSC) for a Certificate of Public Convienence and Necessity to construct and operate a new facility to provide wireless communication services. The facility will include a 300-foot tower with appurtenances attached to a maximum height of 306 feet, and a ground level equipment shelter(s) to be located at 8150 Albany Road, Burkesville, KY 42717. The PSC regulations dictate that all owners of property within 500' of the proposed wireless facility and all owners of property which adjoins the property on which the wireless facility is proposed, are to be notified in writing. In addition, Shared Sites is required to notify the ranking local government official(s). This notice is being sent to you because you own property within a 500' radius of the proposed tower or own property which adjoins the property on which the tower is proposed.

The Kentucky Public Service Commission invites your comments regarding the proposed construction. You also have the right to intervene in this matter. Your initial communication to the PSC must be received by the PSC within 20 days of the date of the Postal cancellation on the envelope this letter was received in. Your comments and request for intervention should be addressed to: Executive Director's Office, Public Service Commission of Kentucky, 211 Sower Boulevard, Post Office Box 615, Frankfort, KY 40602-0615. Please refer to Docket No.: 2007-00062 in your correspondence.

Please feel free to contact David Jantzi at 315-376-3333, if you have any questions.

Sincerely,

David B. Jantzi

Boulevard Properties, LLC

Representing:

William David and Nancy L. Denny 8390 Albany Road Burkesville, KY 42717

RE: Public Notice - Kentucky Public Service Commission

Docket No.: 2007-00062

Dear Sir or Madam:

Shared Sites, LLC and American Cellular Corporation are making application to the Kentucky Public Service Commission (PSC) for a Certificate of Public Convienence and Necessity to construct and operate a new facility to provide wireless communication services. The facility will include a 300-foot tower with appurtenances attached to a maximum height of 306 feet, and a ground level equipment shelter(s) to be located at 8150 Albany Road, Burkesville, KY 42717. The PSC regulations dictate that all owners of property within 500' of the proposed wireless facility and all owners of property which adjoins the property on which the wireless facility is proposed, are to be notified in writing. In addition, Shared Sites is required to notify the ranking local government official(s). This notice is being sent to you because you own property within a 500' radius of the proposed tower or own property which adjoins the property on which the tower is proposed.

The Kentucky Public Service Commission invites your comments regarding the proposed construction. You also have the right to intervene in this matter. Your initial communication to the PSC must be received by the PSC within 20 days of the date of the Postal cancellation on the envelope this letter was received in. Your comments and request for intervention should be addressed to: Executive Director's Office, Public Service Commission of Kentucky, 211 Sower Boulevard, Post Office Box 615, Frankfort, KY 40602-0615. Please refer to Docket No.: 2007-00062 in your correspondence.

Please feel free to contact David Jantzi at 315-376-3333, if you have any questions.

Sincerely,

David B. Jantzi

Boulevard Properties, LLC

Representing:

Joey Burchett 8364 Albany Road Burkesville, KY 42717

RE: Public Notice - Kentucky Public Service Commission

Docket No.: 2007-00062

Dear Sir or Madam:

Shared Sites, LLC and American Cellular Corporation are making application to the Kentucky Public Service Commission (PSC) for a Certificate of Public Convienence and Necessity to construct and operate a new facility to provide wireless communication services. The facility will include a 300-foot tower with appurtenances attached to a maximum height of 306 feet, and a ground level equipment shelter(s) to be located at 8150 Albany Road, Burkesville, KY 42717. The PSC regulations dictate that all owners of property within 500' of the proposed wireless facility and all owners of property which adjoins the property on which the wireless facility is proposed, are to be notified in writing. In addition, Shared Sites is required to notify the ranking local government official(s). This notice is being sent to you because you own property within a 500' radius of the proposed tower or own property which adjoins the property on which the tower is proposed.

The Kentucky Public Service Commission invites your comments regarding the proposed construction. You also have the right to intervene in this matter. Your initial communication to the PSC must be received by the PSC within 20 days of the date of the Postal cancellation on the envelope this letter was received in. Your comments and request for intervention should be addressed to: Executive Director's Office, Public Service Commission of Kentucky, 211 Sower Boulevard, Post Office Box 615, Frankfort, KY 40602-0615. Please refer to Docket No.: 2007-00062 in your correspondence.

Please feel free to contact David Jantzi at 315-376-3333, if you have any questions.

Sincerely,

David B. Jantzi

Boulevard Properties, LLC

Representing:

Charlie C. Pharis 8206 Albany Road Burkesville, KY 42717

RE: Public Notice - Kentucky Public Service Commission

Docket No.: 2007-00062

Dear Sir or Madam:

Shared Sites, LLC and American Cellular Corporation are making application to the Kentucky Public Service Commission (PSC) for a Certificate of Public Convienence and Necessity to construct and operate a new facility to provide wireless communication services. The facility will include a 300-foot tower with appurtenances attached to a maximum height of 306 feet, and a ground level equipment shelter(s) to be located at 8150 Albany Road, Burkesville, KY 42717. The PSC regulations dictate that all owners of property within 500' of the proposed wireless facility and all owners of property which adjoins the property on which the wireless facility is proposed, are to be notified in writing. In addition, Shared Sites is required to notify the ranking local government official(s). This notice is being sent to you because you own property within a 500' radius of the proposed tower or own property which adjoins the property on which the tower is proposed.

The Kentucky Public Service Commission invites your comments regarding the proposed construction. You also have the right to intervene in this matter. Your initial communication to the PSC must be received by the PSC within 20 days of the date of the Postal cancellation on the envelope this letter was received in. Your comments and request for intervention should be addressed to: Executive Director's Office, Public Service Commission of Kentucky, 211 Sower Boulevard, Post Office Box 615, Frankfort, KY 40602-0615. Please refer to Docket No.: 2007-00062 in your correspondence.

Please feel free to contact David Jantzi at 315-376-3333, if you have any questions.

Sincerely,

David B. Jantzi

Boulevard Properties, LLC

Representing:

A.B. Pharis 8205 Albany Road Burkesville, KY 42717

RE: Public Notice - Kentucky Public Service Commission

Docket No.: 2007-00062

Dear Sir or Madam:

Shared Sites, LLC and American Cellular Corporation are making application to the Kentucky Public Service Commission (PSC) for a Certificate of Public Convienence and Necessity to construct and operate a new facility to provide wireless communication services. The facility will include a 300-foot tower with appurtenances attached to a maximum height of 366 feet, and a ground level equipment shelter(s) to be located at 8150 Albany Road, Burkesville, KY 42717. The PSC regulations dictate that all owners of property within 500' of the proposed wireless facility and all owners of property which adjoins the property on which the wireless facility is proposed, are to be notified in writing. In addition, Shared Sites is required to notify the ranking local government official(s). This notice is being sent to you because you own property within a 500' radius of the proposed tower or own property which adjoins the property on which the tower is proposed.

The Kentucky Public Service Commission invites your comments regarding the proposed construction. You also have the right to intervene in this matter. Your initial communication to the PSC must be received by the PSC within 20 days of the date of the Postal cancellation on the envelope this letter was received in. Your comments and request for intervention should be addressed to: Executive Director's Office, Public Service Commission of Kentucky, 211 Sower Boulevard, Post Office Box 615, Frankfort, KY 40602-0615. Please refer to Docket No.: 2007-00062 in your correspondence.

Please feel free to contact David Jantzi at 315-376-3333, if you have any questions.

Sincerely,

David B. Jantzi

Boulevard Properties, LLC

Representing:

Jerry I. McCutchen Box 7009 Burkesville, KY 42717

RE: Public Notice - Kentucky Public Service Commission

Docket No.: 2007-00062

Dear Sir or Madam:

Shared Sites, LLC and American Cellular Corporation are making application to the Kentucky Public Service Commission (PSC) for a Certificate of Public Convienence and Necessity to construct and operate a new facility to provide wireless communication services. The facility will include a 300-foot tower with appurtenances attached to a maximum height of 306 feet, and a ground level equipment shelter(s) to be located at 8150 Albany Road, Burkesville, KY 42717. The PSC regulations dictate that all owners of property within 500' of the proposed wireless facility and all owners of property which adjoins the property on which the wireless facility is proposed, are to be notified in writing. In addition, Shared Sites is required to notify the ranking local government official(s). This notice is being sent to you because you own property within a 500' radius of the proposed tower or own property which adjoins the property on which the tower is proposed.

The Kentucky Public Service Commission invites your comments regarding the proposed construction. You also have the right to intervene in this matter. Your initial communication to the PSC must be received by the PSC within 20 days of the date of the Postal cancellation on the envelope this letter was received in. Your comments and request for intervention should be addressed to: Executive Director's Office, Public Service Commission of Kentucky, 211 Sower Boulevard, Post Office Box 615, Frankfort, KY 40602-0615. Please refer to Docket No.: 2007-00062 in your correspondence.

Please feel free to contact David Jantzi at 315-376-3333, if you have any questions.

Sincerely,

David B. Jantzi

Boulevard Properties, LLC

Representing:

Lannie S. and Kristi M. Willen 8604 Albany Road Burkesville, KY 42717

RE: Public Notice - Kentucky Public Service Commission

Docket No.: 2007-00062

Dear Sir or Madam:

Shared Sites, LLC and American Cellular Corporation are making application to the Kentucky Public Service Commission (PSC) for a Certificate of Public Convienence and Necessity to construct and operate a new facility to provide wireless communication services. The facility will include a 300-foot tower with appurtenances attached to a maximum height of 306 feet, and a ground level equipment shelter(s) to be located at 8150 Albany Road, Burkesville, KY 42717. The PSC regulations dictate that all owners of property within 500' of the proposed wireless facility and all owners of property which adjoins the property on which the wireless facility is proposed, are to be notified in writing. In addition, Shared Sites is required to notify the ranking local government official(s). This notice is being sent to you because you own property within a 500' radius of the proposed tower or own property which adjoins the property on which the tower is proposed.

The Kentucky Public Service Commission invites your comments regarding the proposed construction. You also have the right to intervene in this matter. Your initial communication to the PSC must be received by the PSC within 20 days of the date of the Postal cancellation on the envelope this letter was received in. Your comments and request for intervention should be addressed to: Executive Director's Office, Public Service Commission of Kentucky, 211 Sower Boulevard, Post Office Box 615, Frankfort, KY 40602-0615. Please refer to Docket No.: 2007-00062 in your correspondence.

Please feel free to contact David Jantzi at 315-376-3333, if you have any questions.

Sincerely,

David B. Jantzi

Boulevard Properties, LLC

Representing:

Richard and Mary M. Claywell 5314 Casandra Ct. Jeffersonville, IN 47130

RE: Public Notice - Kentucky Public Service Commission

Docket No.: 2007-00062

Dear Sir or Madam:

Shared Sites, LLC and American Cellular Corporation are making application to the Kentucky Public Service Commission (PSC) for a Certificate of Public Convienence and Necessity to construct and operate a new facility to provide wireless communication services. The facility will include a 300-foot tower with appurtenances attached to a maximum height of 306 feet, and a ground level equipment shelter(s) to be located at 8150 Albany Road, Burkesville, KY 42717. The PSC regulations dictate that all owners of property within 500' of the proposed wireless facility and all owners of property which adjoins the property on which the wireless facility is proposed, are to be notified in writing. In addition, Shared Sites is required to notify the ranking local government official(s). This notice is being sent to you because you own property within a 500' radius of the proposed tower or own property which adjoins the property on which the tower is proposed.

The Kentucky Public Service Commission invites your comments regarding the proposed construction. You also have the right to intervene in this matter. Your initial communication to the PSC must be received by the PSC within 20 days of the date of the Postal cancellation on the envelope this letter was received in. Your comments and request for intervention should be addressed to: Executive Director's Office, Public Service Commission of Kentucky, 211 Sower Boulevard, Post Office Box 615, Frankfort, KY 40602-0615. Please refer to Docket No.: 2007-00062 in your correspondence.

Please feel free to contact David Jantzi at 315-376-3333, if you have any questions.

Sincerely,

David B. Jantzi

Boulevard Properties, LLC

Representing:

W.H. and Goff Hudson c/o Billy Mitchell Hudson 210 Botto Lane PO Box 83 Boston, KY 40107

RE: Public Notice – Kentucky Public Service Commission

Docket No.: 2007-00062

Dear Sir or Madam:

Shared Sites, LLC and American Cellular Corporation are making application to the Kentucky Public Service Commission (PSC) for a Certificate of Public Convienence and Necessity to construct and operate a new facility to provide wireless communication services. The facility will include a 300-foot tower with appurtenances attached to a maximum height of 306 feet, and a ground level equipment shelter(s) to be located at 8150 Albany Road, Burkesville, KY 42717. The PSC regulations dictate that all owners of property within 500' of the proposed wireless facility and all owners of property which adjoins the property on which the wireless facility is proposed, are to be notified in writing. In addition, Shared Sites is required to notify the ranking local government official(s). This notice is being sent to you because you own property within a 500' radius of the proposed tower or own property which adjoins the property on which the tower is proposed.

The Kentucky Public Service Commission invites your comments regarding the proposed construction. You also have the right to intervene in this matter. Your initial communication to the PSC must be received by the PSC within 20 days of the date of the Postal cancellation on the envelope this letter was received in. Your comments and request for intervention should be addressed to: Executive Director's Office, Public Service Commission of Kentucky, 211 Sower Boulevard, Post Office Box 615, Frankfort, KY 40602-0615. Please refer to Docket No.: 2007-00062 in your correspondence.

Please feel free to contact David Jantzi at 315-376-3333, if you have any questions.

Sincerely,

David B. Jantzi

Boulevard Properties, LLC

Representing:

Lonnie and Sharon Willen 8598 Albany Road Burkesville, KY 42717

RE: Public Notice - Kentucky Public Service Commission

Docket No.: 2007-00062

Dear Sir or Madam:

Shared Sites, LLC and American Cellular Corporation are making application to the Kentucky Public Service Commission (PSC) for a Certificate of Public Convienence and Necessity to construct and operate a new facility to provide wireless communication services. The facility will include a 300-foot tower with appurtenances attached to a maximum height of 3% feet, and a ground level equipment shelter(s) to be located at 8150 Albany Road, Burkesville, KY 42717. The PSC regulations dictate that all owners of property within 500' of the proposed wireless facility and all owners of property which adjoins the property on which the wireless facility is proposed, are to be notified in writing. In addition, Shared Sites is required to notify the ranking local government official(s). This notice is being sent to you because you own property within a 500' radius of the proposed tower or own property which adjoins the property on which the tower is proposed.

The Kentucky Public Service Commission invites your comments regarding the proposed construction. You also have the right to intervene in this matter. Your initial communication to the PSC must be received by the PSC within 20 days of the date of the Postal cancellation on the envelope this letter was received in. Your comments and request for intervention should be addressed to: Executive Director's Office, Public Service Commission of Kentucky, 211 Sower Boulevard, Post Office Box 615, Frankfort, KY 40602-0615. Please refer to Docket No.: 2007-00062 in your correspondence.

Please feel free to contact David Jantzi at 315-376-3333, if you have any questions.

Sincerely,

David B. Jantzi

Boulevard Properties, LLC

Representing:

A.B. and Mervin Pharis 119 Palestine Road Burkesville, KY 42717

RE: Public Notice - Kentucky Public Service Commission

Docket No.: 2007-00062

Dear Sir or Madam:

Shared Sites, LLC and American Cellular Corporation are making application to the Kentucky Public Service Commission (PSC) for a Certificate of Public Convienence and Necessity to construct and operate a new facility to provide wireless communication services. The facility will include a 300-foot tower with appurtenances attached to a maximum height of 306 feet, and a ground level equipment shelter(s) to be located at 8150 Albany Road, Burkesville, KY 42717. The PSC regulations dictate that all owners of property within 500' of the proposed wireless facility and all owners of property which adjoins the property on which the wireless facility is proposed, are to be notified in writing. In addition, Shared Sites is required to notify the ranking local government official(s). This notice is being sent to you because you own property within a 500' radius of the proposed tower or own property which adjoins the property on which the tower is proposed.

The Kentucky Public Service Commission invites your comments regarding the proposed construction. You also have the right to intervene in this matter. Your initial communication to the PSC must be received by the PSC within 20 days of the date of the Postal cancellation on the envelope this letter was received in. Your comments and request for intervention should be addressed to: Executive Director's Office, Public Service Commission of Kentucky, 211 Sower Boulevard, Post Office Box 615, Frankfort, KY 40602-0615. Please refer to Docket No.: 2007-00062 in your correspondence.

Please feel free to contact David Jantzi at 315-376-3333, if you have any questions.

Sincerely,

David B. Jantzi

Boulevard Properties, LLC

Representing:

Smith Heritage of Burkesville, LLC c/o Laura L. Butler PO Box 247 Burkesville, KY 42717

RE: Public Notice - Kentucky Public Service Commission

Docket No.: 2007-00062

Dear Sir or Madam:

Shared Sites, LLC and American Cellular Corporation are making application to the Kentucky Public Service Commission (PSC) for a Certificate of Public Convienence and Necessity to construct and operate a new facility to provide wireless communication services. The facility will include a 300-foot tower with appurtenances attached to a maximum height of 306 feet, and a ground level equipment shelter(s) to be located at 8150 Albany Road, Burkesville, KY 42717. The PSC regulations dictate that all owners of property within 500' of the proposed wireless facility and all owners of property which adjoins the property on which the wireless facility is proposed, are to be notified in writing. In addition, Shared Sites is required to notify the ranking local government official(s). This notice is being sent to you because you own property within a 500' radius of the proposed tower or own property which adjoins the property on which the tower is proposed.

The Kentucky Public Service Commission invites your comments regarding the proposed construction. You also have the right to intervene in this matter. Your initial communication to the PSC must be received by the PSC within 20 days of the date of the Postal cancellation on the envelope this letter was received in. Your comments and request for intervention should be addressed to: Executive Director's Office, Public Service Commission of Kentucky, 211 Sower Boulevard, Post Office Box 615, Frankfort, KY 40602-0615. Please refer to Docket No.: 2007-00062 in your correspondence.

Please feel free to contact David Jantzi at 315-376-3333, if you have any questions.

Sincerely,

David B. Jantzi

Boulevard Properties, LLC

Representing:

Lillian I. Lewis c/o Mary Higdon 185 Blackburn road Rineyville, KY 40162

RE: Public Notice - Kentucky Public Service Commission

Docket No.: 2007-00062

Dear Sir or Madam:

Shared Sites, LLC and American Cellular Corporation are making application to the Kentucky Public Service Commission (PSC) for a Certificate of Public Convienence and Necessity to construct and operate a new facility to provide wireless communication services. The facility will include a 300-foot tower with appurtenances attached to a maximum height of 30 feet, and a ground level equipment shelter(s) to be located at 8150 Albany Road, Burkesville, KY 42717. The PSC regulations dictate that all owners of property within 500' of the proposed wireless facility and all owners of property which adjoins the property on which the wireless facility is proposed, are to be notified in writing. In addition, Shared Sites is required to notify the ranking local government official(s). This notice is being sent to you because you own property within a 500' radius of the proposed tower or own property which adjoins the property on which the tower is proposed.

The Kentucky Public Service Commission invites your comments regarding the proposed construction. You also have the right to intervene in this matter. Your initial communication to the PSC must be received by the PSC within 20 days of the date of the Postal cancellation on the envelope this letter was received in. Your comments and request for intervention should be addressed to: Executive Director's Office, Public Service Commission of Kentucky, 211 Sower Boulevard, Post Office Box 615, Frankfort, KY 40602-0615. Please refer to Docket No.: 2007-00062 in your correspondence.

Please feel free to contact David Jantzi at 315-376-3333, if you have any questions.

Sincerely,

David B. Jantzi

Boulevard Properties, LLC

Representing:

Cathrine V. Boother 13135 Smith Grove Road Burkesville, KY 42717

RE: Public Notice - Kentucky Public Service Commission

Docket No.: 2007-00062

Dear Sir or Madam:

Shared Sites, LLC and American Cellular Corporation are making application to the Kentucky Public Service Commission (PSC) for a Certificate of Public Convienence and Necessity to construct and operate a new facility to provide wireless communication services. The facility will include a 300-foot tower with appurtenances attached to a maximum height of 306 feet, and a ground level equipment shelter(s) to be located at 8150 Albany Road, Burkesville, KY 42717. The PSC regulations dictate that all owners of property within 500' of the proposed wireless facility and all owners of property which adjoins the property on which the wireless facility is proposed, are to be notified in writing. In addition, Shared Sites is required to notify the ranking local government official(s). This notice is being sent to you because you own property within a 500' radius of the proposed tower or own property which adjoins the property on which the tower is proposed.

The Kentucky Public Service Commission invites your comments regarding the proposed construction. You also have the right to intervene in this matter. Your initial communication to the PSC must be received by the PSC within 20 days of the date of the Postal cancellation on the envelope this letter was received in. Your comments and request for intervention should be addressed to: Executive Director's Office, Public Service Commission of Kentucky, 211 Sower Boulevard, Post Office Box 615, Frankfort, KY 40602-0615. Please refer to Docket No.: 2007-00062 in your correspondence.

Please feel free to contact David Jantzi at 315-376-3333, if you have any questions.

Sincerely,

David B. Jantzi

Boulevard Properties, LLC

Representing:

Mary A. Graves Odel Burchett Est. PO Box 23 Burkesville, KY 42717

RE: Public Notice - Kentucky Public Service Commission

Docket No.: 2007-00062

Dear Sir or Madam:

Shared Sites, LLC and American Cellular Corporation are making application to the Kentucky Public Service Commission (PSC) for a Certificate of Public Convienence and Necessity to construct and operate a new facility to provide wireless communication services. The facility will include a 300-foot tower with appurtenances attached to a maximum height of 366 feet, and a ground level equipment shelter(s) to be located at 8150 Albany Road, Burkesville, KY 42717. The PSC regulations dictate that all owners of property within 500' of the proposed wireless facility and all owners of property which adjoins the property on which the wireless facility is proposed, are to be notified in writing. In addition, Shared Sites is required to notify the ranking local government official(s). This notice is being sent to you because you own property within a 500' radius of the proposed tower or own property which adjoins the property on which the tower is proposed.

The Kentucky Public Service Commission invites your comments regarding the proposed construction. You also have the right to intervene in this matter. Your initial communication to the PSC must be received by the PSC within 20 days of the date of the Postal cancellation on the envelope this letter was received in. Your comments and request for intervention should be addressed to: Executive Director's Office, Public Service Commission of Kentucky, 211 Sower Boulevard, Post Office Box 615, Frankfort, KY 40602-0615. Please refer to Docket No.: 2007-00062 in your correspondence.

Please feel free to contact David Jantzi at 315-376-3333, if you have any questions.

Sincerely,

David B. Jantzi

1 2000

Boulevard Properties, LLC

Representing:

William H. Meyers 8494 Albany Road Burkesville, KY 42717

RE: Public Notice - Kentucky Public Service Commission

Docket No.: 2007-00062

Dear Sir or Madam:

Shared Sites, LLC and American Cellular Corporation are making application to the Kentucky Public Service Commission (PSC) for a Certificate of Public Convienence and Necessity to construct and operate a new facility to provide wireless communication services. The facility will include a 300-foot tower with appurtenances attached to a maximum height of 306 feet, and a ground level equipment shelter(s) to be located at 8150 Albany Road, Burkesville, KY 42717. The PSC regulations dictate that all owners of property within 500' of the proposed wireless facility and all owners of property which adjoins the property on which the wireless facility is proposed, are to be notified in writing. In addition, Shared Sites is required to notify the ranking local government official(s). This notice is being sent to you because you own property within a 500' radius of the proposed tower or own property which adjoins the property on which the tower is proposed.

The Kentucky Public Service Commission invites your comments regarding the proposed construction. You also have the right to intervene in this matter. Your initial communication to the PSC must be received by the PSC within 20 days of the date of the Postal cancellation on the envelope this letter was received in. Your comments and request for intervention should be addressed to: Executive Director's Office, Public Service Commission of Kentucky, 211 Sower Boulevard, Post Office Box 615, Frankfort, KY 40602-0615. Please refer to Docket No.: 2007-00062 in your correspondence.

Please feel free to contact David Jantzi at 315-376-3333, if you have any questions.

Sincerely,

David B. Jantzi

Boulevard Properties, LLC

Representing:

EXHIBIT P COPY OF JUDGE EXECUTIVE NOTICE

Monday, April 23, 2007

Honorable Tim Hicks PO Box 826 Burkesville, KY 42717

RE: Public Notice – Kentucky Public Service Commission

Docket No.: 2007-00062

Dear Sir or Madam:

Shared Sites, LLC and American Cellular Corporation are making application to the Kentucky Public Service Commission (PSC) for a Certificate of Public Convienence and Necessity to construct and operate a new facility to provide wireless communication services. The facility will include a 300-foot tower with appurtenances attached to a maximum height of 306 feet, and a ground level equipment shelter(s) to be located at 8150 Albany Road, Burkesville, KY 42717. The PSC regulations dictate that all owners of property within 500' of the proposed wireless facility and all owners of property which adjoins the property on which the wireless facility is proposed, are to be notified in writing. In addition, Shared Sites is required to notify the ranking local government official(s). This notice is being sent to you because you are the Judge Executive in Cumberland County.

The Kentucky Public Service Commission invites your comments regarding the proposed construction. You also have the right to intervene in this matter. Your initial communication to the PSC must be received by the PSC within 20 days of the date of the Postal cancellation on the envelope this letter was received in. Your comments and request for intervention should be addressed to: Executive Director's Office, Public Service Commission of Kentucky, 211 Sower Boulevard, Post Office Box 615, Frankfort, KY 40602-0615. Please refer to Docket No.: 2007-00062 in your correspondence.

Please feel free to contact David Jantzi at 315-376-3333, if you have any questions.

Sincerely,

David B. Jantzi

Boulevard Properties, LLC

Representing:

EXHIBIT Q COPY OF POSTING NOTICES

U4/ 44/ 4001 U3-71 007072

GREEN GROVE

PUBLIC NOTICE

Shared Sites, LLC proposes to construct a telecommunications tower at 8150 Albany Rd, Burkesville, KY 42717. If you have any questions, please contact David Jantzi (Shared Sites representative) at 315-376-3333 or the Public Service Commission of Kentucky at 502-564-3940 and reference Docket# 2007-0062.

SHARED SITES WV, LLC PROPOSES TO CONSTRUCT A TELECOMMUNICATIONS TOWER NEAR THIS SITE

IF YOU HAVE QUESTIONS PLEASE CONTACT

David Jantzi (Shared Sites Representative) Executive Director, Pt 1390 Chain Bridge Rd. #40, McLean, VA 22101 OR 211 Sower Boulevard 315-523-6258 PO Box 615, Frankfor


Executive Director, Public Service Commission 211 Sower Boulevard PO Box 615, Frankfort, KY 40602 Docket# 2007-00059


SHARED SITES WV, LLC PROPOSES TO CONSTRUCT A TELECOMMUNICATIONS TOWER ON THIS SITE

IF YOU HAVE QUESTIONS PLEASE CONTACT

David Jantzi (Shared Sites Representative) 1390 Chain Bridge Rd. #40, McLean, VA 22101 315-523-6258

OR 211 Sower Boulevard
PO Box 615, Frankfort, KY 40602
Docket# 2007-00059





u.			

EXHIBIT R RADIO FREQUENCY DESIGN SEARCH AREA

RF SEARCH AREA

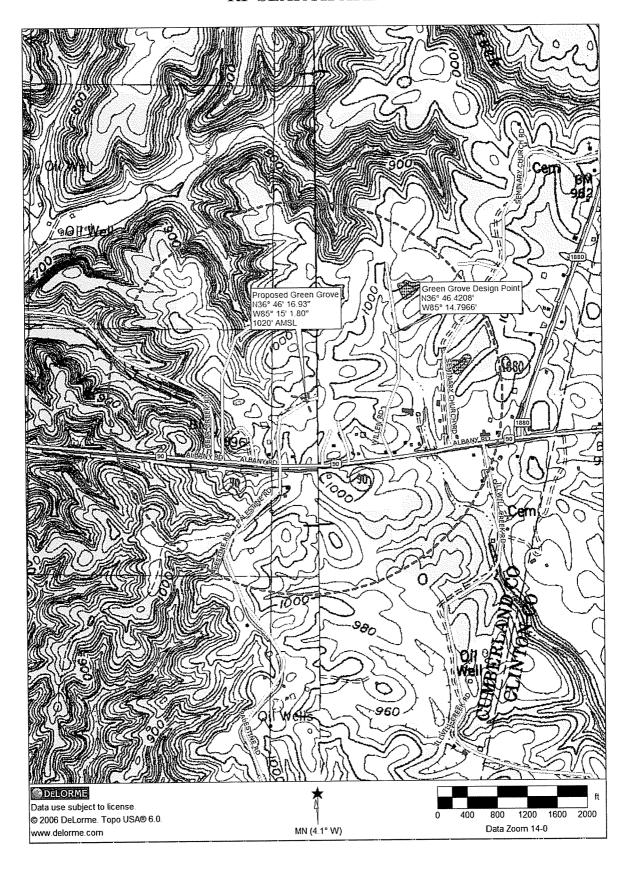
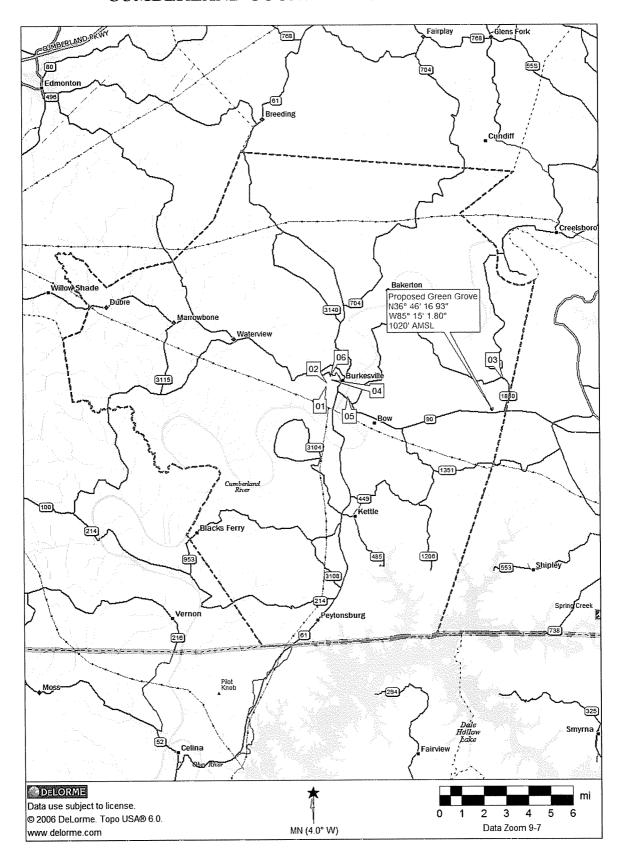


EXHIBIT S TOWER MAP FOR SUBJECT COUNTY

CUMBERLAND COUNTY EXISTING TOWERS



	Registration		File		Latitude	Structure	Overall Height Overall He	Overall He
	Nimher	Status	Number	Owner Name	Longitude	City/State	(feet AGL)	(meters A
,	1040490	Constructed	A0047689	BLUEGRASS CELLULAR, INC.	36-47-11.0N	BURKESVILLE, KY	314.976	96
l.					085-23-02.0W			
2	1042229	Constructed	A0515052	Global Tower, LLC	36-47-19.0N	BURKESVILLE, KY 298.8991	298,8991	91.1
					085-23-00.0W			
3	1044802	Constructed	A0052854	KENTUCKY, COMMONWEALTH OF DBA = KY	36-47-26.0N	BURKESVILLE, KY	278.885	85
L				EMERGENCY WARNING SYSTEM KEWS	085-14-28.0W			
4	1046918	Constructed	A0055210	WKYR INC	36-47-26.0N	BURKESVILLE, KY	190.298	58
					085-22-47.0W			
.5	1046919	Constructed	A0055211	WKYR INC	36-46-47.0N	BURKESVILLE, KY 194.8914	194.8914	59.4
ı					085-22-00.0W			
9	1214215	Constructed	A0196228	Mediacom Southeast LLC	36-47-35.2N	Burkesville, KY, KY 245.7469	245.7469	74.9
					085-22-49.8W			
7							0	