COMMONWEALTH OF KENTUCKY

BEFORE THE PUBLIC SERVICE COMMISSION

RECEIVED

MAR 10 2016

PUBLIC SERVICE COMMISSION

In the matter of:

THE APPLICATION OF EAST KENTUCKY NETWORK)
LIMITED LIABILITY COMPANY FOR THE ISSUANCE)
OF A CERTIFICATE OF PUBLIC CONVENIENCE AND) CASE NO. 2016-00087
NECESSITY TO CONSTRUCT A TOWER IN MAGOFFIN)
COUNTY, KENTUCKY.)

East Kentucky Network, LLC, d/b/a Appalachian Wireless, was granted authorization to provide cellular service in the KY-9 Cellular Market Area (CMA451) by the Federal Communications Commission (FCC). FCC license is included as Exhibit 1. East Kentucky Network, LLC merger documents were filed with the Commission on February 2, 2001 in Case No. 2001-022. East Kentucky Network, LLC is a Kentucky Limited Liability Company that was organized on June 16, 1998. East Kentucky Network, LLC is in good standing with the state of Kentucky.

In an effort to improve service in Magoffin County, pursuant to KRS 278.020 Subsection 1 and 807 KAR 5:001, East Kentucky Network, LLC is seeking the Commission's approval to construct a 300 foot self-supporting tower on a tract of land located near 13476 S.E. Licking River Road, Salyersville, Magoffin County, Kentucky (37°'38'18.5562"N 82°59'10.7734"W). A map and detailed directions to the site can be found in Exhibit 7.

Exhibit 2 is a list of all Property owners according to the Property Valuation Administrator's record who own property within 500 feet of the proposed Tower and all property owners that own property contiguous to the property upon which construction is proposed in accordance with the Property Valuation Administrator's record.

Pursuant to 807 KAR 5:063 Section 1(1)(1), Section 1(m) and Section 2, all affected property owners according to the Property Valuation Administrator's record who own property within 500 feet of the proposed Tower or contiguous to the property upon which construction is proposed were notified by certified mail return receipt requested of East Kentucky Network, LLC's proposed construction and informed of their right to intervene. They were given the docket number under which this application is filed. Enclosed in Exhibit 2 is a copy of that notification.

Magoffin County has no formal local planning unit. In absence of this unit, the Magoffin County Judge Executive's office was notified by certified mail, return receipt requested of East Kentucky Network, LLC's proposal and informed of their right to intervene. They were given the docket number under which this application is filed. Enclosed in Exhibit 3 is a copy of that notification.

Notice of the location of the proposed construction was published in the The Salyersville Independent, March 3, 2016, edition. Enclosed is a copy of that notice in Exhibit 3. The Salyersville Independent is the newspaper with the largest circulation in Magoffin County.

A geologist was employed to determine soil and rock types and to ascertain the distance to solid bedrock. The geotechnical report is enclosed as Exhibit 4.

A copy of the tower design information is enclosed as Exhibit 5. The proposed tower has been designed by engineers at World Tower and will be constructed under their supervision. Their qualifications are evidenced in Exhibit 5 by the seal and signature of the registered professional engineer responsible for this project.

The tower will be erected by S & S Tower Services of St. Albans, West Virginia. S & S Tower Services has vast experience in the erection of communications towers.

FAA and Kentucky Airport Zoning Commission applications are included as Exhibit 6.

No Federal Communications Commission approval is required prior to construction of this facility. Once service is established from this tower we must immediately notify the Federal Communications Commission of its operation. Prior approval is needed only if the proposed facility increases the size of the cellular geographic service area. This cell site will not expand the cellular geographic service area.

East Kentucky Network, LLC will finance the subject Construction with earned surplus in its General Fund.

Estimated Cost of Construction \$ 350,000.00 Annual Operation Expense of Tower \$ 12,500.00

Two notice signs meeting the requirements prescribed by 807 KAR 5:063, Section 1(2), measuring at least two (2) feet in height and four (4) feet in width and containing all required language in letters of required height, have been posted, one at a visible location on the proposed site and one on the nearest public road. The two signs were posted on February 25, 2016, and will remain posted for at least two weeks after filing of this application as specified.

Enclosed in Exhibit 8 is a copy of East Kentucky Network, LLC's Memorandum of Lease for the site location along with a lot description.

The proposed construction site is on a very rugged mountaintop some feet from the nearest structure.

Due to the steep hillside surrounding the proposed site, the property in close proximity is unsuitable for any type of development. East Kentucky Network, LLC's operation will not affect the use of nearby land nor its value. No more suitable site exists in the area. A copy of the search area map is enclosed in Exhibit 7. No other tower capable of supporting East Kentucky Network, LLC's load exists in the general area; therefore, there is no opportunity for co-location of our facilities with anyone else.

Enclosed, and filed as Exhibit 9 is a survey of the proposed tower site signed by a Kentucky registered professional engineer.

Exhibit 11 contains a vertical sketch of the tower supplied by James W. Caudill, Kentucky registered professional engineer.

WHEREFORE, Applicant, having met the requirements of KRS 278.020(1), 278.650, 278.665, and all applicable rules and regulations of the PSC, respectfully requests that the PSC accept the foregoing Application for filing and grant a Certificate of Public Convenience and Necessity to construct and operate the proposed tower.

The foregoing document was prepared by Cindy McCarty, Staff Attorney for East Kentucky Network, LLC d/b/a Appalachian Wireless. All related questions or correspondence concerning this filing should be mailed to East Kentucky Network, LLC d/b/a/ Appalachian Wireless, 101 Technology Trail, Ivel, KY 41642.

SUBMITTED BV-

DATE: 3/7/2016

Lynn Haney, Regulatory Compliance Director

APPROVED BY:

WA Sillum

DATE: 3/8/2016

W.A. Gillum, General Manager

ATTORNEY:

Hon. Cindy McCarty, Attorney

DATE: 3/8/2016

CONTACT INFORMATION:

W.A. Gillum, General Manager Phone: (606) 477-2355, Ext. 111 Email: wagillum@ekn.com

Lynn Haney, Regulatory Compliance Director

Phone: (606) 477-2355, Ext. 1007

Email: lhaney@ekn.com

Cindy McCarty, Attorney

Phone: (606) 477-2355, Ext. 1006

Email: cmccarty@ekn.com

Mailing Address:

East Kentucky Network, LLC d/b/a Appalachian Wireless 101 Technology Trail Ivel, KY 41642

1	FCC License
2	Copies of Cell Site Notices to Land Owners
3	Notification of County Judge Executive and Newspaper Advertisement
4	Universal Soil Bearing Analysis
5	Tower Design
6	FAA and KAZC Applications
7	Driving Directions from County Court House and Map to Suitable Scale
8	Memorandum of Lease for Proposed Site with Legal Description
9	Survey of Site Signed/Sealed by Professional Engineer Registered in State of Kentucky
10	Site Survey Map with Property Owners Identified in Accordance with PVA of County
11	Vertical Profile Sketch of Proposed Tower
12	

ULS License

Cellular License - KNKN880 - East Kentucky Network, LLC d/b/a **Appalachian Wireless**

Call Sign

KNKN880

Radio Service

CL - Cellular

Status

Active

Auth Type

Regular

В

Market

Market

Submarket

CMA451 - Kentucky 9 - Elliott

Channel Block

Phase

2

Dates

Grant

08/30/2011

Expiration

10/01/2021

Effective

08/30/2011

Cancellation

Five Year Buildout Date

10/23/1996

Control Points

1

U.S. 23, HAROLD, KY

Licensee

FRN

0001786607

Type

Limited Liability Company

Licensee

East Kentucky Network, LLC d/b/a Appalachian

101 Technology Trail

Ivel, KY 41642

ATTN Gerald Robinette, Manager

P:(606)477-2355

F:(606)874-7551

Contact

Lukas, Nace, Gutierrez & Sachs, LLP

Pamela L Gist Esq 8300 Greensboro Drive McLean, VA 22102

P:(703)584-8665 F:(703)584-8695 E:pgist@fcclaw.com

Ownership and Qualifications

Radio Service

Mobile

Type

Regulatory Status Common Carrier

Interconnected

Yes

Alien Ownership

The Applicant answered "No" to each of the Alien Ownership questions.

Basic Qualifications

The Applicant answered "No" to each of the Basic Qualification questions.

EXHIBIT II: LIST OF PROPERTY OWNERS:

Statement Pursuant to Section 1 (1) (I) 807 KAR 5:063

Section 1 (1)(I) 1. The following is a list of every property owner who according to property valuation administrator's records, owns property within 500 feet of the proposed tower and each have been: notified by certified mail, return receipt requested, of the proposed construction,

Section 1 (1)(I) 2. Every person listed below who, according to the property valuation administrator's records, owns property within 500 feet of the proposed tower has been: Given the Commission docket number under which the application will be processed: and

Section 1 (1)(I) 3. Every person listed below who, according to property valuation administrator's records owns property within 500 feet of the proposed tower has been: Informed of his right to request intervention.

Section 2. If the construction is proposed for an area outside the incorporated boundaries of a city, the application shall state that public notices required by Section 1(1)(L) have been sent to every person who, according to the property valuation administrator, owns property contiguous to the property upon which the construction is proposed

LIST OF PROPERTY OWNERS

Wayne Howard, et al c/o Stephen Howard 13120 S E Licking River Road Salyersville, KY 41465

Jeffrey N. Howard 13476 S E Licking River Road Salyersville, KY 41465

Leck and Tellie Shepherd c/o Mae Arnett 17324 S E Licking River Road Salyersville, KY 41465

Herbert and Loretta Allen c/o Darvin and Alene S. Allen 764 Old Burning Fork Rd Salyersville, KY 41465 Grace Howard c/o Darvin Allen 764 Old Burning Fork Rd Salyersville, KY 41465

Willard and Glenna Joseph RT 77 Box 97 Royalton, KY 41464

Vicky Johnson 13476 S E Licking River Road Salyersville, KY 41465

Phyliss and Earnest Howard General Delivery Royalton, KY 41464 EAST KENTUCKY NETWORK 101 TECHNOLOGY TRAIL IVEL KY 41642 PHONE: (606) 874-7550 FAX: (606) 874-7551



VIA: U.S. CERTIFIED MAIL

PUBLIC NOTICE

March 7, 2016

Wayne Howard, et al c/o Stephen Howard 13120 S E Licking River Road Salyersville, KY 41465

RE: Public Notice-Public Service Commission of Kentucky (Case No. 2016-00087)

East Kentucky Network, LLC d/b/a Appalachian Wireless has applied to the Public Service Commission of Kentucky for a Certificate of Public Convenience and Necessity to construct and operate a new facility to provide cellular telecommunications service in Magoffin County. The facility will include a 300-foot self-supporting tower with attached antennas extending upwards, and an equipment shelter located on a tract of land near 13476 Southeast Licking River Road, Salyersville, Magoffin County, Kentucky. A map showing the location of the proposed new facility is enclosed. This notice is being sent to you because you may own property within a 500' radius of the proposed tower or own property contiguous to the property upon which construction is proposed.

The Commission invites your comments regarding the proposed construction. You also have the right to intervene in this matter. The Commission must receive your initial communication within 20 days of the date of this letter as shown above.

Your comments and request for intervention should be addressed to: Executive Director's Office, Public Service Commission of Kentucky, P.O. Box 615, Frankfort, KY 40602. Please refer to Case No. 2016-00087 in your correspondence.

If you have any questions for East Kentucky Network, LLC, please direct them to my attention at the following address: East Kentucky Network, LLC, 101 Technology Trail, Ivel, KY 41642 or call me at 606-477-2355, Ext. 1007.

Sincerely,

Lynn Haney

Regulatory Compliance Director

Lym Haney

EAST KENTUCKY NETWORK 101 TECHNOLOGY TRAIL IVEL KY 41642 PHONE (606) 874-7550 FAX (606) 874-7551



VIA: U.S. CERTIFIED MAIL

PUBLIC NOTICE

March 7, 2016

Jeffrey N. Howard 13476 S E Licking River Road Salyersville, KY 41465

RE: Public Notice-Public Service Commission of Kentucky (Case No. 2016-00087)

East Kentucky Network, LLC d/b/a Appalachian Wireless has applied to the Public Service Commission of Kentucky for a Certificate of Public Convenience and Necessity to construct and operate a new facility to provide cellular telecommunications service in Magoffin County. The facility will include a 300-foot self-supporting tower with attached antennas extending upwards, and an equipment shelter located on a tract of land near 13476 Southeast Licking River Road, Salyersville, Magoffin County, Kentucky. A map showing the location of the proposed new facility is enclosed. This notice is being sent to you because you may own property within a 500' radius of the proposed tower or own property contiguous to the property upon which construction is proposed.

The Commission invites your comments regarding the proposed construction. You also have the right to intervene in this matter. The Commission must receive your initial communication within 20 days of the date of this letter as shown above.

Your comments and request for intervention should be addressed to: Executive Director's Office, Public Service Commission of Kentucky, P.O. Box 615, Frankfort, KY 40602. Please refer to Case No. 2016-00087 in your correspondence.

If you have any questions for East Kentucky Network, LLC, please direct them to my attention at the following address: East Kentucky Network, LLC, 101 Technology Trail, Ivel, KY 41642 or call me at 606-477-2355, Ext. 1007.

Sincerely,

Lynn Haney

Regulatory Compliance Director

Lym Haney



VIA: U.S. CERTIFIED MAIL

PUBLIC NOTICE

March 7, 2016

Leck and Tellie Shepherd c/o Mae Arnett 17324 S E Licking River Road Salyersville, KY 41465

RE: Public Notice-Public Service Commission of Kentucky (Case No. 2016-00087)

East Kentucky Network, LLC d/b/a Appalachian Wireless has applied to the Public Service Commission of Kentucky for a Certificate of Public Convenience and Necessity to construct and operate a new facility to provide cellular telecommunications service in Magoffin County. The facility will include a 300-foot self-supporting tower with attached antennas extending upwards, and an equipment shelter located on a tract of land near 13476 Southeast Licking River Road, Salyersville, Magoffin County, Kentucky. A map showing the location of the proposed new facility is enclosed. This notice is being sent to you because you may own property within a 500' radius of the proposed tower or own property contiguous to the property upon which construction is proposed.

The Commission invites your comments regarding the proposed construction. You also have the right to intervene in this matter. The Commission must receive your initial communication within 20 days of the date of this letter as shown above.

Your comments and request for intervention should be addressed to: Executive Director's Office, Public Service Commission of Kentucky, P.O. Box 615, Frankfort, KY 40602. Please refer to Case No. 2016-00087 in your correspondence.

If you have any questions for East Kentucky Network, LLC, please direct them to my attention at the following address: East Kentucky Network, LLC, 101 Technology Trail, Ivel, KY 41642 or call me at 606-477-2355, Ext. 1007.

Sincerely,

Lynn Haney

Regulatory Compliance Director

Loyur Haney



VIA: U.S. CERTIFIED MAIL

PUBLIC NOTICE

March 7, 2016

Herbert and Loretta Allen c/o Darvin and Alene S. Allen 764 Old Burning Fork Rd Salyersville, KY 41465

RE: Public Notice-Public Service Commission of Kentucky (Case No. 2016-00087)

East Kentucky Network, LLC d/b/a Appalachian Wireless has applied to the Public Service Commission of Kentucky for a Certificate of Public Convenience and Necessity to construct and operate a new facility to provide cellular telecommunications service in Magoffin County. The facility will include a 300-foot self-supporting tower with attached antennas extending upwards, and an equipment shelter located on a tract of land near 13476 Southeast Licking River Road, Salyersville, Magoffin County, Kentucky. A map showing the location of the proposed new facility is enclosed. This notice is being sent to you because you may own property within a 500' radius of the proposed tower or own property contiguous to the property upon which construction is proposed.

The Commission invites your comments regarding the proposed construction. You also have the right to intervene in this matter. The Commission must receive your initial communication within 20 days of the date of this letter as shown above.

Your comments and request for intervention should be addressed to: Executive Director's Office, Public Service Commission of Kentucky, P.O. Box 615, Frankfort, KY 40602. Please refer to Case No. 2016-00087 in your correspondence.

If you have any questions for East Kentucky Network, LLC, please direct them to my attention at the following address: East Kentucky Network, LLC, 101 Technology Trail, Ivel, KY 41642 or call me at 606-477-2355, Ext. 1007.

Sincerely,

Lynn Haney

Regulatory Compliance Director

Lyu Haney

EAST KENTUCKY NETWORK 101 TECHNOLOGY TRAIL IVEL, KY 41642 PHONE: (606) 874-7550 FAX: (606) 874-7551



VIA: U.S. CERTIFIED MAIL

PUBLIC NOTICE

March 7, 2016

Grace Howard c/o Darvin Allen 764 Old Burning Fork Rd Salyersville, KY 41465

RE: Public Notice-Public Service Commission of Kentucky (Case No. 2016-00087)

East Kentucky Network, LLC d/b/a Appalachian Wireless has applied to the Public Service Commission of Kentucky for a Certificate of Public Convenience and Necessity to construct and operate a new facility to provide cellular telecommunications service in Magoffin County. The facility will include a 300-foot self-supporting tower with attached antennas extending upwards, and an equipment shelter located on a tract of land near 13476 Southeast Licking River Road, Salyersville, Magoffin County, Kentucky. A map showing the location of the proposed new facility is enclosed. This notice is being sent to you because you may own property within a 500' radius of the proposed tower or own property contiguous to the property upon which construction is proposed.

The Commission invites your comments regarding the proposed construction. You also have the right to intervene in this matter. The Commission must receive your initial communication within 20 days of the date of this letter as shown above.

Your comments and request for intervention should be addressed to: Executive Director's Office, Public Service Commission of Kentucky, P.O. Box 615, Frankfort, KY 40602. Please refer to Case No. 2016-00087 in your correspondence.

If you have any questions for East Kentucky Network, LLC, please direct them to my attention at the following address: East Kentucky Network, LLC, 101 Technology Trail, Ivel, KY 41642 or call me at 606-477-2355, Ext. 1007.

Sincerely,

Lynn Haney

Regulatory Compliance Director

Lyen Hancy

EAST KENTUCKY NETWORK 101 TECHNOLOGY TRAIL IVEL KY 41642 PHONE (606) 874-7550 FAX: (606) 874-7551



VIA: U.S. CERTIFIED MAIL

PUBLIC NOTICE

March 7, 2016

Willard and Glenna Joseph RT 77 Box 97 Royalton, KY 41464

RE: Public Notice-Public Service Commission of Kentucky (Case No. 2016-00087)

East Kentucky Network, LLC d/b/a Appalachian Wireless has applied to the Public Service Commission of Kentucky for a Certificate of Public Convenience and Necessity to construct and operate a new facility to provide cellular telecommunications service in Magoffin County. The facility will include a 300-foot self-supporting tower with attached antennas extending upwards, and an equipment shelter located on a tract of land near 13476 Southeast Licking River Road, Salyersville, Magoffin County, Kentucky. A map showing the location of the proposed new facility is enclosed. This notice is being sent to you because you may own property within a 500' radius of the proposed tower or own property contiguous to the property upon which construction is proposed.

The Commission invites your comments regarding the proposed construction. You also have the right to intervene in this matter. The Commission must receive your initial communication within 20 days of the date of this letter as shown above.

Your comments and request for intervention should be addressed to: Executive Director's Office, Public Service Commission of Kentucky, P.O. Box 615, Frankfort, KY 40602. Please refer to Case No. 2016-00087 in your correspondence.

If you have any questions for East Kentucky Network, LLC, please direct them to my attention at the following address: East Kentucky Network, LLC, 101 Technology Trail, Ivel, KY 41642 or call me at 606-477-2355, Ext. 1007.

Sincerely,

Lynn Haney

Regulatory Compliance Director

Lyen Hancy

EAST KENTUCKY NETWORK 101 TECHNOLOGY TRAIL IVEL, KY 41642 PHONE (606) 874-7550 FAX: (606) 874-7551



VIA: <u>U.S. CERTIFIED MAIL</u>

PUBLIC NOTICE

March 7, 2016

Vicky Johnson 13476 S E Licking River Road Salyersville, KY 41465

RE: Public Notice-Public Service Commission of Kentucky (Case No. 2016-00087)

East Kentucky Network, LLC d/b/a Appalachian Wireless has applied to the Public Service Commission of Kentucky for a Certificate of Public Convenience and Necessity to construct and operate a new facility to provide cellular telecommunications service in Magoffin County. The facility will include a 300-foot self-supporting tower with attached antennas extending upwards, and an equipment shelter located on a tract of land near 13476 Southeast Licking River Road, Salyersville, Magoffin County, Kentucky. A map showing the location of the proposed new facility is enclosed. This notice is being sent to you because you may own property within a 500' radius of the proposed tower or own property contiguous to the property upon which construction is proposed.

The Commission invites your comments regarding the proposed construction. You also have the right to intervene in this matter. The Commission must receive your initial communication within 20 days of the date of this letter as shown above.

Your comments and request for intervention should be addressed to: Executive Director's Office, Public Service Commission of Kentucky, P.O. Box 615, Frankfort, KY 40602. Please refer to Case No. 2016-00087 in your correspondence.

If you have any questions for East Kentucky Network, LLC, please direct them to my attention at the following address: East Kentucky Network, LLC, 101 Technology Trail, Ivel, KY 41642 or call me at 606-477-2355, Ext. 1007.

Sincerely,

Lynn Haney

Regulatory Compliance Director



VIA: U.S. CERTIFIED MAIL

PUBLIC NOTICE

March 7, 2016

Phyliss and Earnest Howard General Delivery Royalton, KY 41464

RE: Public Notice-Public Service Commission of Kentucky (Case No. 2016-00087)

East Kentucky Network, LLC d/b/a Appalachian Wireless has applied to the Public Service Commission of Kentucky for a Certificate of Public Convenience and Necessity to construct and operate a new facility to provide cellular telecommunications service in Magoffin County. The facility will include a 300-foot self-supporting tower with attached antennas extending upwards, and an equipment shelter located on a tract of land near 13476 Southeast Licking River Road, Salyersville, Magoffin County, Kentucky. A map showing the location of the proposed new facility is enclosed. This notice is being sent to you because you may own property within a 500' radius of the proposed tower or own property contiguous to the property upon which construction is proposed.

The Commission invites your comments regarding the proposed construction. You also have the right to intervene in this matter. The Commission must receive your initial communication within 20 days of the date of this letter as shown above.

Your comments and request for intervention should be addressed to: Executive Director's Office, Public Service Commission of Kentucky, P.O. Box 615, Frankfort, KY 40602. Please refer to Case No. 2016-00087 in your correspondence.

If you have any questions for East Kentucky Network, LLC, please direct them to my attention at the following address: East Kentucky Network, LLC, 101 Technology Trail, Ivel, KY 41642 or call me at 606-477-2355, Ext. 1007.

Sincerely.

Lynn Haney

Regulatory Compliance Director

Lyu Haney

Appalachian Wireless Location Map



Site Name

Galdia Site

Location

13476 S. E. Licking River Rd. Salyersville

GPS Location

N 37 38 18.5562 W 82 59 10.7734 dba Appalachian Wireless 101 Technology Trail Ivel. KY 41642





To: The Salversville Independent From:

Raina Helton

Attn: Classifieds

Regulatory Compliance Assistant

Email: jo@salversvilleindependent.com

Date:

February 24, 2016

Re:

PUBLIC NOTICE ADVERTISEMENT

Pages:

1

Please place the following Public Notice Advertisement in The Salyersville Independent to be ran on March 3, 2016.

PUBLIC NOTICE:

RE: Public Service Commission of Kentucky (CASE NO. 2016-00087)

Public Notice is hereby given that East Kentucky Network, LLC, dba Appalachian Wireless has applied to the Kentucky Public Service Commission to construct a cellular telecommunications tower on a tract of land located near 13476 Southeast Licking River Road, Salyersville, Magoffin County, Kentucky. The proposed tower will be a 300 foot self-supporting tower with attached antennas. If you would like to respond to this notice, please contact the Executive Director, Public Service Commission, 211 Sower Boulevard, PO Box 615, Frankfort, Kentucky 40602. Please refer to Case No. 2016-00087.

If you have any questions about the placement of the above mentioned notice, please call me at 606-477-2375, ext. 1005.

Thank you,

Raina Helton Regulatory Compliance Assistant

The message above and the information contained in the documents transmitted are confidential and intended only for the person(s) named above. Dissemination, distribution or copying of this communication by anyone other than the person(s) named above is prohibited. If you have received this communication in error, please notify us immediately by telephone and return the original message to us at the address listed above via regular mail. Thank you.



VIA: U.S. CERTIFIED MAIL

March 1, 2016

Charles "Doc" Hardin, Judge Executive P.O. Box 430 Salyersville, KY 41465

RE: Public Notice-Public Service Commission of Kentucky (Case No. 2016-00087)

East Kentucky Network, LLC d/b/a Appalachian Wireless has applied to the Public Service Commission of Kentucky for a Certificate of Public Convenience and Necessity to construct and operate a new facility to provide cellular telecommunications service in Magoffin County. The facility will include a 300-foot self-supporting tower with attached antennas extending upwards, and an equipment shelter located on a tract of land near 13476 Sotheast Licking River Road, Salyersville, Magoffin County, Kentucky. A map showing the location of the proposed new facility is enclosed. This notice is being sent to you because you are the County Judge Executive of Magoffin County.

The Commission invites your comments regarding the proposed construction. You also have the right to intervene in this matter. The Commission must receive your initial communication within 20 days of the date of this letter as shown above.

Your comments and request for intervention should be addressed to: Executive Director's Office, Public Service Commission of Kentucky, P.O. Box 615, Frankfort, KY 40602. Please refer to Case No. 2016-00087 in your correspondence.

If you have any questions for East Kentucky Network, LLC, please direct them to my attention at the following address: East Kentucky Network, LLC, 101 Technology Trail, Ivel, KY 41642 or call me at 606-477-2355, Ext. 1007.

Sincerely,

Lynn Haney

Regulatory Compliance Director

Logue Hanny

Appalachian Wireless Location Map



Site Name

Galdia Site

Location

13476 S. E. Licking River Rd. Salyersville

GPS Location

N 37 38 18.5562 W 82 59 10.7734

WENDELL R. HOLMES, P.G.

424 Pear Street Hazard, KY 41701 February 22, 2016

Galdia Tower Site

Purpose:

A site assessment was conducted for Appalachian Wireless on a tract of land located in Magoffin County near Galdia, Kentucky. The site of the proposed tower is now a reclaimed surface mine. The purpose of this investigation was to determine the depth to bedrock and of what type of rock the bedrock consists.

Site Investigation:

The trenching method was used to determine the type of bedrock material at the proposed tower site. A Kubota excavator was used to determine the bedrock material. The mine fill is over 14.0 feet deep, the maximum reach of the excavator. (See attached page for descriptions of materials encountered.)

The terrain in Magoffin County is moderately to slightly steep. The tower site is located on a ridge approximately four tenths of a mile northeast of KY 7 near Galdia, Kentucky in Magoffin County. The Mine fill formation below the tower site is over 14.00 feet thick based on the information obtained from the site investigation and geological maps of the area.

Conclusions:

The proposed tower site is located on a ridge in the area. The Mine fill on the proposed tower site is part of a reclaimed surface mine. Tests were not conducted to determine the load-bearing strength of the fill. However, it is apparent that the tower will be constructed on the Mine fill formation.

The field work for this site was performed by Wendell R. Holmes, using generally accepted methods in the practice of geological science.

Wendell R. Ho

P2 1078

WENDELL R. HOLMES, P.G.

424 Pear Street Hazard, Ky. 41701 (606)438-7250

Geologist Log

Location: Galdia Tower Site

Unit Thickness	Total depth	Strata	Description
14.00′+	14.00′+	Mine Fill	Sandstone, Shale Fragments and Unconsolidated Soil



1213 Compressor Drive

P.O. Box 508

Mayfield, KY 42066

270-247-3642

FAX: 270-247-0909

E-mail: worldtower@worldtower.com

Web: www.worldtower.com

300' MODEL WSST TOWER FOR: APPALACHIAN WIRELESS SITE: GALDIA MAGOFFIN COUNTY, KY DESIGN PACKAGE



3-7-2016

GENERAL NOTES

- 1. WELDED CONNECTIONS SHALL CONFORM TO THE LATEST REVISION OF THE AMERICAN WELDING SOCIETY AWS. D 1.1.
- 2. TOWER AND ALL FABRICATED ACCESSORIES ARE HOT-DIP GALVANIZED.
- 3. ALL BOLTS SHALL BE GALVANIZED ACCORDING TO THE STANDARD SPECIFICATION FOR ZINC COATING OF IRON AND STEEL HARDWARE ASTM A153.
- 4. LEG STEEL IS 50 KSI MIN YIELD SOLID ROUND OR PIPE AND BRACING STEEL IS 36 KSI MIN YIELD SOLID ROUND OR STRUCTURAL ANGLE.
- 5. ALL STRUCTURAL BOLTS ARE ASTM A325.
- 6. TOWER SHOULD BE INSPECTED IN ACCORDANCE WITH TIA-222-G EVERY 5 YEARS.
- 7. TOWER INSPECTION SHOULD ONLY BE PERFORMED BY EXPERIENCED QUALIFIED PERSONNEL. FOR ASSISTANCE IN PROPER MAINTENANCE OF YOUR TOWER, CALL WORLD TOWER AT 270-247-3642.



R1- SITE CHANGE- LKG 3-4-16

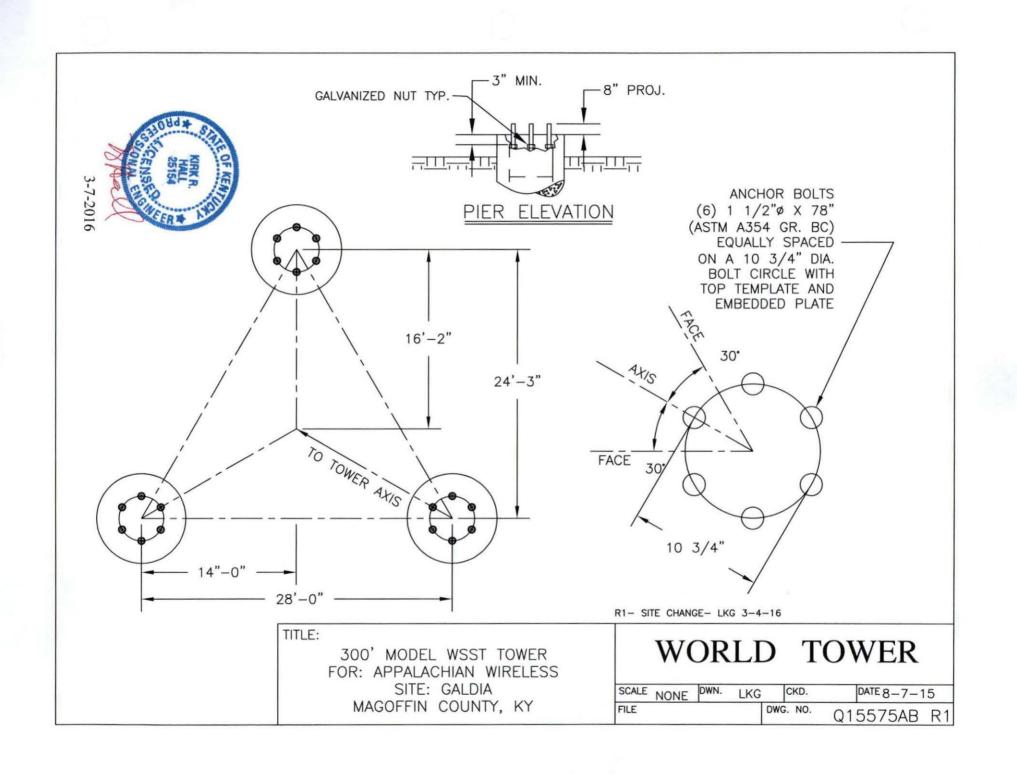
WORLD TOWER

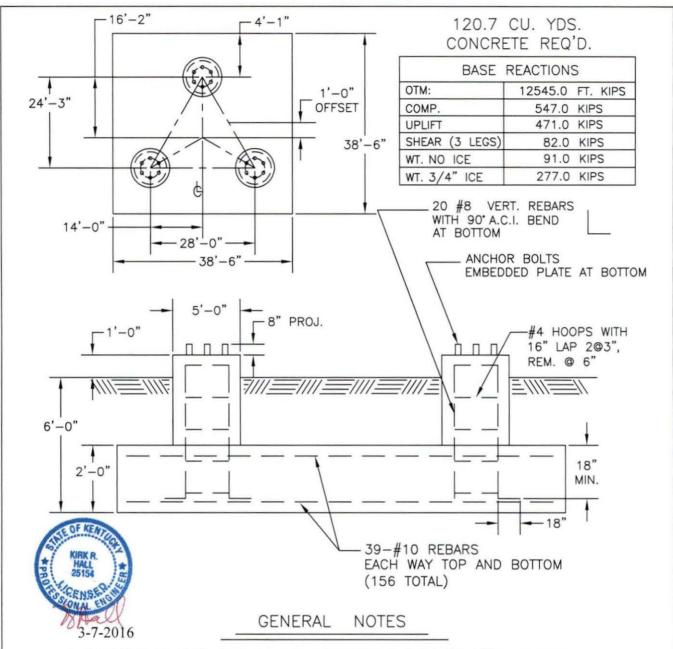
TITLE:

300' MODEL WSST TOWER FOR: APPALACHIAN WIRELESS SITE: GALDIA MAGOFFIN COUNTY, KY

SCALE	DWN. L	KG CKD.	DATE 8-7-15

DWG. NO. Q15575N R1





- CONCRETE TO HAVE 4000 PSI MIN. COMPRESSIVE STRENGTH AFTER 28 DAYS.
 ALL REINFORCMENT STEEL IS DEFORMED AND MEETS THE STRENGTH REQUIRMENTS OF ASTM A615 GRADE 60.

3. EMBEDDED STEEL TO HAVE 3" MIN. CONCRETE COVER.

4. WORLD TOWER COMPANY WAS NOT PROVIDED WITH A SITE SPECIFIC SOILS REPORT FOUNDATIONS DESIGNED FOR NORMAL DRY SOILS CONDITIONS IN ACCORDANCE WITH EIA-G. NO ALLOWANCE WAS MADE FOR SOFT SOILS, PEATS, ORGANICS, WATER, OR ROCK IN THE EXCAVATION(S).

R1- SITE CHANGE- LKG 3-4-16

TITLE:

FOUNDATION DETAIL 300' WSST TOWER FOR: APPALACHIAN WIRELESS

> SITE: GALDIA MAGOFFIN COUNTY, KY

WORLD TOWER

SCALE	NONE	DWN.	LKG	CKD.	DATE 8-7-15
FILE				DWG. NO.	Q15575F R1

Section	şŧ	3 Grade	igonals	Diagonal Grade	Top Girts	Horizontals	Red. Horizontals	Red. Diagonals	Inner Bracing	Face Width (ft)	# Panels @ (ft)			
1										28		54.7	0.0 ft	
115	SR 4 1/2					L4x4x1/4	L3x3x3/16	L3x3x3/16	L3 1/2x3 1/2x1/4	26	4 @ 10	6.5		
***			7			c1/4	4	3/16	1/2×1/4		10	6.9	20.0 ft	
	S		L4x4x1/4			_				24			40.0 ft	
T13	SR 4 1/4					L3 1/2x3				22		6.2		
T12						L3 1/2x3 1/2x1/4						6.9	60.0 ft	
										20			80,0 ft	
111						L3x3x1/4						6,0		
	SR 4		L3 1/2x							18			100,0 ft	
T10			L3 1/2x3 1/2x1/4			L3x3x3/16				16		4.6	120.01	
13	3 3/4				NA	3/16						43	120.0 ft	
										14.5			140.0 ft	
18	SR 3 1/2	A572-50	L3x3x1/4	A36		L2 1/2						3.5		
						L2 1/2x2 1/2x3/16	z	z	Z	13	52 (N	160.0 ft	
11	SR 3 1/4		L3x3x3/16				N.A.	N.A.	N.A.	11.5	52 @ 5	2.8	180.0 H	
18	1/4		3/16			L2x2x3/16						1.7	180.0 ft	
										10		-	200.0 ft	
13	SR 3		٨			L2x2x1/8				80		2.2		
*	SR 2 3/4		7							8.5		1.8	220.0 ft	
	3/4		L1 3/4x1 3/4x3/16							7			240.0 ft	
17	SR 2 1/2		x3/16									1,5		
	SR					N.A.				5.5			260.0 ft	
			L1 3/4x1 3/4x1/8		L1 3/4x1							11		
11.	SR 1 3/4		3/4×1/8		L1 3/4x1 3/4x1/8							0.8	280.0 ft	
	3/4													

DESIGNED APPURTENANCE LOADING

TYPE	ELEVATION	TYPE	ELEVATION
Beacon Lighting	300	Panel 6' x 1' x 6" w/ mnt. pipe*	280
WD13X53 Antenna Mounting Frame	300	(3) RRU	279
WD13X53 Antenna Mounting Frame	300	WD13X53 Antenna Mounting Frame	270
WD13X53 Antenna Mounting Frame	300	WD13X53 Antenna Mounting Frame	270
(2) WPA800102/4CF w/ mt pipe	300	(2) Panel 4' x 6" x 6" w/ mnt. pipe	270
(2) WPA800102/4CF w/ mt pipe	300	(2) Panel 4' x 6" x 6" w/ mnt. pipe	270
(2) WPA800102/4CF w/ mt pipe	300	(2) Panel 4' x 6" x 6" w/ mnt. pipe	270
BXA-70063-6CF w/ mt pipe	300	Panel 6' x 1' x 6" w/ mnt, pipe*	270
BXA-70063-6CF w/ mt pipe	300	Panel 6' x 1' x 6" w/ mnt, pipe*	270
BXA-70063-6CF w/ mt pipe	300	Panel 6' x 1' x 6" w/ mnt. pipe*	270
(3) RRU	299	WD13X53 Antenna Mounting Frame	270
WD13X53 Antenna Mounting Frame	290	(3) RRU	269
WD13X53 Antenna Mounting Frame	290	8 FT DISH	220
WD13X53 Antenna Mounting Frame	290	6' Pipe Side Arm*	200
(2) WPA800102/4CF w/ mt pipe	290	6' Pipe Side Arm*	200
(2) WPA800102/4CF w/ mt pipe	290	6' Pipe Side Arm*	200
(2) WPA800102/4CF w/ mt pipe	290	(2) Omni 13' X 3" Dia.*	200
BXA-70063-6CF w/ mt pipe	290	(2) Omni 13' X 3" Dia.*	200
BXA-70063-6CF w/ mt pipe	290	(2) Omni 13' X 3" Dia.*	200
BXA-70063-6CF w/ mt pipe	290	6 FT DISH	180
(3) RRU	289	6 FT DISH	180
WD13X53 Antenna Mounting Frame	280	(2) Omni 13' X 3" Dia."	150
WD13X53 Antenna Mounting Frame	280	6' Pipe Side Arm*	150
WD13X53 Antenna Mounting Frame	280	6' Pipe Side Arm*	150
(2) Panel 4' x 6" x 6" w/ mnt. pipe	280	(2) Omni 13' X 3" Dia.*	150
(2) Panel 4' x 6" x 6" w/ mnt. pipe	280	6' Pipe Side Arm*	150
(2) Panel 4' x 6" x 6" w/ mnt. pipe	280	(2) Omni 13' X 3" Dia.*	150
Panel 6' x 1' x 6" w/ mnt. pipe*	280	4 FT DISH	140
Panel 6" x 1" x 6" w/ mnt. pipe*	280	4 FT DISH	140

SYMBOL LIST

MARK	SIZE	MARK	SIZE	
A	L2 1/2x2 1/2x3/16			

MATERIAL STRENGTH

GRADE	Fy	Fu	GRADE	Fy	Fu
A572-50	50 ksi	65 ksi	A36	36 ksi	58 ksi

TOWER DESIGN NOTES

Tower is located in Magoffin County, Kentucky.
 Tower designed for Exposure C to the TIA-222-G Standard.
 Tower designed for a 90.00 mph basic wind in accordance with the TIA-222-G Standard.

Tower is also designed for a 30.00 mph basic wind with 0.75 in ice. Ice is considered to increase in thickness with height.

ALL REACTIONS. Deflections are based upon a 60.00 mph wind.

ARE FACTORE6. Tower Structure Class II.

7. Topographic Category 1 with Crest Height of 0.00 ft MAX. CORNERS. TOWER RATING: 98.2%

DOWN: 547 K SHEAR: 51 K

UPLIFT: -471 K SHEAR: 44 K

AXIAL 277 K SHEAR MOMENT 1662 kip-ft 10 K

TORQUE 1 kip-ft 30.00 mph WIND - 0.75 in ICE AXIAL

91 K SHEAR MOMENT 82 K 12545 kip-ft

TORQUE 13 kip-ft REACTIONS - 90.00 mph WIND



3-7-2016

World Tower Company	Job:
1213 Compressor Drive	Proj
Maytield KY 420bb	Clie
Phone: (270) 247-3642	Cod
FAX: www worldtower com	Pati

300' WSST Tower	Job Q15-57	5
Project: Galdia, KY		
Client: Appalachian Wireless	Drawn by: kirk	App'd:
Code: TIA-222-G	Date: 03/04/16	Scale: NTS
Path: C1TowerIPE Runs(2016)Q15-575 Gald	ia annalachian\015,575 eri	Dwg No. E-1



FAA Advisory Circular 70/7460-1L, Obstruction Marking Lighting was published on 12/4/2015, and is effective as of that date. The document may be viewed at http://www.faa.gov

/regulations_policies /advisory_circulars/index.cfm /go/document.information /documentID/1028657

Notice of Proposed Construction or Alteration - Off Airport

Project Name: EAST -000352972-16 Sponsor: East Kentucky Network, LLC

Details for Case: Gapville (Galdia)

Show Project Summary

None

ASN:	2016-ASO-112-OE	Date Accepted: 01/06/2
Status:	Accepted	Date Determined:

Letters: None

Public Comments: None 01/06/2

Project E

Construction / Alteration Information Structure Summary

Notice Of: Construction Structure Type: Tower

Duration: Permanent Structure Name: Gapville

if Temporary: Months: Days: FDC NOTAM:
Work Schedule - Start: 02/15/2016 NOTAM Number:

Work Schedule - End: 02/20/2016 FCC Number:

*For temporary crapes-Does the permanent structure require separate notice to the FAA? Prior ASN:

*For temporary cranes-Does the permanent structure require separate notice to the FAA?

To find out, use the Notice Criteria Tool. If separate notice is required, please ensure it is filed.

If it is not filed, please state the reason in the Description of Proposal.

State Filing: Filed with State

Structure Details

Case Status

Latitude:	37° 38' 18.55" N	Common Fr	requency Ba	ne
Longitude:	82° 59' 10.77" W	Low Freq	High Freq	F
Horizontal Datum:	NAD83	698	806	
		806	824	
Site Elevation (SE):	1327 (nearest foot)	824	849	
Structure Height (AGL):	310 (nearest foot)	851	866	
Current Height (AGL):	(nearest foot)	869	894	
* For notice of alteration or existing provide the current	(896	901	
AGL height of the existing structure.		901	902	
Include details in the Description of Proposal		930	931	
		931	932	
Minimum Operating Height (AGL):	(nearest foot)	932	932.5	
* For aeronautical study of a crane or construction equipment		935	940	
the maximum height should be listed above as the		940	941	
Structure Height (AGL). Additionally, provide the minimum		1850	1910	
operating height to avoid delays if impacts are identified that require negotiation to a reduced height. If the Structure Height		1930	1990	
and minimum operating height are the same enter the same		2305	2310	
value in both fields.		2345	2360	
		1250 125241 2001	100	

Nacelle Height (AGL): (nearest foot) Specific Frequencies
* For Wind Turbines 500ft AGL or greater

Requested Marking/Lighting: Dual-red and medium intensity

	Other:	
Recommended Marking/Lighting:		
Current Marking/Lighting:		N/A Proposed Structure
	Other:	
Nearest City:		Gapville
Nearest State:		Kentucky
Description of Location: On the Project Summary page upload any certified s	survey.	Galdia site, approx. 1.6 mi WNV of Gapville (Magoffin), KY
Description of Proposal:		A new 300' tower with top-mounted antennas (overall height of 310' AGL)

Back to

Previous Search Next Result



KENTUCKY TRANSPORTATION CABINET

TC 56-50 Rev. 07/2010 Page 2 of 2

KENTUCKY AIRPORT ZONING COMMISSION

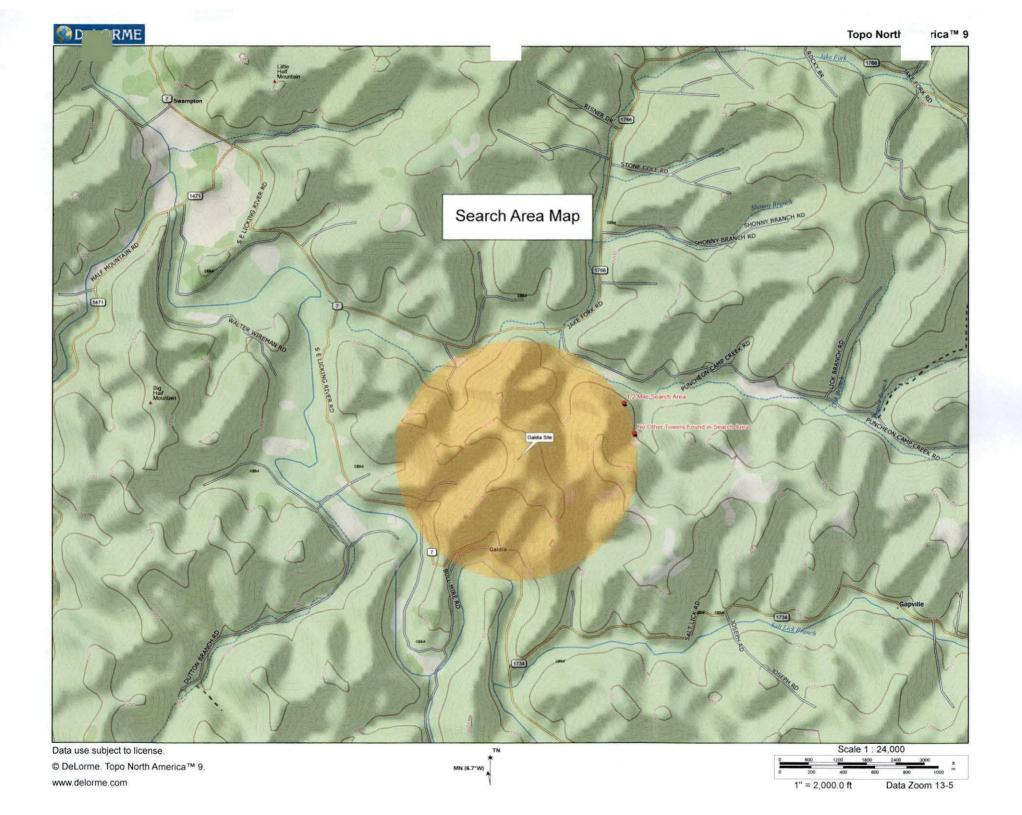
APPLICATION FOR PERMIT TO CONSTRUCT OR ALTER A STRUCTURE

APPLICANT (name)		PHONE	FAX	KY AERONAUTICA	L STUDY #		
East Kentucky Network, LLC o	o LNGS	703-584-8667	703-584-8692				
ADDRESS (street)		CITY		STATE	ZIP		
8300 Greensboro Dr, #1200		McLean		VA	22102		
APPLICANT'S REPRESENTATI	VE (name)	PHONE	FAX				
Ali Kuzehkanani		703-584-8667	703-584-8692				
ADDRESS (street)		CITY		STATE	ZIP		
8300 Greensboro Dr, #1200		McLean		VA	22102		
APPLICATION FOR Nev	PLICATION FOR New Construction Alteration Existing WORK SCHEDULE						
DURATION Permanent	Tem	porary (months	days)	Start 02/15/2016	End 02/20/2016		
TYPE Crane Buil	TYPE Crane Building MARKING/PAINTING/LIGHTING PREFERRED						
Antenna Tower		Red Lights & Paint White- medium intensity White- high intensit			White- high intensity		
Power Line Water T	ank	Dual- red & med	dium intensity white	Dual- red & h	igh intensity white		
Landfill Other		Other					
LATITUDE		LONGITUDE		DATUM NAC	083 NAD27		
37°38′18.55″		82°59′10.77″		Other			
NEAREST KENTUCKY		NEAREST KENTUCK	Y PUBLIC USE OR M	ILITARY AIRPORT	9		
City Gapville County Magoffir	City Gapville County Magoffin Julian Carroll Airport						
SITE ELEVATION (AMSL, feet)		TOTAL STRUCTURE	HEIGHT (AGL, feet)	CURRENT (FAA ae	ronautical study #)		
11327		310			367 B		
VERALL HEIGHT (site elevat	ion plus tot	al structure height,	feet)	PREVIOUS (FAA as	eronautical study #)		
1637							
DISTANCE (from nearest Kentucky public use or Military airport to structure) PREVIOUS (KY aeronautical study #					onautical study #)		
18.4 mi							
DIRECTION (from nearest Kentucky public use or Military airport to structure)							
West							
DESCRIPTION OF LOCATION (Attach USGS 7.5 minute quadrangle map or an airport layout drawing with the precise site							
marked and any certified surv	* E						
Galdia site, approx. 1.6 mi WNW of Gapville (Magoffin), KY							
DESCRIPTION OF PROPOSAL							
A new 300' tower with top-mounted antennas (overall height of 310' AGL)							
FAA Form 7460-1 (Has the "Notice of Construction or Alteration" been filed with the Federal Aviation Administration?)							
No ☐ Yes, when? 01/06/16							
CERTIFICATION (I hereby certify that all the above entries, made by me, are true, complete, and correct to the best of							
my knowledge and belief.)							
PENALITIES (Persons failing to comply with KRS 183.861 to 183.990 and 602 KAR 050 are liable for fines and/or							
imprisonment as set forth in KRS 183.990(3). Noncompliance with FAA regulations may result in further penalties.)							
NAME TITLE		SIGNATURE	111	DATE			
Ali Kuzehkanani Dir o	f Engineerii	ng ////	1-20 Manin	01/06/16			
Chairperson, KAZC							
OMMISSION ACTION		Administrat					
Approved SIGN	ATURE		and a rest of Proceedings of	DATE			
Disapproved							

Driving Directions for Galdia

Starting in front of the Magoffin County Court House at the intersection of highways 460, 40 and 7, take Route 7 (South/460East) .2 miles, turn right on Route 7 (south), go 10.8 miles. Tower access road is on the left (signs will be posted here).

Prepared By: Jack Adkins Appalachian Wireless 606-339-0531



MEMORANDUM OF LEASE

THIS MEMORANDUM OF LEASE is made and entered into on this the Agrandary of Dicember., 2015, with a commencement date of January 19, 2016 by and between and Stephen E. and Pamela Howard, husband and wife of 13120 Southeast Licking River Road, Salyersville, KY 41465 and Jeffrey N. and Shona Howard, husband and wife of 13476 Southeast Licking River Road, Salyersville, KY 41465 and Harrison Tate Avera (minor), by and through Richard Avera, as father and natural guardian of minor child, of 678 E. Todd Rd, Science Hill, KY 42553 and Liela Zellers, single of 140 Warsteiner Way, Suite #302, Melbourne Beach, FL 32951 and Jimmy and Debra S. Reardon, husband and wife of 71 Meadow View Court, Springboro, OH, 45066 and Stephanie Buck, single of 23446 Bolivar, Mission Viejo, CA 92691, hereinafter referred to as "Lessors" and East Kentucky Network, LLC d/b/a Appalachian Wireless, with a mailing address of 101 Technology Trail, Ivel, Kentucky, 41642, hereinafter referred to as "Lessee."

WITNESSETH:

1. Demised Premises: For good and valuable consideration, Lessors do hereby lease to Lessee, and Lessee does hereby lease from Lessors, a portion of that certain tract of real estate located in Magoffin County, Kentucky, and being a portion of the same land conveyed to Lessors by Deed of Conveyance referenced in Deed Book 200, Page 193 and Deed Book 211 Page 404 and Deed Book 211 Page 706 and Deed Book 211 Page 713 and Deed Book 211 Page 397 and Deed Book 211 Page 720, in the Magoffin County Clerk's Office. Said property is more particularly described in the description and plat

attached hereto and made a part hereof as Exhibits A and B, prepared by James W. Caudill, Licensed Professional Land Surveyor (hereinafter referred to as the "Premises").

- 2. Term: The term of the Lease shall be for a period of five (5) years from the commencement date of the Lease Agreement.
- 3. Option to Renew: Lessee shall have the option to renew the Lease for an additional six (6) terms of five (5) years each.
- 4. Binding Effect: All of the terms, conditions, and covenants hereof shall be binding and shall inure to the benefit of the heirs, representatives, successors, and assigns of the parties hereto.
- 5. Purpose: This Memorandum of Lease is prepared solely for the purpose of recordation, and is not intended, nor shall it be deemed, to modify any of the terms and conditions set forth in the Lease, nor to construe any of the rights, duties or responsibilities of Lessors and Lessee thereunder.

This agreement may be executed in counterparts, each of which shall be deemed to be an original, but all of which, taken together, shall constitute one and the same agreement.

In Witness Whereof, Lessors and Lessee have executed this Memorandum of Lease as of the day, month and year first written above.

LESSORS:

Stephen E Howard
Stephen E. Howard

Namele Howard

Pamela Howard

COMMONWEALTH OF KENTUCKY
COUNTY OF May 1946

The foregoing instrument was acknowledged before me on this all day of December , 2015, by Stephen E. and Pamela Howard, Lessors.

Notary Public

Teb 3, 2016 My Commission Expires

Jeffrey N. Howard

Shona Howard

COMMONWEALTH OF KENTUCKY COUNTY OF Majoffin

The foregoing instrument was acknowledged before me on this day of ..., 2015, by Jeffrey N. & Shona Howard, Lessors.

Kaine of Brudley
Notary Public

My Commission Expires Feb 3, 2016

Harrison Tate Avera, minor child By and through Richard Avera, father

Harrison Tate Avera

COMMONWEALTH OF KENTUCKY COUNTY OF Puaski

The foregoing instrument was acknowledged before me on this 11th day of January, 2018, by Richard Avera for Harrison Tate Avera, Lessors.

Notary Public

My Commission Expires 4/22/2017

Lida Zellers

STATE OF	Floride	
COUNTY OF	Brevard	

The foregoing instrument was acknowledged before me on this 26 day of

february, 2016 by Itela Zellers, Lessors.

Teelah Krelselman
Notary Public
State of Florida
MY COMMISSION # FF 928746
Expires: October 19, 2019

Notary Public


My Commission Expires 16/19/19

Debra S. Reardon

Jun	Reana
Jimm Reardon	
Onlana	& Boarden

STATE OF OHIO
COUNTY OF WARREN

The foregoing instrument was acknowledged before me on this 15 day of FEBRUARY, 2016, by Jimmy & Debra S. Reardon, Lessors.




Notary Public

My Commission Expires

Stephanie Buck

/ 1	ſ
STATE OF CALL	torni a
COUNTY OF	Orange

The foregoing instrument was acknowledged before me on this 15 day of Feb , 2015, by Stephanie Buck, Lessors.



Notary Public

My Commission Expires 10/14/18

LESSEE:

EA	ST KENT	UCKY NETWORK, LLC
Ву	WA	Sillem
Its	CEC	/GM

COMMONWEALTH OF KENTUCKY	
COUNTY OF Floud	

The foregoing instrument was acknowledged before me on this day of January, 2016, by W.A. Gillum, CEO/General Manager of East Kentucky Network, LLC, d/b/a Appalachian Wireless.

Notary Public

My Commission Expires Feb 3, 2010

This instrument was prepared by:

William S. Kendrick, Attorney at Law

Penn, Stuart & Eskridge

119 E. Court Street, Ste. 201

Prestonsburg, KY 41653

LOT DESCRIPTION

Property of
Stephen E. Howard and others
1312 S.E. Licking River Rd.
Salyersville, ky 41465
Located off Highway 7 in Magoffin County
December 14, 2015



A portion of the property lying near Galdia on the Licking River in Magoffin County of Kentucky, near Bullmire Branch confluence with the Licking River and near the the top of ridge. Being a part of the same land conveyed by deed from Stephen E. Howard and Pamela Howard, his wife of 13120 S.E. Licking River Toad, Salyersville, Kentucky 41465 and Jeffrey N. Howard and Shona Howard, his wife, of 13484 S.E. Licking River Road, Salyersville, Kentucky 41465, to Wayne C. Howard, of 558 Painters Lick Road, Salyersville, Kentucky 41465; Karen Sue Howard, 13061 S.E. Licking River Road, Salyersville, Kentucky 41465; Albert K. Howard, of 353 Will May Branch, Salyersville, Kentucky 41465; Vicky H. Hohnson, of 402 Hollyhock Hills Way, White Pine, Tennessee 37890; Stephen E. Howard, of 13120 S.E. Licking River Road, Salyersville, Kentucky 41465; Marsha Hart, of 137 Oakmont Drive, Nichholasville, Kentucky 40356, Damon Howard, of Route 40, Salyersville, Kentucky 41465; and Harrison Tate Avera, by and through Richard Avera, of Somerset, KY by Deed recorded in Deed Book 200 Page 193 of the Magoffin county Court Clerk

Unless stated otherwise, any monument referred to herein as "set iron pin with cap" is a set ½" diameter rebar, at least eighteen (18") in length, with a plastic cap stamped "LS-2259". All bearings stated herein are referred to NAD83, KY single zone of the Kentucky state plane system. This survey preformed by James W. Caudill, LS2259, on December 14, 2015.

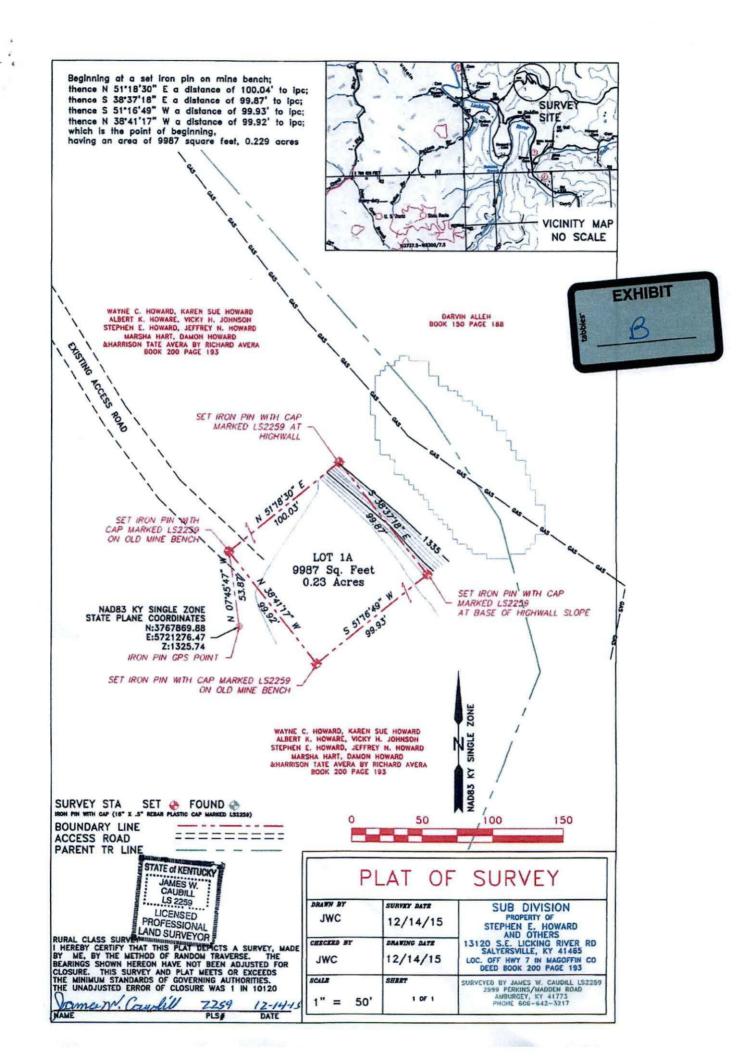
Lot 1A

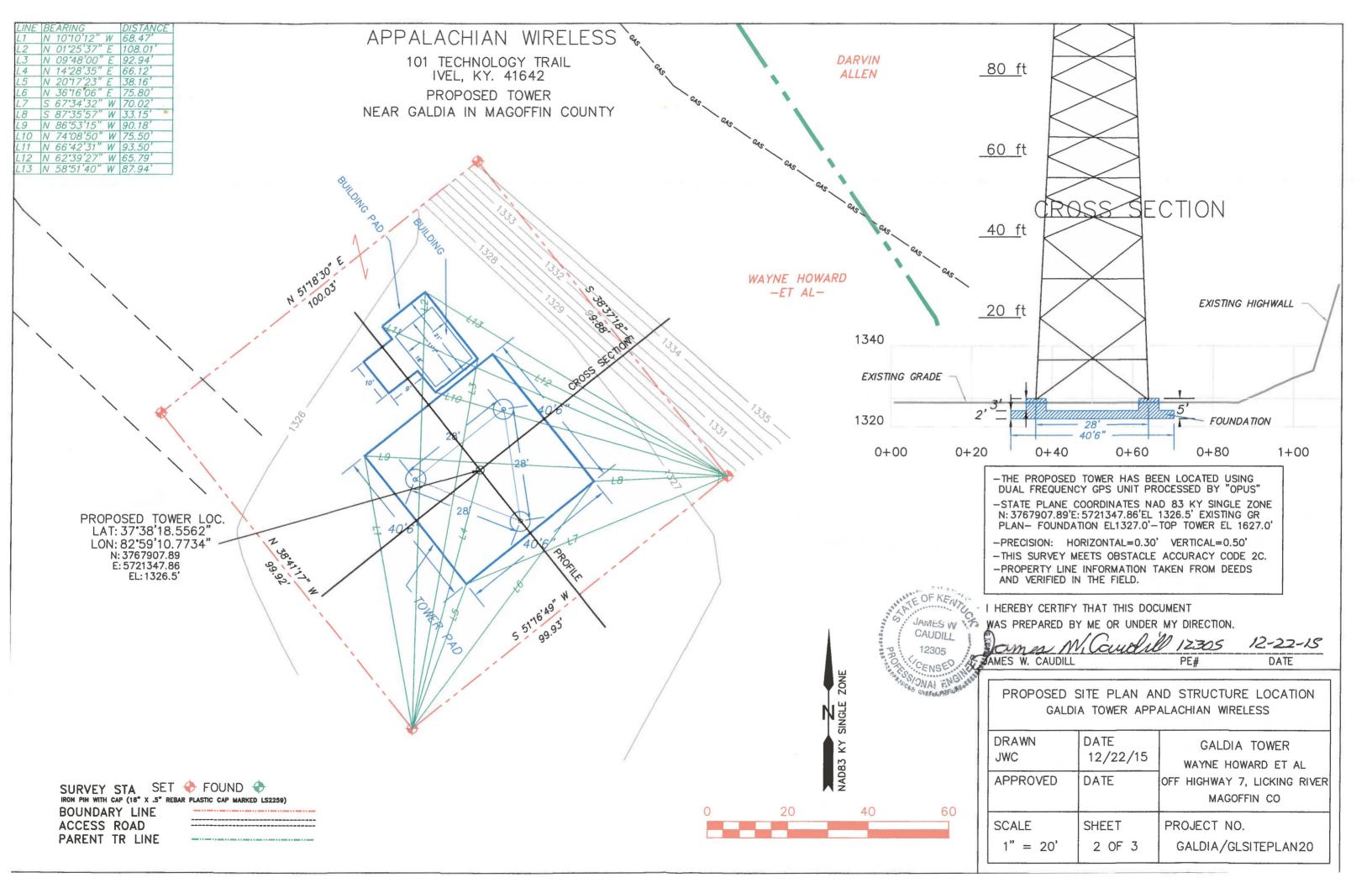
Beginning on a set iron pin with cap marked ls2259 on old strip mine bench at a point North 07 deg 45 min 47 sec West, 53.87 feet from a set iron pin with NAD83, Ky Single Zone State Plane Coordinates of North 3767869.88 feet, East, 5721276.47 feet and Elevation of 1325.74 feet and also being approximately 170 feet Southeast of the ridge and the property line between Stephen E. Howard, et al (Book 200 page 193) and Darvin Allen (Book 150 page 188); thence severing a lot from the property of Stephen E. Howard et al by running North 51 deg 18 min 30 sec East, 100.03 feet to a set iron pin with cap marked ls2259 at the base of the highwall; thence running South 38 deg 37 min 18 sec East, 99.87 feet to a set iron pin with cap marked ls2259 at the base of highwall slope; thence across the bench South 51 deg 16 min 49 sec West, 99.93 feet to a set iron pin with cap marked ls2259 on the mine bench; thence running North 38 deg 41 min 17 sec West, 99.92 feet to the beginning. Containing a calculated area of 9987 sq ft or 0.23 acres.

This survey was performed on December 14, 2015 by James W. Caudill, a Kentucky Licensed Professional Land Surveyor No. 2259.

STATE of KENTUCKY

LICENSED ROFESSIONAL ND SURVEYO James W. Caudill, PLS #2259





Application

CONTAINS

LARGE OR OVERSIZED

MAP(S)

RECEIVED ON: 3/10/16

