RECEIV

COMMONWEALTH OF KENTUCKY BEFORE THE PUBLIC SERVICE COMMISSION

FEB 25 2016

PUBLIC SERVICE COMMISSION

In the matter of:

THE APPLICATION OF EAST KENTUCKY NETWORK,)	
LIMITED LIABILITY COMPANY FOR THE ISSUANCE)	
OF A CERTIFICATE OF PUBLIC CONVENIENCE AND)	CASE NO. 2015-00378
NECESSITY TO CONSTRUCT A TOWER IN BREATHITT)	
COUNTY, KENTUCKY)	

East Kentucky Network, LLC, d/b/a Appalachian Wireless, was granted authorization to provide cellular service in the KY-10 Cellular Market Area (CMA452) by the Federal Communications Commission (FCC). FCC license is included as Exhibit 1. East Kentucky Network, LLC merger documents were filed with the Commission on February 2, 2001 in Case No. 2001-022. East Kentucky Network, LLC is a Kentucky Limited Liability Company that was organized on June 16, 1998. East Kentucky Network, LLC is in good standing with the state of Kentucky.

In an effort to improve service in Breathitt County, East Kentucky Network, LLC, pursuant to KRS 278.020 Subsection 1 and 807 KAR 5:001, is seeking the Commission's approval to construct a 300 foot telecommunications tower on a tract of land located near 12 Racetrack Branch, Saldee, Breathitt County, Kentucky (37°27'03.2218"N 83°22'17.7676"W). A map and detailed directions to the site can be found in Exhibit 7.

Exhibit 2 is a list of all Property owners or residents according to the Property Valuation Administrator's records who reside or own property within 500 feet of the proposed tower and all property owners who own property contiguous to the property upon which construction is proposed in accordance with the records of the Property Valuation Administrator.

Pursuant to 807 KAR 5:063 Section 1(1)(l), Section 1(1)(m), and Section 2, all affected property owners according to the Property Valuation Administrator's record who reside or own

property within 500 feet of the proposed Tower or who own property contiguous to the property upon which construction is proposed were notified by certified mail return receipt requested of East Kentucky Network, LLC's proposed construction and informed of their right to intervene. They were given the docket number under which this application is filed. Enclosed in Exhibit 2 is a copy of that notification.

Breathitt County has no formal local planning unit. In absence of this unit, the Breathitt County Judge Executive's office was notified by certified mail, return receipt requested of East Kentucky Network, LLC's proposal and informed of their right to intervene. They were given the docket number under which this application is filed. Enclosed in Exhibit 3 is a copy of that notification.

Notice of the location of the proposed construction was published in The Jackson Times, February 25, 2016, edition. Enclosed is a copy of that notice in Exhibit 3. The Jackson Times is the newspaper with the largest circulation in Breathitt County.

A geologist was employed to determine soil and rock types and to ascertain the distance to solid bedrock. The geotechnical report is enclosed as Exhibit 4.

A copy of the tower design information is enclosed as Exhibit 5. The proposed tower has been designed by engineers at Allstate Tower Inc. and will be constructed under their supervision. Their qualifications are evidenced in Exhibit 5 by the seal and signature of the registered professional engineer responsible for this project.

The tower will be erected by S & S Tower Services of St. Albans, West Virginia. S & S Tower Services has vast experience in the erection of communications towers.

FAA and Kentucky Airport Zoning Commission approvals are included as Exhibit 6.

No Federal Communications Commission approval is required prior to construction of this facility. Once service is established from this tower we must immediately notify the Federal

Communications Commission of its operation. Prior approval is needed only if the proposed facility increases the size of the cellular geographic service area. This cell site will not expand the cellular geographic service area.

East Kentucky Network, LLC will finance the subject Construction with earned surplus in its General Fund.

Estimated Cost of Construction \$ 350,000.00 Annual Operation Expense of Tower \$ 12,500.00

Two notice signs meeting the requirements prescribed by 807 KAR 5:063, Section 1(2), measuring at least two (2) feet in height and four (4) feet in width and containing all required language in letters of required height, have been posted, one at a visible location on the proposed site and one on the nearest public road. The two signs were posted on February 5, 2016, and will remain posted for at least two weeks after filing of this application as specified.

Enclosed in Exhibit 8 is a copy of East Kentucky Network, LLC's Memorandum of Lease for the site location along with a lot description.

The proposed construction site is on a very rugged mountaintop some feet from the nearest structure.

East Kentucky Network, LLC's operation will not affect the use of nearby land nor its value. No more suitable site exists in the area. A copy of the search area map is enclosed in Exhibit 7. No other tower capable of supporting East Kentucky Network, LLC's load exists in the general area; therefore, there is no opportunity for co-location of our facilities with anyone else.

Enclosed and filed as Exhibit 9 is a survey of the proposed tower site signed by a Kentucky registered professional engineer.

Exhibit 11 contains a vertical sketch of the tower supplied by James W. Caudill, Kentucky registered professional engineer.

WHEREFORE, Applicant, having met the requirements of KRS 278.020(1), 278.650, 278.665 and all applicable rules and regulations of the PSC, respectfully requests that the PSC accept the foregoing Application for filing and grant a Certificate of Public Convenience and Necessity to construct and operate the proposed tower.

The foregoing document was prepared by Cindy D. McCarty, Staff Attorney for East Kentucky Network, LLC d/b/a Appalachian Wireless. All related questions or correspondence concerning this filing should be mailed to East Kentucky Network, LLC d/b/a/ Appalachian Wireless, 101 Technology Trail, Ivel, KY 41642.

SUBMITTED BY:

DATE: 2/18/2016

Lynn Haney, Regulatory Compliance Director

APPROVED BY:

WA Silliam

DATE: 2/18/2-016

W.A. Gillum, General Manager

ATTORNEY:

Hon. Cindy D. McCarty, Attorney

DATE: 2/18/2016

CONTACT INFORMATION:

W.A. Gillum, General Manager Phone: (606) 477-2355, Ext. 111 Email: wagillum@ekn.com

Lynn Haney, Regulatory Compliance Director

Phone: (606) 477-2355, Ext. 1007

Email: lhaney@ekn.com

Cindy D. McCarty, Attorney Phone: (606) 477-2355, Ext. 1006 Email: cmccarty@ekn.com

Mailing Address:

East Kentucky Network, LLC d/b/a Appalachian Wireless 101 Technology Trail Ivel, KY 41642

1	FCC License
2	Copies of Cell Site Notices to Land Owners
3	Notification of County Judge Executive and Newspaper Advertisement
4	Universal Soil Bearing Analysis
5	Tower Design
6	FAA and KAZC Approvals
7	Driving Directions from County Court House and Map to Suitable Scale
8	Memorandum of Lease for Proposed Site with Legal Description
9	Survey of Site Signed/Sealed by Professional Engineer Registered in State of Kentucky
10	Site Survey Map with Property Owners Identified in Accordance with PVA of County
11	Vertical Profile Sketch of Proposed Tower
12	

ULS License

Cellular License - KNKN809 - East Kentucky Network, LLC d/b/a Appalachian Wireless

Call Sign

KNKN809

Radio Service

CL - Cellular

Status

Active

Auth Type

Regular

Market

Market

CMA452 - Kentucky 10 -Powell

Channel Block

Submarket

0

Phase

2

Dates

Grant

08/30/2011

Expiration

10/01/2021

Effective

08/30/2011

Cancellation

Five Year Buildout Date

10/17/1996

Control Points

US Route 23, FLOYD, Harold, KY

P: (606)478-2355

Licensee

FRN

0001786607

Type

Limited Liability Company

Licensee

East Kentucky Network, LLC d/b/a Appalachian

Wireless

101 Technology Trail

Ivel, KY 41642

ATTN Gerald Robinette, Manager

P:(606)477-2355 F:(606)874-7551

Contact

Lukas, Nace, Gutierrez & Sachs, LLP

Pamela L Gist Esq 8300 Greensboro Drive

McLean, VA 22102

P:(703)584-8665 F:(703)584-8695 E:pgist@fcclaw.com

Ownership and Qualifications

Radio Service

Mobile

Type

Regulatory Status Common Carrier Interconnected

Yes

Alien Ownership

The Applicant answered "No" to each of the Alien Ownership questions.

Basic Oualifications

The Applicant answered "No" to each of the Basic Qualification questions.

EXHIBIT II: LIST OF PROPERTY OWNERS:

Statement Pursuant to Section 1 (1) (I) 807 KAR 5:063

Section 1 (1)(I) 1. The following is a list of every property owner who according to property valuation administrator's records, owns property within 500 feet of the proposed tower and each have been: notified by certified mail, return receipt requested, of the proposed construction,

Section 1 (1)(I) 2. Every person listed below who, according to the property valuation administrator's records, owns property within 500 feet of the proposed tower has been: Given the Commission docket number under which the application will be processed: and

Section 1 (1)(I) 3. Every person listed below who, according to property valuation administrator's records owns property within 500 feet of the proposed tower has been: Informed of his right to request intervention.

Section 2. If the construction is proposed for an area outside the incorporated boundaries of a city, the application shall state that public notices required by Section 1(1)(L) have been sent to every person who, according to the property valuation administrator, owns property contiguous to the property upon which the construction is proposed

LIST OF PROPERTY OWNERS

Gerald and Maria Moore 12 Racetrack Branch Saldee, KY 41339

> Ralph Back 1402 Hwy 30 East Jackson, KY 41339

Oscar Jr. and Omeda S. Combs 856 N. Copland Rd. Saldee, KY 41339

> Jackie Costello 6225 Hwy 1110 Jackson, KY 41339

Wendell and Susan Noble 322 Weil Lane Nicholasville, KY 40356

> Benjamin Strong 950 Little Creek Rd. Little, KY 41346

Herbert Barnett Fred R. Combs 705 Hwy 1812 Jackson, KY 41339

Gary and Pamela Roots 117 Bonham Rd. Wyoming, OH 45215

Charles Sr. and Leath Ann Combs 5307 Tangerine Dr. Zephyrhills, FL 33542

> Donnie Combs 70 Race Track Br. Saldee, KY 41369

Carlos Combs 945 Highland Ave. Saldee, KY 41369



PUBLIC NOTICE

February 17, 2016

Gerald and Maria Moore 12 Racetrack Branch Saldee, KY 41339

RE: Public Notice-Public Service Commission of Kentucky (Case No. 2015-00378)

East Kentucky Network, LLC d/b/a Appalachian Wireless has applied to the Public Service Commission of Kentucky for a Certificate of Public Convenience and Necessity to construct and operate a new facility to provide cellular telecommunications service in Breathitt County. The facility will include a 300-foot self-supporting tower with attached antennas extending upwards, and an equipment shelter located on a tract of land near 12 Race Track Branch, Saldee, Breathitt County, Kentucky. A map showing the location of the proposed new facility is enclosed. This notice is being sent to you because you may own property within a 500' radius of the proposed tower or own property contiguous to the property upon which construction is proposed.

The Commission invites your comments regarding the proposed construction. You also have the right to intervene in this matter. The Commission must receive your initial communication within 20 days of the date of this letter as shown above.

Your comments and request for intervention should be addressed to: Executive Director's Office, Public Service Commission of Kentucky, P.O. Box 615, Frankfort, KY 40602. Please refer to Case No. 2015-00378 in your correspondence.

If you have any questions for East Kentucky Network, LLC, please direct them to my attention at the following address: East Kentucky Network, LLC, 101 Technology Trail, Ivel, KY 41642 or call me at 606-477-2355, Ext. 1007.

Sincerely,

Lynn Haney

Regulatory Compliance Director



PUBLIC NOTICE

February 17, 2016

Ralph Back 1402 Hwy 30 East Jackson, KY 41339

RE: Public Notice-Public Service Commission of Kentucky (Case No. 2015-00378)

East Kentucky Network, LLC d/b/a Appalachian Wireless has applied to the Public Service Commission of Kentucky for a Certificate of Public Convenience and Necessity to construct and operate a new facility to provide cellular telecommunications service in Breathitt County. The facility will include a 300-foot self-supporting tower with attached antennas extending upwards, and an equipment shelter located on a tract of land near 12 Race Track Branch, Saldee, Breathitt County, Kentucky. A map showing the location of the proposed new facility is enclosed. This notice is being sent to you because you may own property within a 500' radius of the proposed tower or own property contiguous to the property upon which construction is proposed.

The Commission invites your comments regarding the proposed construction. You also have the right to intervene in this matter. The Commission must receive your initial communication within 20 days of the date of this letter as shown above.

Your comments and request for intervention should be addressed to: Executive Director's Office, Public Service Commission of Kentucky, P.O. Box 615, Frankfort, KY 40602. Please refer to Case No. 2015-00378 in your correspondence.

If you have any questions for East Kentucky Network, LLC, please direct them to my attention at the following address: East Kentucky Network, LLC, 101 Technology Trail, Ivel, KY 41642 or call me at 606-477-2355, Ext. 1007.

Sincerely,

Lynn Haney

Regulatory Compliance Director

Lyun Haney



PUBLIC NOTICE

February 17, 2016

Oscar Jr. and Omeda S. Combs 856 N. Copland Rd. Saldee, KY 41339

RE: Public Notice-Public Service Commission of Kentucky (Case No. 2015-00378)

East Kentucky Network, LLC d/b/a Appalachian Wireless has applied to the Public Service Commission of Kentucky for a Certificate of Public Convenience and Necessity to construct and operate a new facility to provide cellular telecommunications service in Breathitt County. The facility will include a 300-foot self-supporting tower with attached antennas extending upwards, and an equipment shelter located on a tract of land near 12 Race Track Road, Saldee, Breathitt County, Kentucky. A map showing the location of the proposed new facility is enclosed. This notice is being sent to you because you may own property within a 500' radius of the proposed tower or own property contiguous to the property upon which construction is proposed.

The Commission invites your comments regarding the proposed construction. You also have the right to intervene in this matter. The Commission must receive your initial communication within 20 days of the date of this letter as shown above.

Your comments and request for intervention should be addressed to: Executive Director's Office, Public Service Commission of Kentucky, P.O. Box 615, Frankfort, KY 40602. Please refer to Case No. 2015-00378 in your correspondence.

If you have any questions for East Kentucky Network, LLC, please direct them to my attention at the following address: East Kentucky Network, LLC, 101 Technology Trail, Ivel, KY 41642 or call me at 606-477-2355, Ext. 1007.

Sincerely,

Lynn Haney

Regulatory Compliance Director

Lypu Haney



PUBLIC NOTICE

February 17, 2016

Jackie Costello 6225 Hwy 1110 Jackson, KY 41339

RE: Public Notice-Public Service Commission of Kentucky (Case No. 2015-00378)

East Kentucky Network, LLC d/b/a Appalachian Wireless has applied to the Public Service Commission of Kentucky for a Certificate of Public Convenience and Necessity to construct and operate a new facility to provide cellular telecommunications service in Breathitt County. The facility will include a 300-foot self-supporting tower with attached antennas extending upwards, and an equipment shelter located on a tract of land near 12 Race Track Branch, Saldee, Breathitt County, Kentucky. A map showing the location of the proposed new facility is enclosed. This notice is being sent to you because you may own property within a 500' radius of the proposed tower or own property contiguous to the property upon which construction is proposed.

The Commission invites your comments regarding the proposed construction. You also have the right to intervene in this matter. The Commission must receive your initial communication within 20 days of the date of this letter as shown above.

Your comments and request for intervention should be addressed to: Executive Director's Office, Public Service Commission of Kentucky, P.O. Box 615, Frankfort, KY 40602. Please refer to Case No. 2015-00378 in your correspondence.

If you have any questions for East Kentucky Network, LLC, please direct them to my attention at the following address: East Kentucky Network, LLC, 101 Technology Trail, Ivel, KY 41642 or call me at 606-477-2355, Ext. 1007.

Sincerely,

Lynn Haney

Regulatory Compliance Director

Lym Haney



PUBLIC NOTICE

February 17, 2016

Wendell and Susan Noble 322 Weil Lane Nicholasville, KY 40356

RE: Public Notice-Public Service Commission of Kentucky (Case No. 2015-00378)

East Kentucky Network, LLC d/b/a Appalachian Wireless has applied to the Public Service Commission of Kentucky for a Certificate of Public Convenience and Necessity to construct and operate a new facility to provide cellular telecommunications service in Breathitt County. The facility will include a 300-foot self-supporting tower with attached antennas extending upwards, and an equipment shelter located on a tract of land near 12 Race Track Branch, Saldee, Breathitt County, Kentucky. A map showing the location of the proposed new facility is enclosed. This notice is being sent to you because you may own property within a 500' radius of the proposed tower or own property contiguous to the property upon which construction is proposed.

The Commission invites your comments regarding the proposed construction. You also have the right to intervene in this matter. The Commission must receive your initial communication within 20 days of the date of this letter as shown above.

Your comments and request for intervention should be addressed to: Executive Director's Office, Public Service Commission of Kentucky, P.O. Box 615, Frankfort, KY 40602. Please refer to Case No. 2015-00378 in your correspondence.

If you have any questions for East Kentucky Network, LLC, please direct them to my attention at the following address: East Kentucky Network, LLC, 101 Technology Trail, Ivel, KY 41642 or call me at 606-477-2355, Ext. 1007.

Sincerely,

Lynn Haney

Regulatory Compliance Director

Lyen Haney



PUBLIC NOTICE

February 17, 2016

Benjamin Strong 950 Little Creek Rd. Little, KY 41346

RE: Public Notice-Public Service Commission of Kentucky (Case No. 2015-00378)

East Kentucky Network, LLC d/b/a Appalachian Wireless has applied to the Public Service Commission of Kentucky for a Certificate of Public Convenience and Necessity to construct and operate a new facility to provide cellular telecommunications service in Breathitt County. The facility will include a 300-foot self-supporting tower with attached antennas extending upwards, and an equipment shelter located on a tract of land near 12 Race Track Branch, Saldee, Breathitt County, Kentucky. A map showing the location of the proposed new facility is enclosed. This notice is being sent to you because you may own property within a 500' radius of the proposed tower or own property contiguous to the property upon which construction is proposed.

The Commission invites your comments regarding the proposed construction. You also have the right to intervene in this matter. The Commission must receive your initial communication within 20 days of the date of this letter as shown above.

Your comments and request for intervention should be addressed to: Executive Director's Office, Public Service Commission of Kentucky, P.O. Box 615, Frankfort, KY 40602. Please refer to Case No. 2015-00378 in your correspondence.

If you have any questions for East Kentucky Network, LLC, please direct them to my attention at the following address: East Kentucky Network, LLC, 101 Technology Trail, Ivel, KY 41642 or call me at 606-477-2355, Ext. 1007.

Sincerely,

Lynn Haney

Regulatory Compliance Director

Lynn Haney



PUBLIC NOTICE

February 17, 2016

Herbert Barnett Fred R. Combs 705 Hwy 1812 Jackson, KY 41339

RE: Public Notice-Public Service Commission of Kentucky (Case No. 2015-00378)

East Kentucky Network, LLC d/b/a Appalachian Wireless has applied to the Public Service Commission of Kentucky for a Certificate of Public Convenience and Necessity to construct and operate a new facility to provide cellular telecommunications service in Breathitt County. The facility will include a 300-foot self-supporting tower with attached antennas extending upwards, and an equipment shelter located on a tract of land near 12 Race Track Branch, Saldee, Breathitt County, Kentucky. A map showing the location of the proposed new facility is enclosed. This notice is being sent to you because you may own property within a 500' radius of the proposed tower or own property contiguous to the property upon which construction is proposed.

The Commission invites your comments regarding the proposed construction. You also have the right to intervene in this matter. The Commission must receive your initial communication within 20 days of the date of this letter as shown above.

Your comments and request for intervention should be addressed to: Executive Director's Office, Public Service Commission of Kentucky, P.O. Box 615, Frankfort, KY 40602. Please refer to Case No. 2015-00378 in your correspondence.

If you have any questions for East Kentucky Network, LLC, please direct them to my attention at the following address: East Kentucky Network, LLC, 101 Technology Trail, Ivel, KY 41642 or call me at 606-477-2355, Ext. 1007.

Sincerely,

Lynn Haney

Regulatory Compliance Director

Lyun Haney

EAST KENTUCKY NETWORK 101 TECHNOLOGY TRAIL IVEL KY 41642 PHONE (606) 874-7550 FASO (AV) 874-7551



VIA: U.S. CERTIFIED MAIL

PUBLIC NOTICE

February 17, 2016

Gary and Pamela Roots 117 Bonham Rd. Wyoming, OH 45215

RE: Public Notice-Public Service Commission of Kentucky (Case No. 2015-00378)

East Kentucky Network, LLC d/b/a Appalachian Wireless has applied to the Public Service Commission of Kentucky for a Certificate of Public Convenience and Necessity to construct and operate a new facility to provide cellular telecommunications service in Breathitt County. The facility will include a 300-foot self-supporting tower with attached antennas extending upwards, and an equipment shelter located on a tract of land near 12 Race Track Branch, Saldee, Breathitt County, Kentucky. A map showing the location of the proposed new facility is enclosed. This notice is being sent to you because you may own property within a 500' radius of the proposed tower or own property contiguous to the property upon which construction is proposed.

The Commission invites your comments regarding the proposed construction. You also have the right to intervene in this matter. The Commission must receive your initial communication within 20 days of the date of this letter as shown above.

Your comments and request for intervention should be addressed to: Executive Director's Office, Public Service Commission of Kentucky, P.O. Box 615, Frankfort, KY 40602. Please refer to Case No. 2015-00378 in your correspondence.

If you have any questions for East Kentucky Network, LLC, please direct them to my attention at the following address: East Kentucky Network, LLC, 101 Technology Trail, Ivel, KY 41642 or call me at 606-477-2355, Ext. 1007.

Sincerely,

Lynn Haney

Regulatory Compliance Director

Sym Haney

EAST KENTUCKY NETWORK 101 TECHNOLOGY TRAIL IVEL, KY 41542 PHONE, (606) 874-7550 FAY "N) 874-7551



VIA: U.S. CERTIFIED MAIL

PUBLIC NOTICE

February 17, 2016

Charles Sr. and Leath Ann Combs 5307 Tangerine Dr. Zephyrhills, FL 33542

RE: Public Notice-Public Service Commission of Kentucky (Case No. 2015-00378)

East Kentucky Network, LLC d/b/a Appalachian Wireless has applied to the Public Service Commission of Kentucky for a Certificate of Public Convenience and Necessity to construct and operate a new facility to provide cellular telecommunications service in Breathitt County. The facility will include a 300-foot self-supporting tower with attached antennas extending upwards, and an equipment shelter located on a tract of land near 12 Race Track Branch, Saldee, Breathitt County, Kentucky. A map showing the location of the proposed new facility is enclosed. This notice is being sent to you because you may own property within a 500' radius of the proposed tower or own property contiguous to the property upon which construction is proposed.

The Commission invites your comments regarding the proposed construction. You also have the right to intervene in this matter. The Commission must receive your initial communication within 20 days of the date of this letter as shown above.

Your comments and request for intervention should be addressed to: Executive Director's Office, Public Service Commission of Kentucky, P.O. Box 615, Frankfort, KY 40602. Please refer to Case No. 2015-00378 in your correspondence.

If you have any questions for East Kentucky Network, LLC, please direct them to my attention at the following address: East Kentucky Network, LLC, 101 Technology Trail, Ivel, KY 41642 or call me at 606-477-2355, Ext. 1007.

Sincerely,

Lynn Haney

Regulatory Compliance Director

Lyn Haney

EAST KENTUCKY NETWORK 101 TECHNOLOGY TRAIL IVEL, KY 41642 PHONE [606] 874-7550 FAST MIST 874-7551



VIA: U.S. CERTIFIED MAIL

PUBLIC NOTICE

February 17, 2016

Donnie Combs 70 Race Track Br. Saldee, KY 41369

RE: Public Notice-Public Service Commission of Kentucky (Case No. 2015-00378)

East Kentucky Network, LLC d/b/a Appalachian Wireless has applied to the Public Service Commission of Kentucky for a Certificate of Public Convenience and Necessity to construct and operate a new facility to provide cellular telecommunications service in Breathitt County. The facility will include a 300-foot self-supporting tower with attached antennas extending upwards, and an equipment shelter located on a tract of land near 12 Race Track Branch, Saldee, Breathitt County, Kentucky. A map showing the location of the proposed new facility is enclosed. This notice is being sent to you because you may own property within a 500' radius of the proposed tower or own property contiguous to the property upon which construction is proposed.

The Commission invites your comments regarding the proposed construction. You also have the right to intervene in this matter. The Commission must receive your initial communication within 20 days of the date of this letter as shown above.

Your comments and request for intervention should be addressed to: Executive Director's Office, Public Service Commission of Kentucky, P.O. Box 615, Frankfort, KY 40602. Please refer to Case No. 2015-00378 in your correspondence.

If you have any questions for East Kentucky Network, LLC, please direct them to my attention at the following address: East Kentucky Network, LLC, 101 Technology Trail, Ivel, KY 41642 or call me at 606-477-2355, Ext. 1007.

Sincerely,

Lynn Haney

Regulatory Compliance Director

Lyu Haney

EAST KENTUCKY NETWORK 101 TECHNOLOGY TRAIL IVEL KY 41642 PHONE (406) 874/7550 EAST 10) 874/7551



VIA: U.S. CERTIFIED MAIL

PUBLIC NOTICE

February 17, 2016

Carlos Combs 945 Highland Ave. Saldee, KY 41369

RE: Public Notice-Public Service Commission of Kentucky (Case No. 2015-00378)

East Kentucky Network, LLC d/b/a Appalachian Wireless has applied to the Public Service Commission of Kentucky for a Certificate of Public Convenience and Necessity to construct and operate a new facility to provide cellular telecommunications service in Breathitt County. The facility will include a 300-foot self-supporting tower with attached antennas extending upwards, and an equipment shelter located on a tract of land near 12 Race Track Branch, Saldee, Breathitt County, Kentucky. A map showing the location of the proposed new facility is enclosed. This notice is being sent to you because you may own property within a 500' radius of the proposed tower or own property contiguous to the property upon which construction is proposed.

The Commission invites your comments regarding the proposed construction. You also have the right to intervene in this matter. The Commission must receive your initial communication within 20 days of the date of this letter as shown above.

Your comments and request for intervention should be addressed to: Executive Director's Office, Public Service Commission of Kentucky, P.O. Box 615, Frankfort, KY 40602. Please refer to Case No. 2015-00378 in your correspondence.

If you have any questions for East Kentucky Network, LLC, please direct them to my attention at the following address: East Kentucky Network, LLC, 101 Technology Trail, Ivel, KY 41642 or call me at 606-477-2355, Ext. 1007.

Sincerely,

Lynn Haney

Regulatory Compliance Director

Lyn Haney

Appalachian Wireless Location Map



Site Name

Copeland Site

Location

12 Racetrack Br., Saldee, KY. 41339

GPS Location

N 37 27 03.2218 W 83 22 17.7676 dba Appalachian Wireless 101 Technology Trail Ivel, KY 41642 Phone: 606-477-2355

Fax: 606-791-2225



To: The Jackson Times From: Raina Helton

Attn: Classifieds Regulatory Compliance Assistant

Email: advertising@jacksontimesky.com Date: February 17, 2016

Re: PUBLIC NOTICE ADVERTISEMENT Pages: 1

Please place the following Public Notice Advertisement in The Jackson Times to be ran on February 25, 2016.

PUBLIC NOTICE:

RE: Public Service Commission of Kentucky (CASE NO. 2015-00378)

Public Notice is hereby given that East Kentucky Network, LLC, dba Appalachian Wireless has applied to the Kentucky Public Service Commission to construct a cellular telecommunications tower on a tract of land located near 12 Race Track Branch, Saldee, Breathitt County, Kentucky. The proposed tower will be a 300 foot self-supporting tower with attached antennas. If you would like to respond to this notice, please contact the Executive Director, Public Service Commission, 211 Sower Boulevard, PO Box 615, Frankfort, Kentucky 40602. Please refer to Case No. 2015-00378

If you have any questions about the placement of the above mentioned notice, please call me at 606-477-2375, ext. 1005.

Thank you,

Raina Helton Regulatory Compliance Assistant

The message above and the information contained in the documents transmitted are confidential and intended only for the person(s) named above. Dissemination, distribution or copying of this communication by anyone other than the person(s) named above is prohibited. If you have received this communication in error, please notify us immediately by telephone and return the original message to us at the address listed above via regular mail. Thank you.



February 17, 2016

John Lester Smith, Judge Executive 1137 Main Street Jackson, KY 41339

RE: Public Notice-Public Service Commission of Kentucky (Case No. 2015-00378)

East Kentucky Network, LLC d/b/a Appalachian Wireless has applied to the Public Service Commission of Kentucky for a Certificate of Public Convenience and Necessity to construct and operate a new facility to provide cellular telecommunications service in Breathitt County. The facility will include a 300-foot self-supporting tower with attached antennas extending upwards, and an equipment shelter located on a tract of land near 12 Racetrack Branch, Saldee, Breathitt County, Kentucky. A map showing the location of the proposed new facility is enclosed. This notice is being sent to you because you are the County Judge Executive of Breathitt County.

The Commission invites your comments regarding the proposed construction. You also have the right to intervene in this matter. The Commission must receive your initial communication within 20 days of the date of this letter as shown above.

Your comments and request for intervention should be addressed to: Executive Director's Office, Public Service Commission of Kentucky, P.O. Box 615, Frankfort, KY 40602. Please refer to Case No. 2015-00378 in your correspondence.

If you have any questions for East Kentucky Network, LLC, please direct them to my attention at the following address: East Kentucky Network, LLC, 101 Technology Trail, Ivel, KY 41642 or call me at 606-477-2355, Ext. 1007.

Sincerely,

Lynn Haney

Regulatory Compliance Director

Lym Haney

Appalachian Wireless Location Map



Site Name

Copeland Site

Location

12 Racetrack Br., Saldee, KY. 41339

GPS Location

N 37 27 03.2218 W 83 22 17.7676

WENDELL R. HOLMES, P.G.

424 Pear Street Hazard, KY 41701 January 10, 2016

Copeland Tower Site

Purpose:

A site assessment was conducted for Appalachian Wireless on a tract of land located in Breathitt County near Copeland, Kentucky. The site of the proposed tower is now forestland. The purpose of this investigation was to determine the depth to bedrock and of what type of rock the bedrock consists.

Site Investigation:

The outcrop method was used to determine the type of bedrock material at the proposed tower site. Hand tools were used to determine the bedrock material. It is approximately 3.0 feet to the Sandstone bedrock. (See attached page for descriptions of materials encountered.)

The terrain in Breathitt County is moderately to slightly steep. The tower site is located on a ridge approximately seven tenths of a mile southwest of Copeland, Kentucky in Breathitt County and five tenths of a mile south of the North Fork of the Kentucky River. The Sandstone formation below the tower site is approximately 10.00 feet thick based on the information obtained from the site investigation and geological maps of the area.

Conclusions:

The proposed tower site is located on a ridge in the area. The Sandstone bedrock on the proposed tower site is part of the Breathitt Formation, and is middle Pennsylvanian in age. Tests were not conducted to determine the load-bearing strength of the bedrock. However, it is apparent that the tower will be constructed on the Sandstone bedrock formation.

The field work for this site was performed by Wendell R. Holmes, using generally accepted methods in the practice of geological science.

WENDELL R. HOLMES, P.G.

424 Pear Street Hazard, Ky. 41701 (606)438-7250

Geologist Log

Location: Copeland Tower Site

Unit Thickness	Total depth	Strata	Description
0.50′	0.50′	Soil	Yellow, Brown with plant fragments
2,50′	3.00′	Shale	Soft, Weathered, Gray and Brown
10.00′	13.00	Sandstone	Hard, Gray and Brown

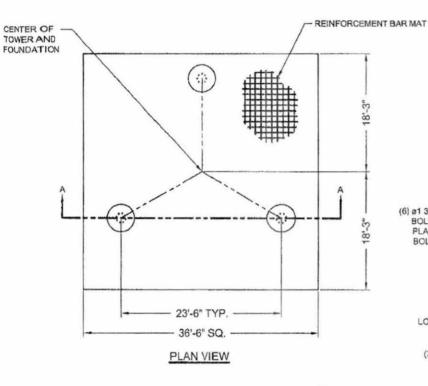
1-20 239 03 03 03 03 03 03 03				T T									
2 2 9 - 00 2 1 10 2 10 10 10 10 10 10 10 10 10 10 10 10 10		NG TOP GIRT	INNER BRACING	RED. HORZ/DIAGS.	HORIZONTALS	DIAGONALS	LEG DIA.	- NOL SIZE	ELEVATION	SECTION			
2867 2867 2867 2867 2867 2867 2867 2868													12/2/20
### ### #### #### #### ##### #########		<u> </u>	2L 2' X 3/16'		The state of the s							M	300
### 1997 1997						THE RESERVE AND ADDRESS OF THE PERSON NAMED IN						M	
2267 - 4-37 - 4 - 44-197 - 5 - 45-197 -	3	-		-		L 3 1/2" x 1/4"		17'-6"	80' - 100'	5		Ø	
### 150 15			-			The state of the s						lŏl .	280"
### 100 PLAN VIEW PLAN VIE		- - : -				THE RESERVE AND ADDRESS OF THE PARTY OF THE						KX	
180 180 - 280 19-07 180 18	-											101	
240 - 8-8* 10							-			-		X	260
13 349-297 60° 26 298 1 198-109 NA	4	•			N/A	L 2" x 1/8"	Ø3 1/4°	81-6"	200' - 220'	11		A-0"	200
180 190	***					THE RESIDENCE OF THE PARTY OF T			-			M	
180 180												Øl.	
200 200 200 200 200 200 200 200		L 1 1/2" x 3/16"		-				-		_		-5'-8"	240
180													22¢
120						TO CAME	OF KEN	ATE.					200
120			LOADING		DESIGN SHOW!	EER *	EATON 15953	P P C					180
DESIGN NOTES: 1 TOWER LEGS ARE CONSTRUCTED OF SOLID ROUN 1 TOWER LEGS ARE CONSTRUCTED OF SOLID ROUN 2 SOLID ROUND 0.75" AND LARGER ASTM A-973 GRAD 3 SOLID ROUND 0.75" AND LARGER ASTM A-973 GRAD 4 ALL ANGLE MATERIAL IS ASTM A-929: 50 KSM MIN. 4 ALL ANGLE MATERIAL IS ASTM A-929: 50 KSM MIN. 5 ALL BRACE AND FLANCE BOLTS ARE A925-5X 6 THIS TOWER IS DESIGNED FOR STEP BOLTS UP ON WITH SAFETY CLIMB DEVICE. 7 (6) of 34" \$ 5" LONG G*1554-GR. 105) ANCHOR ROU. 80 THIS TOWER IS DESIGNED FOR A 90 M.P.H. WIND. 19-0" PLAN VIEW REF. 10 15% "HELIAX FEED LINES 20 TAY HYSRID FEED LINES 3) EWES FEED LINES 3) EWES FEED LINES 3) EWES FEED LINES 40 TOWER DESIGNED TO A 90 M.P.H. WIND. 20 TAY HYSRID FEED LINES 3) EWES FEED LINES 40 TOWER DESIGNED TO EXPOSURE C: STRUCTURE OF THE PROPERTY OF ALLETATE TOWER OF THE PROPERTY OF THE PROPERTY OF THE PROPERTY OF ALLETATE TOWER OF THE PROPERTY OF TH						M. C. T. C.	Cense Onal E	The state of the s					—— 1 60′
DESIGN NOTES: 1) TOWER LEGS ARE CONSTRUCTED OF SOLID ROUN 2) SOLID ROUND 0.75° AND LARGER ASTM A-572 GRAD 3) SOLID ROUND 0.75° AND LARGER ASTM A-572 GRAD 4) ALL ANGLE MATERIAL IS ASTM A-529 (50 KSI MIN. 5) ALL BRACE AND FLANGE BOLTS ARE ASSEX. 6) THIS TOWER IS DESIGNED FOR STEP BOLTS UP ON WITH SAFETY CLIMB DEVICE. 7) (6) 41 3/4" x 5°-8" LONG (F1554-GR.105) ANCHOR BOL WITH SAFETY CLIMB DEVICE. 7) 19'6" HELIAX FEED LINES 1) 19'6" HELIAX FEED LINES 2) 7/4" HYBRID FEED LINES 3) EWISS FEED LINES 40' 20'-6" BASE REACTIONS: (FACTORED) TOTAL SHEAR = 77 KIPS TOLERANCE SHOWS AVAILAL LOAD = 227 KIPS TOLERANCE SHOWS AVAILAL LOAD = 227 KIPS TOLERANCE SHOWS AVAILAL LOAD = 227 KIPS TOLERANCE SHOWS AVAILAC LOAD = 227 KIPS AVAILAC LOAD = 227 KIPS TOLERANCE SHOWS AVAILAC LOAD = 227 KIPS AVAILAC LOAD = 227 KIPS TOLERANCE SHOWS AVAILAC LOAD = 227 KIPS AVAILAC LOAD = 227 KIPS TOLERANCE SHOWS AVAILAC LOAD = 227 KIPS AVAILAC LOAD = 227 KIPS COPLAND, BR						2016	20-	1-		F	/ 1		140′
100 100 100 100 100 100 100 100				NOTES:	DESIGN				(3)	_			120′
### PLAN VIEW PLAN VIEW PLAN VIEW	50 KSI MIN.	A-572 GRADE ; 50 KS STM A-36 GRADE : 36 KSI MIN,	ARGER ASTM A-572 SMALLER IS ASTM A STM A-529 : 50 KSI M	WER LEGS ARE CONSTI DLID ROUND 0,75° AND L DLID ROUND 0,625° AND L ANGLE MATERIAL IS A	1) TC 2) SC 3) SC 4) AL			3	131				100
PLAN VIEW REF: 1) 1% HELIAX FEED LINES 2) 76" HYBRID FEED LINES 3) EW65 FEED LINES 3) EW65 FEED LINES 4) STEP BOLTS APPROX. WEIGHT 53.3 KIPS APPROX. WEIGHT 53.3 KIPS APPROX. WEIGHT 63.3 KIPS APPROX. WEIGHT 63.3 KIPS BASE REACTIONS: (FACTORED) TOTAL SHEAR = 77 KIPS AXIAL LOAD = 227 KIPS TIA/EIA-222-G STANDARD. 9) DEFLECTIONS BASED ON A 60 M.P.H. WIND. TOWER DESIGNED TO EXPOSURE C; STRUCTURE OF TOWER INC. IT IS NOT TO BE REPRODUCED OR COPIED IN ANYWAY WITHOUT PRIOR WRITTEN CONSENT OF ALSTATE TOWER INC. IT IS NOT TO BE REPRODUCED OR COPIED IN ANYWAY WITHOUT PRIOR WRITTEN CONSENT OF ALSTATE TOWER INC. IT IS NOT TO BE REPRODUCED OR COPIED IN ANYWAY WITHOUT PRIOR WRITTEN CONSENT OF ALSTATE TOWER INC. IT IS NOT TO BE REPRODUCED OR COPIED IN ANYWAY WITHOUT PRIOR WRITTEN CONSENT OF ALSTATE TOWER INC. IT IS NOT TO BE REPRODUCED OR COPIED IN ANYWAY WITHOUT PRIOR WRITTEN CONSENT OF ALSTATE TOWER INC. TOWER APPALACHING. ANY ALIGNED BANGES IN 25 ANY	PER LEG.	CHOR BOLTS PER L H. WIND SPEED WIT	DE. 554-GR.105) ANCHOR FOR A 90 M.P.H. WI	TH SAFETY CLIMB DEVIC ø1 3/4" x 5'-6" LONG (F18 IS TOWER IS DESIGNED	7) (6) 8) TH			b			03300 PLAN VIEW	17'.6"	80' -
APPROX. WEIGHT 83,3 KIPS APPROX. WEIGHT 84,0 COSCRIPTION APPROX. WEIGHT BASE REACTIONS: (FACTORED) TOTAL SHEAR = 77 KIPS AXIAL LOAD = 227 KIPS AXIAL LOAD = 227 KIPS APPROX. WEIGHT BASE REACTIONS: (FACTORED) TOTAL SHEAR = 77 KIPS AXIAL LOAD = 227 KIPS AXIAL LOAD = 227 KIPS APPROX. WEIGHT BASE REACTIONS: (FACTORED) TOTAL SHEAR = 77 KIPS AXIAL LOAD = 227 KIPS AXIAL LOAD = 227 KIPS APPROX. WEIGHT BASE REACTIONS: (FACTORED) TOTAL SHEAR = 77 KIPS AXIAL LOAD = 227 KIPS		D.	A 60 M.P.H. WIND.	VEIA-222-G STANDARD, FLECTIONS BASED ON	9) DE						1) 15/8" HELIAX F	19'-0"	—_60' →
BASE REACTIONS:(FACTORED) TOTAL SHEAR = 77 KIPS AXIAL LOAD = 227 KIPS TOTAL SHEAR = 72 KIPS TOTAL SHEAR = 72 KIPS AXIAL LOAD = 227 KIPS TOTAL SHEAR = 72 KIPS	PHONE: (2)	GOWNED '		NATE TOWER INC. IT IS NOT TO BE	IS THE PROPERTY OF ALLS	EMENT: THIS DRAWIN	3 KIPS PRIETARY STAT	63.		NES	(3) EW65 FEED LII	20'-6"	40' <u></u>
BASE REACTIONS:(FACTORED) TOTAL SHEAR = 77 KIPS AXIAL LOAD = 227 KIPS DIMENSIONS ARE IN: TOWER APPALACHI APPALACHI 300' SELF SU 300' SELF SU 2X +3/02/10 ANGLES + 1/2 XI	WWW.ALLSTA	LEG ww	C3	BENT OF ALLSTATE TOWER INC.	HOUT PRIOR WRITTEN CON	OPIED IN ANYWAY WIT	RODUCED OR C	REP					
AXIAL LOAD = 227 KIPS XX - 2020 BOLES - 1165/0 COPLAND, BR	ERVIEW	TOWER OVERVI PALACHIAN WIR SELF SUPPORT	TOW APPALA	INCHES TOLERANCE BANDS:	DIMENSIO	SCRIPTION	/ #: DE					-22-0"	20'
	WIRELES			10	.XX +3/32°		-	-				D A	
UPLIFT / LEG = 551 KIPS COMP. / LEG = 845 KIPS	WIRELES ORT TOW	AND, BREATHIT						_	201	= 551 4	LIDITET ILEC		
COMP. / LEG = 645 KIPS SCALE: DATE: 1/14/2016 57819FT -	WIRELES ORT TOW	AND, BREATHIT			DRAWN B							221 811 1	1

ANTENNA INFORMATION

ELEVATION	ANTENNA	LINE
300,	(6) WPA-800102/4CF	(6) 1 5/8" HEL. + (1) 7/8" HYB.
300'	(3) BXA-70063/6CF	-
300'	(3) ERICSSON - RRUS11	•
290'	(6) WPA-800102/4CF	(6) 1 5/8" HEL. + (1) 7/8" HYB.
290'	(3) BXA-70063/6CF	•
290'	(3) ERICSSON - RRUS11	
280'	(6) WPA-800102/4CF	(6) 1 5/8" HEL. + (1) 7/8" HYB.
280'	(3) BXA-70063/6CF	
280'	(3) ERICSSON - RRUS11	
270'	(6) WPA-800102/4CF	(6) 1 5/8" HEL. + (1) 7/8" HYB.
270'	(3) BXA-70063/6CF	
270'	(3) ERICSSON - RRUS11	·
250'	(2) 8' STD DISH W/ RADOME	(2) EW65
200'	(6) WPA-800102/4CF	(6) 1 5/8" HEL, + (1) 7/8" HYB.
200'	(3) BXA-70063/6CF	
200'	(3) ERICSSON - RRUS11	
190'	(6) WPA-800102/4CF	(6) 1 5/8" HEL. + (1) 7/8" HYB.
190'	(3) BXA-70063/6CF	-
190'	(3) ERICSSON - RRUS11	-
185'	(2) 6' STD DISH W/ RADOME	(2) EW65



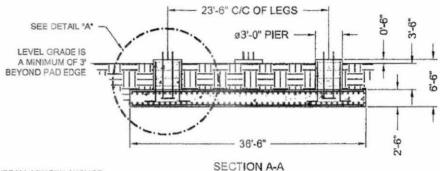
				RTY OF ALISTATE TOWER INC. IT IS NOT TO BE BITTEN CONSENT OF ALISTATE TOWER INC.	ALLSTATE	ALLSTATE TOWER INC. P.O. BOX 25 HEHORRION, KY 42419 PHONE: (270) 830-8512 FAX: (270) 830-8475 W/ALLSTATETOWER.COM
REV#;	DESCRIPTION	DATE	BY.	UNLESS OTHERWISE NOTED DIMENSIONS ARE IN: INCHES TOLERANCE BANDS; X -3/32*/-0 AVGLES 14- 2* XX +3/32*/-0 AVGLES 14- 2* XX +3/32*/-0 AVGLES 14- 2* XX -3/32*/-0 AVGLES 14- 2* XXX -1/18*/-1 HOLES 1- 1/18*/-1	TOWER OVERV APPALACHIAN WIF 300' SELF SUPPORT COPLAND, BREATHIT	RELESS TOWER
SCALE:	NTS			DRAWN BY: J. THOMPSON DATE: 1/14/2016	FRE NAME: 57819FT - A	AA



TOTAL VOLUME OF CONCRETE = 126.5 YD3

FOUNDATION INSTALLATION/DESIGN NOTES:

- THIS FOUNDATION IS DESIGNED TO MEET ALL STANDARDS SET FORTH BY ACI 318: AMERICAN CONCRETE INSTITUTE, BUILDING CODE REQUIREMENTS FOR STRUCTURAL CONCRETE, ANSI/TIA/EIA 222-G: STRUCTURAL STANDARDS FOR STEEL ANTENNA TOWERS AND ANTENNA SUPPORTING STRUCTURES.
- THIS FOUNDATION IS DESIGNED UTILIZING THE GEOTECHNICAL REPORT PERFORMED BY WENDELL R. HOLMES, P.G.; DATED 1-10-16. THE FOUNDATION CONTRACTOR SHALL INSTALL THE FOUNDATIONS IN ACCORDANCE WITH THE RECOMMENDATIONS OF THE GEOTECHNICAL REPORT.
- ALL WORK PERFORMED FROM THESE DRAWINGS SHOULD BE BY QUALIFIED CONTRACTORS EXPERIENCED IN TOWER FOUNDATION CONSTRUCTION.
- ALL FOOTING EXCAVATIONS SHALL BE MANUALLY CLEANED PRIOR TO PLACING CONCRETE. COMPACT THE EXPOSED SOIL SURFACE AND ANY GRANULAR FILL UNDER THE FOUNDATION TO 90% OF THE MODIFIED PROCTOR DENSITY.
- ALL CONCRETE SHALL HAVE A MINIMUM COMPRESSIVE STRENGTH OF 4000 PSI AFTER 28 DAYS. COPIES OF THE CONCRETE CYLINDER TEST REPORTS SHALL BE SENT TO THE RESIDENT ENGINEER / INSPECTOR.
- MINIMUM CONCRETE COVER FOR REINFORCING BARS SHALL BE 3". ALL REINFORCING BARS SHALL BE GRADE 60 REBAR (MIN YIELD = 60 KSI).
- 7. FIELD BENDING OR WELDING OF REINFORCEMENT BARS IS NOT PERMITTED.
- 8. PROVIDE CHAMFERS AT ALL EXPOSED CORNERS OF CONCRETE.
- BACKFILL NEAR AND AROUND THE FOUNDATIONS SHALL BE A WELL GRADED FILL MATERIAL PLACED IN 8" THICK LAYERS THAT HAS BEEN COMPACTED TO 90% OF THE MODIFIED PROCTOR DENSITY PER ASTM D1557.
- 10. SOME DETAIL HAS BEEN PURPOSELY OMITTED TO CLARIFY ILLUSTRATION.



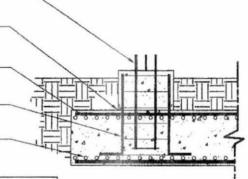
(6) ø1 3/4" X 5'-6" OVERALL LENGTH ANCHOR BOLTS (F1554-GR105) WI 1" THK BEARING PLATE AT THE BOTTOM OF THE ANCHOR-BOLT CLUSTER (4'-6" MIN. ANCHOR BOLT EMBEDMENT).

USE EPOXY BONDING AGENT WHEN POURED SEPERATELY

(36) #9 HORIZONTAL BARS x 36'-0" LONG EQUALLY SPACED EACH WAY AT -TOP OF MAT. (TOTAL≈72)

(32) #8 VERTICAL BARS w/ 6" HOOK W/ (5) #4 TIES EQ. SPACED.

(72) #9 HORIZONTAL BARS x 36'-0" LONG EQUALLY SPACED EACH WAY AT BOTTOM OF MAT. (TOTAL=144)



REINFORCEMENT BAR SPLICING: 1. ALL LAP SPLICES SHALL CONFORM

- TO ACI 316 REQUIREMENTS.

 2. REFER TO CHART BELOW WHEN REINFORCMENT BAR SPLICING IS NECESSARY.
- REINFORCING LAP SPLICE
 BAR SIZE LENGTH

 3 - 15°
 4 - 17°
 5 - 21°
 6 - 26°
 7 - 30°

KEITH M. A EATON + EATON + EATON SONAL EATON + EATON +

DETAIL "A"

1-20-2016

ALLSTATE FOWER INC.
P.O. BOX 25
HENDERSON, KY 42419
PHONE: (270) 430-4512
PAX: (270) 630-8475
VWW.ALLSTATETOWER.COM

В

PROPRETARY 3TATUREMENT THIS DRAWNING IN THE PROPERTY OF ALLSTATE TOWER HIG. IT IS NOT TO BE REPRODUCED OR COPIED IN ARYWAY WATHOUT PRIOR WISHTER COMERT OF ALLSTATE TOWER HIG.

REV # DESCRIPTION DATE BY UNLESS OTHERWISE NOTED DIMENSIONS ARE IN:

DESCRIPTION DATE BY UNLESS OTHERWISE NOTED DIMENSIONS ARE IN:

TOLERANCE SANDS:

3. X -3.02* /-0 MOILES 1-2* COIL

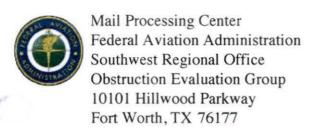
ORAWN BY: J. THOMPSON

FILE NAME:

NTS DATE: 1/14/2015

PAD & PIER FOUNDATION DESIGN APPALACHIAN WIRELESS COPLAND, BREATHITT CO., KY

57819FT - B



Issued Date: 12/03/2015

Ali Kuzehkanani East Kentucky Network, LLC 8300 Greensboro Drive, Suite 1200 McLean, VA 22102

** DETERMINATION OF NO HAZARD TO AIR NAVIGATION **

The Federal Aviation Administration has conducted an aeronautical study under the provisions of 49 U.S.C., Section 44718 and if applicable Title 14 of the Code of Federal Regulations, part 77, concerning:

Structure: Antenna Tower Copland (Little)

Location: Little, KY

Latitude: 37-27-03.22N NAD 83

Longitude: 83-22-17.77W

Heights: 1176 feet site elevation (SE)

310 feet above ground level (AGL) 1486 feet above mean sea level (AMSL)

...is aeronautical study revealed that the structure does not exceed obstruction standards and would not be a hazard to air navigation provided the following condition(s), if any, is(are) met:

As a condition to this Determination, the structure is marked/lighted in accordance with FAA Advisory circular 70/7460-1 K Change 2, Obstruction Marking and Lighting, a med-dual system - Chapters 4,8(M-Dual),&12.

It is required that FAA Form 7460-2, Notice of Actual Construction or Alteration, be e-filed any time the project is abandoned or:

At least 10 days prior to start of construction (7460-2, Part 1)

X Within 5 days after the construction reaches its greatest height (7460-2, Part 2)

This determination expires on 06/03/2017 unless:

- (a) the construction is started (not necessarily completed) and FAA Form 7460-2, Notice of Actual Construction or Alteration, is received by this office.
- (b) extended, revised, or terminated by the issuing office.
- (c) the construction is subject to the licensing authority of the Federal Communications Commission (FCC) and an application for a construction permit has been filed, as required by the FCC, within 6 months of the date of this determination. In such case, the determination expires on the date prescribed by the FCC for completion of construction, or the date the FCC denies the application.

NOTE: REQUEST FOR EXTENSION OF THE EFFECTIVE PERIOD OF THIS DETERMINATION MUST BE E-FILED AT LEAST 15 DAYS PRIOR TO THE EXPIRATION DATE. AFTER RE-EVALUATION OF CURRENT OPERATIONS IN THE AREA OF THE STRUCTURE TO DETERMINE THAT NO SIGNIFICANT AERONAUTICAL CHANGES HAVE OCCURRED, YOUR DETERMINATION MAY BE ELIGIBLE FOR ONE EXTENSION OF THE EFFECTIVE PERIOD.

nis determination is based, in part, on the foregoing description which includes specific coordinates, heights, frequency(ies) and power. Any changes in coordinates, heights, and frequencies or use of greater power will void this determination. Any future construction or alteration, including increase to heights, power, or the addition of other transmitters, requires separate notice to the FAA.

This determination does include temporary construction equipment such as cranes, derricks, etc., which may be used during actual construction of the structure. However, this equipment shall not exceed the overall heights as indicated above. Equipment which has a height greater than the studied structure requires separate notice to the FAA.

This determination concerns the effect of this structure on the safe and efficient use of navigable airspace by aircraft and does not relieve the sponsor of compliance responsibilities relating to any law, ordinance, or regulation of any Federal, State, or local government body.

Any failure or malfunction that lasts more than thirty (30) minutes and affects a top light or flashing obstruction light, regardless of its position, should be reported immediately to (877) 487-6867 so a Notice to Airmen (NOTAM) can be issued. As soon as the normal operation is restored, notify the same number.

A copy of this determination will be forwarded to the Federal Communications Commission (FCC) because the structure is subject to their licensing authority.

ve can be of further assistance, please contact our office at (817) 222-5932. On any future correspondence concerning this matter, please refer to Aeronautical Study Number 2015-ASO-18379-OE.

Signature Control No: 270141709-274135551

(DNE)

Joan Tengowski Technician

Attachment(s) Frequency Data Map(s)

cc: FCC

Frequency Data for ASN 2015-ASO-18379-OE

LOW FREQUENCY	HIGH FREQUENCY	FREQUENCY UNIT	ERP	ERP UNIT
698	806	MHz	1000	W
806		MHz	500	W
	824			
824	849	MHz	500	W
851	866	MHz	500	W
869	894	MHz	500	W
896	901	MHz	500	W
901	902	MHz	7	W
930	931	MHz	3500	W
931	932	MHz	3500	W
932	932.5	MHz	17	dBW
935	940	MHz	1000	W
940	941	MHz	3500	W
1850	1910	MHz	1640	W
1930	1990	MHz	1640	W
2305	2310	MHz	2000	W
2345	2360	MHz	2000	W

TOPO Map for ASN 2015-ASO-18379-OE





KENTUCKY AIRPORT ZONING COMMISSION

STEVEN BESHEAR Governor

90 Airport Road, Bldg 400 Frankfort, KY 40601 www.transportation.ky.gov/aviation 502 564-4480

December 21, 2015

APPROVAL OF APPLICATION

APPLICANT:

East Kentucky Network, LLC. East Kentucky Network, LLC. 8300 Greensboro Drive Suite 1200 McLean, VA 22102

SUBJECT: AS-013-CPF-2015-110

STRUCTURE:

Antenna Tower

LOCATION:

Little, KY

COORDINATES: 37° 27' 3.22" N / 83° 22' 17.76" W

HEIGHT:

310' AGL/1486' AMSL

The Kentucky Airport Zoning Commission has approved your application for a permit to construct 310'AGL/1486'AMSL Antenna Tower near Little, KY 37° 27' 3.22" N / 83° 22' 17.76" W.

This permit is valid for a period of 18 Month(s) from its date of issuance. If construction is not completed within said 18-Month period, this permit shall lapse and be void, and no work shall be performed without the issuance of a new permit.

A copy of the approved application is enclosed for your files.

Medium Dual Obstruction Lighting is required in accordance with 602 KAR 50:100.

John Houlihan Administrator





KENTUCKY AIRPORT ZONING COMMISSION

STEVEN BESHEAR Governor 90 Airport Road, Bldg 400 Frankfort, KY 40601 www.transportation.ky.gov/aviation 502 564-4480

CONSTRUCTION/ALTERATION STATUS REPORT

December 21, 2015

AERONAUTICIAL STUDY NUMBER: AS-013-CPF-2015-110

East Kentucky Network, LLC. East Kentucky Network, LLC. 8300 Greensboro Drive Suite 1200 McLean, VA 22102

This concerns the permit which was issued to you by the Kentucky Airport Zoning Commission on December 21, 2015. This permit is valid for a period of 18 Month(s) from its date of issuance. If construction is not completed within the said 18-Month period, this permit shall lapse and be void, and no work shall be performed without the issuance of a new permit. When appropriate, please indicate the status of the project in the place below and return this letter to John Houlihan, Administrator, Kentucky Airport Zoning Commission, 90 Airport Road, Bldg 400, Frankfort, KY, 40601. 502 564-4480.

STRUCTURE: Antenna Tower LOCATION: Little, KY

SIGNATURE/TITLE

COORDINATES: 37° 27' 3.22" N / 83° 22' 17.76" W

1. The project () is abandoned. () is not abandoned.

HEIGHT: 310' AGL /1486'AMSL

CONSTRUCTION/ALTERATION STATUS

tructure reached its greatest height of	
ft. AMSL on	(date).
Date construction was completed.	
Type of obstruction marking/painting.	
Type of obstruction lighting.	
As built coordinates.	
Miscellaneous Information.	
DATE	





KENTUCKY TRANSPORTATION CABINET

TC 56-50 Rev. 07/2010 Page 2 of 2

KENTUCKY AIRPORT ZONING COMMISSION

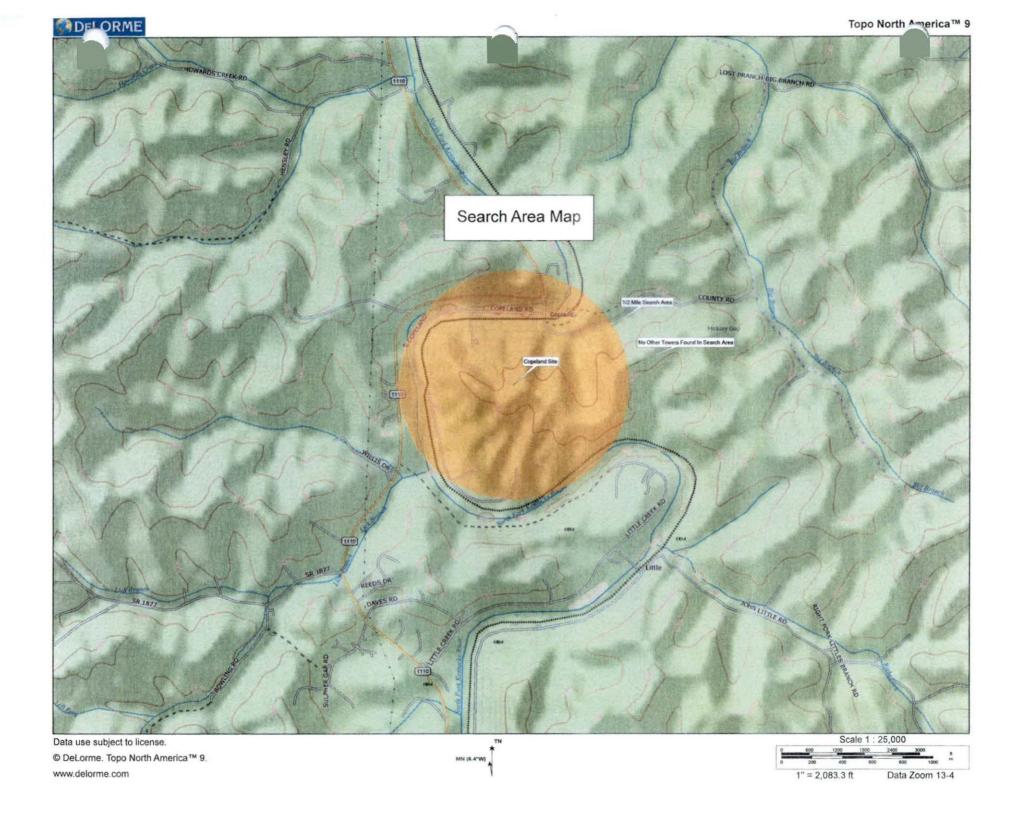
APPLICATION FOR PERMIT TO CONSTRUCT OR ALTER A STRUCTURE

processing the second s	The second secon	7 C	principal and the second second	THE RESERVE OF THE PERSON NAMED IN	
APPLICANT (name)	The state of the s			L STUDY#	
East Kentucky Network, LLC c/o LNGS	703-584-8667 703-584-8692		STATE		
ADDRESS (street)	CITY	Experience Control		ZIP	
8300 Greensboro Dr, #1200	McLean		VA	22102	
APPLICANT'S REPRESENTATIVE (name)		FAX			
Ali Kuzehkanani	703-584-8667	703-584-8692			
ADDRESS (street)	CITY		STATE	ZIP	
8300 Greensboro Dr, #1200	McLean		VA	22102	
APPLICATION FOR New Construc	tion Alteration	Existing	WORK SCHEDULE		
DURATION Permanent Tem	porary (months	days)	Start 12/05/15 En	d 12/10/15	
TYPE Crane Building	MARKING/PAINTIN	IG/LIGHTING PREFE	RRED		
Antenna Tower	Red Lights & Pa	int White- med	ium intensity	White-high intensity	
Power Line Water Tank	Dual- red & med	dium intensity white	Dual- red & l	high intensity white	
Landfill Other	Other				
LATITUDE	LONGITUDE		DATUM NA	D83 NAD27	
37°27′03.22″	83°22′17.76″		Other	330	
NEAREST KENTUCKY	NEAREST KENTUCK	Y PUBLIC USE OR M	ILITARY AIRPORT		
City Little County Breathitt	Wendell H Ford Air	port			
SITE ELEVATION (AMSL, feet)		HEIGHT (AGL, feet)	CURRENT (FAA as	eronautical study #)	
176	310		•		
VERALL HEIGHT (site elevation plus to	tal structure height,	feet)	PREVIOUS (FAA a	eronautical study #)	
1486		•			
DISTANCE (from nearest Kentucky publi	ic use or Military air	port to structure)	PREVIOUS (KY ae	ronautical study #)	
7.5 mi		**	,		
DIRECTION (from nearest Kentucky pub	lic use or Military air	rport to structure)			
SE		•			
DESCRIPTION OF LOCATION (Attach US	GS 7.5 minute quad	rangle map or an air	port layout drawing	g with the precise sit	
marked and any certified survey.)	The second section of the second seco		38		
Copland site, approx. 0.9 mi NNW of Lit	ttle (Breathitt), KY				
DESCRIPTION OF PROPOSAL					
A new 300' tower with top-mounted ar	ntennas (overall heig	ht of 310' AGL)			
FAA Form 7460-1 (Has the "Notice of C	onstruction or Altero	ition" been filed with	the Federal Aviation	on Administration?	
☐ No ☐ Yes, when? 10/27/15					
CERTIFICATION (I hereby certify that all	I the above entries, r	nade by me, are true	c. complete, and co	rrect to the best of	
my knowledge and belief.)			,		
PENALITIES (Persons failing to comply with KRS 183.861 to 183.990 and 602 KAR 050 are liable for fines and/or					
imprisonment as set forth in KRS 183.9			•		
NAME TITLE	SIGNATURE		DATE	- Politariosi j	
Ali Kuzehkanani Dir of Engineer	0 11 //	20 Molannes	10/27/15		
Ton or engineer	- War	zeManuni	120,27,20		
OMMISSION ACTION	Chairperso				
	Administra	tor, KAZC		1-15	
Approved SIGNATURE	1		DATE /2-2	1-1-	
Disapproved	#/				

Driving Directions for Copland

Starting at the Breathitt County Court House, on the corner of Main Street and Brown Street, turn right on Main Street (Route 1812), go .1 miles, turn left on Route 1812, go .1 miles, turn right on Highway 15 (South), then go 8.2 miles, turn right on Route 1110, go 5.1 miles, turn left across concrete bridge, at end of bridge turn right on South Copland Road, go .2 miles, turn left on Race Track Branch across railroad track, go 125 ft. Tower site access road will on the left (signs will be posted here).

Prepared By: Jack Adkins Appalachian Wireless 606-339-0531



MEMORANDUM OF LEASE

THIS MEMORANDUM OF LEASE is made and entered into on this the day of October, 2015, with a commencement date of October, by and between Gerald and Maria Moore, his wife, with the mailing address of 12 Racetrack Branch, Saldee, Kentucky 41339, hereinafter refereed to as "Lessors" and East Kentucky Network, LLC d/b/a Appalachian Wireless, with a mailing address of 101 Technology Trail, Ivel, Kentucky, 41642, hereinafter referred to as "Lessee."

WITNESSETH:

- 1. Demised Premises: For good and valuable consideration, Lessors do hereby lease to Lessee, and Lessee does hereby lease from Lessors, a portion of that certain tract of real estate located in Breathitt County, Kentucky, and being a portion of the same land conveyed to Gerald and Maria Moore by Deed of Conveyance referenced in Deed Book 149, Page 126, in the Breathitt County Clerk's Office. Said property is more particularly described in the description and plat attached hereto and made a part hereof as Exhibits A and B, prepared by James W. Caudill, Licensed Professional Land Surveyor (hereinafter referred to as the "Premises");
- Term: The term of the Lease shall be for a period of five (5) years from the commencement date of the Lease Agreement.
- Option to Renew: Lessee shall have the option to renew the Lease for an additional six (6) terms of five (5) years each.
- 4. Binding Effect: All of the terms, conditions, and covenants hereof shall be binding and shall inure to the benefit of the heirs, representatives, successors, and assigns of the parties hereto.

5. Purpose: This Memorandum of Lease is prepared solely for the purpose of recordation, and is not intended, nor shall it be deemed, to modify any of the terms and conditions set forth in the Lease, nor to construe any of the rights, duties or responsibilities of Lessors and Lessee thereunder.

In Witness Whereof, Lessors and Lessee have executed this Memorandum of Lease as of the day, month and year first written above.

LESSORS:

Gerald Moore

Maria Moore

COMMONWEALTH OF KENTUCKY

The foregoing instrument was acknowledged before me on this day of day of 2015, by Gerald and Maria Moore, Lessors.

Notary Public

My Commission Expires 2, 2010

LESSEE:

EAST I	KENTUCKY NETWORK, LLC
By W	A Sillum
Its	CEO/GM

COMMONWEALTH OF KENTUCKY COUNTY OF Flago

The foregoing instrument was acknowledged before me on this and day of October, 2015, by W.A. Gillum, CEO/General Manager of East Kentucky Network, LLC, d/b/a Appalachian Wireless.

Notary Public Procling

My Commission Expires Peb 3200

This instrument was prepared by:

William S. Kendrick, Attorney at Law

Penn, Stuart & Eskridge 119 E. Court Street, Ste. 201 Prestonsburg, KY 41653

z w LOT DESCRIPTION

Property of
Gerald Moore and Maria Moore
12 Race Track Branch
Saldee, KY 41339
Near Copland in Breathitt County
September 22, 2015



A portion of property lying on the North Fork of the Kentucky River in Breathitt County of Kentucky, near the community of Copeland. Being a part of the same land conveyed by deed from Towra Fields Peters to Gerald Moore and Maria Moore, his wife, by Deed dated September 02, 1983 and recorded in Deed Book 149 Page 126 of the Breathitt County Court Clerk.

Unless stated otherwise, any monument referred to herein as "set iron pin with cap" is a set ½" diameter rebar, at least eighteen (18") in length, with a plastic cap stamped "LS-2259". All bearings stated herein are referred to NAD83 KY Single Zone North. This survey performed by James W. Caudill, LS2259, on September 22, 2015.

Lot 1A

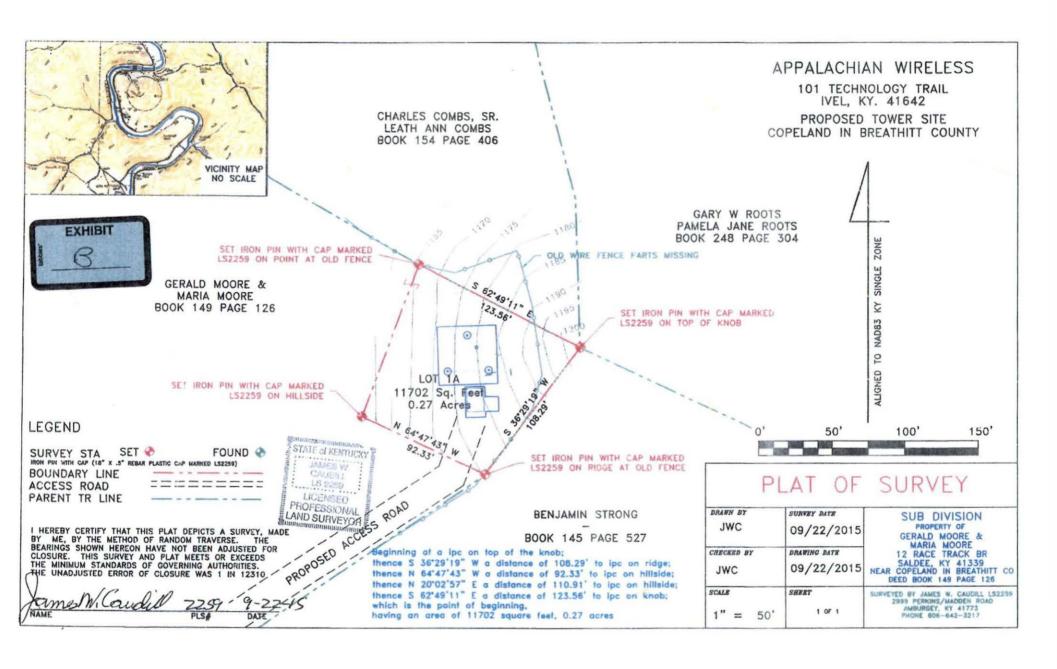
Beginning on set iron pin with cap marked LS2259 on top of the knob and on the property line between Gerald Moore and Maria Moore (Deed Book 149 Page 126), Charles Combs, Sr. and Leath Ann Combs (Deed Book 154 Page 406), Gary W Roots and Pamela Jane Roots (Deed Book 248 Page 304), and Benjamin Strong (Deed Book 145 Page 527); thence running with the ridge and the line of Benjamin Strong South 36 deg 29 min 19 sec West 108.29 feet to a set iron pin with a cap marked LS2259 on top of the ridge at an old fence; thence leaving the Strong line and severing the property line of Gerald Moore and Maria Moore and running down the hill North 64 deg 47 min 43 sec West 92.33 feet to a set iron pin with a cap marked LS2259 on the hillside; thence running along the hillside North 20 deg 02 min 57 sec East 110.91 feet to a set iron pin with a cap marked LS2259 on a point at an old fence, being the line of Charles Combs; thence running up the point with the Charles Combs line South 62 deg 49 min 11 sec East 123.56 feet to the point of the beginning. Containing a calculated area of 11702 square feet or .27 acres.

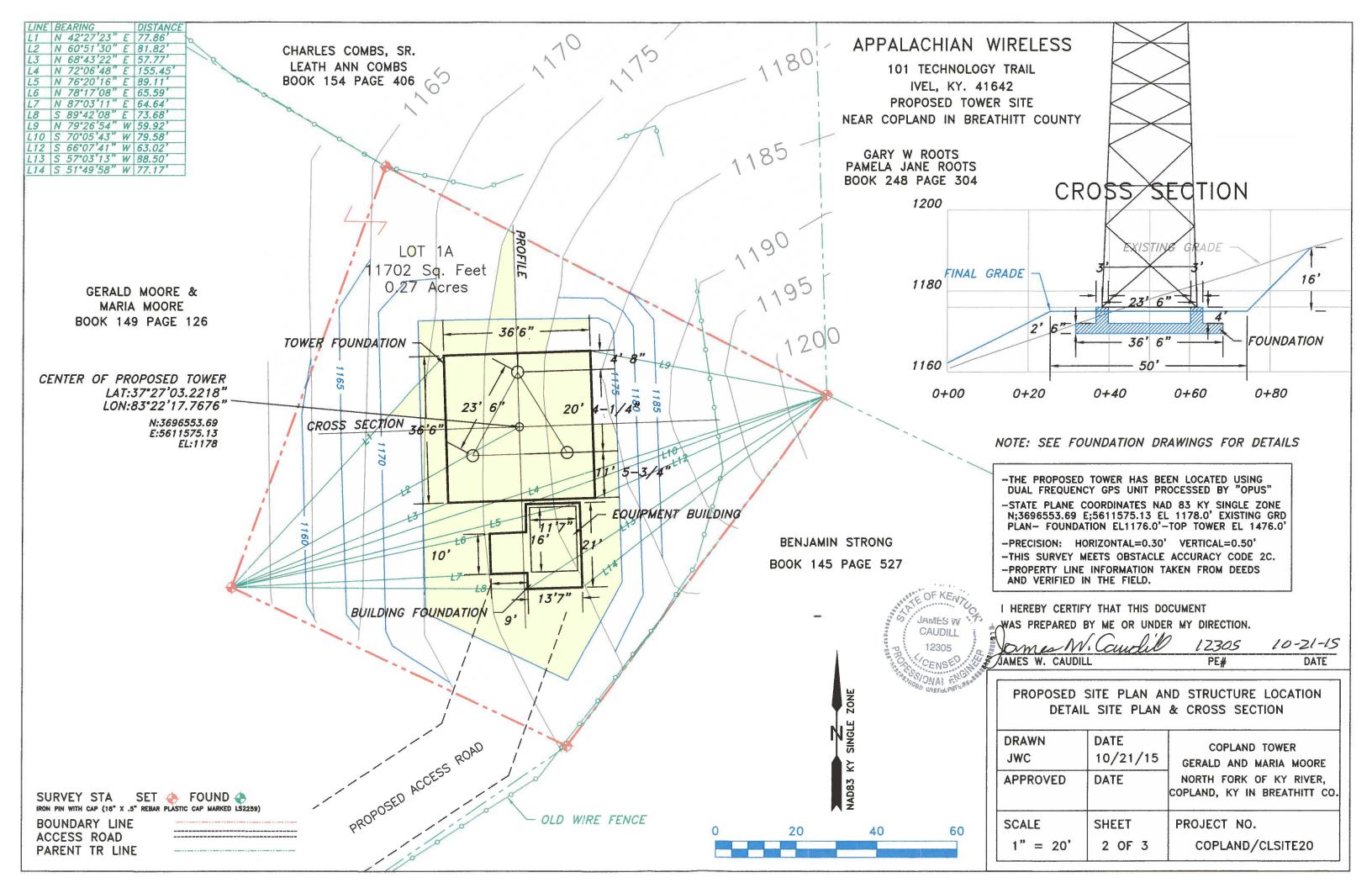
This survey was performed on September 22, 2015 by James W. Caudill, a Kentucky Licensed Professional Land Surveyor No. 2259.

STATE of KENTUCKY

SET James W. Caudill, PLS #2

AND SURVEYOR # 9-2Z-/





APPLICATION CONTAINS OVERSIZED MAP(S)

