## COMMONWEALTH OF KENTUCKY BEFORE THE PUBLIC SERVICE COMMISSION

RECEIVED
DEC 17 2015

PUBLIC SERVICE COMMISSION

In the matter of:

THE APPLICATION OF EAST KENTUCKY NETWORK

LIMITED LIABILITY COMPANY FOR THE ISSUANCE

OF A CERTIFICATE OF PUBLIC CONVENIENCE AND

NECESSITY TO CONSTRUCT A TOWER IN MAGOFFIN

COUNTY, KENTUCKY).

East Kentucky Network, LLC, d/b/a Appalachian Wireless, was granted authorization to provide cellular service in the KY-9 Cellular Market Area (CMA451) by the Federal Communications Commission (FCC). FCC license is included as Exhibit 1. East Kentucky Network, LLC merger documents were filed with the Commission on February 2, 2001 in Case # 2001-022. East Kentucky Network, LLC is a Kentucky Limited Liability Company that was organized on June 16, 1998. East Kentucky Network, LLC is in good standing with the state of Kentucky.

In an effort to improve service in Magoffin County, East Kentucky Network, LLC pursuant to KRS 278.020 Subsection 1 and 807 KAR 5:001 Section 9 is seeking the Commission's approval to construct a 350 foot self-supporting tower on a tract of land located on Middle Fork, Salyersville, Magoffin County, Kentucky (37°'38'09.9385"N 83°09'36.9242"W). A map and detailed directions to the site can be found in Exhibit 7.

Exhibit 2 is a list of all Property owners or residents according to the property valuation administrator's record who reside or own property within 500 feet of the proposed tower in accordance with the Public Valuation Administrator. No other properties are contiguous with East Kentucky Network's property.

Pursuant to 807 KAR 5:063 Section 1 (1)(L) and Section 1(1)(n)(1) all affected property owners according to the property valuation administrator's record who reside or own property

within 500 feet of the proposed Tower were notified by certified mail return receipt requested of East Kentucky Network, LLC's proposed construction and informed of their right to intervene. They were given the docket number under which this application is filed. Enclosed in Exhibit 2 is a copy of that notification.

Magoffin County has no formal local planning unit. In absence of this unit the Magoffin County Judge Executive's office was notified by certified mail, return receipt requested of East Kentucky Network Limited Liability Company's proposal and informed of their right to intervene. They were given the docket number under which this application is filed. Enclosed in Exhibit 3 is a copy of that notification.

Notice of the location of the proposed construction was published in the The Salyersville Independent, December 17, 2015, edition. Enclosed is a copy of that notice in Exhibit 3. The Salyersville Independent is the newspaper with the largest circulation in Magoffin County.

A geologist was employed to determine soil and rock types and to ascertain the distance to solid bedrock. The geotechnical report is enclosed as Exhibit 3.

A copy of the tower design information is enclosed as Exhibit 5. The proposed tower has been designed by engineers at World Tower Company, Inc. and will be constructed under their supervision. Their qualifications are evidenced in Exhibit 5 by the seal and signature of the registered professional engineer responsible for this project.

The tower will be erected by S & S Tower Services of St. Albans, West Virginia. S & S Tower Services has vast experience in the erection of communications towers.

FAA and Kentucky Airport Zoning Commission applications are included as Exhibit 6.

No Federal Communications Commission approval is required prior to construction of this facility. Once service is established from this tower we must immediately notify the Federal Communications Commission of its operation. Prior approval is needed only if the proposed

facility increases the size of the cellular geographic service area. This cell site will not expand the cellular geographic service area.

East Kentucky Network, LLC will finance the subject Construction with earned surplus in its General Fund.

Estimated Cost of Construction \$350,000.00 Annual Operation Expense of Tower \$12,500.00

Two notice signs meeting the requirements prescribed by 807 KAR 5:063, Section 1(2), measuring at least two (2) feet in height and four (4) feet in width and containing all required language in letters of required height, have been posted, one at a visible location on the proposed site and one on the nearest public road. The two signs were posted on November 17, 2015, and will remain posted for at least two weeks after filing of this application as specified.

Enclosed in Exhibit 8 is a copy of East Kentucky Network LLC's Memorandum for the site location along with a lot description.

The proposed construction site is on a very rugged mountaintop some feet from the nearest structure.

Due to the steep hillside surrounding the proposed site, the property in close proximity is unsuitable for any type of development. East Kentucky Network LLC's operation will not affect the use of nearby land nor its value. No more suitable site exists in the area. A copy of the search area map is enclosed in Exhibit 7. No other tower capable of supporting East Kentucky Network, LLC's load exists in the general area; therefore, there is no opportunity for co-location of our facilities with anyone else.

Enclosed, and filed as Exhibit 9 is a survey of the proposed tower site signed by a Kentucky registered professional engineer.

Exhibit 11 contains a vertical sketch of the tower supplied by Mike Sanders, Kentucky registered professional engineer.

WHEREFORE, Applicant respectfully requests that the PSC accept the foregoing Application for filing, and having met the requirements of KRS [278.020(1), 278.650, and 278.665] and all applicable rules and regulations of the PSC, grant a Certificate of Public Convenience and Necessity to construct and operate the proposed tower.

The foregoing document was prepared by staff at East Kentucky Network, LLC d/b/a Appalachian Wireless, and reviewed by William S. Kendrick, Attorney at Law. All related questions or correspondence concerning this filing should be mailed to East Kentucky Network, LLC d/b/a/ Appalachian Wireless, 101 Technology Trail, Ivel, KY 41642.

SUBMITTED BY: Lynn Haney

aney DATE: 12/15/15

Lynn Haney, Regulatory Compliance Director

APPROVED BY:

WA Sillum

DATE: 12-14-15

W.A. Gillum, General Manager

ATTORNEY:

Hon. William S. Kendrick, Attorney

MICK DATE: 12/14/2015

### **CONTACT INFORMATION:**

W.A. Gillum, General Manager Phone: (606) 477-2355, Ext. 111 Email: wagillum@ekn.com

Lynn Haney, Regulatory Compliance Director

Phone: (606) 477-2355, Ext. 1007

Email: lhaney@ekn.com

William S. Kendrick, Attorney

Phone: (606) 263-4943

Email: wkendrick@pennstuart.com

### **Mailing Address:**

East Kentucky Network, LLC d/b/a Appalachian Wireless 101 Technology Trail Ivel, KY 41642

1	FCC License
2	Copies of Cell Site Notices to Land Owners
3	Notification of County Judge Executive and Newspaper Advertisement
4	Universal Soil Bearing Analysis
5	Tower Design
6	FAA and KAZC Applications
7	Driving Directions from County Court House and Map to Suitable Scale
8	Memorandum for Proposed Site with Legal Description
9	Survey of Site Signed/Sealed by Professional Engineer Registered in State of Kentucky
10	Site Survey Map with Property Owners Identified in Accordance with PVA of County
11	Vertical Profile Sketch of Proposed Tower
12	

### Cellular License - KNKN880 - East Kentucky Network, LLC d/b/a **Appalachian Wireless**

Call Sign

KNKN880

Radio Service

CL - Cellular

Status

Active

0

Auth Type

Regular

В

2

Market

Market Submarket CMA451 - Kentucky 9 - Elliott

Channel Block

Phase

**Dates** 

Grant

08/30/2011

Expiration

Cancellation

10/01/2021

Effective 08/30/2011

**Five Year Buildout Date** 

10/23/1996

**Control Points** 

1

U.S. 23, HAROLD, KY

Licensee

FRN

0001786607

Type

Limited Liability Company

Licensee

East Kentucky Network, LLC d/b/a Appalachian

Wireless

101 Technology Trail

Ivel, KY 41642

ATTN Gerald Robinette, Manager

P:(606)477-2355

F:(606)874-7551

#### Contact

Lukas, Nace, Gutierrez & Sachs, LLP

Pamela L Gist Esq 8300 Greensboro Drive McLean, VA 22102

P:(703)584-8665 F:(703)584-8695 E:pgist@fcclaw.com

### Ownership and Qualifications

Radio Service

Mobile

Type

Regulatory Status Common Carrier

Interconnected

Yes

Alien Ownership

The Applicant answered "No" to each of the Alien Ownership questions.

**Basic Qualifications** 

The Applicant answered "No" to each of the Basic Qualification questions.

### **EXHIBIT II: LIST OF PROPERTY OWNERS:**

### Statement Pursuant to Section 1 (1) (I) 807 KAR 5:063

**Section 1 (1)(I) 1.** The following is a list of every property owner who according to property valuation administrator's records, owns property within 500 feet of the proposed tower and each have been: notified by certified mail, return receipt requested, of the proposed construction,

**Section 1 (1)(I) 2.** Every person listed below who, according to the property valuation administrator's records, owns property within 500 feet of the proposed tower has been: Given the Commission docket number under which the application will be processed: and

**Section 1 (1)(I) 3.** Every person listed below who, according to property valuation administrator's records owns property within 500 feet of the proposed tower has been: Informed of his right to request intervention.

### LIST OF PROPERTY OWNERS

Forest Montgomery 337 N River Road Salyersville, KY 41465

Susan Arnett, etal 3094 Bunker Hill Road Mt. Sterling, KY 40353

Mountain Properties, Inc. 120 Campbell Drive Hazard, KY 41701



### VIA: U.S. CERTIFIED MAIL

### PUBLIC NOTICE

December 8, 2015

Forest Montgomery 337 N River Road Salversville, KY 41465

RE: Public Notice-Public Service Commission of Kentucky (Case No. 2015-00362)

East Kentucky Network, LLC d/b/a Appalachian Wireless has applied to the Public Service Commission of Kentucky for a Certificate of Public Convenience and Necessity to construct and operate a new facility to provide cellular telecommunications service in Magoffin County. The facility will include a 350-foot self-supporting tower with attached antennas extending upwards, and an equipment shelter located on a tract of land on Middle Fork, Salyersville, Magoffin County, Kentucky. A map showing the location of the proposed new facility is enclosed. This notice is being sent to you because you may own property or reside within a 500' radius of the proposed tower.

The Commission invites your comments regarding the proposed construction. You also have the right to intervene in this matter. The Commission must receive your initial communication within 20 days of the date of this letter as shown above.

Your comments and request for intervention should be addressed to: Executive Director's Office, Public Service Commission of Kentucky, P.O. Box 615, Frankfort, KY 40602. Please refer to Case No. 2015-00362 in your correspondence.

If you have any questions for East Kentucky Network, LLC, please direct them to my attention at the following address: East Kentucky Network, LLC, 101 Technology Trail, Ivel, KY 41642 or call me at 606-477-2355, Ext. 1007.

Sincerely,

Lynn Haney

Regulatory Compliance Director

Lynn Haney

EAST KENTUCKY NETWORK
TECHNOLOGY TRAIL
(Y 41642
PHONE: (606) 874-7550
FAX: (606) 874-7551



### VIA: U.S. CERTIFIED MAIL

### PUBLIC NOTICE

December 8, 2015

Susan Arnett, etal 3094 Bunker Hill Road Mt. Sterling, KY 40353

RE: Public Notice-Public Service Commission of Kentucky (Case No. 2015-00362)

East Kentucky Network, LLC d/b/a Appalachian Wireless has applied to the Public Service Commission of Kentucky for a Certificate of Public Convenience and Necessity to construct and operate a new facility to provide cellular telecommunications service in Magoffin County. The facility will include a 350-foot self-supporting tower with attached antennas extending upwards, and an equipment shelter located on a tract of land on Middle Fork, Salyersville, Magoffin County, Kentucky. A map showing the location of the proposed new facility is enclosed. This notice is being sent to you because you may own property or reside within a 500' radius of the proposed tower.

The Commission invites your comments regarding the proposed construction. You also have the right to intervene in this matter. The Commission must receive your initial communication within 20 days of the date of this letter as shown above.

Your comments and request for intervention should be addressed to: Executive Director's Office, Public Service Commission of Kentucky, P.O. Box 615, Frankfort, KY 40602. Please refer to Case No. 2015-00362 in your correspondence.

If you have any questions for East Kentucky Network, LLC, please direct them to my attention at the following address: East Kentucky Network, LLC, 101 Technology Trail, Ivel, KY 41642 or call me at 606-477-2355, Ext. 1007.

Sincerely,

Lynn Haney

Regulatory Compliance Director



### VIA: U.S. CERTIFIED MAIL

### PUBLIC NOTICE

December 8, 2015

Mountain Properties, Inc. 120 Campbell Drive Hazard, KY 41701

RE: Public Notice-Public Service Commission of Kentucky (Case No. 2015-00362)

East Kentucky Network, LLC d/b/a Appalachian Wireless has applied to the Public Service Commission of Kentucky for a Certificate of Public Convenience and Necessity to construct and operate a new facility to provide cellular telecommunications service in Magoffin County. The facility will include a 350-foot self-supporting tower with attached antennas extending upwards, and an equipment shelter located on a tract of land on Middle Fork, Salyersville, Magoffin County, Kentucky. A map showing the location of the proposed new facility is enclosed. This notice is being sent to you because you may own property or reside within a 500' radius of the proposed tower.

The Commission invites your comments regarding the proposed construction. You also have the right to intervene in this matter. The Commission must receive your initial communication within 20 days of the date of this letter as shown above.

Your comments and request for intervention should be addressed to: Executive Director's Office, Public Service Commission of Kentucky, P.O. Box 615, Frankfort, KY 40602. Please refer to Case No. 2015-00362 in your correspondence.

If you have any questions for East Kentucky Network, LLC, please direct them to my attention at the following address: East Kentucky Network, LLC, 101 Technology Trail, Ivel, KY 41642 or call me at 606-477-2355, Ext. 1007.

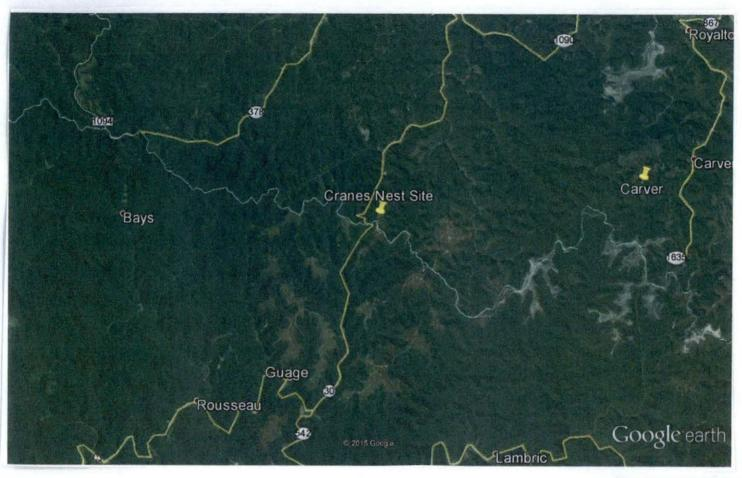
Sincerely,

Lynn Haney

Regulatory Compliance Director

Legen Haney

# Appalachian Wireless Location Map



Site Name

Cranes Nest

Location

10943 Middle Fork Salyersville, KY. 41465

GPS Location

N 37 38 09,9385

W 83 09 36,924

dba Appalachian Wireless 101 Technology Trail Ivel, KY 41642 Phone: 606-477-2355

Phone: 606-477-2355 Fax: 606-791-2225



To: The Salversville Independent From

From: Raina Helton

Attn: Classifieds

Regulatory Compliance Assistant

Email: jo@salyersvilleindependent.com

Date:

December 8, 2015

Re:

PUBLIC NOTICE ADVERTISEMENT

Pages:

1

Please place the following Public Notice Advertisement in The Salyersville Independent to be ran on December 17, 2015.

### PUBLIC NOTICE:

RE: Public Service Commission of Kentucky (CASE NO. 2015-00362)

Public Notice is hereby given that East Kentucky Network, LLC, dba Appalachian Wireless has applied to the Kentucky Public Service Commission to construct a cellular telecommunications tower on a tract of land located on Middle Fork, Salyersville, Magoffin County, Kentucky. The proposed tower will be a 350 foot self-supporting tower with attached antennas. If you would like to respond to this notice, please contact the Executive Director, Public Service Commission, 211 Sower Boulevard, PO Box 615, Frankfort, Kentucky 40602. Please refer to Case No. 2015-00362.

If you have any questions about the placement of the above mentioned notice, please call me at 606-477-2375, ext. 1005.

Thank you,

Raina Helton Regulatory Compliance Assistant

The message above and the information contained in the documents transmitted are confidential and intended only for the person(s) named above. Dissemination, distribution or copying of this communication by anyone other than the person(s) named above is prohibited. If you have received this communication in error, please notify us immediately by telephone and return the original message to us at the address listed above via regular mail. Thank you.



### VIA: U.S. CERTIFIED MAIL

December 8, 2015

Charles "Doc" Hardin, Judge Executive P.O. Box 430 Salyersville, KY 41465

RE: Public Notice-Public Service Commission of Kentucky (Case No. 2015-00362)

East Kentucky Network, LLC d/b/a Appalachian Wireless has applied to the Public Service Commission of Kentucky for a Certificate of Public Convenience and Necessity to construct and operate a new facility to provide cellular telecommunications service in Magoffin County. The facility will include a 350-foot self-supporting tower with attached antennas extending upwards, and an equipment shelter located on a tract of land on Middle Fork, Salyersville, Magoffin County, Kentucky. A map showing the location of the proposed new facility is enclosed. This notice is being sent to you because you are the County Judge Executive of Magoffin County.

The Commission invites your comments regarding the proposed construction. You also have the right to intervene in this matter. The Commission must receive your initial communication within 20 days of the date of this letter as shown above.

Your comments and request for intervention should be addressed to: Executive Director's Office, Public Service Commission of Kentucky, P.O. Box 615, Frankfort, KY 40602. Please refer to Case No. 2015-00362 in your correspondence.

If you have any questions for East Kentucky Network, LLC, please direct them to my attention at the following address: East Kentucky Network, LLC, 101 Technology Trail, Ivel, KY 41642 or call me at 606-477-2355, Ext. 1007.

Sincerely,

Lynn Haney

Regulatory Compliance Director

Lynn Haney

# Appalachian Wireless Location Map



Site Name

Cranes Nest

Location

10943 Middle Fork Salyersville, KY. 41465

GPS Location

N 37 38 09.9385 W 83 09 36.924

### WENDELL R. HOLMES, P.G.

424 Pear Street Hazard, KY 41701 November 6, 2015

Cranes Nest Tower Site

### Purpose:

A site assessment was conducted for Appalachian Wireless on a tract of land located in Magoffin County near Foraker, Kentucky. The site of the proposed tower is a reclaimed surface mine. The purpose of this investigation was to determine the depth to bedrock and of what type of rock the bedrock consists.

### Site Investigation:

The trenching method was used to determine the type of bedrock material at the proposed tower site. A Kubota excavator was used to dig a trench in the sandstone material. (See attached page for descriptions of materials encountered.)

The terrain in Magoffin County is slightly to moderately steep. The tower site is located on top of a ridge 2.20 miles southwest of the community of Foraker, KY near the Breathitt and Magoffin County line in Magoffin County. The sandstone bedrock below the tower site is approximately 8.50 feet deep based on the information obtained from the site investigation and geological maps of the area.

### Conclusions:

The proposed tower site is located on a ridge in the area. Tests were not conducted to determine the load-bearing strength of the sandstone bedrock. However, it is apparent that the tower will be constructed on the sandstone material.

The field work for this site was performed by Wendell R. Holmes, using generally accepted methods in the practice of geological science.

Wendelf R. Homes, P.G.

### WENDELL R. HOLMES, P.G.

424 Pear Street Hazard, Ky. 41701 (606)438-7250

## Geologist Log

Location: Cranes Nest Tower Site

Unit Thickness	Total depth	Strata	Description
8.50′	8.50′	Mine Fill	Shale, Sandstone, Rocks and Fragments
10.00′	18.50′	Sandstone	Weathered, Brown and Gray



1213 Compressor Drive P.O. Box 508 Mayfield, KY 42066 270-247-3642 FAX: 270-247-0909

E-mail: worldtower@worldtower.com

Web: www.worldtower.com

## 350' MODEL WSST TOWER FOR: APPALACHIAN WIRELESS SITE: CRANES NEST MAGOFFIN COUNTY, KY DESIGN PACKAGE



## GENERAL NOTES

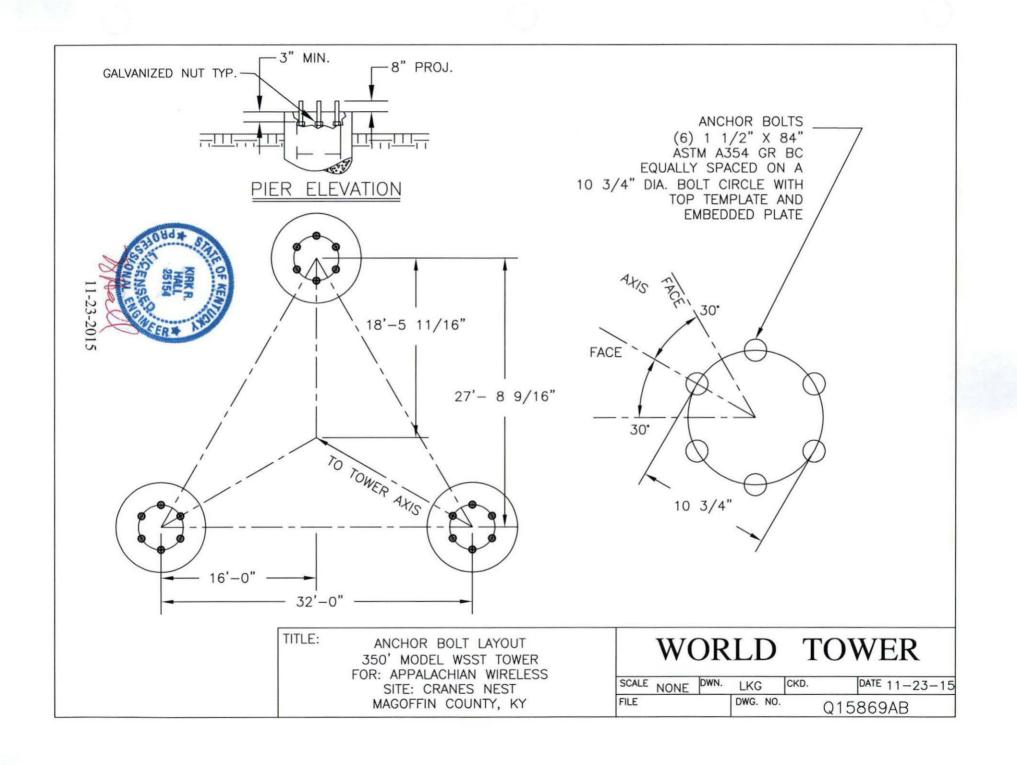
- 1. WELDED CONNECTIONS SHALL CONFORM TO THE LATEST REVISION OF THE AMERICAN WELDING SOCIETY AWS. D 1.1.
- 2. TOWER AND ALL FABRICATED ACCESSORIES ARE HOT-DIP GALVANIZED.
- 3. ALL BOLTS SHALL BE GALVANIZED ACCORDING TO THE STANDARD SPECIFICATION FOR ZINC COATING OF IRON AND STEEL HARDWARE ASTM A153.
- 4. LEG STEEL IS 50 KSI MIN YIELD SOLID ROUND OR PIPE AND BRACING STEEL IS 36 KSI MIN YIELD SOLID ROUND OR STRUCTURAL ANGLE.
- 5. ALL STRUCTURAL BOLTS ARE ASTM A325.
- 6. TOWER SHOULD BE INSPECTED IN ACCORDANCE WITH TIA-222-G EVERY 5 YEARS.
- 7. TOWER INSPECTION SHOULD ONLY BE PERFORMED BY EXPERIENCED QUALIFIED PERSONNEL. FOR ASSISTANCE IN PROPER MAINTENANCE OF YOUR TOWER, CALL WORLD TOWER AT 270-247-3642.

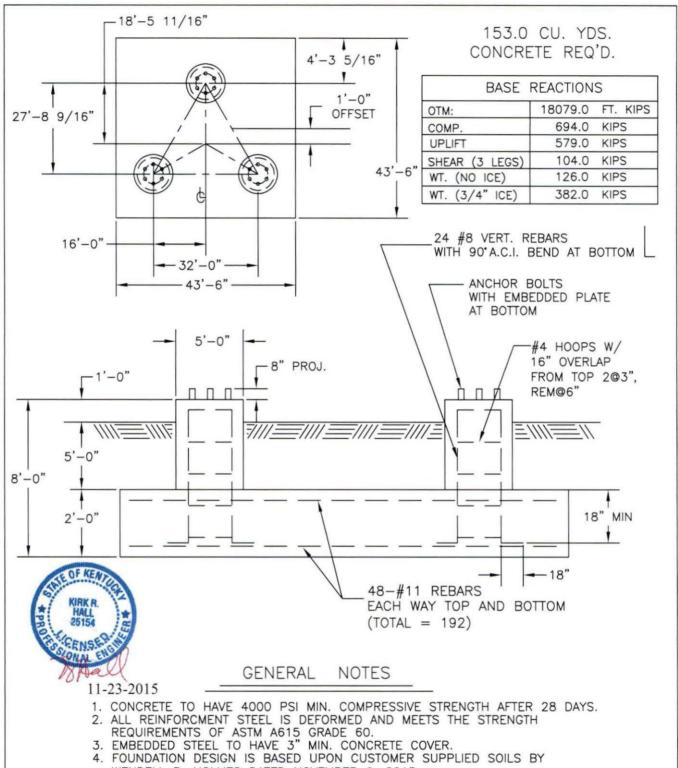


### WORLD TOWER

TITLE: 350' MODEL WSST TOWER
FOR: APPALACHIAN WIRELESS
SITE: CRANES NEST
MAGOFFIN COUNTY, KY

SCALE	DWN. LKC	;	CKD.	DATE 11-23-15
FILE		DW	G. NO.	Q15869N





WENDELL R. HOLMES DATED NOVEMBER 6, 2015.

TITLE:

FOUNDATION DETAIL 350' MODEL WSST TOWER FOR: APPALACHIAN WIRELESS SITE: CRANES NEST MAGOFFIN COUNTY, KY

## WORLD TOWER

SCALE	DWN.	LKG	CKD.	DATE 11-23-15
FILE			DWG. NO.	Q15869F

SR 5   SR 4 3/4   SR 4 1/2   SR 4 1/4   SR 4 1/4   SR 3 1/4   SR	SR 5   SR 4 34	SR 4 34   SR 4 144   SR 4 172   SR 4 1/4   SR 4 1/4   SR 3 1/4		T18	117	T16	T15	114	\$	T12	-	T10	8t	18 18	11	百		15	+	22	22
L4x4x3/8				SR 5	SR 4	3/4	SR	4 1/2	SF	241/4		SR 4	SR 3 3/4		SR	3 1/4		SR 3	SR3 SR23/4		SR 2 3/4
LAXAKAJB	LAXAKAJB   LAXAKSIT6   LAXAKITA   LAXAKITA	LANAKAN   LANA	9									ASI	72-50								
Secretary   Lessacine   Levaksone   Leva	Sample   Leadabile   Leadabi	Second   S		L4x4x3/8	L4x4xt	5/16	L4x4x1/4		L4x4x1/4		L3 1/2×3 1/2:	x1/4	L3x3x1/4		L3x3x3/16				L1 3/4	L1 3/4x1 3/4x3/16	L1 3/4x1 3/4x3/16
SASASITE   LAXAKI14   L3 1/2x3 1/2x1/4   L3 x3x1/4   L3 x3x1/4   L3 x3x3/16   L2 x2x3/16   L2	Second   Levekori	SASSA16	Diagonal Grade									A	36								
s         L3x3x1/4         L3x3x1/4         L3x3x1/4         L3x3x1/4         L3x3x1/4         L3x3x1/4         L3x3x1/4         L3x3x1/4         L2x2x1/2x31/6         L2x2x1/3x31/6         L2x2x1/3x31/6         L2x2x1/3x31/6         L2x2x1/3x31/6         L2x2x1/3           13         13x3x1/4         L3x3x31/4         L3x3x31/4         NA.         NA.           32         30         28         29         20         18         16         14.5         13         11.5         10           8@ 10         8@ 10         8@ 10         8@ 10         8@ 10         8@ 10         8@ 10         8 <td>s         L3x3x1/4         L3x3x1/4         L3x3x1/4         L3x3x1/4         L3x3x3/16         L2x2x1/6         L</td> <td>s         L3x3x3/16         L4x4x/44         L3x3x3/16         L3x3x3/16         L2172x21/2x3/16         L2x3x3/16         L</td> <td>Top Girts</td> <td></td> <td></td> <td></td> <td></td> <td></td> <td></td> <td></td> <td>N.A.</td> <td></td> <td></td> <td></td> <td></td> <td></td> <td></td> <td></td> <td></td> <td>2</td> <td>L1 3/4x1 3/4x1/8</td>	s         L3x3x1/4         L3x3x1/4         L3x3x1/4         L3x3x1/4         L3x3x3/16         L2x2x1/6         L	s         L3x3x3/16         L4x4x/44         L3x3x3/16         L3x3x3/16         L2172x21/2x3/16         L2x3x3/16         L	Top Girts								N.A.									2	L1 3/4x1 3/4x1/8
s         L3172A174         L3A3A2/16         N.A.           L3172A174         L3A3A2/16         N.A.           L4A4X1/4         L3172A3 1/2X1/4         N.A.           32         30         28         26         24         22         20         18         16         14.5         13         11.5         10           8@ 10         8@ 10         54 @ 5         54 @ 5         54 @ 5         54 @ 5         54 @ 5	S	\$ 13 12x3 12x1 12x1 12x1 12x1 12x1 12x3 12x1 12x1	Horizontals	L5x5x5/16		L4x4)	x1/4	L3 1/2×		L3x3x1/4	L3	3x3x3/16	12 1/2	3x2 1/2x3/16	L2x2x3/16	L2x2x1/8	-			N.A.	N.A.
L3x3x3x14	13   12x3   12x1   14   13x3   12x3   12x3	12 1723 1724 14	Red. Horizontals	L3 1/2x3	1/2×1/4	L3x3x	3/16							Y Z			10.11				
32 30 28 28 24 22 20 18 16 14.5 13 11.5 10 8.00.10 8.00.10 54.00.5	1/2         1/2         1/2         1/2         2         2         2         1/2	20.0 ft	Red. Diagonals	L3 1/2x3	1/2×1/4	L3x3x	3/16							N.A.							
32 30 28 26 24 22 20 18 16 14.5 13 11.5 10 8.20.0	32 30 28 26 24 22 20 18 16 145 13 11.5 10 10 10 17.5 10 10 11.5 10 10 10 10 10 10 10 10 10 10 10 10 10	240.0 ft 220.0 ft 220	Inner Bracing	L4x4	×1/4	L3 1/2x3	1/2×1/4							ď Z							
8@10	77.5 k3 k1 73 k4 73 59 53 44 45 38 31 27	240.0 ft 220.0 ft 200.0 ft 200				26														7 5.5	
	77.5 6.3 6.4 7.1 6.9 5.3 4.6 4.5 3.8 3.1 3.7	240.0 ft 220.0 ft 200.0 ft 200	# Panels @ (ft)		8	10								54 @	5						

#### DESIGNED APPURTENANCE LOADING

TYPE	ELEVATION	TYPE	ELEVATION
Beacon Lighting	350	(2) WPA800102/4CF w/ mt pipe	320
WD13X53 Antenna Mounting Frame	350	BXA-70063-6CF w/ mt pipe	320
WD13X53 Antenna Mounting Frame	350	BXA-70063-6CF w/ mt pipe	320
WD13X53 Antenna Mounting Frame	350	BXA-70063-6CF w/ mt pipe	320
(2) WPA800102/4CF w/ mt pipe	350	WD13X53 Antenna Mounting Frame	320
(2) WPA800102/4CF w/ mt pipe	350	WD13X53 Antenna Mounting Frame	320
(2) WPA800102/4CF w/ mt pipe	350	WD13X53 Antenna Mounting Frame	320
BXA-70063-6CF w/ mt pipe	350	(3) RRU	319
BXA-70063-6CF w/ mt pipe	350	8 FT DISH	250
BXA-70063-6CF w/ mt pipe	350	8 FT DISH	250
(3) RRU	349	6 FT DISH	200
WD13X53 Antenna Mounting Frame	340	6 FT DISH	200
WD13X53 Antenna Mounting Frame	340	(2) WPA800102/4CF w/ mt pipe	180
WD13X53 Antenna Mounting Frame	340	BXA-70063-6CF w/ mt pipe	180
(2) WPA800102/4CF w/ mt pipe	340	BXA-70063-6CF w/ mt pipe	180
(2) WPA800102/4CF w/ mt pipe	340	BXA-70063-6CF w/ mt pipe	180
(2) WPA800102/4CF w/ mt pipe	340	WD13X53 Antenna Mounting Frame	180
BXA-70063-6CF w/ mt pipe	340	WD13X53 Antenna Mounting Frame	180
BXA-70063-6CF w/ mt pipe	340	WD13X53 Antenna Mounting Frame	180
BXA-70063-6CF w/ mt pipe	340	(2) WPA800102/4CF w/ mt pipe	180
(3) RRU	339	(2) WPA800102/4CF w/ mt pipe	180
WD13X53 Antenna Mounting Frame	330	(3) RRU	179
WD13X53 Antenna Mounting Frame	330	(2) WPA800102/4CF w/ mt pipe	170
WD13X53 Antenna Mounting Frame	330	(2) WPA800102/4CF w/ mt pipe	170
(2) WPA800102/4CF w/ mt pipe	330	(2) WPA800102/4CF w/ mt pipe	170
(2) WPA800102/4CF w/ mt pipe	330	WD13X53 Antenna Mounting Frame	170
(2) WPA800102/4CF w/ mt pipe	330	BXA-70063-6CF w/ mt pipe	170
BXA-70063-6CF w/ mt pipe	330	WD13X53 Antenna Mounting Frame	170
BXA-70063-6CF w/ mt pipe	330	WD13X53 Antenna Mounting Frame	170
BXA-70063-6CF w/ mt pipe	330	BXA-70063-6CF w/ mt pipe	170
(3) RRU	329	BXA-70063-6CF w/ mt pipe	170
(2) WPA800102/4CF w/ mt pipe	320	(3) RRU	169
(2) WPA800102/4CF w/ mt pipe	320		

### SYMBOL LIST

MARK	SIZE	MARK	SIZE	
A	SR 1 3/4	В	L1 3/4x1 3/4x1/8	

### MATERIAL STRENGTH

GRADE	Fy	Fu	GRADE	Fy	Fu	
A572-50	50 ksi	65 ksi	A36	36 ksi	58 ksi	

### **TOWER DESIGN NOTES**

Tower is located in Magoffin County, Kentucky.

ALL REACTIOI2. Tower designed for Exposure C to the TIA-222-G Standard.

ARE FACTORI3. Tower designed for a 90.00 mph basic wind in accordance with the TIA-222-G Standard.

4. Tower is also designed for a 30.00 mph basic wind with 0.75 in ice. Ice is considered to MAX. CORNER Rincrease in thickness with height.

DOWN: 6945. Deflections are based upon a 60.00 mph wind.

SHEAR: 656. Tower Structure Class II.

7. Topographic Category 1 with Crest Height of 0.00 ft

UPLIFT: -578. TOWER RATING: 98.8%

SHEAR: 55 K

AXIAL 382 K SHEAR MOMENT 13 K 2411 kip-ft TORQUE 1 kip-ft 30.00 mph WIND - 0.75 in ICE AXIAL 126 K SHEAR MOMENT 104 K 18079 kip-ft

TORQUE 12 kip-ft REACTIONS - 90.00 mph WIND



11-23-2015

World Tower Company	350' WSST Tower	Job Q15-8	69
	Project: Cranes Nest, KY		
Mayfield, KY 42066	Client: Appalachian Wireless	Drawn by: kirk	App'd:
Phone: (270) 247-3642	Code: TIA-222-G	Date: 11/19/15	Scale: NTS
	Path: C:\Tower\PE Runs\2015\Q15-868&866	appalachian\Q15-869,en	Dwg No. E-1



The OE/AAA site will be taken down from 10:00 am to 11:00 am US/Eastern on Saturday December 12, 2015 for scheduled maintenance.

FAA Advisory Circular 70/7460-1L, Obstruction Marking Lighting was published on 12/4/2015, and is effective as of that date. The document may be viewed at

« OE/AAA

http://www.faa.gov /regulations policies /advisory\_circulars/index.cfm /go/document.information /documentID/1028657

### Notice of Proposed Construction or Alteration - Off Airport

Add a new Case Off Airport - Desk Reference Guide V 2015.4.0

Add a New Case Off Airport for Wind Turbines - Met Towers - Desk Reference Guide V 2015.4.0

Project Name: EAST -000350785-15 Sponsor: East Kentucky Network, LLC

### **Details for Case: Foraker (Cranes Nest)**

Show Project Summary

Case Status

ASN:

2015-ASO-20963-OE

Date Accepted:

12/11/2015

Status:

Accepted

Date Determined:

Letters:

None

**Documents:** 

12/11/2015 Poraker (Cranes N...

Public Comments:

None

Project Documents:

None

Construction / Alteration Information

Notice Of:

Alteration

**Duration:** 

Permanent

if Temporary: Months: Days:

Work Schedule - Start:

01/05/2016

Work Schedule - End:

01/10/2016

Structure Summary

Structure Type:

Tower

Structure Name:

Foraker (Cranes Nest)

FDC NOTAM:

**NOTAM Number:** 

FCC Number:

Prior ASN:

2015-ASO-19021-OE

\*For temporary cranes-Does the permanent structure require separate notice to the FAA? To find out, use the Notice Criteria Tool. If separate notice is required, please ensure it is filed. If it is not filed, please state the reason in the Description of Proposal.

State Fili	Filed with State	
Structure Detai	ls	
Latitude:	innter som anteriorit sektrolominaler ekkinnter erklin (s. 1) kann med ben 1, 16, a akan mediatum skille betimber sken	37° 38′ 9.93″ N
Longitude:		83° 9' 36.92" W
Horizontal Datum:		NAD83
Site Elevation (SE	):	1289 (nearest foot)
Structure Height (	AGL):	360 (nearest foot)
AGL height of the	GL): eration or existing provide the current existing structure. the Description of Proposal	360 (nearest foot)
the maximum hei Structure Height ( operating height t require negotiatio	I study of a crane or construction equipment ght should be listed above as the (AGL). Additionally, provide the minimum o avoid delays if impacts are identified that In to a reduced height. If the Structure Heig rating height are the same enter the same	e ght
Nacelle Height (AG * For Wind Turbin	GL): es 500ft AGL or greater	(nearest foot)
Requested Markin	ng/Lighting:	Dual-red and medium intensity
	Othe	r :
Recommended Ma	arking/Lighting:	
Current Marking/I	Lighting:	Dual-red and medium intensity
	Othe	r:
Nearest City:		foraker
Nearest State:		Kentucky
Description of Loc On the Project Su	ation: mmary page upload any certified survey.	Cranes Nest site, approx. 2.1 m SW of Foraker (Magoffin), KY

Description of Proposal:

Low Freq	High Freq	Freq Unit	ERP	ERPU	nit
698	806	MHz	1000	W	
806	824	MHz	500	W	
824	849	MHz	500	W	
851	866	MHz	500	W	
869	894	MHz	500	W	
896	901	MHz	500	W	
901	902	MHz	7	W	
930	931	MHz	3500	W	
931	932	MHz	3500	W	

932.5

940

941

1910

1990

2310

2360

dBW

W

W W

W

W

W

17

1000

3500

1640

1640

2000

2000

MHz

MHz

MHz

MHz

MHz

MHz

MHz

### **Specific Frequencies**

932

935

940

1850

1930

2305

2345

**Common Frequency Bands** 

Correct the coordinates for the

proposed 360' site.

Previous



### KENTUCKY TRANSPORTATION CABINET

TC 56-50 Rev. 07/2010 Page 2 of 2

### KENTUCKY AIRPORT ZONING COMMISSION

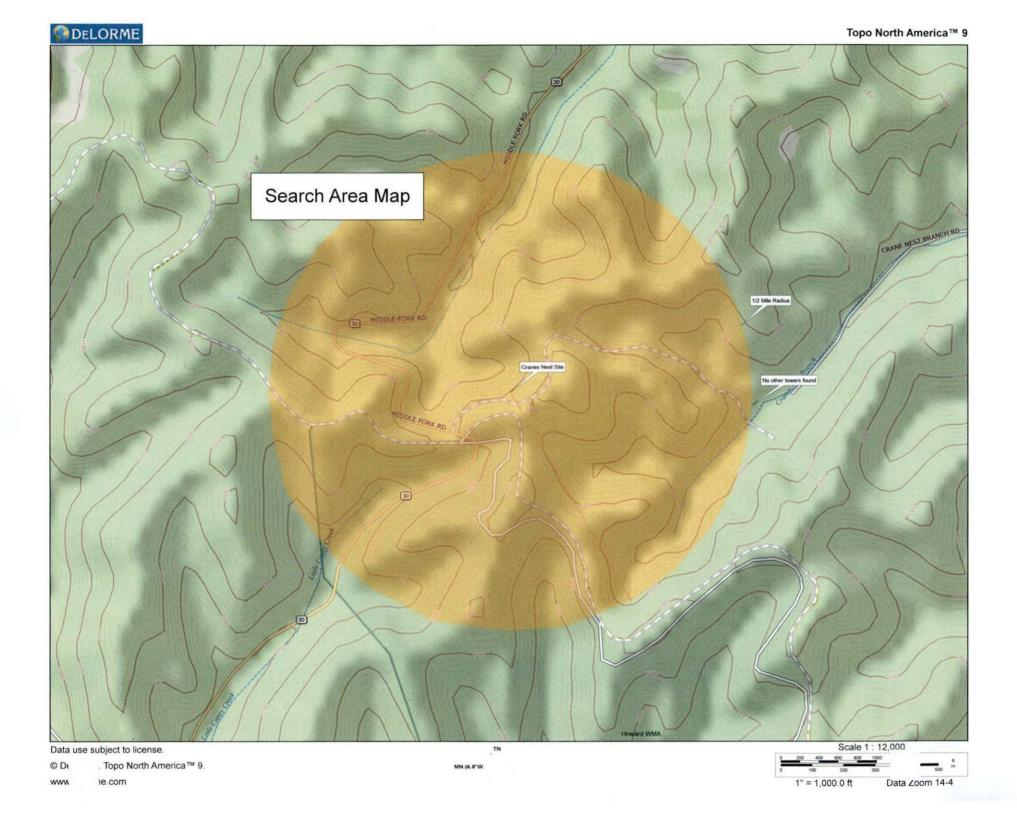
### **APPLICATION FOR PERMIT TO CONSTRUCT OR ALTER A STRUCTURE**

APPLICANT (name)	PHONE	FAX	KY AERONAUTICAI	L STUDY #		
East Kentucky Network, LLC c/o LNGS	703-584-8667	703-584-8692	Commence of the Commence of th			
ADDRESS (street)	CITY		STATE	ZIP		
8300 Greensboro Dr, #1200	McLean		VA	22102		
APPLICANT'S REPRESENTATIVE (name)	PHONE	FAX				
Ali Kuzehkanani	703-584-8667	703-584-8692				
ADDRESS (street)	CITY		STATE	ZIP		
8300 Greensboro Dr, #1200	McLean		VA	22102		
APPLICATION FOR New Construc	tion Alteration	Existing	WORK SCHEDULE	***************************************		
<b>DURATION</b> Permanent Tem	porary (months	days )	Start 12/15/15 End	1 12/20/15		
TYPE Crane Building	MARKING/PAINTIN	IG/LIGHTING PREFE	RRED			
Antenna Tower	Red Lights & Pai	int White- med	ium intensity 🔲 V	Vhite- high intensity		
Power Line Water Tank	Dual- red & med	dium intensity white	Dual- red & hi	igh intensity white		
Landfill Other	Other		1,000,00			
LATITUDE	LONGITUDE		DATUM NAD	83 NAD27		
37°38′09.93″	83 <sup>0</sup> 09'36.92"		Other			
NEAREST KENTUCKY	NEAREST KENTUCKY PUBLIC USE OR MILITARY AIRPORT					
City Foraker County Magoffin	Julian Carroll Airpor	t				
TE ELEVATION (AMSL, feet)	TOTAL STRUCTURE	HEIGHT (AGL, feet)	CURRENT (FAA aer	onautical study #)		
1-289	360					
OVERALL HEIGHT (site elevation plus to	tal structure height,	feet)	PREVIOUS (FAA ae	ronautical study #)		
1649						
DISTANCE (from nearest Kentucky publi	c use or Military airp	ort to structure)	PREVIOUS (KY aero	onautical study #)		
9.1 mi						
DIRECTION (from nearest Kentucky pub	lic use or Military air	port to structure)				
wsw						
	DESCRIPTION OF LOCATION (Attach USGS 7.5 minute quadrangle map or an airport layout drawing with the precise sit					
marked and any certified survey.)						
Cranes Nest site, approx. 2.1 mi SW of F	Foraker (Magoffin), K	Y				
DESCRIPTION OF PROPOSAL		. (250) 40)				
A new 350' tower with top-mounted an	tennas (overall heigh	nt of 360' AGL)				
FAA Form 7460-1 (Has the "Notice of Co	onstruction or Altera	tion" been filed with	the Federal Aviation	n Administration?)		
☐ No ☐ Yes, when? 11/06/15						
CERTIFICATION (I hereby certify that all	the above entries, n	nade by me, are true,	, complete, and corr	ect to the best of		
my knowledge and belief.)	uno eco occ					
PENALITIES (Persons failing to comply w				7.1		
imprisonment as set forth in KRS 183.99		e with FAA regulation		ner penaities.)		
NAME TITLE	SIGNATURE	6/	DATE			
i Kuzehkanani Dir of Engineer	ing // 1/13	MEAMAI	11/06/15			
COMMISSION ACTION	Chairperson					
COMMISSION ACTION	Administrat	or, KAZC				
Approved SIGNATURE			DATE			
Disapproved				and the second second		

### **Driving Directions for Cranesnest**

Starting in front of the Magoffin County Court House at the intersection of Highways 460, 40 and 7, take Route 7 (South/460 East) .2 miles, turn right on Route 7 (South). Go 1.1 miles, turn right on Mountain Parkway (West), go 2.8 miles, turn right. Go to end of ramp, turn left on Route 30 (West), go 9.0 miles, tower access road is on the left (signs will be posted here).

Prepared By: Jack Adkins Appalachian Wireless 606-339-0531



### MEMORANDUM OF LEASE

THIS MEMORANDUM OF LEASE is made and entered into on this the 13th day of October, 2015, with a commencement date of October, by and between Forrest Montgomery and Linda Gail Montgomery, his wife, with the mailing address of 337 North River Road, Salyersville, Kentucky 41465, hereinafter refereed to as "Lessors" and East Kentucky Network, LLC d/b/a Appalachian Wireless, with a mailing address of 101 Technology Trail, Ivel, Kentucky, 41642, hereinafter referred to as "Lessee."

### WITNESSETH:

- 1. Demised Premises: For good and valuable consideration, Lessors do hereby lease to Lessee, and Lessee does hereby lease from Lessors, a portion of that certain tract of real estate located in Magoffin County, Kentucky, and being a portion of the same land conveyed to Forrest and Linda Gail Montgomery by Deed of Conveyance referenced in Deed Book 141, Page 69, in the Magoffin County Clerk's Office. Said property is more particularly described in the description and plat attached hereto and made a part hereof as Exhibits A and B, prepared by Steven E. Haywood of Summit Engineering, Licensed Professional Land Surveyor (hereinafter referred to as the "Premises");
- 2. Term: The term of the Lease shall be for a period of five (5) years from the commencement date of the Lease Agreement.
- Option to Renew: Lessee shall have the option to renew the Lease for an additional six (6) terms of five (5) years each.

- 4. Binding Effect: All of the terms, conditions, and covenants hereof shall be binding and shall inure to the benefit of the heirs, representatives, successors, and assigns of the parties hereto.
- 5. Purpose: This Memorandum of Lease is prepared solely for the purpose of recordation, and is not intended, nor shall it be deemed, to modify any of the terms and conditions set forth in the Lease, nor to construe any of the rights, duties or responsibilities of Lessors and Lessee thereunder.

In Witness Whereof, Lessors and Lessee have executed this Memorandum of Lease as of the day, month and year first written above.

LESSORS:

Forrest Montgomery

Linda Gail Montgomery

COMMONWEALTH OF KENTUCKY
COUNTY OF Margue

The foregoing instrument was acknowledged before me on this 13th day of 2015, by Forrest and Linda Gail Montgomery, Lessors.

Notary Public

My Commission Expires Feb 3, 2016

### LESSEE:

EAS	ST KENT	UCKY NE	TWORK, LLC
Ву	WA	Sille	yw
Its	CEO/	'GM	

COMMONWE	ALTH	OF	KENTUCKY
COUNTY OF	Floys	1	

The foregoing instrument was acknowledged before me on this 12th day of October, 2015, by W.A. Gillum, CEO/General Manager of East Kentucky Network, LLC, d/b/a Appalachian Wireless.

Notary Public

My Commission Expires Feb 3, 2016

This instrument was prepared by:

William S. Kendrick, Attorney at Law

Penn, Stuart & Eskridge 119 E. Court Street, Ste. 201

Prestonsburg, KY 41653



# Description Cranes Nest Tower Site Magoffin County, KY

A certain tract or parcel of land, lying and being in Magoffin County, Kentucky and located on haunted Lick Fork of the Left Fork of the Middle Fork, a tributary of the Licking River and more particularly described as follows:

Unless stated otherwise any monument referred to herein as a Re-Bar and Cap is a set ½" steel rebar eighteen (18") in length with a yellow plastic cap stamped Summit L.S. #2661. All bearings stated herein are referred to Grid North based on Kentucky Single Zone State Plane NAD 83 coordinates.

Beginning at a set Re-bar and Cap and being N 39°04′43″ W a distance of 5.00′ from the boundary line between Forest Montgomery (D.B. 141 P. 69) and Dayton and Susan Arnett, Heirs (AOD D.B 204 P. 791 Reference Deed D.B. 82 P. 181) and having Kentucky Single Zone Coordinates of N: 3,765,588.69 E: 5,671,066.71;

Thence, S 50°55'33" W a distance of 100.00' to a set Re-Bar and Cap;

Thence, N 39°04'42" W a distance of 99.99' to a set Re-Bar and Cap;

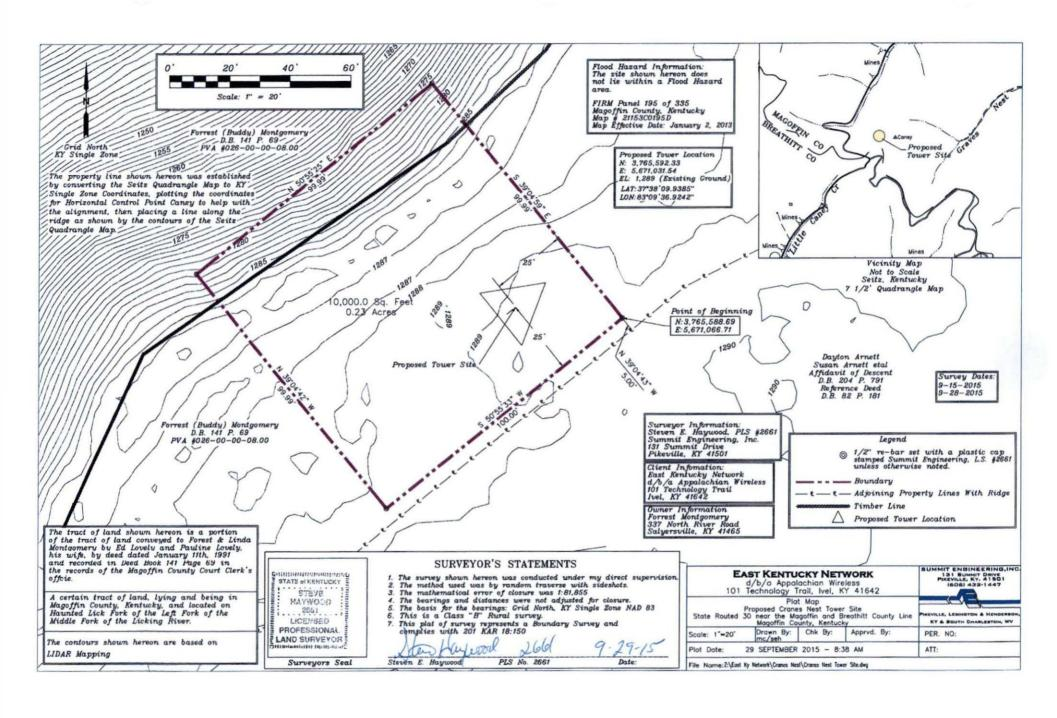
Thence, N 50°55'25" E a distance of 99.99' to a set Re-Bar and Cap;

Thence, S 39°04'59" E a distance of 99.99' to the point of beginning and containing 0.23 acres more or less according to a survey conducted by persons under the direct supervision of Steven E. Haywood, PLS #2661 with Summit Engineering on September 28, 2015 and being a portion of the tract of land conveyed to Forrest Montgomery and Linda Gail Montgomery, his wife, by Ed Lovely and Pauline Lovely, his wife, by deed dated January 11, 1991 and recorded in Deed Book 141 Page 69 in the records of the Magoffin County Court Clerk's office.

Steven E. Haywood, PLS #2661

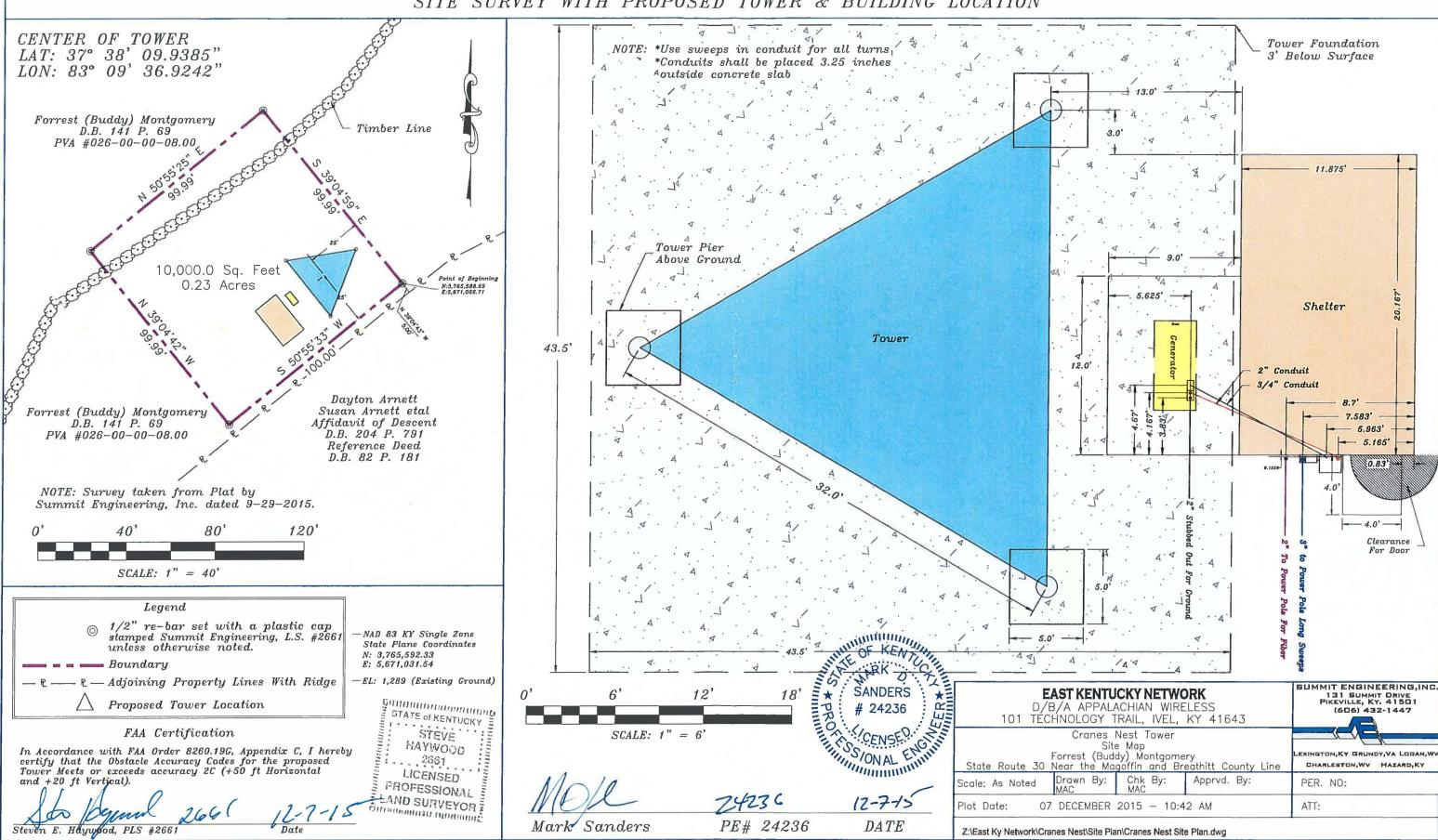
STATE OF KENTUCKY E STEVE STEVE HAYWOOD E LICENSED PROFESSIONAL E LAND SURVEYOR E LAND SURVEYO

Date: 9/29/2015



# CRANES NEST TOWER

SITE SURVEY WITH PROPOSED TOWER & BUILDING LOCATION



Grid North Kentucky State Plane South Zone NAD 83

Note: No utilities were observed during the field survey/investigation.

The tract of land shown hereon is located on Haunted Lick Fork of the Left Fork of the Middle Fork, a tributary of the Licking River.

The proposed tower shown hereon is on a portion of the same tract of land conveyed to Forrest Montgomery and Linda Gail Montgomery his wife, by Ed Lovely and Pauline Lovely, his wife, by deed dated January 11, 1991 and recorded in Deed Book 141 Page 69 in the records of the Magoffin County Court Clerk's office.

Property lines shown hereon are based on a partial survey of the Forrest Montgomery property and information from the Magoffin County P.V.A office.

Access from the intersection of Kentucky State Route 15 and Kentucky State Route 30, continue on Kentucky State Route 30 for 17.9 miles to the intersection of Kentucky State Route 30 and Kentucky State Route 542. Continue on KY State Route 30 for 4.2 miles to the tower access road on the right.


Topography of the area surrounding the tower site is forest covered rolling hill terrain with slopes ranging from  $\pm 1\%$  —  $\pm 55\%$ . Land use within the 500' radius is undisturbed forest, hillside property, and reclaimed mountain top removal mined land.

Summit Engineering, Inc. makes no warranty as to the title or ownership of property.

Adjoining land owners listed are based on Property Valuation Administration (PVA) records issued by a representive from Magoffin County, to be in compliance with all statutory and regualatory requirements before the Kentucky Public Service Commission and for telecommunication.


Proposed tower site IS NOT in the 100 year flood hazard area and has a average elevation of 1,289'. Firm Map #21153C0195D

Mark Sanders, PE #24236 131 Summit Drive Pikeville, KY 41501 606-432-1447



Steven E. Haywood, PLS #2661 131 Summit Drive Pikeville, KY 41501 606-432-1447

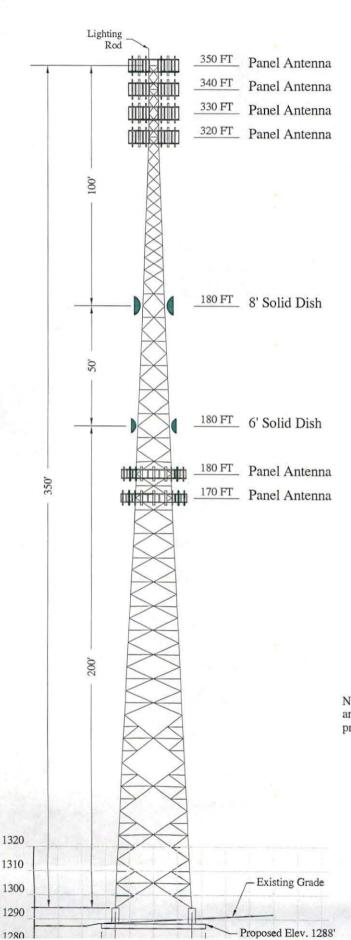
STEVE
STEVE
HAYWOOD
LICENSED
PROFESSIONAL
LAND SURVEYOR

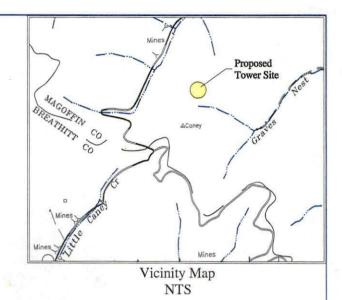


File Name: Z:\East Ky Network\Cranes Nest\Property Owner Map.dwg

### **CRANES NEST TOWER**

VERTICAL PROFILE SKETCH APPALACHIAN WIRELESS





Note: This is a vertical sketch of the tower indicating the proposed antenna and dish elevations. No design criteria was considered in the preparations of this drawing.

